

#### COMMITTEE TRANSMITTAL

May 13, 2024

Andrea West, Clerk of the Board To: Members of the Board of Directors

From:

Subject: Measure M2 Comprehensive Transportation Funding Programs -Proposed Off-Cycle Guidelines Revisions

Regional Transportation Planning Committee Meeting of May 6, 2024

Present: Directors Do, Dumitru, Federico, Foley, Harper, and Stephens Absent: Khan

#### **Committee Vote**

This item was passed by the Members present.

Director Stephens was not present to vote on this item.

#### **Committee Recommendation**

Approve revisions to the Comprehensive Transportation Funding Programs guidelines.



May 6, 2024	Mbb
То:	Regional Transportation Planning Committee
From:	Darrell E. Johnson, Chief Executive Officer
Subject:	Measure M2 Comprehensive Transportation Funding Programs – Proposed Off-Cycle Guidelines Revisions

#### **Overview**

The Measure M2 Comprehensive Transportation Funding Programs guidelines provide the mechanism for administration of Measure M2 competitive funding programs. Staff has updated the Comprehensive Transportation Funding Programs guidelines to comply with recent recommendations by the Orange County Transportation Authority Internal Audit department to incorporate requested changes from local jurisdictions, and to clarify and streamline requirements. Updates to the guidelines are presented for the Board of Directors' consideration and approval.

#### Recommendation

Approve revisions to the Comprehensive Transportation Funding Programs guidelines.

#### Background

The Measure M2 (M2) Ordinance includes seven competitive funding programs that provide funding to local agencies to support streets and roads improvements (projects O and P), transit services and improvements (projects S, T, V, and W), and environmental cleanup to reduce roadway runoff (Project X). The information in the Ordinance on these programs includes a general description of each program goal, in some cases, what types of projects are eligible, and basic requirements, but leaves the administration of the programs to be managed through the guidelines. Staff reviews the guidelines annually with local jurisdiction staff through either the Technical Advisory Committee (TAC) or stakeholder meetings and workshops to consider and discuss updates to the M2 Comprehensive Transportation Funding Programs (CTFP) guidelines, and then takes recommended changes to the Board of Directors (Board) for approval. The CTFP guidelines (Guidelines) identify eligible project features, procedures, and requirements that local jurisdictions must satisfy to apply for M2 funding. It also outlines the criteria that is used to evaluate and rank project applications.

The Guidelines also define how local jurisdictions can seek reimbursement once funds are awarded.

The Guidelines were first approved by the Board on March 22, 2010. Subsequent revisions are typically reviewed and approved by the Board as part of the staff's request to issue a CTFP call for projects (call). The Guidelines were most recently updated and approved in February 2024 when the Board authorized the Project X Tier 1 and Tier 2 calls. Each program has a specific objective and set of project selection criteria detailed in separate chapters contained within the Guidelines. The changes authorized with each call issuance are generally focused on a specific program and the lessons learned from recent programming cycles.

#### Discussion

In the past year, OCTA's internal auditor has made recommendations to include clarifications within the Guidelines related to timely use of funds, the encumbrance of funds and scope changes. Additionally, feedback was provided by the TAC to improve project delivery and consider options to streamline the CTFP payment process. In order to address these recommendations and feedback, staff has conducted an off-cycle review of the Guidelines and developed proposed revisions. The proposed revisions have been presented to the TAC and the Technical Steering Committee (TSC) (a smaller subset of the TAC representatives for which membership is approved by the Board and are responsible for review and consideration of highly technical recommendations) and are fully supported by both.

A summary of the more significant recommended modifications is provided below. More detail is provided in Attachment A, which includes a table of the 77 proposed changes, as well as Attachment B, which provides a red-line version of the Guidelines in track changes format. It should be noted that proposed revisions deemed non-substantive (i.e., wording/grammatical, streamlining, and minor clarifications) are generally not identified in this report.

Guideline updates for this off-cycle review include new and updated definitions, clarifications and changes to relevant precepts, changes to programming requirements, some clarification on scope changes for Project V, and changes related to required documentation for final payments. The most significant of the proposed revisions include the following:

#### Measure M2 Comprehensive Transportation Funding Programs Page 3 – Proposed Off-Cycle Guidelines Revisions

- Definitions for construction support, construction/construction activities, environmental mitigation, and project phase completion have been updated and clarified.
- Match requirements have been clarified to mean cash match unless specifically stated otherwise in the program chapter.
- Jurisdictions are required to competitively procure contractors and consultants consistent with state law, but changes were made to the guidelines to clarify that a competitive procurement is not required if an agency provides a justification for using and is using internal staff or workforce to carry out work.
- The Ordinance provides flexibility for the period of time it takes for agencies to complete signal and roadway projects. The Guidelines currently have the same relatively strict timely-use of funds requirements for all projects and programs; these have been updated to provide some flexibility to consider the project schedule for street and roads projects at the outset.
- The limitation on how much funding may be used for construction support in the construction phase has been clarified to allow up to 20 percent of the grant award to be used for construction support.
- Consistent with recommendations from the Internal Audit department, additional information for scope changes for transit projects has been included.
- Clarification of required documentation for right-of-way reimbursement requests has been added.
- The proration of general costs for a project that is delivering M2 work while also delivering non-M2 work has been updated to clearly state that M2 will only reimburse the prorated eligible cost.
- Consistent with recommendations from the Internal Audit department, the start of the timely-use of funds period has been further defined.

The Guidelines revisions were presented to the TAC and TSC in March 2024, and both committees recommend Board approval. Accordingly, these proposed revisions are now being submitted to the Board for final consideration and approval.

#### Next Steps

With Board approval of the recommended changes, the updated Guidelines would apply to projects programmed through the 2024 calls and will also be carried forward in future guidelines as they are presented to the Board.

#### Summary

In response to recommendations made by OCTA's internal auditor and local jurisdictions, staff performed an off-cycle review of the Guidelines and is seeking approval of recommended modifications.

#### Attachments

- A. 2024 Comprehensive Transportation Funding Programs Guidelines (Off Cycle) Proposed Changes List
- B. Guidelines Excerpt, 2024 Comprehensive Transportation Funding Programs Guidelines

**Prepared by:** 

Cynthia Morales Senior Transportation Funding Analyst (714) 560-5905

Approved by:

Kia Mortazavi Executive Director, Planning (714) 560-5741

### ATTACHMENT A

	2024 Comprehensive Transportation Funding Programs Guidelines (Off Cycle) - Proposed Changes List						
No.	Chapter	Section	Page No.	Proposed Change			
1	II. Funding Sources	Renewed Measure M	viii	Clarified that LFS funds are to be used for local transportation needs, unless otherwise allowed by the M2 Ordinance.			
2	II. Funding Sources	State/Federal Programs	ix	Clarified that if state and federal funds are provided for use by local agencies, the funds would not flow through OCTA, except in very rare circumstances. The funds would be allocated directly by the state or federal agency to the local agency.			
3	II. Funding Sources	Call for Projects	ix	Added language to clarify that information required to participate on the call for projects will be included and updated in CTFP Guidelines Section V			
4	III. Definitions	1. Agency	х	Added "local jurisdiction" to clarify its use as a synonymous term with "agency".			
5	III. Definitions	2. Construction Support	х	Added term and definition for "construction support" in response to discussion from the June 14, 2023 TSC meeting.			
6	III. Definitions	3. Construction	x	Added term and definition for "construction" and "construction activities" in response to discussion from the June 14, 2023 TSC meeting.			
7	III. Definitions	4. Complete Project	х	Clarified that the term "complete project" refers to the entire project, from environmental clearance through implementation, where applicable.			
8	III. Definitions	6. Encumbrance	х	Clarified that other actions to demonstrate encumbrance include entering into an agreement to carry out work and that other forms of documentation not listed may be accepted.			
9	III. Definitions	9. Environmental Mitigation	xi	Clarified the definition of environmental mitigation to align with Caltrans' definition.			
10	III. Definitions	15. Lead Agency	xi	Clarified that the term "local jurisdiction" is synonymous with "administering agency" when referring to the entity responsible for the submission of the grant application.			
11	III. Definitions	17. Match Rate	xi	Added language to clarify that match commitments pledged by local agencies in calls for projects are to be fulfilled through cash contributions unless other acceptable methods are explicitly outlined in program specific guidelines.			
12	III. Definitions	18. Micro-Purchase	xi	Increased the amount of a micro-purchase from \$2,500 to \$5,000 to align with revisions to the OCTA Procurement Policies and Procedures approved by the OCTA Board on November 27, 2023.			
13	III. Definitions	21. Primary Implementation (PI) Report	xi	Clarified that the PI report is for the Regional Traffic Signal Synchronization Program (Project P).			
14	III. Definitions	22. Operations and Maintenance (O&M) Report	xii	Clarified that the O&M report is for the Regional Traffic Signal Synchronization Program (Project P).			
15	III. Definitions	23. Project Phase and Programming for RCP	xii	Combined the term "Project Phase" with the "Programming for RCP" term. Clarified that the term "project phase" refers to infrastructure projects. For the engineer phase, clarified that final design is included. For the ROW phase, clarified that ROW support is included and ROW engineering work may also be included. For the construction phase, clarified that utility relocation may be included if utility relocation work is being carried out by construction contractor. Updated "Planning and Implementation" to "Pre-construction" to be consistent with language commonly used to describe development or preconstruction capital phases.			

	2024 Comprehensive Transportation Funding Programs Guidelines (Off Cycle) - Proposed Changes List					
No.	Chapter	Section	Page No.	Proposed Change		
16	III. Definitions	24. Project Phase Completion	xiii	Added language to specify that two project phase completion dates may be provided for construction projects with required environmental mitigation work.		
17	III. Definitions	29. Scope Change	xiii	Added term and definition for "scope change" in response to an Internal Audit report.		
18	V. Precepts	Precept 6	xix	Clarified that pre-award authority is granted to funded transit projects upon Board approval of the M2 grant.		
19	V. Precepts	Precept 8	xix	Clarified that if agency work force is not being used, then consultants should be selected on a competitive bidding environment. However, if using local work force, additional provisions may apply in Chapter 9 Reimbursements.		
20	V. Precepts	Precept 17	XX	Changed term "extension" to "delay" for clarification and consistency.		
21	V. Precepts	Precept 18	xxi	Changed term "extension" to "delay" for clarification and consistency.		
22	V. Precepts	Precept 19	xxi	Specified that there will be one encumbrance date determined for each project phase excluding RCP and RTSSP projects (see precept 20).		
23	V. Precepts	Precept 20	xxi	Specified that there will be one encumbrance date determined for each RCP and RTSSP project phase and added precept for timely use for RCP and RTSSP projects to align with the M2 Ordinance timely-use of funds requirements, in response to recommendation by Internal Audit.		
24	V. Precepts	Precept 22	xxi	Updated web address for Call for Projects website.		
25	V. Precepts	Precept 23	xxi	Deleted sentence since SLPP funds are no longer programmed through the CTFP.		
26	V. Precepts	Precept 29	xxii	Increased construction support limit to 20 percent (20%) of M2 grant from 15 percent (15%) of eligible project cost.		
27	V. Precepts	Precept 30	xxii	Added language stating contract change orders cannot exceed ten percent (10%) "of eligible construction cost" and "whichever amount is higher" to clarify how the ten percent (10%) contract change order threshold will be calculated.		
28	Chapter 2	Programming Policies	2-5	Clarified that adjustments between PI and O&M phases can occur after programming approval for sixty calendar days after contract award, in order to reflect actual contract award amounts.		
29	Chapter 2	Programming Policies	2-6	Clarified that an agency must have a fully executed Letter Agreement prior to obligating funds unless project has been approved for pre-award authority.		
30	Chapter 2	Programming Policies	2-6	Removed TAC approval under scope change to avoid a hold in the approval process due to not meeting quorum.		
31	Chapter 2	Schedule Change Request	2-6	Deleted "extensions" and added "delays" for consistency and clarified that agencies shall provide documentation justifying the delay request.		
32	Chapter 2	Timely-Use of Funds	2-7	Updated language to be in line with revisions made under the precepts 19 and 20.		
33	Chapter 2	Project Advancements	2-7	Clarified that in instances when OCTA cannot approve advancement of M2 funds, local funds spent as part of project advancements may be used as match, as long as OCTA approves this revised arrangement.		
34	Chapter 6	Scope Reductions/ Modifications and Cost Savings	6-16	Added language on the scope change review and approval process for Project V grants.		
35	Chapter 6	Project Cancellations	6-17	Clarified that an agency may cancel service without OCTA Board approval.		
36	Chapter 7	Project Cost Estimate Form	7-8	Updated construction support percentage to align with revisions to Precept 29.		

	2024 Comprehensive Transportation Funding Programs Guidelines (Off Cycle) - Proposed Changes List					
No.	Chapter	Section	Page No.	Proposed Change		
37	Chapter 7	Utility Relocation	7-17, 7-34, 7-44	Revised the phrase "with an initial payment" to "at time of a request" due to not all agencies requesting an initial payment.		
38	Chapter 7	Ineligible Expenditures	7-18	Clarified rehabilitation and reconstruction expenses that would not be eligible to be consistent with Potentially Eligible Items section of the guidelines.		
39	Chapter 7	Ineligible Expenditures	7-18	For grade separation projects added "defined as new railroad and roadway grade separations".		
40	Chapter 8	2024 Call for Projects Project Definition Eligible Activities	8-3 & 8-8	Clarified that Caltrans does not need to be a participant of the Baseline Project in order for an application to claim Baseline participation.		
41	Chapter 8	Matching Funds	8-20	Updated construction support percentage to align with revisions to Precept 29.		
42	Chapter 9	Procedures for Receiving Funds	9-1	Clarified that the 75 percent (75%) initial payment is based on the CTFP grant share of the contract award or grant amount, whichever is less.		
43	Chapter 9	Payment Request	9-3	Deleted "an agency shall use the report checklist provided in the CTFP Payment Supplement see https://ocfundtracker.octa.net/report_payment_excel.asp) in order to determine the reporting and documentation requirements for initial payment requests" due to CTFP Payment Supplement packages no longer in use or supplied.		
44	Chapter 9	Payment Request	9-3	Added "checklist" to clarify that both the checklist and interactive electronic versions of all payment forms can be downloaded through the OCFundtracker database.		
45	Chapter 9	Payment Request	9-3	Clarified that the 75 percent (75%) initial payment is based on the CTFP grant share of the contract award or grant amount, whichever is less.		
46	Chapter 9	Payment Request	9-4	Clarified what is required for documentation for costs in ROW phase, added language for an allowance that agencies may submit equivalent documentation for OCTA's consideration on a case-by-case basis, and updated the initial payment language for ROW.		
47	Chapter 9	Calculation of Payment	9-5	Clarified that the 75 percent (75%) initial payment is based on the CTFP grant share of the contract award or grant amount, whichever is less.		
48	Chapter 9	Final Payment Documentation Requirements	9-6	Clarified that the final payment is based on the OCTA share of eligible costs or up to the grant amount.		
49	Chapter 9	Final Payment Documentation Requirements	9-7	Added "NTP" under documentation of the contract award as documentation needed for on-call consultants.		
50	Chapter 9	Final Payment Documentation Requirements	9-7	Deleted "the Division of Cost Form 10-6" and added it to "supportive materials shall equal the Division of Cost form 10-6 totals that are located in the final report form"		
51	Chapter 9	Final Payment Documentation Requirements	9-7	Clarified for Project O construction phases, overall project costs for projects in which 20 percent (20%) or greater of the overall cost is not attributable to the MPAH facility, will be prorated consistent with the ratio of MPAH benefits compared to non-MPAH benefits.		
52	Chapter 9	Final Payment Documentation Requirements	9-7	Clarified that jurisdiction shall submit the most recently updated final design plans or "as-built" plans.		
53	Chapter 9	Final Payment Documentation Requirements	9-7	Clarified what is required for justification that agency workforce is more cost effective and more timely.		

	2024 Comprehensive Transportation Funding Programs Guidelines (Off Cycle) - Proposed Changes List					
No.	Chapter	Section	Page No.	Proposed Change		
54	Chapter 9	Final Payment Documentation Requirements	9-7	Clarified what is required for documentation for costs in ROW phase, added language for an allowance that agencies may submit equivalent documentation for OCTA's consideration on a case-by-case basis and update the initial payment language for ROW.		
55	Chapter 9	Final Payment Documentation Requirements	9-8	Specified that before and after photographs for implementation and construction phases should be high quality resolution images in JPEG or PNG file formats in order to promote local jurisdiction improvements funded by M2.		
56	Chapter 9	Final Payment Documentation Requirements	9-11	Clarified what is required for justification that agency work force is more cost effective and more timely.		
57	Chapter 9	Final Payment Documentation Requirements	9-12	Clarified that utilized LFS funds shall be accounted for in the M2 Expenditure Report instead of the project final report.		
58	Chapter 9	Initial Payment Requests for Primary Implementation	9-13	Added "checklist" to clarify that both the checklist and interactive electronic versions of all payment forms can be downloaded through the OCFundtracker database.		
59	Chapter 9	Initial Payment Requests for Primary Implementation	9-14	Clarified that the 75 percent (75%) initial payment is based on the CTFP grant share of the contract award or grant amount, whichever is less.		
60	Chapter 9	Initial Payment Requests for Primary Implementation	9-14	Added parameters for "Before and After Project Photos" to be consistent with other CTFP programs.		
61	Chapter 9	Project X- Environmental Cleanup Program Reimbursement & Reporting Requirements	9-17	Deleted "the CTFP Payment Supplement provides instructions and sample forms for ECP (Project X) projects" due to CTFP Payment Supplement packages no longer in use or supplied.		
62	Chapter 9	Initial Payments	9-17	Clarified that the 75 percent (75%) initial payment is based on the CTFP grant share of the contract award or grant amount, whichever is less.		
63	Chapter 9	Initial Payments	9-17	Clarified the requirements for the PS&E certification.		
64	Chapter 9	Initial Payments	9-17	Clarified the requirements for the Initial Report Form.		
65	Chapter 9	Initial Payments	9-18	Clarified the requirements for the Location Map of Installation.		
66	Chapter 9	Final Report Process	9-18	Clarified that the final payment is based on the OCTA share of eligible costs or up to the grant amount.		
67	Chapter 9	Final Report Process	9-18	Added "NTP" under documentation of the contract award as documentation needed for on-call consultants.		
68	Chapter 9	Final Report Process	9-18	Clarified the requirements for the Final Report Form.		
69	Chapter 9	Final Report Process	9-19	Clarified the requirements for the Location Map of Installation.		
70	Chapter 10	Materials and Other	10-2	Updated evidence of reasonableness of price from \$1,000 to \$5,000 to align with micro-purchase threshold revisions.		
71	Chapter 10	Local Agency Work	10-2	Clarified justification for use of agency work force to ensure required justification is provided and on file.		
72	Chapter 11	Tier 1 Project Types	11-3	Added "with non-spraying heads" to irrigation systems retrofits in order to clarify the acceptable project types.		
73	Chapter 11	Reimbursements	11-5	Clarified that the 75 percent (75%) initial payment is based on the CTFP grant share of the contract award or grant amount, whichever is less.		
74	Chapter 11	Scope Reductions/ Modifications and Cost Savings	11-5	Updated scope change language to be consistent with Project V scope language.		
75	Chapter 11	Eligible Expenditures	11-13	Updated construction support percentage to align with revisions to Precept 29.		

	2024 Comprehensive Transportation Funding Programs Guidelines (Off Cycle) - Proposed Changes List					
No.	Chapter	Section	Page No.	Proposed Change		
76	Chapter 11	Eligible Expenditures	11-18	Updated construction support percentage to align with revisions to Precept 29.		
77	Chapter 11	Reimbursements		Clarified that the 75 percent (75%) initial payment is based on the CTFP grant share of the contract award or grant amount, whichever is less.		

#### Acronyms

Baseline Project – Countywide Baseline Project Board – Board of Directors Caltrans – California Department of Transportation CTFP – Comprehensive Transportation Funding Programs ECP – Environmental Cleanup Program LFS – Local Fair Share M2 – Measure M2 MPAH – Master Plan of Arterial Highways

NTP – Notice to Proceed

O&M – Operations and Maintenance

OCTA – Orange County Transportation Authority

PI – Primary Implementation PS&E – Plans, Specifications and Estimates RCP – Regional Capacity Program ROW – Right of Way RTSSP – Regional Traffic Signal Synchronization Program SLPP – State-Local Partnership Program TAC – Technical Advisory Committee TSC – Technical Steering Committee

# GUIDELINES EXCERPT COMPREHENSIVE TRANSPORTATION FUNDING PROGRAMS GUIDELINES

# **2024 CALL FOR PROJECTS**

Orange County Transportation Authority





#### TABLE OF CONTENTS

I.	Overviewv	i
Ba	ckgroundv	i
Gu	idelines Overviewv	i
II.	Funding Sources	i
Re	newed Measure Mvii	i
Sta	ite/Federal Programsix	K
Ca	II for Projectsix	K
III	. Definitions	K
IV.	Acronymsxiv	/
V.	Preceptsxix	K
Ch	apter 1 - Eligibility 1-1	L
Ov	erview 1-1	L
MP	AH Consistency Review and Amendment Process1-1	L
Ad	ditional Information Regarding MPAH1-2	2
Ch	apter 2 – Project Programming 2-3	3
	Program Consolidation2-3	3
Se	quential Programming Process – RCP2-3	3
Tie	red Funding 2-4	1
Fu	nding Projections – Call for Projects 2-4	1
Pro	pject Cost Escalation	ł
Pro	ogramming Adjustments 2-4	ł
Pro	pject Readiness	5
Pro	ogramming Policies 2-5	5
Scl	nedule Change Requests	5
Tin	nely-Use of Funds	7



Project Advancements 2-7
Semi-Annual Review 2-7
Environmental Cleanup Program Operations and Maintenance Reporting 2-9
Chapter 3 – Safe Transit Stops (Project W) 3-1
Purpose
Eligible Applicants
Application
Evaluation Criteria
Available Funding
Eligible Costs
Chapter 4 – Transit Extensions to Metrolink (Project S)
Fixed Guideways
Bus and Station Vans
Chapter 5 – Metrolink Gateways (Project T) 5-1
Chapter 5 – Metrolink Gateways (Project T) 5-1 Chapter 6 – Community-Based Transit/Circulators (Project V)
Chapter 6 – Community-Based Transit/Circulators (Project V)
Chapter 6 – Community-Based Transit/Circulators (Project V)
Chapter 6 – Community-Based Transit/Circulators (Project V)
Chapter 6 – Community-Based Transit/Circulators (Project V)
Chapter 6 – Community-Based Transit/Circulators (Project V)
Chapter 6 – Community-Based Transit/Circulators (Project V)       6-1         Overview       6-1         2024 Call for Projects       6-3         Applications       6-3         Application Process       6-3         Application Guidelines       6-4
Chapter 6 – Community-Based Transit/Circulators (Project V)       6-1         Overview       6-1         2024 Call for Projects       6-3         Applications       6-3         Application Process       6-3         Application Guidelines       6-4         Scoring Criteria       6-5
Chapter 6 – Community-Based Transit/Circulators (Project V)       6-1         Overview       6-1         2024 Call for Projects       6-3         Applications       6-3         Application Process       6-3         Application Guidelines       6-4         Scoring Criteria       6-5         Application Review and Program Adoption       6-7
Chapter 6 – Community-Based Transit/Circulators (Project V)       6-1         Overview       6-1         2024 Call for Projects       6-3         Applications       6-3         Application Process       6-3         Application Guidelines       6-4         Scoring Criteria       6-5         Application Review and Program Adoption       6-7         Funding Information       6-8



Agener Match Deminante
Agency Match Requirements
Eligibility Requirements
Reimbursements 6-15
Calculation of Payment 6-15
Project Cancellation
Audits
Chapter 7 – Regional Capacity Program (Project O)7-1
Overview
2024 Call for Projects
Applications
Attachments
Additional Information
Application Review Process
Funding
Arterial Capacity Enhancements (ACE) 7-15
Intersection Capacity Enhancements (ICE)
Freeway Arterial/Streets Transitions (FAST) 7-42
Regional Grade Separation Program (RGSP)
Chapter 8 – Regional Traffic Signal Synchronization Program (Project P)
Overview
2024 Call for Projects
Applications
Application Review and Program Adoption
Chapter 9 – Reimbursements and Reporting
Procedures for Receiving Funds9-1
Availability of Funds
Cancellation of Project
Project O - Regional Capacity Program Initial Payment
2024 Call for Projects iii As of 5/13/2024



Project O - Regional Capacity Program Final Report and Payment Process
Project P - Regional Traffic Signal Synchronization Program Reimbursements and Reporting Requirements
Project X - Environmental Cleanup Program Reimbursements & Reporting Requirements
Chapter 10 – Audits 10-1
Chapter 11 – Environmental Cleanup Program (Project X)
Tier 1 Grant Program 11-3
Tier 2 Grant Program 11-15
Exhibits
Exhibit IV-1 Coastal Zone Boundaryxiii
Exhibit 6-1 Point Breakdown & Application Checklist for Project V
Exhibit 6-2 Project V Sample Resolution6-16
Exhibit 7-1 ACE CTFP Application Checklist Guide7-5
Exhibit 7-2 ICE CTFP Application Checklist Guide7-6
Exhibit 7-3 FAST CTFP Application Checklist Guide
Exhibit 7-4 Sample Resolution for CTFP Projects
Exhibit 7-5 Standard MPAH Cross Sections
Exhibit 8-1 RTSSP Project P Application Checklist
Exhibit 8-2 RTSSP Sample Resolution8-23
Exhibit 11-1 ECP Tier 1 Scoring Criteria 11-8
Exhibit 11-2 ECP Tier 1 Sample Resolution
Exhibit 11-3 ECP Tier 2 Scoring Criteria 11-24
Exhibit 11-4 ECP Tier 2 Sample Resolution
Tables
Table 4-1 Point Breakdown for Project S (Fixed Guideway)         4-12
Table 4-2 Point Breakdown for Project S (Bus and Station Van)         4-13
Table 5-1 Point Breakdown for Project T         5-7



Table 6-1	Maximum Annual Project V Funding Allocation	. 6-8
Table 6-2	Project V Scoring Criteria	6-18
Table 7-1	Street Widening Selection Criteria	7-28
Table 7-2	Street Widening Point Breakdown	7-29
Table 7-3	Intersection Widening Selection Criteria	7-39
Table 7-4	Intersection Widening Point Breakdown	7-40
Table 7-5	Interchange Improvement Selection Criteria	7-50
Table 7-6	Interchange Improvement Point Breakdown	7-51
Table 8-1	RTSSP Point Breakdown	8-16



## I. Overview

On November 6, 1990, Orange County voters approved Measure M, a 20-year half-cent local transportation sales tax. All major transportation improvement projects and programs included in the original Measure M have been completed or are currently underway.

Expected growth demands in Orange County over the next 30 years will require agencies to continue to invest in transportation infrastructure projects. A collaborative effort between County leaders and the Orange County Transportation Authority (OCTA) identified additional projects to fund through an extension of the Measure M program. Voters approved Measure M2 (M2) on November 7, 2006. Ordinance No. 3 (Ordinance) outlines all programs.

#### Background

A robust freeway network, high occupancy vehicle & toll lanes, a Master Plan of Arterial Highways (MPAH), extensive fixed route and demand response bus service, commuter rail, and bicycle/pedestrian facilities comprise Orange County's transportation system. Future planning efforts are considering high speed rail service as part of a statewide system. Separate agencies manage and maintain each transportation component with a common purpose: mobility.

OCTA is responsible for planning and coordination of county regional transportation components. Local agencies generally oversee construction and maintenance of roadway improvements using a combination of regional and local funding sources derived from grants and formula distributions.

The Comprehensive Transportation Funding Programs (CTFP) represents a collection of competitive grant programs offered to local agencies. OCTA administers a variety of additional funding sources including M2, state/federal gas taxes, and Transportation Development Act (TDA) revenues.

#### **Guidelines Overview**

This document provides guidelines and procedures necessary for Orange County agencies to apply for funding of transportation projects contained within the CTFP through a simplified and consistent process. Each program has a specific objective, funding source and set of selection criteria detailed in separate chapters contained within these guidelines.

Guidelines are updated on a periodic basis in coordination with local agencies working through the Technical Steering Committee (TSC) and Technical Advisory Committee (TAC). Modifications to the guidelines are discussed in detail with the local agency



representatives during the TSC and TAC meetings held to review and approve the updated guidelines.

Additionally, OCTA may add, modify, or delete non-M2 programs over time to reflect legislative action and funding availability.



# **II. Funding Sources**

#### Renewed Measure M

M2 is a 30-year, multibillion-dollar program extension of the original Measure M (approved in 1990) with a new slate of planned projects and programs. These include improvements to the County freeway system, streets and roads network, expansion of the Metrolink system, more transit services for seniors and the disabled as well as funding for the cleanup of roadway storm water runoff.

OCTA shall select projects through a competitive process for the Regional Capacity Program (RCP) (Project O), the Regional Traffic Signal Synchronization Program (RTSSP) (Project P), the various transit programs (Projects S, T, V and W), and the Environmental Cleanup Program (ECP) (Project X). Each program has a specific focus and evaluation criteria as outlined in the guidelines.

OCTA shall distribute Local Fair Share (LFS) Program (Project Q) funds on a formula basis to eligible local agencies. The program receives 18 percent (18%) of Net Revenues. The formula is based upon three components:

- Fifty percent (50%) based upon population
- Twenty-five percent (25%) based upon centerline miles on the existing MPAH
- Twenty-five percent (25%) based upon local agency's share of countywide taxable sales

Projects that are wholly funded by M2 LFS revenues and/or local sources are not subject to a competitive process. However, program expenditures must maintain certain criteria as outlined in the Ordinance and M2 Eligibility Guidelines. Local agencies must conform to annual eligibility requirements in order to receive LFS funding and participate in the CTFP funding process. Key requirements include:

- Timely use of funds (expend within three years of receipt)
- Meet maintenance of effort requirements
- Use of funding on transportation activities consistent with Article XIX of the California Constitution (Article XIX) unless otherwise allowed by the M2 Ordinance
- Include project in seven-year Capital Improvement Plan (CIP)
- Consistency with MPAH, Pavement Management Program, and Signal Synchronization Master Plan

As indicated above, M2 LFS revenues are subject to timely-use of funds provisions (must be expended within three years of receipt). If an agency is unable to meet this provision, an extension of up to 24 months can be granted. Requests for extension <u>on for</u> the timely use of M2 Fair Share revenues will be made as part of the Semi-Annual Review (SAR)



process. In addition to a written request, the agency will also submit an expenditure plan of how the funds will be expended.

#### State/Federal Programs

OCTA participates in state and federal transportation funding programs based on competitive and formula distributions. OCTA typically earmarks this funding for major regional transportation projects. From time to time, OCTA may set aside funding, where permitted, for use by local agencies through a competitive selection process. If state and federal funds are provided, the funds would not flow through OCTA, except in very rare circumstances, but would be allocated directly by the state or federal agency to the local agency.

#### **Call for Projects**

OCTA issues calls for projects annually or on an as needed basis. Secure revenue sources, such as M2, will provide funding opportunities on an annual basis. OCTA will update program guidelines and selection criteria periodically. OCTA may offer limited opportunity funding, such as a state-wide bond issuance or federal grants, consistent with funding source requirements. OCTA may conduct concurrent calls for projects when necessary. Detailed funding estimates, General funding availability, application submittal processes and due dates will be updated for each call for projects. Information required to participate in the call for projects will be- and will be included and updated in Section V of these guidelines.



# **III. Definitions**

- <u>1.</u> The term "agency," "agencies," "local agency," <u>"local jurisdiction"</u> –or any form thereof shall be described in Precept 2.
- 2. The term "construction support" includes construction engineering which is design carried out during construction, construction management, project management, materials testing, design support, and/or other specific activities that are carried out during construction and are related to but are not directly construction activities.
- 1.3. The term "construction" or "construction activities" typically means the building of something or may mean reconstruction of something and also includes any activities that directly allow for the building of something such as equipment mobilization, clearing a site including waste removal and other similar activities that make construction within an area possible. There may be multiple contracts and/or agency workforce involved in construction but there is usually one primary contract.
- 2.4. "Competitive funds" refers to funding grants received through the Comprehensive Transportation Funding Programs (CTFP).
- 3.5. The term "complete project" as in the entire project, is inclusive of acquiring environmental documents, preliminary engineering, final design/engineering, right-of-way (ROW) acquisition, construction, and construction engineeringsupport for infrastructure projects and may also mean the timeframe outlined in the grant for transit operations, or the acquisition and acceptance of equipment or vehicles which is then used for the intended transportation need.
- **4.6.** The term "cost overrun" in reference to projects awarded through the CTFP shall refer to any and all costs beyond the original estimate that are necessary to complete the approved project scope.
- 5.7. The term "encumbrance," or any variation thereof shall mean the execution of a contract or other action (e.g., <u>entering into a cooperative agreement to carry out work</u>, city council award of a primary contract, or issuance of a purchase order and/or Notice to Proceed [NTP]) or other acceptable documentation for work to be funded by Net Revenues.
- 6.8. The term "escalation" or "escalate" is the inflationary adjustment, as determined by the Engineering News Record (ENR) Construction Cost Index (CCI) 20-city average, added to the application funding request (current year basis) for ROW and construction phases (see Precept 12).



- 7.9. The term "environmental mitigation" is<u>referred to as required the process by which</u> project proponents apply measures to avoid, minimize, or compensate for the adverse effects and environmental impacts resulting from their projects. Environmental mitigation may include environmental clean-up/preservation measures made as part of that project's environmental clearance and are typically included in the overall project scope of work. Environmental mitigation may be carried out as part of or immediately following construction phase.
- 8.10. For the purpose of these guidelines, the terms "excess right-of-way" and "surplus right-of-way" shall interchangeably refer to ROW acquired for a specific transportation purpose that is not needed for that purpose. ROW designation shall be acknowledged by applicant to OCTA within sixty (60) calendar days of designation. Furthermore, surplus property plan must also be provided to OCTA at time of designation.
- 9.11. The term "Fast Track" shall refer to projects that apply for both planning and implementation phase funding in a single competitive application/call for projects.
- 10.12. The term "Fully Burdened Labor Rates" include Workforce Labor Rate (WFLR) plus overhead (see Chapter 9).
- **11.13.** The term "funding grant," "grant," "project funding," "competitive funds," <u>or</u> "project programming" shall refer to the total amount of funds approved by the Board through the CTFP competitive process.
- 12.14. The term "Gap Closure" shall refer to the construction of a roadway to its full MPAH build-out for the purpose of connecting two existing ends of that roadway by filling in a missing segment or for completing the terminus of an MPAH roadway. This applies to increased roadway capacity only as it relates to vehicular traffic.
- 13.15. The term "implementing agency" is the agency responsible for managing the scope, cost and schedule of the proposed project as defined in the grant application.
- 14.16. The term "lead agency" or "administering agency" shall refer to the agency responsible for the submission of the grant application.
- 15.17. The term "Master Funding Agreements" or any form thereof shall refer to cooperative funding agreements described in Precepts 3 and 4.
- 16.18. The term "match rate", "local match", "local matching funds", or any variation thereof, refers to the match funding that an agency is pledging through the competitive process and disposed of through procedures in Chapter 9. Unless otherwise specifically defined in program specific guidelines, this term refers to the cash contribution that is expected from the local agency in terms of dollars and cost share.



- 17.19. A "micro-purchase" is any purchase that does not exceed \$2,5005,000. For the purposes of proof of payment, only an <u>approved</u> invoice is required.
- 18.20. The term "obligate", or any variation thereof shall refer to the process of encumbering funds.
- 19.21. "OCFundtracker" refers to the online grant application and payment system used by OCTA to administer the competitive programs awarded through the CTFP. Refer to <u>https://ocfundtracker.octa.net/</u>.
- 20.22. "Primary Implementation (PI) Report" refers to the report required at the end of the PI phase for the Regional Traffic Signal Synchronization Program (RTSSP). It is a technical report that documents the work completed during the PI phase, which contains the Before and After Study. This The PI Report is a separate report from the project final report required by the M2 Ordinance, Attachment B, Section\_-III.A.9.
- 21.23. "Operations and Maintenance (O&M) Report" refers to the report required at the conclusion of <u>the</u> O&M phase <u>for the RTSSP (Project P)</u>. It is a technical report that documents the work completed during <u>the</u> O&M phase. This is a separate report from the project final report required by the M2 Ordinance, Attachment B, Section III.A.9.
  - The term "project phase" or any form thereof shall refer to the three distinct project phases (engineering, right-of-way, and construction) for infrastructure projects that OCTA funds through the CTFP. Additionally, the "engineering phase" shall-includes the preparation of environmental documents, preliminary engineering, final design or engineering and ROW engineering. The "ROW phase" shall includes ROW support, ROW acquisition, utility relocation and adjustment to private property as contained in the ROW agreements, private improvements taken, Temporary Construction Easements (TCE), severance damages, relocation costs that are the legal obligation of the agency, as well as loss of good will, fixtures and equipment including legal cost and may include ROW engineering work. The "construction phase" shall-includes construction and construction engineeringsupport and may also include utility relocation if that is being carried out by the construction contractor. A fourth phase defined as "Operations & Maintenance" applies to select programs and is described more fully in the applicable program chapter.
- <del>22.</del>—
- 23.24. Programming for RCP (Project O) follows a sequential process related to Preconstruction Planning and Implementation elements as described more fully in Chapter 2. Pre-construction The Planning step includes environmental evaluation, planning and engineering activities. The Implementation step includes ROW and construction activities.



- 24.25. The term "project phase completion" refers to the date that the local agency has paid the final contractor/consultant invoice (including retention) for work performed and any pending litigation has been adjudicated for the engineering phase or for the ROW phase, and all liens/claims have been settled for the construction phase. The date of project phase completion will begin the 180-day requirement for the submission of a project final report as required by the M2 Ordinance, Attachment B, Section III.A.9. For projects that include environmental mitigation there may be two project phase completion dates. Either date may be used for the 180-day requirement for the submission of a final report.
- 25.26. The term "Public-Private Partnerships" is defined as direct financial contributions, sponsorships or ROW dedications for eligible program activities.
- 26.27. The term "reasonable" in reference to project phase costs shall refer to a cost that, in its nature and amount, does not exceed that which would normally be incurred under the circumstances prevailing at the time the decision was made to incur the cost. Factors that influence the reasonableness of costs: whether the cost is of a type generally recognized as ordinary and necessary for the completion of the work effort and market prices for comparable goods or services.
- 27.28. The term "savings" or "project savings" in reference to projects awarded through the CTFP are any grant funds remaining on a particular project phase after all eligible items within the approved project scope have been reimbursed.
- 29. The term "scope change" or "scope modification" is defined as a material change to the original project scope committed to by the local agency in the project application approved by the Board for M2 grant funding.
- 28.30. "Sustainability", as it applies to capacity enhancing infrastructure projects, refers to project elements that support environmental benefits such as use of renewable or recycled resources.
- 29.31. The term "Workforce Labor Rates (WFLR)" include direct salaries plus direct fringe benefits.
- 30.32. The term "offset intersection" or "offset signal" refers to traffic signalized intersections on the MPAH that are within 2,700 feet from either direction of the project corridor (Project P Only).



# **IV. Acronyms**

- AADT Average Annual Daily Traffic
- ACE Arterial Capacity Enhancements
- ADA Americans with Disabilities Act of 1990
- ADT Average Daily Trips
- A/E Architectural/Engineering
- APIRI Applications Programming Interface with Referenced Implementations
- ATC Advanced Transportation Controller
- ATMS Advanced Transportation Management System
- **BMP** Best Management Practices
- B/RVH Boardings Divided by the Revenue Vehicle Hours
- C2C Center-to-Center Communication
- CASQA California Stormwater Quality Association
- CAPPM Cost Accounting Policies and Procedures Manual
- CCI Construction Cost Index
- CCTV Closed Circuit Television
- CDS Continuous Deflection Separator
- CFS Climate Forecast System
- CE Categorical Exclusion
- CEQA California Environmental Quality Act
- CIP Capital Improvement Program
- CPI Catchment Prioritization Index
- CS Customer Satisfaction
- CSPI Corridor System Performance Index
- CTC California Transportation Commission
- CTFP Comprehensive Transportation Funding Programs
- ECAC Environmental Cleanup Allocation Committee
- ECP Environmental Cleanup Program
- EIR Environmental Impact Report

#### 2024 Call for Projects

As of 5/13/2024





- ENR Engineering News Record
- EVP Emergency Vehicle Preempt
- FAST Freeway Arterial/Streets Transition
- FTA Federal Transit Administration
- FY Fiscal Year
- GIS Geographic Information System
- GTFS General Transit Feed Specification
- GSRD Gross Solid Removal Device
- HAWK High-Intensity Activated Crosswalk Signaling Systems
- HCM Highway Capacity Manual
- ICE Intersection Capacity Enhancements
- ICU Intersection Capacity Utilization
- ID Identification
- IRWMP Integrated Regional Water Management Plan
- ITS Intelligent Transportation System
- LFS Local Fair Share
- LID Low-Impact Development
- LOS Level of Service
- M2 Measure M2
- MG/yr Megagrams per Year
- MPAH Master Plan of Arterial Highways
- MUTCD Manual on Uniform Traffic Control Devices
- ND Negative Declaration
- NDS National Data & Surveying Services
- NEPA National Environmental Policy Act
- NTP Notice to Proceed
- O&M Operations and Maintenance
- OCTA Orange County Transportation Authority
- OCTAM Orange County Transportation Analysis Model

#### 2024 Call for Projects

As of 5/13/2024



- OTP On-Time Performance
- PA/ED Project Approvals/Environmental Documentation
- PCI Pavement Condition Index
- PI Primary Implementation
- PSR Project Study Report
- PS&E Plan, Specification and Estimate
- PUC Public Utilities Commission
- RCP Regional Capacity Program
- RGSP Regional Grade Separation Program
- RTSSP Regional Traffic Signal Synchronization Program
- ROADS Roadway Operations and Analysis Database System
- ROW Right-of-Way
- RVH Revenue Vehicle Hours
- SAR Semi-Annual Review
- SBPAT Structural BMP Prioritization Analysis Tool
- SLPP State-Local Partnership Program
- TAC Technical Advisory Committee
- TCE Temporary Construction Easement
- TCIF Trade Corridors Improvement Funds
- TDA Transportation Development Act
- TMC Traffic Management Center
- TNC Transportation Network Companies
- TOC Traffic Operations Center
- TPC Total Project Cost
- TPI Transportation Priority Index
- TSC Technical Steering Committee
- TSP Transit Signal Priority
- UPS Uninterruptible Power Supply
- UTDF Universal Traffic Data Format

#### 2024 Call for Projects

As of <u>5/13/2024</u>



- v/c Volume/Capacity
- VMT Vehicle Miles Traveled
- WFLR Workforce Labor Rates
- WQLRI Water Quality Load Reduction Index



This page intentionally left blank



# V. Precepts

The OCTA Board of Directors (Board) approved these guidelines on March 22, 2010. The guidelines subsequently have been amended and approved by the Board as needed. The purpose is to provide procedures that assist in the administration of the CTFP under M2 where other superseding documents lack specificity. OCTA, or an agent acting on the authority's behalf, shall enforce these guidelines.

- All eligible Orange County cities and the County of Orange <u>(County)</u> may participate in the M2 competitive programs and federal funding programs included in the CTFP. Other agencies (e.g., California Department of Transportation <u>[Caltrans]</u> or local jurisdiction) may participate on a project; however, one local agency shall be designated as the implementing agency, shall be responsible for all funding requirements associated with the project, and shall be the recipient of funds through the program.
- 2. To participate in the CTFP, OCTA must declare that an agency is eligible to receive M2 Net Revenues which include LFS distributions. Failure to meet minimum eligibility requirements after programming of funds will result in deferral or cancellation of funding.
- 3. The lead agency must execute a Master Funding Agreement with OCTA. OCTA and lead agencies will periodically amend the agreement via letter to reflect funding changes through competitive calls for projects.
- 4. A separate cooperative funding agreement will be issued for Project V funded projects and any OCTA-led Project P (RTSSP) funded projects.
- 5. An agency must have a fully executed letter agreement prior to the obligation of funds. Local agencies may be granted pre-award authority for M2 funded projects. Local agencies, at their own risk, may use this pre-award authority to obligate funds for an M2 funded project prior to the programmed year. Expenditures <u>actualized</u> prior to the Board approved programmed year will not be eligible for reimbursement (see Chapter 9).
- 6. For transit programs not covered by the letter agreement process (e.g., Projects S, V, and W), pre-award authority is granted upon Board approval of the funding grant. See Precept 5 above for pre-award authority provisions.
- 7. Local agencies shall scope projects, prepare estimates, and conduct design in cooperation with and in accordance with the standards and procedures required by the local agencies involved with the project (e.g., Caltrans, County, state/federal resource agencies).
- 8. <u>If not using agency workforce, l</u>ocal agencies should select consultants based upon established contract management and applicable public contracting practices, with



qualification-based selection for architectural/engineering (A/E) services, and competitive bidding environments for construction contracts in accordance with the Public Contracts Code. Agencies must meet procurement and contracting requirements of non-M2 funding sources which may exceed those identified in the CTFP. <u>See Chapter 9 if using local workforce.</u>

- 9. Based upon funding availability, a "Call for Projects" shall be considered annually but may be issued less frequently.
- 10. In each call cycle, OCTA shall program projects for a three-year period, based upon an estimate of available funds.
- 11. OCTA will base funding grants on project cost estimates including up to 10 percent (10%) contingency for construction. During the programming process, OCTA adds an inflationary adjustment, as appropriate.
- 12. OCTA shall escalate project grants for years two and three for ROW and construction phases only. OCTA will base escalation rates on the <u>Engineering News Record (ENR)</u> CCI 20-city average.
- 13. Match rate commitments identified by implementing agencies in the project grant application shall remain constant throughout the funded project phase. This includes projects where the programming has been escalated for future years. OCTA and implementing agencies shall not reduce match rate commitments or split the match rate by phase. Actual project contributions by the local agency or OCTA are dependent on final project costs and may not be equal to the match rate if a local agency overmatch exists. Local agency contributions may exceed the committed local match rate in the event of cost overruns. OCTA will not increase the funding grant to cover cost overruns. Ineligible expenditures cannot be considered when calculating the local match rate.
- 14. Where a project experiences savings, the local match percentage must be maintained.
- 15. OCTA shall program funds by fiscal year for each phase of a project.
- 16. A grant for a specific project shall be cancelled if the funds are not encumbered within the fiscal year the funds are programmed, unless the OCTA Board has granted a delay.
- 17. Implementing agencies may request a one-time delay not exceeding a total of 24 months per project grant. Agencies shall justify this request, receive City Council/Board of Supervisor concurrence, and seek approval of OCTA staff, the TAC, and the Board as part of the SAR process. Extension <u>Delay</u> requests must be received no less than ninety (90) calendar days prior to the encumbrance deadline and are not permitted for projects that seek "fast track" grants.



- 18. An administrative <u>delay time extension</u> may be granted for expiring M2 funds for a project that is clearly engaged in the procurement process (advertised but not yet awarded).
- <u>19.</u> Funds that have been encumbered shall be used in a timely fashion. For project phases (for RCP and RTSSP projects see paragraph below), excluding ROW, funds will expire after 36 months from encumbrance. For the ROW phase, funds will expire after 36 months from the date of the first offer letter and/or, if contract services are required, 36 months from the contract NTP. Extensions up to 24 months may be granted through the SAR process. Extension requests must be received no less than ninety (90) calendar days prior to the encumbrance deadline.

Funds that have been encumbered shall be used in a timely fashion. There shall be one encumbrance date determined for each project phase. For project phases (excluding Projects O and P), funds must be expensed within 36 months from encumbrance. Funds extensions up to 24 months may be granted through the SAR process. Extension requests must be received prior to the expenditure deadline. See Precept 20 for Project O and Project P.

- 19.20. For Project O and Project P, funds that have been encumbered shall be used in a timely fashion. There shall be one encumbrance date determined for each project phase. For project phases, local agencies have at least 36 months from encumbrance to complete a project phase and expend the funds. -For project phases expected to be longer than 36 months, funds must be expensed within 6 months from the scheduled completion date for that project phase. This schedule information is provided within the application. As an example, if an agency indicates construction will be completed within 40 months from encumbrance, the agency would have 46 months to complete the phase or request an extension. Funds extensions up to 24 months may be granted through the SAR process. Extension requests must be received prior to the expenditure deadline. For Project O construction phase funds, participating environmental mitigation activities (see Precept 27) may be reimbursed up to 48 months after adopted Notice of Completion (NOC), contingent upon verification of environmental mitigation requirements.
- **20.21.** Preliminary Engineering allocations can be programmed in two different fiscal years depending on the project schedule and when certain engineering costs will need to occur during the project development and implementation phases. Local agencies can issue a separate NTP on a single contract to ensure compliance with the timely use of funds requirement. Local agencies may also issue separate contracts for the funds programmed in different fiscal years. Local agencies are required to obligate the funds within the same fiscal year of the programming or request a delay at least 90 days prior to the obligation deadline.



- 21.22. For all construction projects awarded CTFP funds in excess of \$500,000 and/or exceeding a 90-day construction period schedule, the local agency shall install and remove signage in accordance with OCTA specifications during the construction period. The implementing agency shall request OCTA furnished signage. OCTA signage specifications can be found on the Call for Projects website (https://www.octa.net/pdf/CTFP Project O SignageRequirements.pdf). Agencies will be required to certify that these signage requirements have been met as part of the initial payment process (see Chapter 9).
- 22.23. OCTA shall reprogram funds derived from savings or project cancellation based upon final project status. An implementing agency may request to transfer 100 percent (100%) of savings of M2 funds between the phases within a project with approval from the TAC and Board. Funds can only be transferred to a phase that has already been awarded competitive funds. Such requests must be made prior to the acceptance of a final report and submitted as part of a SAR. State-Local Partnership Program (SLPP) funds are not eligible for transfer of savings. Agencies may only use savings as an aid for unanticipated cost overruns within the approved scope of work.
- 23.24. Where the actual conditions of a roadway differ from the MPAH classification (e.g., number of through lanes), OCTA shall use the actual conditions for the purposes of competitive scoring. An agency may appeal to the TAC to request that the MPAH classification be adjusted/reconsidered.
- 24.25. For the purpose of calculated Level of Service (LOS), the capacity used in the volume over capacity calculation shall be 100 percent (100%) capacity, or LOS level "E". Intersection Capacity Utilization (ICU) calculations shall use 1,700 vehicles per hour per lane with a .05 clearance interval.
- 25.26. OCTA shall consider matching fund credit(s) for an implementing agency's proposed projects current and applicable environmental clearance expenditures. OCTA will review and consider these expenditures on a case-by-case basis at the time of funding approval.
- 26.27. An approved CTFP project may be determined ineligible for funding at any time if it is found that M2 funding has replaced all or a portion of funds or commitments that were to be provided by other sources such as: development conditions of approval, development deposits, fee programs, redevelopment programs or other dedicated local funding sources (i.e., assessment districts, community facilities districts, bonds, certificates of participation, etc.). Appeals may be made in accordance with Precept 39.
- 27.28. OCTA may fund environmental mitigation, up to 25 percent (25%) of the total eligible project cost by phase, as required for the proposed project contained in the



environmental document. Participating environmental mitigation expenditures are eligible for funding under certain programs, but not all.

<u>29.</u> Construction Engineering, Construction Management, Materials Testing, Engineering Support and/or Project Management shall not exceed 15 percent (15%) of the total eligible project cost based upon the engineers' estimate. The cap is applied to the sum of eligible expenses, contract change orders (within the scope of work), equipment and materials (e.g., eligible traffic signal equipment). Note: For the Project X Tier I program only, local agencies may include final design.

Construction support may be reimbursed up to 20 percent (20%) of the total M2 grant, with costs subject to the match requirements. Construction activities carried out by local agency workforces are not considered construction support.

- 28.30. Contract change orders are only eligible for reimbursement of work\_<u>due to</u> unforeseen changed conditions within the original scope of work and not exceeding 10 percent (10%)–<u>of eligible construction costs or</u> contingency provided in the application cost estimate, <u>whichever amount is higher</u>.
- **29.31.** OCTA shall evaluate "whole" projects during the initial review process. Subsequent phase application reviews shall not include prior phases in the evaluation unless locally funded and pledged as a match and are subject to OCTA verification. The criteria for ranking project applications is included in these guidelines as part of each program component chapter.
- 30.32. Projects that receive competitive CTFP funds shall not use other M2 competitive funds as a local match source. Lead agencies may request project consolidation. The TAC and Board must approve consolidation requests. OCTA shall use the weighted average match rate of the consolidated project's individual segments.
- 31.33. OCTA shall conduct a SAR of all active CTFP projects. All agencies shall participate in these sessions through a process established by OCTA. Currently, OCTA administers the SAR through OCFundtracker. OCTA's intent is to: 1) verify project schedule, 2) confirm project's continued viability, 3) discuss project changes to ensure successful and timely implementation, 4) request sufficient information from agencies to administer the CTFP, and 5) address any potential issues with external fund sources committed as match against the competitive funds.
- 32.34. For any project experiencing cost increases exceeding 10 percent (10%) of the originally contracted amount, a revised cost estimate must be submitted to OCTA as part of the SAR process. This is applicable even if the increase is within the overall grant amount.
- 33.35. Agencies shall submit payment requests to OCTA in a timely fashion. Agencies may request an initial payment for M2 (generally up to 75 percent (75%) of programmed amount or eligible expenditures, see Chapter 9) once the funds have



been encumbered. The final 25 percent (25%) of the available programmed balance will be released upon the submission of an approved final report.

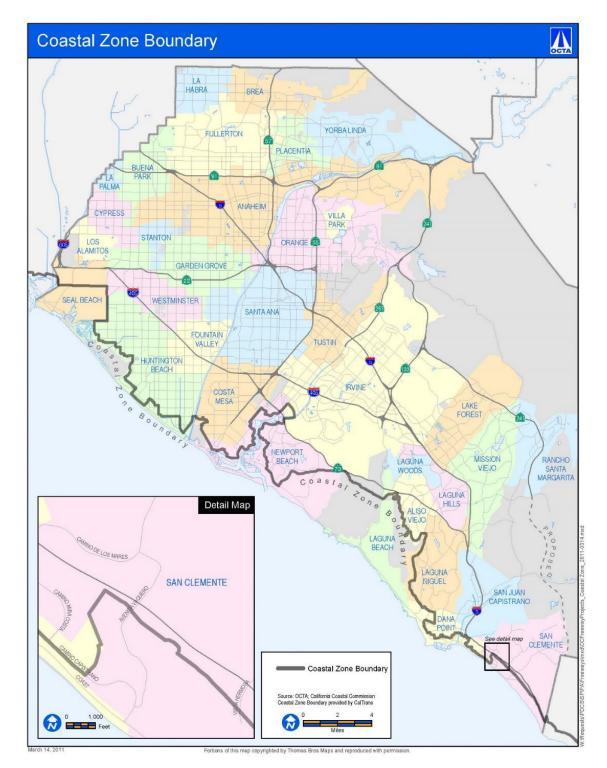
- **34.**<u>36.</u> For situations where a grant amount exceeds \$2,000,000, the amount withheld pending the submittal of an approved final report shall be capped at \$500,000 per project phase but shall in no case be less than 10 percent (10%) of the grant or the contract amount, whichever is less. Should the 75 percent/25 percent (75%/25%) payment distribution ratio result in a final payment retention that exceeds \$500,000, the payment percentages will be adjusted to meet the \$500,000 cap until the 10 percent (10%) threshold is reached. At no time will the final payment retention be less than 10 percent (10%).
- 35.37. When a project phase is complete, an agency <u>should shall</u> notify OCTA in writing within thirty (30) calendar days of completion. The date of project phase completion will begin the 180-day requirement for the submission of a project final report as required by the M2 Ordinance, Attachment B, Section III.A.9.
- 36.38. An agency shall provide final accounting in an approved final report format (see Chapter 9) within 180 calendar days of project phase completion. The process for untimely final reports is described in Chapter 9. Failure to provide a final accounting shall result in repayment of applicable M2 funds received for the project phase in a manner consistent with the Master Funding Agreement. Projects funded with M2 funding require a project final report within 180 calendar days of project phase completion as part of eligibility compliance. Failure to meet eligibility requirements, including submittal of final reports within 180 calendar days of project phase completion may result in suspension of all net revenues including fair share funds.
- 37.39. The payment distribution ratio referenced in Precept 35 may be modified to a reimbursement process, at the discretion of the Board, in the event that financing, or bonding is required to meet OCTA's cash flow needs.
- 38.40. Agencies may appeal to the TAC on issues that the agency and OCTA staff cannot resolve. An agency may file an appeal by submitting a brief written statement of the facts and circumstances to OCTA staff. The appellant local agency must submit a written statement which proposes an action for TAC consideration. The TSC shall recommend specific action for an appeal to the TAC. The Board shall have final approval on appeals.
- 39.41. Projects within the Coastal Zone Boundary, as a requirement of a Coast Development Permit, may be required to replace existing on-street parking on a one-for-one basis for spaces removed as a result of a roadway widening project. ROW costs to replace the existing on-street parking can be considered mitigation for coastal zone cities only (see exhibit IV-1). The mitigation activities can be covered up to 25 percent (25%) of the total eligible cost consistent with Precept 27.



Jurisdictional boundaries are more fully described in the Public Resource Code, Division 20, California Coastal Act (2016) Sections 30168 & 30169. OCTA staff will work with the local agency staff during the project application process to determine eligibility of these costs and to identify any excess ROW that will require a disposal plan. OCTA and the local agency will also establish any savings that will revert back to the Measure M Program after project completion. The cost of right of-way required to replace parking should be fair and reasonable in comparison to the total cost of the project.



Exhibit IV-1





This page intentionally left blank



# **Chapter 1 - Eligibility**

# Overview

To apply for the CTFP, local agencies must fulfill an annual eligibility process. OCTA established this process to ensure that improvements are consistent with regional plans. The cities and county approved a process reflecting the eligibility criteria found in Measure M. Eligibility packages are due to OCTA by June 30 of each year.

In order to receive CTFP and M2 LFS funds, OCTA must deem agencies as eligible. OCTA shall annually distribute an eligibility information package to local agencies. Below is a brief list of requirements:

- Adoption of a Capital Improvement Program (CIP)
- Adoption of a General Plan Circulation Element which does not preclude implementation of the MPAH
- Adoption of a Pavement Management Plan (PMP)
- Adoption of a Local Traffic Signal Synchronization Plan (LSSP)
- Satisfied Maintenance of Effort requirements
- Approved agreement to expend funds within three years of receipt (based upon award date for competitive M2 projects and based on the date OCTA issues check to local agency for LFS and Senior Mobility Programs)
- Adopt an annual Expenditure Report
- Submit Project Final Report for all Net Revenue projects

The M2 Eligibility Guidelines outline the eligibility requirements in detail. OCTA updates the Eligibility Preparation Manual annually and encourages agencies to use it as a reference when preparing items to meet eligibility requirements (see <a href="http://www.octa.net/pdf/M2EligibilityGuidelines.pdf">http://www.octa.net/pdf/M2EligibilityGuidelines.pdf</a>). Agencies will submit a CIP through an electronic database application (see <a href="http://ocfundtracker.octa.net">http://ocfundtracker.octa.net</a>). OCTA develops a manual and workshops to prepare local agency staff for the annual eligibility process.

#### **MPAH Consistency Review and Amendment Process**

Through a transfer agreement with the County of Orange, OCTA assumed responsibility for administering the MPAH starting in mid-1995. As the administrator, OCTA is responsible for maintaining the integrity of the MPAH through coordination with cities and the County and shall determine an agency's consistency with the MPAH. In order to provide a mechanism to communicate MPAH policies and procedures, OCTA prepared the Guidance for the Administration of the Orange County Master Plan of Arterial Highways (see <a href="http://www.octa.net/pdf/mpah\_guidlines.pdf">http://www.octa.net/pdf/mpah\_guidlines.pdf</a>). The guidance document is to assist OCTA, the County, and the cities of Orange County to maintain the MPAH as a vital

#### 2024 Call for Projects

As of 5/13/2024



component of transportation planning in the County. The guidance document outlines, in detail, the MPAH consistency review and amendment process. Agencies can find contact information for OCTA staff assigned to MPAH administration in the manual.

#### Additional Information Regarding MPAH

The agency's General Plan Circulation Element must be consistent with the MPAH. In order for an agency's circulation element to be consistent with the MPAH, it shall have a planned-carrying capacity equivalent to the MPAH for all MPAH links within the agency's jurisdiction. "Planned capacity" shall be measured by the number of through lanes on each arterial highway as shown on the local circulation element. Agencies are not considered "inconsistent" as a result of existing capacity limitations on arterials which are not yet constructed to the circulation element design.

The agency must also submit a resolution attesting that no unilateral reduction in lanes has been made on any MPAH arterials. For a sample resolution, see the <u>Measure M2</u> <u>Eligibility Guidelines</u>.



# **Chapter 2 – Project Programming**

#### Program Consolidation

The M2 RCP improvement categories (see Chapter 7) will combine projects into one application review process. The programs of the CTFP will act as the project funding source. The consolidation of programs will help eliminate confusion among the various requirements and allow the greatest flexibility for programming projects. Other funding programs (Projects S, T, V, W, and X) have similar eligibility requirements, but OCTA will evaluate and approve these projects through a separate process.

# Sequential Programming Process – RCP

Timely and efficient use of funding is a critical success factor for the CTFP. Historically, agencies were encouraged to develop long term projects spanning three or more years which often led to delays in implementing final project phases. This dynamic led to larger-than-anticipated funding program cash balances and an inability to fund smaller time sensitive projects in the interim.

In response to concerns raised by the Board and the Taxpayers Oversight Committee responsible for M2 oversight, OCTA will use annual calls that serve a near term programming window (3 years), as well as a sequential funding approach for M2 projects. OCTA expects this new approach to aid in a timelier use of funding and limit the potential for unanticipated project completion delays inherent with long lead time projects.

Sequential funding is a two-step process. Step One, also known as the planning phase, includes funding requests for planning/environmental, engineering and ROW engineering activities. Step Two, also known as the implementation phase, includes ROW engineering/acquisition and construction activities. ROW engineering can be requested in either the planning or implementation phases. Projects must complete the planning phase before an agency requests implementation phase funding during a call for projects. Exceptions to this rule include the following:

• An agency may request implementation funding prior to completion of the planning phase if the jurisdiction can demonstrate that the planning phase activities are underway, are substantially complete and the agency will complete the activities within six months of the start of the new phase programmed year.

OR

• An agency may request a Fast Track approach, seeking funds for planning and implementation phase at the same time. The agency must demonstrate that the policy variance is necessary due to the project schedule and waiting until the next annual call for projects to apply for implementation phase funding presents undue hardship or could jeopardize the overall project delivery and milestones. The



agency will waive the opportunity to request a project delay under this approach. The Fast Track approach is permitted only for projects that do not have ROW acquisition needs. If seeking engineering funds, the local agency must have received environmental clearance and demonstrate that all necessary easements and titles are in place for local agency use. Under no circumstances will the Fast Track option be considered for local agency convenience as this could delay implementation of other projects that are shelf ready.

Each call for projects will cover a three-year period that overlaps subsequent future cycles. Funding targets for each cycle are based upon prior funding commitments, anticipated revenues, reprogramming of unused grants (cancellations and savings), and a set aside for future funding cycles.

As part of each call for projects, OCTA will determine an appropriate balance between grants made for the planning and implementation phases.

#### **Tiered Funding**

Project funding for RCP (Project O) will follow a tiered funding process that differentiates between large and small projects. The tiered process is described in detail in Chapter 7.

#### **Funding Projections – Call for Projects**

Revenue estimates for M2 are updated annually. Programming decisions are based upon conservative economic assumptions provided by Southern California academic institutions. In the future, OCTA will add project cancellations and realized savings from completed projects to anticipated revenues for redistribution in the first year of each funding cycle.

#### **Project Cost Escalation**

OCTA will escalate approved ROW and construction projects in years two and three. The match rate percentage identified by implementing agencies in the project grant application shall remain constant throughout the project. This includes projects where the programming has been escalated for future years. OCTA will base escalation rates for future years on ENR CCI 20 City Average escalation rates.

#### **Programming Adjustments**

OCTA bases funding grants on cost estimates that agencies provide and that OCTA validates against industry norms during the evaluation process. Agencies must provide estimates in current year dollars.

Projects programmed in Year Two or Year Three of each funding cycle include an <u>ENR</u> CCI-based adjustment factor for the ROW and construction phases only. Lead agencies shall not receive grant increases. Cost overruns are the responsibility of local

#### 2024 Call for Projects

As of 5/13/2024



agencies and may count against agencies' match rate commitment for eligible activities. Local agencies may request scope adjustments to meet budget shortfalls when the agency can demonstrate substantial consistency and attainment of proposed transportation benefits compared to the original project scope.

When agencies are preparing applications, <u>all cost estimates must be in current year</u> <u>dollars with Month and Year cited.</u> OCTA will review each cost estimate thoroughly and will escalate ROW and construction costs based on the year OCTA programs the project grant. For example, if an agency's cost estimate lists construction costs for a project and OCTA programs the project for Year Three of the funding cycle, then OCTA will escalate the costs by the CCI-based adjustment factor, compounded annually, beginning in Year One of the funding cycle.

#### **Project Readiness**

In an effort to better utilize project funding and maintain project schedules, programming of funding for CTFP under the sequential approach has been revised. In general, to program grants for Step Two (ROW or construction phases), a project must either have:

- 1. Project-level approval for environmental clearance, California Environmental Quality Act (CEQA), for M2 programs, (National Environmental Policy Act (NEPA) and CEQA for federally funded programs), or;
- 2. Exempt (categorically or statutorily) under CEQA and/or NEPA (as applicable).

OCTA will not consider any projects for funding for ROW and construction without final adopted project level environmental clearance documentation at the time of application.

# **Programming Policies**

OCTA will not increase grants after the initial programming for each phase except through project savings transfers, where applicable. Project savings are defined as the grant value remaining after one project phase (such as engineering) has been completed. Transfers should be identified during the SAR phase. Formal request of savings transfers must be accompanied by updated information and justification for the intended phase. Scope reductions are not considered project savings. <u>Adjustments Changes in grant funding between in</u> PI and O&M allocations can occur after programming approval for sixty (60) calendar days after contract award, in order to reflect actual contract award amounts. Overall projects savings at the conclusion of a project are returned to the original program for reprogramming in a subsequent call for projects. This section is intended to clarify rather than replace the transfer policy identified in Precept 22.

In order to receive ROW and construction grants, a project must have all environmental clearances in place. OCTA shall not release final payment for the planning stage (includes final design) until confirmation of environmental clearance is provided.



Agencies are responsible for costs that exceed the project grant, maintaining the project schedule, and maintaining the project scope.

An agency's grant will be cancelled if the agency does not encumber the funds within the programmed fiscal year. An agency may request a delay in accordance with the time extension policy described in the precepts.

An agency must have a fully executed Letter Agreement prior to the obligation of funds <u>unless they have been approved for pre-award authority</u>.

As stated above, an agency's grant is based on the project's cost as requested and programmed with established escalation rates. If project costs escalate beyond original estimates and the agency is unable to cover additional costs, a request to reduce the project scope or limits will be considered where feasible. For the RTSSP (Project P), changes to the project costs with respect to the phase allocations will be considered based upon the issuance of the CTO, provided that the readjusted phase allocations do not increase the overall grant. All requests for changes in scope and limits <u>shouldmust</u> be submitted to OCTA in advance of the change. This request will be evaluated on a case-by-case basis and must be approved by the TAC and the Board prior to initiation of the change by the lead agency. The lead agency must submit a letter to OCTA no later than June 30th of the year in which funds are programmed stating the reasons for cost increases, a proposal for project scope or limit reduction, and an explanation of why approval of the request is warranted. The review process is similar to the appeals process mentioned above.

#### Schedule Change Requests

Grants approved as part of the CTFP process are subject to timely delivery requirements. Implementation schedules are determined by the lead agency (applicant). Contract work must be awarded prior to the end of the programmed fiscal year to encumber the funds. If work cannot be initiated within this time frame, a request to defer funding may be submitted to OCTA for consideration. Project status is reviewed every six months during the SAR process. Expired project funding is subject to withdrawal from project and reprogramming in a subsequent call for projects.

Funding delays must be submitted to OCTA in conjunction with the SAR process. These reviews are typically held in Fall and Spring. Emergency <u>extensions delays</u> after the Spring SAR may be considered on a case-by-case basis, but no less than ninety (90) calendar days prior to the encumbrance deadline. The M2 Ordinance permits a delay for up to 24 months. Implementing agencies may request a <u>one-time</u> delay of up to 24 months per project grant. Agencies shall justify this request, receive City Council/Board of Supervisor concurrence, and <u>seek approval of provide documentation justifying delay to</u> OCTA staff, the TAC and Board as part of the SAR process. Projects that are expected to incur extensive delays beyond the parameters of the program should consider cancellation and

#### 2024 Call for Projects

As of 5/13/2024



reapplication at a future date. Advancement requests may be considered during the review process and may be approved subject to funding availability.

#### Timely-Use of Funds

For project phases <u>, (RCP and RTSSP projects see paragraph below)</u>excluding ROW, funds <u>will expire after must be expensed within</u> 36 months from encumbrance. For the ROW phase, funds will expire after 36 months from the date of the first offer letter. Funds <u>e</u>Extensions up to 24 months may be granted through the SAR. Extension requests must be received no less than ninety (90) calendar days prior to the <u>expenditure encumbrance</u> deadline. Additional extensions may be considered on a case by case basis for the RCP (Project O) and the RTSSP (Project P).

For RCP and RTSSP project phases, funds must be expensed based on the project phase schedule that is provided at the time of application plus 6 months (see Precept 20). Funds extensions up to 24 months may be granted through the SAR process. Extension requests must be received prior to the expenditure deadline.

#### **Project Advancements**

Agencies wishing to advance a project by one fiscal year, or more may request project advancement. Advancement requests will be considered only if program funds are available. The grant will be de-escalated according to the original escalation rate.

Requests must be submitted as part of the SAR. All advancements will be reviewed by the TAC and approved by the Board. If approved, the agency and project will be required to meet the new fiscal year award or encumbrance deadline.

Should OCTA be unable to accommodate an advancement request due to cash flow constraints, the agency may still move forward with the project using local funding (see Precept 6). The lead agency must have a fully executed letter agreement prior to beginning work. The lead agency may subsequently seek reimbursement of CTFP funds in the fiscal year in which funds are programmed. Reimbursement shall follow the standard CTFP process (see Chapter 9). Prior approval is not necessary if the project is being advanced through local funds. <u>However</u>, if the local agency intends to receive match credit -for local funds spent, prior approval is required.

#### **Semi-Annual Review**

OCTA staff will conduct a comprehensive review of CTFP projects on a semi-annual basis to determine the status of projects. Project updates will be provided by the local agencies and uploaded to OCFundtracker. Follow-up meetings to these updates will be held as needed. Semi-annual project reviews are usually scheduled to occur in March and September of each year.



Projects are reviewed to:

- 1. Update project cost estimates. For any project experiencing cost increases exceeding 10 percent (10%) of the originally contracted amount, a revised cost estimate must be submitted to OCTA. This is applicable even if the increase is within the overall grant amount.
- 2. Review the project delivery schedule
- 3. Determine the project's continued viability
- 4. Verify project O&M expenditures (e.g. ECP (Project X))
- 5. Discuss any potential issues with external fund sources committed as match against the competitive funds

Prior to each review meeting, OCTA staff will distribute a list of active projects to each local agency. Each agency will be contacted as needed and asked to participate in the upcoming review where each agency's project schedules, cost estimates, and scope will be reviewed. Agencies will be given the opportunity to request program changes (e.g. delaying and advancing funds from one fiscal year to another) and each adjustment will be considered on a case-by-case basis. The agency should be prepared to explain any changes and provide all necessary supporting documentation. Generally, the local agency is responsible for the implementation of the projects as approved by OCTA, however consideration will be given for circumstances beyond the lead agency's control that affect scope, cost, or schedule.

Based on the semi-annual review meetings, OCTA staff will develop and present recommendations for project adjustments to the TAC. Requests for project changes (delays, advancements, scope modifications, etc.) will be considered on an individual basis. The following action plan has been developed for the semi-annual review process:

- Require local agencies to submit status reports, project worksheets, and supporting documentation to OCTA for all project adjustments.
- Require local agencies to abide by the **Time Extension Policy**:
- Agencies may request a delay of up to 24 months per grant. Local agencies will be required to justify this request and seek approval of OCTA staff, the TAC, and the Board as part of the semi-annual review process.
- Approved schedule changes will require an update of the local jurisdiction's sevenyear CIP and the OCTA cooperative funding agreement.
- Evidence of Council approval (resolution, minute order, or notification) must be provided prior to Board approval of delays.
- An administrative extension may be granted for expiring M2 funds for a project phase that is clearly engaged in the procurement process (advertised but not yet awarded). The local agency must notify OCTA, submit a written request, for an <u>administrative</u> extension, and provide evidence of advertisement prior to the award deadline.
- Agencies that have requested Fast Track funding cannot request time extensions.

#### 2024 Call for Projects

As of 5/13/2024



# **Environmental Cleanup Program Operations and Maintenance Reporting**

For Tier 1 of the ECP (Project X), cash match is required. Ongoing Operations and Maintenance (O&M) of the project can no longer be pledged as a match.



This page intentionally left blank



# Chapter 3 – Safe Transit Stops (Project W)

# Purpose

This is a fixed-scope program, which provides funding for passenger amenities at the 100 busiest bus stops in Orange County determined by average daily weekday passenger boardings (October 2017 – February 2018 data)<sup>1</sup>. The goal of the program is to provide value, safety, and convenience which enhances the overall transit experience.

Project W funding will be made available to support the 100 busiest bus stops in the County<sup>2</sup>. The Orange County Transportation Authority (OCTA) is functioning as the funding agency for the local bus stop amenity improvements implemented by cities under this program. Local agencies have the authority and responsibility for designing, constructing, and maintaining bus stop improvements. Local agencies will retain local control and responsibility for these improvements including, but not limited to, shelters, lighting, seating, and waste receptacles. For OCTA owned facilities and transit centers, OCTA has the authority and responsibility for designing, constructing, and maintaining bus stop improvements. OCTA will retain control and responsibilities for these improvements.

# **Eligible Applicants**

Eligible applicants include local agencies in Orange County, which have at least one of the top 100 busiest bus stops as defined above. The list of the 100 busiest stops is reviewed, updated, and distributed with every funding cycle; as such eligible local agencies may change based upon evolution of the list of the 100 busiest bus stops.

Bus stops on private property would need to be submitted by the city on behalf of the property owner.

# Application

Applications are required to include the following components. However, they should also keep the overall goal of the program in mind, which is to provide for an improved

<sup>&</sup>lt;sup>1</sup> Excludes stops improved by the program within the last 5 years. The final list of prioritized improvements may also exclude stops determined by local agencies (and OCTA) that no improvements are required. These stops will be removed from the list at the time programming recommendations are approved by the OCTA Board of Directors.

<sup>&</sup>lt;sup>2</sup> OCTA facilities and transit centers are eligible for Project W funds, so long as they are included on the list of the County's 100 busiest stops.



experience for transit riders, primarily focused upon value, safety, convenience, and reliability.

- Proposed maintenance plan;
- Photos of the proposed project site in the weekday AM peak and PM peak period;
- Project design or concept drawings;
- Shelter size and covered passenger waiting area footage;
- Needs assessment; and
- City Council resolution

#### **Evaluation Criteria**

If sufficient funds are not available during a funding cycle to fund all the projects that are submitted, projects will be prioritized for funding based on a combination of boarding ranking and the needs of each bus stop.

#### **Available Funding**

The 2019 Project W Allocation will provide \$3 million for Safe Transit Stops across the County.

#### **Eligible Costs**

Project W will pay for up to \$20,000 for "normal load stops" and up to \$35,000 for "high load stops. A high load stop is defined as a stop where eight (8) or more passengers are waiting to board for an average of five minutes or more. The following expenses are eligible for reimbursement under the program:

#### <u>Eligible</u>

- Passenger Waiting Amenities
  - Bus shelters or shade structures (required);
  - Seating/leaning fixtures (required);
  - Waste receptacles (required);
  - Ad displays; and
  - Bus stop lighting
- Other Amenities
  - Transit/pedestrian information display (at "high load stops");
  - Security cameras (monitored by local police department);
  - Bicycle lockers or racks;
  - Street trees that provide shade protection;
  - Installation of low-cost water efficient irrigation systems to support street shade tree investments;
  - Installation of bus stop signage;

#### 2024 Call for Projects



- Minor improvements to sidewalks necessary to accommodate shelters; and,
- Installation of electric service at bus shelters for passenger amenities and future OCTA uses.
- Other
  - Design up to \$1K per stop with a 50 percent (dollar for dollar) local match.
  - Bus Shelter or Shade Structure solar panels to support eligible expense items.

#### Not Eligible

- Right-of-way acquisition;
- Planning;
- Maintenance;
- Electricity to support non-passenger related amenities or non-OCTA uses; and
- Construction support

#### Scope Reductions and Cost Savings

Any proposed scope modifications of an approved project must be submitted to OCTA to ensure consistency with the program requirements. If the proposed scope modification is approved by OCTA, any cost savings will be returned to the program for reallocation for the subsequent call.

#### Reimbursements

This program is administered on a reimbursement basis. Reimbursements will be disbursed upon review and approval of acceptable final report, complete expense report, performance report, before and after photos, and consistent with a Master Funding Agreement. Required forms can be downloaded from OCFundtracker.

#### Audits

All M2 payments are subject to audit. Local agencies must follow established accounting requirements and applicable laws regarding the use of public funds. Failure to submit to an audit in a timely manner may result in loss of future funding. Misuse or misrepresentation of M2 funding will require remediation which may include repayment, reduction in overall allocation, and/or other sanctions to be determined. Audits shall be conducted by the OCTA Internal Audit Department or other authorized agent either through the normal annual process or on a schedule to be determined by the OCTA Board.

# Precept Applicability

Note some precepts are not applicable to Project W, such cases will be reviewed by staff on a case-by-case basis and will be determined by staff, as appropriate, based upon the unique characteristics of the proposed project.



This page intentionally left blank



# **Chapter 4 – Transit Extensions to Metrolink (Project S)**

### Overview

This M2 Program establishes a competitive process to enable local agencies to enhance regional transit capabilities through creation of new connections to the existing Metrolink system. Projects must meet specific criteria in order to compete for funding through this program. In addition, local agencies will be required to demonstrate the ability to fund the local share of O&M on an ongoing basis using non-OCTA resources. Public-private partnerships are encouraged but not required.

#### **Fixed Guideways**

#### Objectives

- Expand multi-modal transit options for regional travel by establishing new transit connections to existing Metrolink stations
- Provide new service on a defined route with primary ridership derived from Metrolink patronage

# **Project Participation Categories**

Metrolink provides a vital transit option for travel throughout southern California. Orange County is home to 12 Metrolink stations currently serving residents and commuters for employment, education, and pleasure-based trips. These stations serve diverse destination and trip origination needs. Efficient and convenient access enables the system to thrive and the overall transportation network (all motorized and non-motorized modes) to operate effectively.

Transit needs may differ from one location to the next and projects pursued under this program have significant latitude in how the challenge of delivering enhanced transit service to/from existing Metrolink stations are addressed. The program categories listed below identify key project elements that can be pursued through the Project S funding source. Fixed guideway projects are capital intensive. Additional funding sources may be required to supplement M2 for maximum investment opportunities. Selection criteria will parallel Federal Transit Administration (FTA) programs such as New Starts or Small Starts wherever possible to aid in streamlining the competitive process. The program categories eligible for funding through the fixed guideway component of Project S are:

- Fixed guideway systems including rolling stock acquisition
- Station/stop improvements (includes signage, furniture, and shelters)
- Maintenance facilities and fueling stations



# Match Funding Requirements

Local funding must meet a minimum 10 percent (10%) match rate requirement for the whole project comprised of any combination private contributions, advertising revenues, and local discretionary funds. Match funding commitments in excess of 10 percent (10%) for one project phase (capital or operations/maintenance) may result in a reduced minimum match rate requirement for another phase subject to Board of Directors (Board) approval. Minimum match rate commitments will be incorporated into a cooperative funding agreement and will apply on an annual basis to the entire service life of the project (typically 5, 7, or 25 years).

# **Eligibility Requirements**

Minimum eligibility and participation requirements must be considered before a project funding application should be submitted. Adherence to strict funding guidelines is required by the M2 Ordinance. Additional standards have been established to provide assurance that M2 funds are spent in the most prudent, effective manner. There is no guarantee that funding will be approved during a particular call for projects. If no acceptable project is identified during a funding cycle, a subsequent call for projects will be scheduled at an appropriate time.

- Applicant must be eligible to receive M2 funding (established on an annual basis) to participate in this program
- Initial call for projects is limited to fixed guideway projects based upon Go Local Step 3 activities (preliminary engineering)
- Agency must have a financial plan outlining a funding strategy for ongoing O&M (minimum of five years)
- Project applications must be for complete projects (environmental clearance through implementation, where applicable) for evaluation purposes
- Project application must meet minimum competitive score to be deemed eligible and "of merit" (as determined by the OCTA Board)
- Any proposal to duplicate or replace existing local or OCTA service must be clearly detailed
- Complete applications must be approved by the city council and partner agencies prior to submittal to OCTA to demonstrate adequate community and elected official support for initial consideration
- Procurements associated with the project must follow FTA procurement policies
- Agencies submitting for funding must agree to follow the FTA Small Starts/New Starts process



#### **Selection Criteria**

Specific selection criteria will be used to evaluate competitive program project applications. (See Table 4.1) Emphasis is placed on projects with firm financial commitments and overall project readiness as shown on the Project S selection criteria. In addition, projects will be evaluated based upon existing and future transit usage, ease of connection, cost effectiveness, and local/regional benefits. Although a minimum 10 percent (10%) match rate for capital investments is required, projects that leverage M2 funds with a higher percentage from other sources are encouraged and will be more competitive.

#### **Application Process**

Project grants are determined through a competitive application process. Local agencies seeking funding must complete a formal application and provide supporting documentation that will be used to fully evaluate the project proposal as outline below.

- Complete information application
- Provide funding/operations plan
- Grants subject to a cooperative funding agreement

The funding plan shall include, at a minimum, the following information:

- Financials (funding needs, match rate availability, operations funding assurances, and public-private partnership arrangements)
- Project development and implementation schedule
- O&M facility management
- Service coordination plan (scheduling/ticketing for Metrolink and fixed route service)
- Any additional information deemed relevant by the applicant

The last call for projects under this program was held in 2010. No call for projects is envisioned in the immediate future. The Board will determine an appropriate time to authorize additional funding.

# Application Guidelines

Project selection is based upon merit utilizing a series of qualitative and quantitative criteria. Candidate projects are required to submit a financial plan with sufficient data to enable an adequate evaluation of the application. Each jurisdiction is provided broad latitude in formatting, content and approach. However, key elements described below must be clearly and concisely presented to enable timely and accurate assessment of the project.



#### Financial Details

Each candidate project application must include all phases through construction of facilities. The financial plan will include, at a minimum, the following information:

- Estimated project cost for each phase of development (planning, environmental, permitting, design, ROW acquisition, construction, and project oversight)
- Funding request for each phase of project implementation with match commitment and sources clearly identified
- Realistic project schedule for each project phase
- Demonstrated financial commitments for minimum match commitment and ongoing operations (first five years of operation)
- Discussion of contingency planning for revenue shortfalls
- Revenue projections and methodology where on-site commercial activity is expected to support implementation and/or operations costs
- ROW status and strategy for acquisition
- Project's status in current local plans

#### Technical Attributes

The formal application must include feasibility and efficacy components to demonstrate transportation benefit to ensure the selected project(s) meet the spirit and intent of M2. Merit will be demonstrated through technical attributes and industry standard methodologies. The following data will be included and fully discussed in the application.

- Planned employment densities per square mile (opening year)
- Planned population densities per square mile (opening year)
- Projected daily transit boardings with projection methodology fully presented
- Percent of projected ridership from commuter rail riders
- Description of all transit modes serviced by the Metrolink station at time of application and projected future mode increase
- Ease of connections to other travel modes (average walking distance)
- Incremental cost per hour of system user benefits (per FTA guidelines)

# Other Application Materials

Supporting documentation will be required to fully consider each project application. In addition to the information described above, local agencies will be required to submit the following materials:

*Council Resolution:* A Council Resolution authorizing request for funding consideration with a commitment of project local match rate and operating funds as shown in the funding plan.



*Lease/Cost Sharing Agreements:* Copies of leases, sponsorship, and/or advertising revenue documents. Confidential agreements may be included by reference when accompanied by affidavit from City Treasurer or Finance Director.

*Project Documentation:* If the proposed project has completed initial planning activities (such as Project Study Report (PSR) or equivalent, Environmental Impact Report (EIR), or design), evidence of approval should be included with the application. Satisfactory evidence includes project approval signature page, engineer-stamped site plan, or other summary information to demonstrate completion or planning phases. The applicant will be asked for detailed information only if necessary, to adequately evaluate the project application.

*Operations Plan:* In addition to the financial details indicated in 8.1, the operations plan submitted shall include the following technical data (consistent with FTA guidelines) a route map, draft time table, headways, stop location listing, summary of alternatives (including any special operations – interlining, feeder bus connections, etc.), summary of vehicle types and characteristics, speed profile, fleet size, and any other applicable supporting documentation.

*Approved Land Use Supporting Documentation:* Any documentation which describes the transit supportive land use changes already in place to support the proposed guideway projects.

#### Reimbursements

This program is administered on a reimbursement basis. Reimbursements will be disbursed upon review and approval of a complete expense report, performance report, and consistent with a cooperative funding agreement.

#### **Project Cancellation**

Projects deemed infeasible during the planning process will be cancelled and further expenditures will be prohibited except where necessitated to bring the current phase to a logical conclusion.

Cancelled projects will be eligible for re-application upon resolution of issues that led to original project termination.

# Audits

All M2 payments are subject to audit. Local agencies must follow established accounting requirements and applicable laws regarding the use of public funds. Failure to submit to an audit in a timely manner may result in loss of future funding. Misuse or misrepresentation of M2 funding will require remediation which may include repayment, reduction in overall grant, and/or other sanctions to be determined. Audits shall be



conducted by the OCTA Internal Audit department or other authorized agent either through the normal annual process or on a schedule to be determined by the OCTA Board.

#### **Bus and Station Vans**

#### Objectives

- Expand multi-modal transit options for regional travel by establishing new transit connections to existing Metrolink stations
- Provide new service (shuttle bus and station van) on a defined route with ridership derived from Amtrak/Metrolink patronage

# **Project Participation Categories**

Metrolink provides a vital transit option for travel throughout Southern California. Orange County is home to 11 Metrolink stations currently serving residents and commuters for employment, education, and recreational-based trips. These stations serve diverse destination and trip origination needs. Efficient and convenient access enables the system to thrive and the overall transportation network (all motorized and non-motorized modes) to operate effectively.

Transit needs may differ from one location to the next, and projects pursued under this program have significant latitude on how the challenge of delivering enhanced transit service to/from existing Metrolink stations are addressed. The program categories listed below identify key project elements that can be pursued through the Project S funding source. Selection criteria will parallel FTA programs wherever possible to aid in streamlining the competitive process. The program categories eligible for funding through Project S are:

- Bus leases/purchases for the purposes of providing expanded service to/from a Metrolink station
- Bus stop improvements (including signage, furniture, fare box equipment, and shelters) on the new route
- Maintenance facilities and fueling stations required for the new bus service
- Station vans leases for the purposes of providing expanded service to/from a Metrolink station
- Consistent with FTA guidelines, Americans with Disabilities Act (ADA) complementary paratransit service costs are considered capital costs for the purposes of this program

# **Operating Reserve Incentive**

OCTA has established an operating reserve as part of this program that may be used to offset the costs of O&M. The operating reserve is subject to the following requirements:



- 1. OCTA will reserve a total of \$1 million per year in Project S revenue for O&M distributed on a pro-rata basis
- The project must have been awarded Project S non-guideway funds through the Project S competitive process and meet a minimum standard of ten boardings per Revenue Vehicle Hour (RVH) on an ongoing basis for shuttle buses and a 60 percent (60%) minimum occupancy for station vans
- 3. Awarded agencies must submit audited O&M costs and ridership and fare performance data to OCTA by September 30 of each year for the prior fiscal year
- 4. OCTA will reimburse awarded agencies on a pro-rata basis but not to exceed \$6 per boarding, not to exceed 90 percent (90%) of net operating and maintenance costs (after deducting fares), and no more than \$150,000 per agency or project, whichever is less
- 5. Participation in the operating reserve is limited to the useful life of the capital purchased with Project S funds

All submitted materials are subject to audit prior to OCTA pro-rata reimbursements. Funds not used in a given year will become available for future calls for projects.

# Capital Match Rate Funding Requirements

The Implementing agency must meet a minimum ten percent (10%) match requirement for the entire capital project comprised of any combination of private contributions, advertising revenues, and local discretionary funds. Match rate funding commitments in excess of ten percent (10%) for one project phase may result in a reduced minimum match rate requirement for another phase subject to Board of Directors (Board) approval. Match funding commitments will be incorporated into the cooperative funding agreement.

#### **Eligibility Requirements**

Minimum eligibility and participation requirements must be considered before a project funding application should be submitted. Adherence to strict funding guidelines is required by the M2 Ordinance. Additional standards have been established to provide assurance that M2 funds are spent in the most prudent, effective manner. There is no guarantee that funding will be approved during a particular call for projects. If no acceptable project is identified during a funding cycle, a subsequent call for projects will be scheduled at an appropriate time.

# Additional Project S Precepts

- Applicant must be eligible to receive M2 funding (established on an annual basis) to participate in this program
- The proposed project must be included in the 2011 Transit System Study or have participated in prior Go Local planning efforts



- Agency must have a financial plan outlining a funding strategy for ongoing O&M (minimum of five years)
- If the service operator is OCTA, and the local agency would retain routing and service-level decisions, or local agencies may propose an alternate service provider
- Letter of commitment for an 80 percent (80%) start-up occupancy rate for each station van and documentation supporting the commitment (e.g. letters of interest, proof of van pool request and or survey data). Station van passengers must be Amtrak/Metrolink passengers
- Local agency will be required to enter into a cooperative funding agreement with OCTA
- Project applications must be for complete projects (environmental clearance through implementation, where applicable) for evaluation purposes
- All projects must include meeting ADA requirements, and these costs must be included in the project application
- Project application must meet minimum competitive score to be deemed eligible and "of merit" (as determined by the OCTA Board)
- Any proposal to duplicate or replace existing local or OCTA service must be clearly detailed
- Complete applications must be approved by the city council and partner agencies prior to submittal to OCTA to demonstrate adequate community and elected official support for initial consideration
- Procurements associated with the project must follow FTA procurement policies
- Agencies submitting for funding must agree to follow applicable FTA requirements
- Agencies will be required to submit annual National Transit Database reporting information to OCTA

# Selection Criteria

Specific selection criteria will be used to evaluate competitive program project applications. Emphasis is placed on projects with firm financial commitments and overall project readiness as shown on the Project S scoring criteria. In addition, projects will be evaluated based upon existing and future usage, ease of connection, cost effectiveness, and local/regional benefits. Although a minimum of ten percent (10%) match funding for capital investments is required, projects that leverage M2 funds with a higher match rate are encouraged and will be more competitive.

# **Application Process**

Project grants are determined through a competitive application process. Local agencies seeking funding must complete a formal application and provide supporting documentation that will be used to fully evaluate the project proposal as outlined below.

• Complete application

#### 2024 Call for Projects

As of 5/13/2024



- Provide five-year funding/operations plan
- Grants subject to cooperative funding agreement

The funding plan shall include, at a minimum, the following information:

- Financials (funding needs, minimum match commitments, funding availability, operations funding assurances, and public-private partnership arrangements)
- Project development and implementation schedule
- O&M facility management
- Service coordination plan (scheduling/ticketing for Metrolink and fixed-route service)
- Any additional information deemed relevant by the applicant

A call for projects for the initial funding cycle was held in 2012. No call for projects is envisioned in the immediate future. The Board will determine an appropriate time to authorize additional funding.

The final approved application (including funding plan) will serve as the basis for any funding agreement required under the program.

# Application Guidelines

Project selection is based upon merit utilizing a series of qualitative and quantitative criteria. Candidate projects are required to submit a financial plan with sufficient data to enable an adequate evaluation of the application. Each jurisdiction is provided broad latitude in formatting, content, and approach. However, key elements described below must be clearly and concisely presented to enable timely and accurate assessment of the project.

#### Financial Details

Each candidate project application must include all phases through construction of facilities. The financial plan will include, at a minimum, the following information:

- Estimated project cost for each phase of development (planning, environmental, permitting, design, ROW acquisition, construction, and project oversight)
- Funding request for each phase of project implementation with match funding amounts and funding sources clearly identified
- Demonstrated financial commitments for minimum match commitments and ongoing operations
- Discussion of contingency planning for revenue shortfalls
- Revenue projections and methodology where commercial activity is expected to support implementation and/or operations costs
- Project readiness status

#### 2024 Call for Projects

As of <u>5/13/2024</u>



- Subscriber commitment for proposed station van services
- ROW status and strategy for acquisition
- Project's status in current local plans
- Realistic project schedule for each project phase

#### Scoring Criteria

The formal application must include feasibility and efficacy components to demonstrate transportation benefit to ensure the selected project(s) meet the spirit and intent of M2. Merit will be demonstrated through technical attributes and industry standard methodologies. The applications will be evaluated against the criteria identified in the Measure M2 voter pamphlet and fully discussed in the application:

- Match funding and level of commitment from private partners
- Operating subsidy per boarding for opening year
- Annualized cost per incremental passenger trip for opening year
- Project readiness including projected opening year and phase readiness
- Projected daily boardings with projection methodology fully presented
- Percent of projected ridership from commuter rail riders
- Projected average daily occupancy for station vans
- Ease of connections (average travel time to employment and recreation centers served)
- Planned employment densities per square mile for opening year
- Planned population densities per square mile for opening year

#### Other Application Materials

Supporting documentation will be required to fully consider each project application. In addition to the information described above, local agencies will be required to submit the following materials:

*Council Resolution:* A Council Resolution authorizing request for funding consideration with a commitment of project local match funding (local sources) and operating funds as shown in the funding plan.

*Lease/Cost Sharing Agreements:* Copies of leases, sponsorship, and/or advertising revenue documents. Confidential agreements may be included for reference when accompanied by affidavit from City Treasurer or Finance Director.

*Project Documentation:* If the proposed project has completed initial planning activities (such as PSR or equivalent, EIR, or design), evidence of approval should be included with the application. Satisfactory evidence includes project approval signature page, engineer-stamped site plan, or other summary information to demonstrate completion or planning



phases. The applicant will be asked for detailed information only if necessary, to adequately evaluate the project application.

*Operations Plan:* In addition to the financial details, the operations plan submitted shall include the following technical data: a route map, draft timetable, headways, stop location listing, summary of vehicle types and characteristics, speed profile, fleet size, and any other applicable supporting documentation.

*Approved Land Use Supporting Documentation:* Any documentation which describes the transit supportive land use changes already in place to support the proposed guideway projects.

#### Reimbursements

The capital program is administered on a reimbursement basis. Capital reimbursements will be disbursed upon review and approval of a complete expense report, performance report, and consistent with the cooperative funding agreement. Local agency revenues provided to OCTA for ongoing operating assistance will be in accordance with terms identified in the cooperative funding agreement.

#### **Project Cancellation**

Projects deemed infeasible during the planning process will be cancelled and further expenditures will be prohibited except where necessitated to conclude the current phase.

Cancelled projects will be eligible for re-application upon resolution of issues that led to original project termination.

#### Audits

All M2 payments are subject to audit. Local agencies must follow established accounting requirements and applicable laws regarding the use of public funds. Failure to submit to an audit in a timely manner may result in loss of future funding. Misuse or misrepresentation of M2 funding will require remediation which may include repayment, reduction in overall grant, and/or other sanctions to be determined. Audits may be conducted by the OCTA Internal Audit Department or an authorized agent.

# **Comprehensive Transportation Funding Programs**



Open result         Commitment Partnership (20 points)           Match funding (Complete Project, Capital)         Fransit Usage/Congestion Relief (16 points)           29% to 20%         6           29% to 20%         4           19% to 11%         2           40% to 40%         6           29% to 20%         4           19% to 11%         2           40% to 40%         6           29% to 20%         4           10% (Program Minimum)         0           39% to 30%         4           29% to 20%         2           Yes         10           No         0           No         0           Projected Average Daily Ridership         0           Projected Average Daily Ridership         0           Commitment from         2           Private Partners         8           By 2015         4           By 2015         4           By 2017         2           By 2017         2           Sy 2018         1           15.000         8           15.000         8           15.000         1           Approved Land Employment	(For Fixed G	uidewav Prelimi	inary Engineering Call for Projects Only)	
Match funding (Complete Project, Capital)         Percent of Ridership from Commuter           >29% to 20%         6           19% to 11%         2           29% to 20%         4           19% to 11%         2           19% to 11%         2           10% (Program Minimum)         0           39% to 30%         4           49% to 40%         6           and OCTA Concurrence with Assumptions*         7           Yes         10           No         0           No         0           Projected Average Daily Ridership         0           No         0           Private Partners         9.999 to 8.500         6           Brody of Commitment Letter         2         <5.000         0           roject Readiness (8 points)         Ease of Connections (14 points)         >           Sy2015         4         8         9           By 2015         4         8         9         10           Sy2015         4         2         2         2           Yes         4         7         6         2           Regional: Coal Benefits (16 points)         5         2         2	· .	-		f (16 points)
> 30%         N         6         Fail Riders (Opening Year)           29% to 20%         4         >=50%         8           19% to 11%         2         49% to 40%         6         39% to 20%         2           10% (Program Minimum)         0         39% to 20%         2         2           Arear Operations Funding Plan Submitted and OCTA Concurrence with Assumptions*         49% to 40%         6         3           Yes         0         0         (Opening Year)         >=10,000         8           Level of Commitment from         9,999 to 8,500         6         6           Private Partners         9,999 to 8,500         6         6           Binding Agreement         4         6,499 to 5,000         2           commitment Letter         2         <5,000         0         2           roject Readiness (8 points)         Ease of Connections (14 points)         5         3         9         10         6         6           By 2015         4         Morto inits Station (Opening Year)         >9         9         10         6         6           By 2015         4         Morto inits Station (Opening Year)         >9         10         2         10         6         10 </th <th></th> <th></th> <th></th> <th> ,</th>				,
29% to 20%         4         >=50%         0         8           19% to 11%         2         49% to 40%         6           10% (Program Mnimum)         0         39% to 30%         4           29% to 20%         2         49% to 40%         6           and OCTA Concurrence with Assumptions*         29% to 20%         0         0           Yes         10         Projected Average Daily Ridership         29% to 20%         0           Level of Commitment from         9999 to 8,500         6         6           Private Partners         2         -5,000         8           Binding Agreement         4         6,499 to 5,000         2           commitment Letter         2         -5,000         0           roject Readiness (8 points)         Ease of Connections (14 points)         8           By 2015         4         -9         8           By 2017         2         9         10 8         6           By 2018         1         -7 to 6         2           Yes         4         -500         4           Yes         4         -500         4           15.000         1         100ba/Square Mile; Opening Year)***         >1		·	•	nuter
19% b 11%         2         49% to 40%         6           10% (Program Minimum)         0         39% to 30%         4           29% to 20%         0         2           Five-Year Operations Funding Plan Submitted and OCTA Concurrence with Assumptions*         20% to 20%         0           Yes         10         Projected Average Daily Ridership (Opening Year)         5           Yes         10         Projected Average Daily Ridership (Opening Year)         8           Protato Partners         9,999 to 8,500         6           Binding Agreement         4         6,499 to 5,000         2           commitment Letter         2         <5,000         0           roject Readiness (8 points)         Ease of Connections (14 points)         8           By 2015         4         Metrolink Station (Opening Year)         9           By 2017         2         9 to 8         6           By 2018         1         7 to 6         4           Sy 2017         2         9 to 8         6           By 2018         1         7 to 6         4           Ves         4         6         2           Regional: Planned Employment          500         1			.,	_
10% (Program Mnimum)         0         39% to 30%         4           29% to 20%         2           rev-Year Operations Funding Plan Submitted and OCTA Concurrence with Assumptions*         29% to 20%         0           Yes         10 <b>Projected Average Daily Ridership</b> (Opening Year)         8           Level of Commitment from Private Partners         9.999 to 8.500         4           Binding Agreement         4         6.499 to 5.000         2           Commitment Letter         2         <5.00		-		
Piow-Yoar Operations Funding Plan Submitted and OCTA Concurrence with Assumptions"         29% to 20%         2           Yes         0          20%         0           No         0         0         8         9.999 to 8.500         8           Level of Commitment from         Projected Average Daily Ridership         7         9.999 to 8.500         8           Private Partners         9.999 to 8.500         4         8         9.999 to 8.500         4           Binding Agreement         4         6.499 to 5.000         2         2           roject Readiness (8 points)         Ease of Connections (14 points)         2         5.000         2           Opening Year         Number of Transit Modes Provided at By 2016         3         9         8         9           By 2016         3         9         10         6         2         2           By 2016         3         9         10         6         2         2         2           Land Acquired for Total Project         Yeas         4         6         2         2         2           regional: Planned Employment         (Job Siquer Mile; Opening Year)***         >500         1         2         500         1				
Five-Year Operations Funding Plan Submitted and OCTA Concurrence with Assumptions*         <20%	10% (Program Minimum)	0		-
and OCTA Concurrence with Assumptions*         Yes         10         Projected Average Daily Ridership         (Opening Year)           No         0         6(Derling Year)         >=10,000         8           Level of Commitment from         9,999 to 8,500         6         Private Partners         7,999 to 6,500         4           Binding Agreement         4         6,499 to 5,000         2         5,000         0           roject Readiness (8 points)         Ease of Connections (14 points)         2         <5,000				
Yes         10         Projected Average Daily Ridership           No         0         (Opening Year)           Level of Commitment from         9,999 to 8,500         6           Private Partners         9,999 to 8,500         2           Commitment Letter         2         <5,000			<20%	0
No         0         (Opening Year)         >=10,000         8           Level of Commitment from         >=0,000         8         >=10,000         8           Private Partners         7,999 to 6,500         4         6,499 to 5,000         2           Commitment Letter         2         <5,000	•			
Level of Commitment from         >=10,000         8           Private Partners         9,999 to 8,500         6           Binding Agreement         4         6,499 to 5,000         2           commitment Letter         2         <5,000				ip
Level of Commitment from         9,999 to 8,500         6           Private Partners         7,999 to 6,500         4           Binding Agreement         4         6,499 to 5,000         2           commitment Letter         2         <5,000	No	0		
Private Partners         7,999 to 6,500         4           Binding Agreement         4         6,499 to 5,000         2           commitment Letter         2         6,000         0           roject Readiness (& points)         Ease of Connections (14 points)         7           Opening Year         Number of Transit Modes Provided at Metrolink Station (Opening Year)         8           By 2015         4         9         8           By 2016         3         9         8         8           By 2017         2         9         8         6           By 2018         1         710 6         4         4           <6			>=10,000	8
Binding Agreement         4         6,499 to 5,000         2           commitment Letter         2         <5,000	Level of Commitment from		9,999 to 8,500	6
Commitment Letter         2         <5,000         0           roject Readiness (8 points)         Ease of Connections (14 points)           Opening Year         Number of Transit Modes Provided at Metrolink Station (Opening Year)           By 2016         3         >9         8           By 2016         3         9 to 8         6           By 2018         1         >9         8           By 2018         1         70 6         4           Ves         4         <6         2           Land Acquired for Total Project Yes         4         Average Walking Distance to Proposed Connections (From Metrolink Station; Feet, Opening Year)           egional/Local Benefits (16 points)         251 to 500         4           >15,500         8         Cost Effectiveness (16 points)           < 15,500         8         Incremental Cost per Hour of System User Benefit****           > 2,000         4         2000 to 1,501         3           1,500 to 1,000         2         Approved Land Use (5 points)         12           < 2,000         4         2         5         No           2,000 to 1,501         3         5         5         No         6           1,000         4         5         5 </td <td>Private Partners</td> <td></td> <td>7,999 to 6,500</td> <td>4</td>	Private Partners		7,999 to 6,500	4
Copening Year         Ease of Connections (14 points)           By 2015         4           By 2016         3           By 2017         2           By 2018         1           Cand Acquired for Total Project         >9           Yes         4           No         0           egional/Local Benefits (16 points)         4           (Jobs/Square Mile; Opening Year)**         >15,500           >15,500         8           15,500         8           15,500         8           15,500         8           15,500         8           15,500         8           15,500         8           15,500         8           48,500         2           2000 to 1,501         6           2,000 to 1,501         3           1,500 to 1,000         2           <2,000	Binding Agreement	4	6,499 to 5,000	2
Opening Year         Number of Transit Modes Provided at Metrolink Station (Opening Year)           By 2015         4           By 2016         3           By 2017         2           By 2018         1           a         9 to 8           By 2018         6           Land Acquired for Total Project         4           Yes         4           No         0           Egional/Local Benefits (16 points)         6           By 2010         6           Regional: Planned Employment         70 to 700           (Jobs/Square Mile: Opening Year)**         >500           >15,500         8           4,500         8           15,500 to 13,001         6           13,000 to 8,500         4           <8,500	Commitment Letter	2	<5,000	0
Opening Year         Number of Transit Modes Provided at           By 2015         4           By 2016         3           By 2017         2           By 2018         1           Acquired for Total Project         9 to 8           Yes         4           No         0           Croom Metrolink Station; Feet; Opening Year)            Yes         4           No         0           Croom Metrolink Station; Feet; Opening Year)           <250				
By 2015         4         Metrolink Station (Opening Year)           By 2016         3         >9         8           By 2017         2         9 to 8         6           By 2018         1         7 to 6         4           By 2018         1         7 to 6         4           Ves         4         <6	oject Readiness (8 points)		Ease of Connections (14 points)	
By 2016         3         >9         8           By 2017         2         9 to 8         6           By 2018         1         7 to 6         4           -66         2           Land Acquired for Total Project         Average Walking Distance to Proposed Connections           Yes         4         -66         2           Lead Acquired for Total Project         Average Walking Distance to Proposed Connections           Yes         4         -66         2           eegional/Local Benefits (16 points)         -2500         6           regional: Planned Employment         <2500	Opening Year		Number of Transit Modes Provid	led at
By 2017         2         9 to 8         6           By 2018         1         7 to 6         4           By 2018         1         7 to 6         2           Land Acquired for Total Project         6         2         6           Yes         4         Average Walking Distance to Proposed Connections         6           No         0         (From Metrolink Station; Feet; Opening Year)         <250	By 2015	4	Metrolink Station (Opening Year)	)
By 2017         2         9 to 8         6           By 2018         1         7 to 6         4           By 2018         1         7 to 6         2           Land Acquired for Total Project         6         2         6           Yes         4         Average Walking Distance to Proposed Connections         6           No         0         (From Metrolink Station; Feet; Opening Year)         <250	By 2016	3	>9	8
By 2018         1         7 to 6         4           c6         2           Land Acquired for Total Project	-	2	9 to 8	6
Land Acquired for Total Project       -	By 2018	1	7 to 6	4
Yes         4         Average Walking Distance to Proposed Connections           No         0         (From Metrolink Station; Feet; Opening Year)            egional/Local Benefits (16 points)         6         251 to 500         4           gional: Planned Employment         >500         1         501 to 750         2           regional: Planned Employment         >500         1         501 to 750         2           15,500         8         Cost Effectiveness (16 points)         1           15,500         8         Incremental Cost per Hour of System User Benefit****           >15,500         2         \$15 to \$17.99         16           \$13,000 to 8,500         4         \$10 to \$23.99         8           (Opening Year)***         >\$24         4           >2,000         4         \$24         4           2,000 to 1,501         3         \$24         4           1,500 to 1,000         2         Approved Land Use (5 points)         5           (Persons/Square Mile; Opening Year)***         No         0         0           11,000         4         10,999 to 7,000         3         Safety (5 points)         5           11,000         1         Yes         5			<6	2
№         0         (From Metrolink Station; Feet; Opening Year)           egional/Local Benefits (16 points)             egional./Local Benefits (16 points)             Regional: Planned Employment              (Jobs/Square Mile; Opening Year)**         >         >         >         >           >15,500         8         Cost Effectiveness (16 points)         1           (Jobs/Square Mile; Opening Year)**               >15,500         8         Cost Effectiveness (16 points)             15,500 to 13,001         6               8,500         2         \$15 to \$17.99         16            \$2,000         4          \$18 to \$20.99         12           Regional: Daily Vehicle Miles Traveled Reduction         \$21 to \$23.99         8         \$24         4            >2,000         4         \$2,000         4         \$2,000         4         \$2,000         4         \$2,000         \$2         \$24         4         \$2,000         \$2         \$10,00         \$2         \$2         \$2         \$0,00         <	Land Acquired for Total Project			
<250	Yes	4	Average Walking Distance to Pro	oposed Connections
egional/Local Benefits (16 points)       251 to 500       4         Regional: Planned Employment       501 to 750       2         (Jobs/Square Mile; Opening Year)**       >500       1         >15,500       8       Cost Effectiveness (16 points)       1         13,000 to 13,001       6       1       1         13,000 to 8,500       4       \$15 to \$17.99       16         <8,500	No	0	(From Metrolink Station; Feet; Ope	ening Year)
Solt to 750         2           Regional: Planned Employment (Jobs/Square Mile; Opening Year)**         >501 to 750         2           >15,500         8         Cost Effectiveness (16 points)         1           13,000 to 8,500         4         1         1           <8,500			<250	6
Solt to 750         2           Regional: Planned Employment (Jobs/Square Mile; Opening Year)**         >501 to 750         2           >15,500         8         Cost Effectiveness (16 points)         1           13,000 to 8,500         4         1         1           <8,500	egional/Local Benefits (16 points)		251 to 500	4
(Jobs/Square Mile; Opening Year)**       >15,500       8       Cost Effectiveness (16 points)         15,500 to 13,001       6       13,000 to 8,500       4       Incremental Cost per Hour of System User Benefit****         <8,500	,		501 to 750	2
(Jobs/Square Mile; Opening Year)**       >15,500       8       Cost Effectiveness (16 points)         15,500 to 13,001       6       13,000 to 8,500       4       Incremental Cost per Hour of System User Benefit****         <8,500	Regional: Planned Employment		>500	1
>15,500       8       Cost Effectiveness (16 points)         15,500 to 13,001       6         13,000 to 8,500       4         <8,500				
15,500 to 13,001       6         13,000 to 8,500       4         13,000 to 8,500       2         \$4,500       2         \$15 to \$17.99       16         \$18 to \$20.99       12         Regional: Daily Vehicle Miles Traveled Reduction       \$21 to \$23.99       8         (Opening Year)***       >\$24       4         >2,000       4       >\$24       4         2,000       4       \$2,000       4         1,500 to 1,501       3       \$24       4         1,500 to 1,000       2       Approved Land Use (5 points)       1         <1,000		8	Cost Effectiveness (16 points)	
13,000 to 8,500       4       Incremental Cost per Hour of System User Benefit****         <8,500				
<8,500			Incremental Cost per Hour of Sy	stem User Benefit****
Regional: Daily Vehicle Miles Traveled Reduction       \$18 to \$20.99       12         (Opening Year)***       \$21 to \$23.99       8         >2,000       4       >\$24       4         >2,000 to 1,501       3		-		
Regional: Daily Vehicle Miles Traveled Re⊍uction         \$21 to \$23.99         8           (Opening Year)***         >\$24         4           >2,000         4	-0,000	-		
(Opening Year)***     >\$24     4       >2,000     4     4       2,000 to 1,501     3     4       1,500 to 1,000     2     Approved Land Use (5 points)       <1,000	Pogional: Daily Vobiclo Miles Traveled Pr	duction		
>2,000       4         2,000 to 1,501       3         1,500 to 1,000       2         <1,000		auction	• • • • • •	
2,000 to 1,501       3         1,500 to 1,000       2         <1,000		4	~ \ \ Z \	7
1,500 to 1,000     2     Approved Land Use (5 points)       <1,000				
<1,000       1         Local: Planned Population (Persons/Square Mile; Opening Year)**       Yes       5         >11,000       4       0         >10,999 to 7,000       3       6,999 to 3,500       2         <3,500			Approximately and the second s	
Included in City Council-Approved Plan           Local: Planned Population         Yes         5           (Persons/Square Mile; Opening Year)**         No         0           >11,000         4         0           >10,999 to 7,000         3         Safety (5 points)           6,999 to 3,500         2         4           <3,500			Approved Land Use (5 points)	
Local: Planned Population         Yes         5           (Persons/Square Mile; Opening Year)**         No         0           >11,000         4         10,999 to 7,000         3           6,999 to 3,500         2         3,500         1           <3,500	<1,000	1	Included in City Council Assessed	d Blan
(Persons/Square Mile; Opening Year)**         No         0           >11,000         4         10,999 to 7,000         3         Safety (5 points)           6,999 to 3,500         2         4         4         4           3,500         1         At-Grade Rail Crossings No         5	Local: Blanned Benulation			
>11,000     4       10,999 to 7,000     3       6,999 to 3,500     2       <3,500				
10,999 to 7,000     3     Safety (5 points)       6,999 to 3,500     2       <3,500			NO	U
6,999 to 3,500 2 <3,500 1 <b>At-Grade Rail Crossings</b> No 5			0-6-6-7	
<3,500 1 At-Grade Rail Crossings No 5			Safety (5 points)	
No 5				
	<3,500	1		
Yes 0				
			Yes	0

\*\*\*\*Incremental cost per hour of system user benefit from FTA "Summit" Program (in opening and horizon years)



		able 4-2		
			Metrolink (Project S)	
	(For Bus and Stat	tion Van Prog	ram Only)	
M2 Eligible		Yes I	No	
n Go Local Planning and/or 2011 Transit Study		Yes	No	
Five-year Operations and Maintenanc	-	Yes I	No	
Fotal Project Cost (information only)			\$	(capital)
			Ŷ	(capital)
Financial Commitment/Partnership (1	8 points)	Trans	it Usage - Shuttle Bus (20 poi	nts)
Match funding (capital)		Р	rojected average daily boardings (fi	irst vear)
≥50%	10 points		≥300	10 points
40% - 49%	8 points		201 - 299	8 points
30% - 39%			101 - 200	•
	6 points			6 points
20% - 29%	4 points		31 - 100	4 points
11% - 19%	2 points		≤30	2 points
Level of commitment from private partn	ers	Р	ercent of projected ridership from c	ommuter rail
Binding agreement	8 points		≥70%	10 points
Commitment letter	4 points		50% - 69%	6 points
			30% - 49%	3 points
Cost Effectiveness (20 points)		_		
Operating subsidy per boarding opening	vear	Trans	it Usage - Station Van (20 Poi	nts)
≤\$4.50	10 points	Р	rojected average daily occupancy (	first voar)
94.50 \$4.51 - \$8.50	8 points	•	≥100%	
			≥100% 90% - 99%	10 points
\$8.51 - \$14.99 \$14.50 - \$19.00	6 points		90% - 99% 80% - 89%	8 points
\$14.50 - \$18.00	4 points		80% - 89%	6 points
Annualized cost per incremental passer	iger	Р	ercent of projected ridership from c	ommuter rail
opening year	•		100%	10 points
≤\$7.00	10 points		<100%	0 points
\$7.01 - \$11.20	8 points			·
\$11.21 - \$14.20	6 points	Comr	nunity Connections (10 points	3)
\$14.21 - \$17.99	4 points			,
≥\$18.00	2 points		verage travel time to station from e ctivity center	mployment/
Project Readiness (20 points)			1 - 10 minutes	5 points
			11 - 15 minutes	4 points
Estimated opening year			16 - 20 minutes	3 points
By 2012	10 points		21 - 30 minutes	2 points
By 2013	8 points			
By 2014	4 points	с	onnectivity/activity centers served b	ov project
By 2015	2 point	_	Senior center(s)	1 point
by 2010	2 point	maximum	Schools	1 point
Phase readiness		axin		•
	10 points		Retail centers (over 000k feet)	1 point
Planning and environmental complete	•	points	Special event venues	1 point
ROW acquired or not applicable	5 points	2 bo	Major employment centers	1 point
Maintenance facilities available	1 points		Connections to existing service	1 point
ocal/Regional Benefit (12 points)				
Planned employment densities per squa (within 1/4 mile of route) opening year	ire mile		lanned population densities per squ 4 mile of route) for opening year	uare mile (within
	0	1/		<b>.</b>
>15,000	6 points		>10,000	6 points
10,001 - 15,000	4 points		7,001 - 10,000	4 points
5,001 - 10,000	2 points		4,001 - 7,000	2 points
1,001 - 5,000	1 points		501 - 4,000	1 points



# Chapter 5 – Metrolink Gateways (Project T)

# Overview

This M2 program establishes a competitive process for local agencies to convert Metrolink stations into regional gateways for enhanced operations related to high-speed rail service. Projects must meet specific criteria in order to compete for funding through this program. In addition, local agencies will be required to demonstrate the ability to fully fund operations on an ongoing basis using non-OCTA resources. Public-private partnerships are encouraged but not required.

# Objectives

- Convert Metrolink stations(s) to regional gateways that connect Orange County with planned future high-speed rail systems.
- Deliver improvements that are necessary to connect planned future high-speed rail systems to stations(s) on the Orange County Metrolink route.

# **Project Participation Categories**

Multi-modal transit facilities provide expanded transportation options for regional and long-distance travel. These "hubs" provide a vital link in the mobility chain. Availability of viable stations is a critical consideration for high speed rail service implementation. Each host community has unique needs and expectations related to high-speed rail systems. Conditions will differ from one location to the next and projects pursued under this program have significant latitude in how they address the challenge of delivering supporting facilities for high speed rail services. Converting a station may include modifying and/or relocating the station. The program categories listed below identify key project elements that can be pursued through the Project T funding source. Public-private partnerships and local funding sources may be used to leverage these elements.

- Station and passenger facilities necessary to support planned high-speed rail system<sup>3</sup>
- Parking structures related to expanded high-speed rail service
- Track improvements (e.g., track, switching, signal equipment)
- Traffic control enhancements for ingress/egress from public roadways
- Aesthetics limited to 10 percent (10%) of the Project T funds (specifically limited to: landscaping, non-standard lighting, and on-site signage)

<sup>&</sup>lt;sup>3</sup> Program should not build retail or other leasable space. Mixed Use and TOD elements will be the responsibility of others.



- On-site public art expenses limited to one percent (1%) of Measure M funds in order to improve the appearance and safety of the facility
- Off-site improvements cannot exceed 5 percent (5%) of Measure M funding request<sup>4</sup>
- Bond financing costs
- Construction <u>Management Support</u> (not to exceed <u>15-twenty</u> percent (<u>1520</u>%) of <u>construction costgrant award</u>)

Commercial facilities that are not transit related are not eligible for Measure M funds.

# **Eligibility Requirements**

Minimum eligibility and participation requirements must be considered before a project funding application should be submitted. Adherence to strict funding guidelines is required by the Ordinance. Additional standards have been established to provide assurance that M2 funds are spent in the most prudent, effective manner. There is no guarantee that funding will be approved during a particular call for projects. If no acceptable project is identified during a funding cycle, a subsequent call for projects will be scheduled at an appropriate time.

- Station must be included as part of a planned future high-speed rail system.
- Station must be identified in constrained or unconstrained chapters of the 2008 Regional Transportation Plan for the initial M2 funding cycle
- Agency must demonstrate sufficient funding for first five years of operation with financial plan outlining funding strategy for ongoing O&M (cannot include OCTA funding sources)
- Project applications must be for complete projects (environmental clearance through construction)
- Project application must meet minimum competitive score to be deemed eligible and "of merit" (as determined by OCTA Board of Directors)
- Capital improvements must adhere to public bidding requirements
- Complete applications must be approved by the applicant City Council prior to submittal to OCTA to demonstrate adequate community and elected official support for initial consideration
- Applicant must be eligible to receive Measure M funding (established on an annual basis) to participate in this program

<sup>&</sup>lt;sup>4</sup> "Off-site" improvements adjacent to the project site such as monumentation, traffic control, etc.



#### **Funding Estimates**

The program will make an estimated \$186 million (nominal dollars) available during the initial 21-year period of the program (FY2011 through FY 2031). For the initial call for projects, bonds were issued in FY 2011 and FY 2012, making the maximum net programming amount of \$82.3 million available after deducting for bond costs. Funding for the remaining nine-year period of M2 will not be programmed until a future call for projects is warranted. This approach provides a hedge against economic uncertainty and preserves funding for future system expansion.

# **Selection Criteria**

Specific selection criteria will be used to evaluate competitive program project applications. Emphasis is placed on projects with firm funding commitments and overall project readiness as shown on Table 5-1. In addition, projects will be evaluated based upon existing and future transit usage, intermodal connectivity, and community land use attributes. Although a local match commitment is not required, projects that leverage M2 funds with at least 10 percent (10%) from other sources are encouraged and will be more competitive.

# **Application Process**

Project grants are determined through a competitive application process. Local agencies seeking funding must complete a formal application and provide supporting documentation that will be used to fully evaluate the project proposal as outline below.

Complete information application

- Provide funding/operations plan
- Grants subject to a cooperative funding agreement

A call for projects for the initial funding cycle was issued in January 2009. The need for a future call will be determined by the OCTA Board of Directors. Complete project applications must be submitted by the established due date to be considered eligible for consideration.

The funding plan shall include, at a minimum, the following information:

- Financials (Funding needs, match rate funding availability, operations funding assurances, public-private partnership arrangements, bond financing projections)
- Project development and implementation schedule
- High speed rail ridership projections
- Any additional information deemed relevant by the applicant

Applications will be reviewed by the Authority for consistency, accuracy and concurrence. Once applications have been completed in accordance with the program requirements,

#### 2024 Call for Projects

As of <u>5/13/2024</u>



the projects will be scored, ranked and submitted to the T2020 Committee and Board of Directors for consideration and funding approval.

The final approved application (including Financial Plan) will serve as the basis for any funding agreement required under the program.

#### Reimbursements

This program is administered on a reimbursement basis for capital improvements, planning design, ROW acquisition, and related bond financing costs. Reimbursements will be disbursed upon review and approval of a complete expense report, performance report, and consistent with the executed cooperative agreement.

#### Status Reports

Projects selected for funding will be subject to submittal of an annual financial plan update in order to receive project reimbursement payments during the following fiscal year. The updated financial plan will be due as a supplement to the annual Measure M eligibility process (typically due on June 30<sup>th</sup>).

#### **Project Cancellation**

Projects deemed infeasible during the planning process will be cancelled and further expenditures will be prohibited (except where necessitated to bring the current phase to a logical conclusion). ROW acquired for projects which are cancelled prior to construction will require repayment to the contributing funding program(s) within a reasonable time as determined by the Board.

Cancelled projects will be eligible for re-application upon resolution of issues that led to original project termination.

# Audits

All M2 payments are subject to audit. Local agencies must follow established accounting requirements and applicable laws regarding the use of public funds. Failure to submit to an audit in a timely manner may result in loss of future funding. Misuse or misrepresentation of M2 funding will require remediation which may include repayment, reduction in overall grant, and/or other sanctions to be determined. Audits shall be conducted by OCTA Internal Audit department or other authorized agent either through the normal annual process or on a schedule to be determined by the OCTA Board of Directors.

Proceeds from the sale of excess ROW acquired with program funding must be paid back to the project fund as described in the executed funding agreement.



#### **Application Guidelines**

Funding grants provided through M2 are determined through a competitive application process. Project selection is based upon merit utilizing a series of qualitative and quantitative criteria. Candidate projects are required to submit a financial plan with sufficient data to enable an adequate evaluation of the application. Each jurisdiction is provided broad latitude in formatting, content and approach. However, key elements described below must be clearly and concisely presented to enable timely and accurate assessment of the project.

#### **Financial Details**

Each candidate project must include all phases through construction of facilities and implementation of service. The financial plan will include, at a minimum, the following information:

- Estimated project cost for each phase of development (planning, environmental, permitting, design, ROW acquisition, construction, and project oversight)
- Funding request for each phase of project implementation with match funding amounts and sources clearly identified
- Realistic project schedule for each project phase
- Demonstrated financial commitments for match funding and ongoing operations (through first five years of operation)
- Discussion of contingency planning for revenue shortfalls
- Revenue projections and methodology where on-site commercial activity or advertising revenue is expected to support implementation and/or operations costs
- ROW status and strategy for acquisition
- Revenue sharing proposals (where applicable)

# **Technical Attributes**

The formal application must include feasibility and efficacy components to demonstrate transportation benefit to ensure the selected project(s) meet the spirit and intent of M2. Merit will be demonstrated through technical attributes and industry standard methodologies. The following site-specific data will be included and fully discussed in the application:

- Current employment estimates within five-mile radius of project site (cite reference)
- Freeway lane miles within five-mile radius of site (provided by OCTA upon request)
- Planned job density within 1,500' radius of project boundary based upon current General Plan
- Planned housing density within 1,500' radius of project boundary based upon current General Plan

#### 2024 Call for Projects

As of <u>5/13/2024</u>



- Daily transit boardings within five-mile radius of project boundary (include rail and fixed route bus/shuttle)
- Daily transit boardings growth within five-mile radius of project boundary with projection methodology fully presented for opening day operations
- Description of all transit modes serviced by the site at time of application
- Discussion of new transit modes (including high speed rail) served by the site as a result of proposed project (opening day)
- Service coordination plan (how will proposed project facilitate transfer between transit services?)

# **Other Application Materials**

Supporting documentation will be required to fully consider each project application. In addition to the funding plan described above, local agencies will be required to submit the following materials:

<u>Council Resolution</u>: A Council Resolution authorizing request for funding consideration with a commitment of project match funding (local sources) and operating funds as shown in the funding plan.

<u>Lease/Cost Sharing Agreements</u>: Copies of leases, cost sharing (match funding), and/or land dedication documents. Confidential agreements may be included by reference when accompanied by affidavit from City Treasurer or Finance Director.

<u>Project Documentation:</u> If proposed project has completed initial planning activities (such as PSR or equivalent, EIR, or design), evidence of approval should be included with the application. Satisfactory evidence includes project approval signature page, engineer-stamped site plan, or other summary information to demonstrate completion or planning phases. The applicant will be asked for detailed information only if necessary, to adequately evaluate the project application.

# Comprehensive Transportation Funding Programs



	TABI	LE 5-1					
Point Breakdown for Metrolink Gateways (Project T) Maximum Points = 100							
ncial Commitment (30 points)		Transit Usage (20 points)					
Total Project Cost (information only)		Existing transit boardings (within 5 miles)					
\$ (capital)	(No Points)	>75,000 a day	4 points				
		50,000 to 75,000 a day	3 points				
Percent of M2 for capital		25,000 to 49,000 a day	2 points				
50% or less	16 points	<25,000 a day	1 point				
51% to 65%	12 points						
66% to 80%	8 points	Transit boardings growth (within 5 miles)					
81% to 90%	4 points	>20,000 daily increase	8 points				
		15,000 to 20,000 daily increase	6 points				
Level of commitment from private partners		10,000 to 14,900 daily increase	4 points				
Investment agreement (binding)	8 points	<10,000 daily increase	2 points				
		sto,000 daily increase	2 points				
Commitment letters	2 points	Consistent vide-ship projections					
0074		Consistent ridership projections					
OCTA concurrence with financial		100% to 110% of OCTAM*					
assumptions/analysis		111% to 120% of OCTAM					
Yes	6 points	121% to 140% of OCTAM					
No	0 points	*Projections below OCTAM get 8 points					
liness (20 points)		Intermodal Connections (18 points)					
High-speed rail system status		Number of current transit modes provided					
In constrained 2008 RTP	10 points	>6	5 points				
Added in unconstrained RTP	2 points	4 to 6	3 points				
		<4	1 point				
Land acquired for total project							
Yes	5 points	Future increase in the number of transit					
No	0 points	modes					
	o ponito	>5 added	10 point				
Project design status		3 to 5 added	6 points				
	E mainta	S to 5 added <3 added	•				
Design complete	5 points	<5 added	2 points				
Environmental complete	3 points	<b></b>					
PSR equivelent complete	1 point	OCTA concurrence with intermodal analysis					
		Yes	3 points				
onal Markets / Land Use (12 points)		No	0 points				
Adjacent freeway lane miles (within five miles							
>500 lane miles	3 points						
400 to 500 lane miles	2 points						
<400 lane miles	1 point						
Current employment (within 5 miles)							
>350,000	3 points						
200,000 to 350,000	2 points						
<200,000	1 point						
Planned job density within 1,500 feet							
>2.0 avg. floor area ratio	3 points						
1.5 to 2.0 avg. floor area ratio	2 points						
<1.5 avg. floor area ratio	1 point						
Planned housing density within 1,500 feet							
>35 dwelling units/acre							
>35 dwelling units/acre							
20 to 35 dwelling units/acre							

# 2024 Call for Projects



This page intentionally left blank



# Chapter 6 – Community-Based Transit/Circulators (Project V)

# Overview

The M2 Community-Based Transit/Circulators Program, referred to as Project V, establishes a competitive process to enable local jurisdictions to develop communitybased, local transit services that complement regional transit services and meet needs in areas not adequately serviced by regional transit. Project V services cannot duplicate or compete with existing OC Bus services or other existing services. Exceptions to this policy may be considered on a case-by-case basis.

Regional Transit: Regional Transit services are provided by OCTA, specifically through OC Bus routes 1 through 99 (and excluding those route sections that perform less than 10 boardings per RVH). Additional information on OCTA routes and schedules can be accessed from the OCTA website at <u>www.octa.net</u>.

Projects must meet specific criteria in order to compete for funding through this program. In addition, local jurisdictions will be required to demonstrate the ability to provide funding match for capital and ongoing local share of operations and maintenance (O&M) using non-OCTA resources. Public-private partnerships are encouraged but not required. However, such efforts need to be applied for by a CTFP eligible local agency. Local jurisdictions are also encouraged to partner and coordinate with each other.

## **General Program Objectives**

- To provide community transit service that is safe, clean, and convenient.
- To encourage new, well-coordinated, flexible transportation systems customized to each community's needs.
- To develop financially sustainable local transit services that complement regional bus and rail service.
- To meet transportation needs in areas not served by regional transit with reliable and viable transit services.

# **Eligible Service Categories**

The services currently eligible for this program generally fall into two service categories defined as Traditional Project V transit services and On-Demand mobility services. These categories allow for special operating characteristics to be considered in the evaluation and administration of distinctive transit delivery models. The eligible service types under each category are as follows:



Traditional Project V transit services include the following service types:

- fixed route
- deviated fixed route
- circulators and rubber-tire trolleys
- point-to-point shuttle services (event parking shuttles)

On-Demand (mobility) services<sup>1</sup> include the following service types:

- ride-hailing or transportation network companies (TNC)
- microtransit

Note: Emerging technology has enabled users (frequently through smart phones and appbased programs) to inform their mobility choices resulting in greater access and efficiency. To be considered for Project V funding, all On-Demand services must only be provided in a shared ride platform.

All Project V services must meet the Americans with Disabilities Act (ADA) requirements, which extend to ride-hailing or scheduling.

# 2024 Call for Projects Objectives (in order)

- 1. To continue funding existing projects<sup>2</sup> that are expiring.
- 2. To support expansion of existing projects<sup>2</sup> services.
- 3. To support new Traditional Project V services.
- 4. To allow for on-demand services that provide shared ride options.

Other Priorities to Promote Fiscal Responsibility:

- To consolidate continuing existing services into one grant as the project is extended.
- To engage in competitive procurements for service providers of all service types and re-procurements of service providers for all continuing existing services.

- Based on contracted mobility providers responding to user-initiated requests for transportation (ride-hailing).
- User trips occur within a designated service area or boundary.
- May include designated user pickup/drop-off locations within a suitable distance from desired destinations.
- Users have an expectation of ridesharing where all trips may include diversions and deviations to serve other user-requested trips in an efficient and effective manner.

<sup>2</sup> Existing Projects are defined as previously funded ongoing Project V services, which may expire and at minimum, meet the cost per boarding requirement.

## 2024 Call for Projects

<sup>&</sup>lt;sup>1</sup> On-Demand services involve similar service designs and characteristics including, but not limited to:



# 2024 Call for Projects

The 2024 Call for Projects (call) will provide community-based transit/circulators across Orange County, which meet program objectives (emphasis will be focused on 2024 call objectives). For this call, OCTA shall program projects up to a seven-year period, from fiscal year (FY) 2024/25 – FY 2030/31. Specifics on the funding policies that apply to this call are identified in subsequent paragraphs. Each section should be read thoroughly before applying for funding. Applications should be prepared for the service type(s) that best fit the proposed projects.

# Applications

In order for OCTA to consider a project for funding, applications will be prepared by the local agency utilizing the project application form, available electronically from OCTA. Agencies are required to submit electronic and hardcopy applications for the 2024 call by **5:00 PM PST on Thursday, January 25, 2024**. Late submittals will not be reviewed or considered. The local agency responsible for the project application must submit the application and any supporting documentation via OCFundtracker as outlined below.

A separate application package must be completed for each service category (Traditional Project V transit service or On-Demand service) and uploaded to OCFundtracker (<u>https://ocfundtracker.octa.net</u>). **One electronic copy via file upload to OCFundtracker and one (1) unbound printed hardcopy** of each application and any supporting documentation including KMZ files, must be submitted to OCTA by the application deadline. Hardcopy application packages shall be mailed or delivered in person to:

By mail: Adrian Salazar Orange County Transportation Authority 550 South Main Street P.O. Box 14184 Orange, CA 92863-1584 Tel: (714) 560-5363 In person:

Orange County Transportation Authority 600 South Main Street Orange, CA 92863-1584

# **Application Process**

Project V allocations are determined through a competitive application process. Local agencies seeking funding must complete a formal application and provide supporting documentation that will be used to fully evaluate the project proposal. An application for any proposed service must include a detailed funding/operations plan.



The project application shall include, at a minimum, the following information (see Scoring Criteria section for further information):

- Project need, goals and objectives.
- Project development and implementation schedule.
- Funding plan (funding needs, match funding commitment and source, operations funding assurances, passenger fare rate schedule, public-private partnership arrangements, and ADA considerations, if applicable).
- Proposed and/or ongoing service and operations plan.
- O&M facility management and vehicle storage or parking.
- KMZ file(s) of proposed service area and route boundaries, sufficient to support OCTA geocoding efforts.
- Ridership projections.
- Service Coordination Plan demonstrating support of proposed Project V service(s) with existing services such as OCTA transit services, existing Project V services, Metrolink, I-Shuttle, Anaheim Transportation Network and/or Senior Mobility Program (Project U).
- Request to merge existing and or new grants, include a multi-year corresponding financial plan by FY that shows the total combined revenues, expenditures and revenue vehicle service hours by year.
- Confirmation of competitive procurement or re-procurement plan. Services that are provided with agency employees are exempt from this requirement.
- Any additional information deemed relevant by the applicant and/or OCTA.

Complete project applications must be submitted by the established due date to be eligible for consideration.

Applications will be reviewed by OCTA for alignment and consistency with program requirements and goals. For applications completed in accordance with the program requirements, the projects will be scored, ranked, and, if score dictates, submitted to the Transit Committee and the Board for consideration and potential funding approval. The process is expected to be concluded by Spring 2024.

The final approved application (including funding plan) will serve as the basis for any cooperative agreements required under the program. The approved projects will be subject to the CTFP Guidelines for project delivery requirements.

# Application Guidelines

Project selection is based upon merit utilizing a series of qualitative and quantitative criteria. Candidate projects are required to submit a financial plan with sufficient data to enable adequate evaluation of the application. Each agency is provided broad latitude in

#### 2024 Call for Projects



formatting, content, and approach. Please ensure all required information listed under the preceding Application Process section is included. Key elements must be clearly and concisely presented to enable timely and accurate assessment of project applications.

## Financial Details

Each candidate project application must include all phases through construction of facilities. The financial plan will include, at a minimum, the following information:

- Estimated project cost for each phase of development (Initial/Startup Marketing Cost to Establish Service, Capital including equipment and vehicle acquisition, construction, if applicable, O&M, ongoing marketing, and project oversight).
- Preliminary cost estimates for O&M should be coordinated with OCTA and be based upon realistic estimates provided by applicable potential vendors.
- Funding request phase of project implementation with match funding amounts, match rate (%), and funding sources clearly identified.
- Consideration of ADA costs, if applicable.
- Demonstrated financial commitments for match funding and ongoing operations.
- User fare subsidy paid by the agency and intended for reimbursement through Project V, if applicable.
- Discussion of contingency planning for revenue shortfalls.
- Revenue projections and methodology where commercial activity is expected to support implementation and/or operations costs.
- Project readiness status.
- Realistic project schedule for each project phase.

# Scoring Criteria

Specific scoring criteria will be used to evaluate the competitive program project applications. Emphasis will be placed on projects with firm financial commitments, overall project readiness, and consistency with the 2024 call objectives. In addition, projects will be evaluated based upon ridership projections, areas served, cost effectiveness, and local/regional benefits.

The formal application must include feasibility and efficacy components in order to demonstrate transportation benefits and to also ensure that selected project(s) meet the spirit and intent of M2.

Merit will be demonstrated through technical attributes and industry standard methodologies. The following data will be included and fully discussed in the application:

- Matching rate and funds.
- Level of commitment from non-applicant partners.
- Estimated capital, initial marketing, and continuing O&M costs.



- Projected daily boardings with projection methodology fully presented.
- Estimated operating cost per boarding and per RVH.
- Project readiness defined by a clear, accurate and reasonable operations plan, also includes initial operating period and service implementation startup plan for seasonal services or special event readiness.
- Community connections; connections to fixed route bus and rail.
- Projected annual visitors served by seasonal route(s).
- Community outreach supporting the proposed service.
- Agency experience deploying comparable services.

Each application can receive a maximum of 100 points. See Table 6-2 for scoring categories and percentage distribution.

# **Other Application Materials**

Supporting documentation will be required to fully consider each project application. In addition to the information described above, local agencies will be required to submit the following materials:

<u>Council Resolution:</u> A council resolution or minute action authorizing request for funding consideration with a commitment of project match funding (local sources) and operating funds as shown in the funding plan. A resolution or minute action must be approved by the local agency's governing body. The resolution or minute action shall serve as the local agency's formal request for Project V funds and must state that matching funds will be provided by the agency. All funding requests must be listed in the resolution or minute action.

At minimum, a draft resolution must be submitted with the application by the January 25th deadline. A final adopted resolution (or minute action) must be submitted to OCTA by Thursday, February 15, 2024, to be considered for funding recommendation. A sample resolution is included in Exhibit 6-2. Local agencies, at a minimum, must include items a-m in Exhibit 6-2.

<u>Lease/Cost Sharing Agreements:</u> Copies of leases, sponsorship, and/or advertising revenue documents, including appropriate vehicle specifications and safety features. Confidential agreements may be included for reference when accompanied by affidavit from city treasurer or finance director.

<u>Project Documentation:</u> If the proposed project has completed initial planning activities, evidence of plan approval should be included with the application. Satisfactory evidence includes sponsor agency council or board action approval signature page, engineer-stamped site plan, or other summary information to demonstrate completion of planning



phases. The applicant will be asked for detailed information only if necessary, to adequately evaluate the project application.

<u>Operations Plan:</u> In addition to the financial details indicated in this chapter, the operations plan submitted shall include the following technical data: a route map and geocoded service area, stop or pick up location listing, draft timetable that includes begin/end dates, frequency and cycle time, days of the week, start and end times; summary of vehicle types and specifications, fleet size, and vehicle maintenance plan, if applicable; projected annual revenue vehicle hours; ride-hailing or ride request process; ADA accommodations or comparable alternative; any other applicable supporting documentation.

#### Pre-Award Activities

Pre-award activities are allowable under Precept 6. A grantee may, at its own risk and without an executed OCTA Cooperative Agreement, obligate funds. Expenditures that are paid prior to an executed OCTA Cooperative Agreement, but after July 1 of the programmed FY must be identified in the grant application and must be submitted to OCTA for administrative approval prior to the implementation of the project.

OCTA staff is available to respond to applicant questions and provide guidance regarding Project V applications prior to the submittal deadline, upon request. In order to ensure the best use of M2 funds and assist eligible jurisdictions, applicants may engage in a preapplication process with OCTA staff in project planning, cost estimate development, and determination of likely projected competitiveness. Specific meeting times will be established once the call is initiated.

## Application Review and Program Adoption

Applications will be reviewed by OCTA for consistency, accuracy, and concurrence. Applications determined to be complete and in accordance with program requirements and objectives will be scored, ranked, and submitted to the OCTA Transit Committee and OCTA Board for final consideration and funding approval.

The call schedule is detailed below:

Board authorization to issue call: November 13, 2023 Application submittal deadline: Thursday, January 25, 2024 at 5:00 PM PST Final adopted resolution (or minute action) deadline: Thursday, February 15, 2024 Transit Committee/Board approval: Spring 2024



## **Funding Information**

Agencies may be awarded, no more than \$592,000 annually for Traditional Project V services or service expansion, based on proposed RVH<sup>3</sup> and no more than \$296,000 for On-Demand services in Year 1 of the call cycle. See Table 6-1 below for the maximum annual allocation for the 2024 call programming period. Funding will be available starting in FY 2024-25 and shall not extend beyond seven years. The minimum local match is ten percent (10%) for Traditional Project V services and capital/equipment and fifty (50%) for On-Demand services. Agencies will receive points for committing to a higher match rate. Agencies can consolidate existing continuing grants in the 2024 call to simplify project administration and can exceed the maximum annual allocations listed for continuing services, when merging multiple grants.

Grant Year	Fiscal Year	Traditional Services	<b>On-Demand Services</b>
Year 1	FY 25	\$592,000	\$296,000
Year 2	FY 26	\$610,000	\$305,000
Year 3	FY 27	\$628,000	\$314,000
Year 4	FY 28	\$647,000	\$323,500
Year 5	FY 29	\$665,000	\$332,500
Year 6	FY 30	\$685,000	\$342,500
Year 7	FY 31	\$705,000	\$352,500

#### Table 6-1 Maximum Annual Project V Funding Allocation

Note: FY 25 funds will be available July 1, 2024. Expenses incurred before this date will not be eligible for reimbursement.

## **Project Participation Categories**

Transit needs may differ from one location to the next, and projects pursued under this program have significant latitude on how the challenge of providing community-based transit will be delivered. However, emphasis upon program 2024 call objectives is highly encouraged. The program categories listed below identify key project elements that can be pursued through Project V. The program categories eligible for funding through Project V are:

<u>Capital – Eligible Expenditures</u>

• Bus and vehicle leases/purchases for the purposes of providing Traditional Project V transit or microtransit services. If the purchase of vehicles is more cost

<sup>&</sup>lt;sup>3</sup> OCTA uses reported costs per RVH from FY 22-23 to determine annual maximum. Agency to populate proposed operations plan in application.



efficient than a lease, justification and supporting documentation must be provided. Vehicle purchase requests will be evaluated by OCTA for approval on the basis of cost effectiveness.

- Equipment for the deployment, implementation and use of Project V-funded services, including but not limited to:
  - Bike racks
  - Dispatch/routing software
  - Communications/passenger information equipment
  - Fare collection equipment
  - Reasonable passenger amenities, generally consistent with Chapter 3 (Project W eligible items)
  - ADA equipment for vehicles
- Major revenue service vehicle maintenance and repairs (e.g., replacement of transmission, engine, etc.).
- Maintenance facilities and fueling stations required for new and/or substantially revised or modified transit service and directly related to Project V service.
- Reasonable stop improvements and amenities (generally including signage, furniture and shelters and consistent with Chapter 3 Project W eligible items) for Project V-funded service stops only.
- Service vehicle wraps (including replacement).

If capital purchases (bus/vehicles, equipment, facilities, bus stop amenities, etc.) are provided with Project V funds, there is an expectation that these capital items will be used for their entire useful life and/or through the termination of the service. If termination occurs prior to the completion of the capital item's useful life and/or grant term, the local agency shall repay OCTA the same percentage of the sale price (or estimated value of the asset(s) based on straight line depreciation of the asset[s]), consistent with the Project V percentage of the initial purchase. Useful life shall be based upon OCTA's policy for service life, where applicable.

Initial/Start-up Marketing Costs to Establish Service – Eligible Expenditures

- Print copy, digital artwork and identity creation associated with publication, marketing, and initial deployment of service.
- Initial/start-up marketing costs to establish and publicize new and/or expanded services will be capped at \$80,000 (total).

Initial/Start-up Marketing costs will not be considered in the calculation of the O&M cost per boarding subsidy limitations outlined below. However, costs submitted for reimbursement would still require a minimum local match of ten percent (10%). OCTA will provide M2 (OC Go) logo decals for all Traditional Project V transit and microtransit service vehicles, as needed.



Operations and Maintenance (O&M) – Eligible Expenditures (Costs to Perform Service)

- Fixed route and deviated fixed route local circulator and trolley services.
- Special event shuttle services for events that will create significant congestion.
- Approved On-Demand services (contingent on proposed service plan, anticipated service performance, consistency with 2024 call objectives, and demonstration that ADA requirements can be met). Additional information on On-Demand services provided in subsequent paragraphs.
- Transportation services with prescribed periods (i.e., daily, weekend, seasonal, and/or special event) and spans (timeframes) of operations.
- Transportation services provided must be operated non-OCTA service providers.
- Expansion of existing services will only be considered if the existing service has clearly met minimum performance standards and will expire within the current call period.
- Ongoing vehicle maintenance (does not include capital replacement. e.g., engines, transmissions, etc.).
- Temporary off-site parking for special events subject to agreement with the property owner and approved by OCTA.
- Parking leases and vehicle storage fees for service operating fleet. Proportional reimbursement for vehicle storage at agency facility or property, with OCTA approval.
- Regular and ongoing marketing efforts, including expenditures related to seasonal or special event service schedules, marketing materials such as flyers, brochures and community outreach efforts.

O&M costs are subject to OCTA cost per boarding subsidy limitations discussed in subsequent sections. Reimbursement for regular and ongoing marketing efforts will be capped at \$25,000 annually and are included as part of the O&M cost.

Agencies using a contracted service provider are required to competitively procure.

Additional Information (On-Demand Services):

- Microtransit services may provide passenger pickup and drop-off at exclusively designated locations; or include door-to-door service within the proposed service area boundary.
- Ride-hailing services primarily consist of operators who are independent contractors providing door-to-door service within the service area boundary.
  - May have implications on contracts, cost, insurance, liability, performance, operations, etc.
- Some mobility providers for shared ride-hailing services may have age restrictions for youth travel.



- Considerations for microtransit service scalability and flexible deployment are required to right-size fleet to the desired service area and travel demand volumes/patterns.
- Agencies proposing shared ride-hailing services are encouraged to consider demand management options.
- Agencies using a contracted service provider are required to competitively procure.

## **Ineligible Categories**

Project V funds may not be used for the following:

- Planning for new service (NOT AVAILABLE FOR 2024 CALL)
- Micromobility services (e.g., shared bicycle, scooters)
- Right-of-way (ROW) acquisition
- Services that duplicate or compete with existing transit services
  - In order to justify transit service is not being supplanted, local agencies must document and explain how their proposal will not compete with the existing transit services. Final determination of duplication of or competing with existing transit service will be determined by OCTA staff on a case-bycase basis.
- Fare subsidies (free shuttles are not considered subsidized fare for this program)
- Indirect costs

## **Project Requirements**

All projects funded through Project V must comply with the CTFP Guidelines, unless specifically noted in the agreement with the local agency, and must comply with applicable state and federal laws, including ADA requirements for transit services.

#### Capital – Project Requirements

Project V funding is available to offset the costs of purchasing or leasing vehicles, equipment and other appropriate and reasonable capital amenities as described in Chapter 3, under eligible costs. Progress on capital projects must be reported to OCTA through the CTFP semi-annual review process. Agencies must inspect vehicle(s) to ensure they meet specifications prior to final acceptance and withhold retention until warranty issues and/or final acceptance is met and approved by the local agency.

If capital purchases (bus/vehicles, equipment, facilities, bus stop amenities, etc.) are provided with Project V funds, there is an expectation that these capital items will be used for their entire useful life and/or through the termination of the service. If termination occurs prior to the completion of the capital item's useful life and/or grant

#### 2024 Call for Projects



term, the local agency shall repay OCTA the same percentage of the sale price (or estimated value of the asset(s) based on straight line depreciation of the asset[s]), consistent with the Project V percentage of the initial purchase. Useful life shall be based upon OCTA's policy for service life, where applicable.

### <u>O&M – Project Requirements</u>

OCTA has established an operating reserve as part of this program that may be used to support the costs of O&M for Traditional Project V transit and On-Demand services. The operating reserve is subject to the following requirements:

- The OCTA subsidy allows awarded agencies to be reimbursed on a pro-rata basis, but not to exceed \$10.81 per boarding/user or 90 percent (90%) of net operating and maintenance costs<sup>4</sup> for Traditional services and fifty percent (50%) of net operating costs for On-Demand services (after deducting fares and non-OCTA subsidies), whichever is less<sup>5</sup>.
- Project V service shall meet the minimum performance standard, which is a maximum cost per boarding of twice the per boarding subsidy. Should the service's cost per boarding exceed twice the per boarding subsidy as reported quarterly, OCTA will provide written notice to the local agency and request a City Council/ Board of Supervisor's response with direction to continue, restructure, or cancel the service. Only one written notification per fiscal year will be sent to allow sufficient time for the agency to make its decision. Performance standards for On-Demand shared ride-hailing or TNC services will be determined specifically for each service and may be based on cost per user, cost per mile, cost per hour, or other applicable performance measure.
- As part of the Project V service, local agencies must develop methods to measure ridership satisfaction and customer satisfaction (CS) based on customer surveys and on-time performance (OTP) based upon local service objectives. OCTA will work with agencies to establish appropriate OTP and CS performance metrics.
- Awarded agencies must submit monthly O&M costs and ridership and fare performance data to OCTA on a quarterly basis. This information will be used to provide a report to the OCTA Transit Committee and Board, which is anticipated to be provided on a semi-annual basis.
- Consistent with Federal law, ADA complementary paratransit or ADA comparable service is required for certain types of Project V funded services.

<sup>&</sup>lt;sup>4</sup> Net Operating Costs include regular and ongoing marketing expenses for reimbursement purposes.

<sup>&</sup>lt;sup>5</sup> Note: Reimbursement for Planning for New Service, Capital, and Initial Marketing Costs to Establish Service are not subject to OCTA cost per boarding subsidy limitations and may be reimbursed at up to 90% of total eligible phase costs, depending upon the local agencies' match commitment.



- For Project V-funded fixed-route services within the existing OC Access paratransit service areas, OC Access paratransit services will be provided independently with Project V-funds through OCTA Board policy.
- For Project V-funded non-fixed route services (i.e., on-demand, ridehailing) or fixed route services that do not meet the criteria listed above, the local agency will be required to provide ADA comparable services and include cost for service or a funding plan as part of the project application.
- Agencies receiving Project V funds may be required to adopt a paratransit plan prior to starting operations.
- Agencies receiving Project V funds for scheduled fixed route services are required to provide scheduling information in the required format for General Transit Feed Specification (GTFS).
- In order to allow for market competition, new, ongoing, or continuing services must re-bid for a service contractor or service provider as soon as the current term expires or by June 30, 2026, whichever is earlier, unless the agency can provide documentation that they have gone through a competitive procurement process in FY 2022-23 or later. Project V services should be rebid through competitive procurement every three to seven years to ensure the agency is receiving the best rates. This requirement would not apply to services that are being provided by local agency staff.

# Agency Match Requirements

Agencies are required to provide a minimum ten percent (10%) non-OCTA local match (net any fares collected) for Traditional Project V transit services O&M and capital. A minimum match of fifty percent (50%) is required for new or continuing On-Demand services funded through the 2024 call. The match may be comprised of any combination of private contributions, advertising revenues, and local discretionary funds. The match must be a local agency contribution and may not be made up of in-kind services. Capital match funding commitments in excess of ten percent (10%) are eligible for additional points. Traditional Project V transit services O&M match funding commitments in excess of twenty percent (20%) and On-Demand services O&M match funding commitments in excess of sixty percent (60%) are eligible for additional points in the application. The OCTA contribution for O&M will not exceed \$10.81 per boarding/user. Therefore, the actual match provided by the local agency may be greater than ten percent (10%) or fifty percent (50%) depending upon service type and ridership. Agency match commitments will be incorporated into cooperative agreements.



# **Eligibility Requirements**

Minimum eligibility and participation requirements must be considered before a project funding application should be submitted. Adherence to strict funding guidelines is required by the M2 Ordinance. Additional standards have been established to provide assurance that M2 funds are spent in the most prudent and effective manner. There is no guarantee that funding will be approved during a particular call. If no acceptable project is identified during a funding cycle, a subsequent call may be scheduled at an appropriate time.

- Applicant must be eligible to receive M2 funding (established on an annual basis) to participate in this program.
- Support recommendations from OC Transit Vision, local transit planning efforts and goals of the Sustainable Communities Strategy, and 2024 call objectives.
- Supplement existing transit services (and commitments) and emphasize service to areas not served by transit.
- Proposed services may not duplicate or compete with existing transit services.
- Demonstrate availability of local share of O&M funding for the application's specific time horizon.
- Demonstration of cost reasonableness.
- Agency must have a financial plan outlining a funding strategy for ongoing O&M (maximum of seven years).
- Local agency will be required to enter into a cooperative funding agreement with OCTA.
- The project description must include information on how service is meeting ADA complementary or comparable service requirements noted under O&M in the Project Requirements section above, and these costs must be included in the project application.
- Complete applications must be approved by the City Council/Board of Supervisors and partner jurisdictions, if applicable, as part of the submittal to OCTA to demonstrate adequate community and elected official support, consistent with the resolution submittal deadline, for eligibility consideration.
- Local agencies will be required to submit National Transit Database data to OCTA, or local agency's operator must submit directly to the National Transit Database, if applicable.
- Proposed vehicle types must have appropriate specifications and safety equipment for service type and anticipated passenger loads.
- Must demonstrate that project meets competitive procurement requirement previously noted under the O&M Project Requirements section.



## Reimbursements

The initial marketing costs to establish service, capital, and O&M phases will be administered on a reimbursement basis. Initial marketing costs to establish service, capital, and O&M reimbursements will be disbursed upon review and approval of a complete invoice and accompanying expense reports uploaded to OCFundtracker, performance report, and consistent with cooperative funding agreement requirements and specifications.

OCTA's operating subsidy for O&M will be no more than Ten Dollars and Eighty-One cents (\$10.81) per boarding/user or Ninety Percent (90%) of net O&M costs, whichever is lower for Traditional Project V transit services and Fifty Percent (50%) of net costs for On-Demand services (after deducting fares and non-OCTA subsidies), whichever is less. Local agency matching commitment to OCTA for ongoing operating assistance will be in accordance with terms identified in the cooperative funding agreement.

## **Calculation of Payment**

OCTA's operating subsidy will be no more than Ten Dollars and Eighty-One cents (\$10.81) per boarding/user <u>OR</u> Ninety Percent (90%) of net O&M costs for Traditional Project V transit services, whichever is lower. An example of a payment calculation to differentiate between the two scenarios is provided as follows:

SAMPLE PAYMENT CALCULATION ASSUMPTIONS: 10% MATCH and 1,500 BOARDINGS				
Operating Cost	\$23,000			
Fare Revenue (deduct)	-\$ 3,000			
Net Operating Cost	\$20,000			
Agency Match (10%)	\$ 2,000			
Agency Reimbursement (90% of net O&M)	\$18,000			
or				
Operating Cost	\$23,000			
Fare Revenue (deduct)	-\$ 3,000			
Net Operating Cost	\$20,000			
\$10.81 x Boardings (\$10.81 x 1,500)	\$16,215			
Agency Match	\$ 3,785			
Agency Reimbursement (\$10.81 per boarding/user)	\$16,215			

Note: In this case, the local agency would be reimbursed for the **lower**, \$10.81 per boarding/user amount.



# Scope Reductions/Modifications and Cost Savings

Agencies may request a scope change so long as the overall project benefits committed to in the Board-approved application can still be delivered. Any requests for scope modifications of an approved project must be submitted to OCTA staff in advance of the change to ensure consistency with the program requirements. Requests must include the status of the Project V grant, detailed description of the modification, rationale for the proposed modification, and potential impacts to the community and funding. Note: Requests to change the category of service (i.e., Traditional and On-Demand) will not be considered.

For scope changes that do not have significant impacts to Project V service operations, such as changes to stop locations along the same route or adjustments to operating hours on regularly scheduled days, OCTA staff will review and provide notification to the local agency of either approval or rejection of the scope change or if the modification warrants Board approval.

For all other scope changes, OCTA staff will review the modification against the original project scoring criteria, ensure that the proposed change delivers comparable or better benefits to the public, and confirm consistency with Project V Program requirements. Contingent on staff's evaluation, the scope modification will be presented to the Board for review and approval.

Factors that may be considered in determining when a scope change may be presented to the Board may also include the following from OCTA's service and fare change policy. This primarily applies to fixed route or seasonal services but may be adapted as applicable to other service types:

A Major Service or Scope Change is defined as a numerical standard, as expressed by the distribution of routes as measured against the existing level of service. The following is considered a major service change:

1. Route Alignment Reduction or Elimination -

Reducing an existing route by more than 50 percent of directional route miles or reducing an existing route by more than 50 percent of bus stops.

2. Route Alignment Extension or New Route -

Adding a new route or a route segment that increases directional route miles of an existing route by more than 50 percent and when more than 50 percent of the new service bus stops are along currently unserved street segments.

3. Route Level Service Hour Change -

Increase or decrease of the following levels of service on a route within 12 months:



Weekday service increase or decrease of 25 percent or more annualized vehicle revenue hours, or weekend service increase or decrease of 25 percent or more annualized vehicle revenue hours.

4. Systemwide Service Hour Change -

Increase or decrease of 25 percent of annualized vehicle revenue hours for all routes within 12 months.

If the proposed scope modification is approved by OCTA, any cost savings will be proportionally shared between OCTA and the grantee; for example, a reduction in Project V funds must be applied proportionally to maintain the approved local match percentage. All cost savings will be returned to the Project V Program for reallocation for subsequent calls.

# **Project Cancellation**

Projects deemed infeasible during the planning or implementation process will be cancelled and further expenditures will be prohibited except where necessitated to bring the current phase to a logical conclusion.

For vehicles or capital equipment owned by local agencies that were funded through Project V, if the service is discontinued, agencies shall repay OCTA for the vehicles or capital equipment at the same percentage of the sale price, or estimated value based on straight line depreciation of the asset(s) consistent with the Project V percentage of the initial purchase. Useful life shall be based upon OCTA's policy for service/asset life, where applicable.

Cancelled projects will be eligible for re-application upon resolution of issues that led to original project termination. <u>Cancellation by the local agency does not require OCTA approval but the local agency must notify OCTA as soon as possible.</u>

# Audits

All M2 payments are subject to audit. Local agencies must follow established accounting requirements and applicable laws regarding the use of public funds. Failure to submit to an audit in a timely manner may result in loss of future funding. Misuse or misrepresentation of M2 funding will require remediation which may include repayment, reduction in overall allocation, and/or other sanctions to be determined. Audits shall be conducted by the OCTA Internal Audit Department or other authorized agent either through the normal annual process or on a schedule to be determined by the OCTA Board.



# **Project V Branding**

Projects awarded Project V funding are required to place M2 (OC Go) decals on the vehicles used for fixed-route, community shuttles, seasonal services and regular microtransit. Local agencies will coordinate with OCTA in regard to the sizing, placement, and furnishing of decals. The implementing agency will be required to certify actual placement and visibility on a reasonable basis.

For all awarded services, local agencies are required to place M2 logos on marketing and related service publication materials, including software applications.

Promotion of the OC Go logo is not intended to overpower or take away from the service operated by the local agency but is intended to ensure transparency regarding the local sales tax measure expenditures.

An example of the M2 OC Go logo is shown as follows:





#### Table 6-2

## Community-Based Transit/Circulators (Project V) Scoring Criteria

Category	Points Possible	Percent
Financial Commitment		15%
Matching Funds	15	
Cost Effectiveness		10%
Estimated Operating Cost per Boarding and per RVH	7	
Supporting Documentation for Projected Costs	3	
Project Readiness		10%
Project Implementation Schedule and Service Startup Plan	7	
Project Feasibility or Planning Study Completed	3	
Operations Plan/Service Type		25%
Service Type	10	
Draft Timetable, Frequencies, Headways, and Round-Trip Cycle Times	3	
Fleet Size, Vehicle Types & Specifications	3	
Route Map and KMZ file w/ Existing Transit Service and Stop Locations	3	
Estimation of Revenue Service Hours	2	
ADA Service Plan / Paratransit Plan	2	
Contingency Plan for Revenue Shortfalls	2	
Ridership Projection		5%
Funding Plan		10%
Partnership Arrangements	4	
Service Coordination Plan	3	
Cost of ADA Services Considered/Addressed	3	
Community Benefit		25%
Local and Regional Benefits	20	
Documented Outreach and Community Support	5	
Total	100	100%

# 2024 Call for Projects



# Exhibit 6-1 Point Breakdown & Application Checklist for Community-Based Transit/Circulators (Project V)

Point Breakdown & Application Checklist can be found on the OCTA Project V Website:

www.octa.net/programs-projects/programs/funding-programs/call-for-projects/ctfp/community-based-circulators/



# Exhibit 6-2

# Sample Resolution for Community-Based Transit/Circulators Program (Project V)

Sample resolution template can be found on the OCTA Project V Website:

www.octa.net/programs-projects/programs/funding-programs/call-for-projects/ctfp/community-based-circulators/



This page intentionally left blank



# Chapter 7 – Regional Capacity Program (Project O)

# Overview

The RCP (Project O) is a competitive program that will provide more than \$1 billion over a thirty-year period. The RCP replaces the Measure M local and regional streets and roads competitive programs (1991-2011).

Although each improvement category described in this chapter has specific eligible activities, the use of RCP funding is restricted to and must be consistent with the provisions outlined in Article XIX and the California State Controller's <u>Guidelines Relating</u> to <u>Gas Tax Expenditures</u> (March 2019). These Guidelines are available at the following link: <u>https://www.sco.ca.gov/Files-AUD/Gas\_Tax\_Fund\_Guidelines.pdf</u>.

The MPAH serves as the backbone of Orange County's arterial street network. Improvements to the network are required to meet existing needs and address future demand. The RCP is made up of three (3) individual program categories which provide improvements to the network:

- The ACE improvement category complements freeway improvement initiatives underway and supplements development mitigation opportunities on arterials throughout the MPAH.
- The ICE improvement category provides funding for operational and capacity improvements at intersecting MPAH roadways.
- The FAST focuses upon street to freeway interchanges and includes added emphasis upon arterial transitions to interchanges.

Projects in the arterial, intersection, and interchange improvement categories are selected on a competitive basis. All projects must meet specific criteria in order to compete for funding through this program.

Also included under the RCP is the Regional Grade Separation Program (RGSP), which is meant to address vehicle delays and safety issues related to at-grade rail crossings. Seven rail crossing projects along the MPAH network were identified by the California Transportation Commission (CTC) to receive TCIF. TCIF allocations required an additional local funding commitment. The RGSP captures these prior funding commitments. Future calls for projects for grade separations are not anticipated.



# Funding Estimates

Funding will be provided on a pay-as-you-go basis. The RCP will make an estimated \$1.5 billion (in 2022 dollars) available during the 30-year M2 program. Programming estimates are developed in conjunction with periodic calls for projects. Funding is shared with intersection, interchange and grade separation improvement categories. No predetermined funding has been set aside or established for street widening.

# **Programming Approach**

Programming decisions are based upon project prioritization ranking, feasibility and readiness. Each round of funding has resulted in a diverse range of activities, cost and competitive score. Funding applications may seek financial assistance for planning, engineering, ROW, construction or a combination of these activities. Effective grant programs include a combination of project development as well as implementation projects. In order to ensure continued distribution of funding opportunities between small and large-scale projects, a tiered funding approach will be used.

Typically, OCTA has made approximately \$32 million available for each RCP (Project O) programming cycle. Category 1 projects are limited to those projects requesting \$5 million or less. Category 2 projects are defined as those requesting more than \$5 million in Measure M2 funds.

Tiered Funding Approach: The two-tiered funding (Tier 1 and Tier 2) approach will only be applicable to the RCP. This approach is proposed to prioritize high scoring projects while providing a balanced program with funding availability for small and large projects. The first tier is for projects scoring 50 points or higher, and the second tier is for all projects after first satisfying the Tier I ranking. Within Tier 1, two categories would be established with 60 percent (60%) (Category 1) of the M2 funds available for smaller projects (requesting \$5 million or less), and 40 percent (40%) (Category 2) of the M2 funds available for larger projects (requesting \$5 million or more). This approach is intended to broaden the distribution of M2 funds to higher scoring/lower cost projects and retain the ability to fund larger projects without placing formal funding caps on allocations. Any M2 funds not programmed in Tier I will be designated for Tier 2 allocation. A funding split between small and large projects is not recommended for Tier 2.

Applications may be for any project phase provided it represents a meaningful, logical terminus and is consistent with scoping from a previously funded project if applicable (i.e., if engineering was previously funded, the ROW and/or construction request must be for the same project scope).



	Category 1 (60%)	Category 2 (40%)	
Tier I >=50	<ul> <li>\$0 - \$5 million</li> <li>Score at least 50 points</li> <li>Logical, standalone project</li> <li>Unallocated balance shifts to Tier II for programming</li> </ul>	<ul> <li>\$5+ million request</li> <li>Score at least 50 points</li> <li>Logical, standalone project</li> <li>Unallocated balance shifts to Tier II for programming</li> </ul>	
Tier II	<ul> <li>Balance of unallocated funds from Tier I prioritization</li> <li>Request can be of any dollar value to compete in Tier II</li> <li>Multiple segments of the same project cannot be submitted under both categories.</li> </ul>		

# 2024 Call for Projects

Funding will be provided for the three RCP funding programs: ACE, ICE, and FAST. Chapter 7 details the specific program's intent, eligible project expenditures, ineligible project expenditures, and additional information that may be needed when applying for funds. Each section should be read thoroughly before applying for funding. Application should be prepared for the program that best fits the proposed project.

For this call, OCTA shall program projects for a three-year period (FY 24/25 - 26/27), based upon the current estimate of available funds. For specifics on the funding policies that apply to this call, refer to the Program Precepts as found in Section V of these guidelines.

# Applications

In order for OCTA to consider a project for funding, applications will be prepared by the lead agency. A separate application package must be completed for each individual project. Multiple variations of the same project (i.e. with different local match rates) will not be considered. If funding is requested under multiple program components for a single project (i.e. arterials and intersections) a separate application must be prepared for each request. OCTA shall require agencies to submit both online and hardcopy applications for the 2024 call for projects by **5:00 p.m. on Thursday, October 26, 2023. Late and/or incomplete submittals will not be accepted.** 

Since each funding program has slightly different application requirements, an "Internal Application Checklist Guide" has been provided for the three programs under the RCP

## 2024 Call for Projects



(Exhibits 7-1, 7-2, and 7-3). The checklist guide identifies the basic forms and documentation required for each of the program components. In addition, items required at the time of project submittal are differentiated from supplemental items due later. The appropriate checklist must be provided as a cover sheet for each application submitted. For any items that are required for the candidate project or program that are missing or incomplete, an explanation should be included in a cover letter with the application. In addition to this checklist quide, please review the Attachments/Additional Information section of each program component for a description of supplementary documentation which may be required to support your agency's project application in specific cases.

Additionally, one (1) <u>unbound</u> hardcopy and one electronic copy on a USB, thumb drive, memory stick, or via electronic file upload and/or email of the application and any supporting documentation must be submitted to OCTA by the application deadline. Please note, hardcopies of the supporting plans, drawings and/or specifications are to be in a minimum size of  $11 \times 17$  inches.

Hardcopy applications should be mailed to:

OCTA

Attention: Adrian Salazar 600 S. Main Street P.O. Box 14184 Orange, CA 92863-1584

Hardcopy applications can be hand delivered to:

600 S. Main Street

Orange, CA 92868

Electronic application copies can be sent via email to: asalazar@octa.net



#### Arterial Capacity Enhancement (ACE)

#### **CTFP Application Checklist Guide**

#### Planning – Environmental & Engineering

- $\circ \quad {\sf CTFP \ Online \ Application submitted \ through \ OCF undtracker}$
- Project Description, Scope of Work and Project Limits
- Cost Estimate for Complete Project ALL PHASES
- General Application Sample Resolution
- ADT Counts and LOS Calculations
- Aerial Photo w/ Proposed Improvements Shown

#### <u>Right-of-Way</u>

- CTFP Online Application submitted through OCFundtracker
- Project Description Detail (include plat maps and legal descriptions for proposed acquisitions)
- Detailed right-of-way Acquisition/Disposal Plan using the OCTA provided right-of-way acquisition/disposal plan form available for download at <a href="https://ocfundtracker.octa.net">https://ocfundtracker.octa.net</a>.
- Cost Estimate for Complete Project ALL PHASES
   Estimated right-of-way Cost by Parcel (Land, Improvements Taken, Severance, Goodwill, Incidental Expenses)\*
- General Application Sample Resolution
- CEQA Compliance Form (CE, Negative Declaration, EIR)
- Aerial Strip Map w/ Existing and Proposed Improvements Shown
   Include right-of-way Improvements and Parcels to be Acquired
- Preliminary Construction Layout Plans\*
- o ADT and LOS Calculations

#### **Construction**

- CTFP Online Application submitted through OCFundtracker
- Project Description, Scope of Work and Project Limits
- Project Construction Specifications
- Cost Estimate for Complete Project ALL PHASES
- o General Application Sample Resolution
- CEQA Compliance Form (CE, Negative Declaration, EIR)
- Project Development Documents Project Report or Materials Report \*
- Approved Project Construction Plans\*
- ADT and LOS Calculations

# *NOTE: To qualify for the 10 percent (10%) local match discount for measurable improvement of PCI, please include documentation from the last two PMP biennial Measure M Eligibility submittals that provide average PCI for Overall System.*

\*Items are due after first application review. OCTA staff will contact you regarding those projects that will require this additional information.



#### Intersection Capacity Enhancement (ICE)

#### **CTFP Application Checklist Guide**

#### Planning – Environmental & Engineering

- $\circ \quad {\sf CTFP \ Online \ Application submitted \ through \ OCF undtracker}$
- Project Description, Scope of Work and Project Limits
- Cost Estimate for Complete Project ALL PHASES
- General Application Sample Resolution
- Peak Hour Turning Movement Counts, LOS Calculations, and ADT for each leg of the intersection
- Aerial Photo w/ Proposed Improvements Shown

#### <u>Right-of-Way</u>

- CTFP Online Application submitted through OCFundtracker
- Project Description Detail (include plat maps and legal descriptions for proposed acquisitions)
- Detailed right-of-way Acquisition/Disposal Plan using the OCTA provided right-of-way acquisition/disposal plan form available for download at <a href="https://ocfundtracker.octa.net">https://ocfundtracker.octa.net</a>.
- Cost Estimate for Complete Project ALL PHASES
  - Estimated right-of-way Cost by Parcel (Land, Improvements Taken, Severance, Goodwill, Incidental Expenses) \*
- General Application Sample Resolution
- o Peak Hour Turning Movement Counts, LOS/ICU Calculations, and ADT for each leg of the intersection
- CEQA Compliance Form (CE, Negative Declaration, EIR)
- Aerial Strip Map w/ Existing and Proposed Improvements Shown
  - Include right-of-way Improvements and Parcels to be Acquired
- Preliminary Construction Layout Plans\*

#### **Construction**

- CTFP Online Application submitted through OCFundtracker
- Project Description, Scope of Work and Project Limits
- Project Construction Specifications
- Cost Estimate for Complete Project ALL PHASES
- General Application Sample Resolution
- Peak Hour Turning Movement Counts, LOS Calculations, and ADT for each leg of the intersection
- CEQA Compliance Form (CE, Negative Declaration, EIR)
- Project Development Documents Project Report or Materials Report \*
- Approved Project Construction Plans\*

# *NOTE: To qualify for the 10 percent (10%) local match discount for measurable improvement of PCI, please include documentation from the last two PMP biennial Measure M Eligibility submittals that provide average PCI for Overall System.*

\*Items are due after first application review. OCTA staff will contact you regarding those projects that will require this additional information.



#### Freeway Arterial/Streets Transition (FAST)

#### **CTFP Application Checklist Guide**

#### Planning – Environmental & Engineering

- $\circ \quad {\sf CTFP \ Online \ Application submitted \ through \ OCF undtracker}$
- Project Description, Scope of Work and Project Limits
- Cost Estimate for Complete Project ALL PHASES
- General Application Sample Resolution
- Peak Hour Turning Movement Counts, LOS Calculations, ADT for arterial and ramp exit volumes
- Caltrans Letter of Support
- Aerial Photo w/ Proposed Improvements Shown

#### <u>Right-of-Way</u>

- CTFP Online Application submitted through OCFundtracker
- Project Description Detail (include plat maps and legal descriptions for proposed acquisitions)
- Detailed right-of-way Acquisition/Disposal Plan using the OCTA provided right-of-way acquisition/disposal plan form available for download at <u>https://ocfundtracker.octa.net</u>.
- Cost Estimate for Complete Project ALL PHASES
  - Estimated right-of-way Cost by Parcel (Land, Improvements Taken, Severance, Goodwill, Incidental Expenses) \*
- o General Application Sample Resolution
- o Peak Hour Turning Movement Counts, LOS Calculations, and ADT for each leg of the intersection
- CEQA Compliance Form (CE, Negative Declaration, EIR)
- Aerial Strip Map w/ Existing and Proposed Improvements Shown
- Include right-of-way Improvements and Parcels to be Acquired
- Preliminary Construction Layout Plans\*

#### **Construction**

- o CTFP Online Application submitted through OCFundtracker
- Project Description, Scope of Work and Project Limits
- Project Construction Specifications
- Cost Estimate for Complete Project ALL PHASES
- General Application Sample Resolution
- $\circ$   $\;$  Peak Hour Turning Movement Counts, LOS Calculations, and ADT for each leg of the intersection
- CEQA Compliance Form (CE, Negative Declaration, EIR)
- Project Development Documents Project Report or Materials Report\*
- Approved Project Construction Plans\*
- Appropriate agreements between Caltrans and the project lead agency need to be in draft form and/or in place.

# NOTE: To qualify for the 10 percent (10%) local match discount for measurable improvement of PCI, please include documentation from the last two PMP biennial Measure M Eligibility submittals that provide average PCI for Overall System.

\*Items are due after first application review. OCTA staff will contact you regarding those projects that will require this additional information.

#### 2024 Call for Projects



# Attachments

# **OCFundtracker Application**

Agencies must submit a copy of the OCFundtracker application and scoring information with all application submittals. This document is created within the OCFundtracker web-based application.

# "Project Cost Estimate" Form

Include a separate attachment listing all expenditures and costs for the project using the Revised Cost Estimate Form 10-3 provided by OCTA and available for download at <u>https://ocfundtracker.octa.net</u>. Another attachment may be included in addition if desired. Accurate unit prices and a detailed description of work, including design, will be critical when the candidate project is reviewed. For example, design applications should include major tasks that will be performed. ROW cost estimate should include parcel information (including project area needed), improvements taken, severance damages, ROW engineering, appraisal and legal costs. Construction should include a listing of all bid items including a maximum 10 percent (10%) allowance for contingencies and a maximum 15–20 percent (2015%) of M2 grant allowance for construction engineering/project management support, subject to match requirements. The anticipated disbursement of costs (e.g., Agency, Other, Non-Eligible) must also be completed. Agencies should reference the program from which funding is expected to be allocated when completing this portion of the form. Each of the funding programs described in these guidelines may have differing matching fund requirements.

If more than one project phase is requested to be funded, a separate project cost estimate form is to be completed for each phase, or each phase must be clearly indicated, and a subtotal prepared on this form. Separate forms should also be prepared if funding for project phases is being requested over multiple fiscal years.

# "Sample Resolution" Form

A resolution or minute action must be approved by the local jurisdiction's governing body prior to the Board approval of grant funds. A sample resolution is included as Exhibit 7-4. Local agencies, at a minimum, must include items a-h. The mechanism selected shall serve as a formal request for CTFP funds and states that matching funds will be provided by the agency, if necessary. All project requests must be included in this action. **If a** *draft* **copy of the resolution is provided, the local jurisdiction must also provide the date the resolution will be finalized by the local jurisdiction's governing body.** 



# **ROW Acquisition/Disposal Plan**

For all projects requesting ROW phase funding, a detailed plan for acquisition/disposal of excess right-of-way, along with any reasonable labor costs expected, must be included. The ROW acquisition/disposal plan and labor cost estimate must be submitted using the "ROW acquisition/disposal plan" form provided by OCTA and available for download at <u>https://ocfundtracker.octa.net</u>.

## **Project Summary Information**

For each application that is recommended for funding, the agency shall submit a PowerPoint presentation summarizing the pertinent project information for TAC review and discussion purposes. The presentation shall be no more than three (3) slides and should contain, at a minimum, a project description, project benefits, location map, and cost estimate. **OCTA staff will request the PowerPoint file when/if a project is recommended for funding.** 

## **Pavement Management Supporting Documentation**

The M2 Ordinance provides for a 10 percent (10%) reduction in the required local match if the agency can either:

a. Show measurable improvement of paved road conditions during the previous reporting period defined as an overall weighted (by area) average system improvement of one Pavement Condition Index (PCI) point with no reduction in the overall weighted (by area) average PCI in the MPAH or local street categories;

or

b. Road pavement conditions during the previous reporting period within the highest 20% (20 percent) of the scale for road pavement conditions in conformance with OCTA Ordinance No. 3, defined as a PCI of 75 or higher, otherwise defined as in "good condition".

If an agency is electing to take the 10 percent (10%) local match reduction, **supporting documentation indicating either the PCI improvement or PCI scale must be provided.** 

## Additional Information

The following documentation should be included with your completed project application:

If a project includes more than one jurisdiction and is being submitted as a joint application, one agency shall act as lead agency and must provide a resolution of support from the other agency.



- 1. Letters of support for the candidate project (optional). As part of the application submittal projects that require Caltrans consent, review, or approval must have a letter of support or acknowledgement.
- 2. Geotechnical\materials reports for all applicable candidate projects (e.g., widening, intersection improvement, new roadway). The reports should contain sufficient detail for an accurate assessment of improvements needed and costs, since funding will be jeopardized if a project is unable to meet proposed schedule and costs.
- 3. Preliminary plans, if available for the project. The plans (1"=40' preferred) should be included in hard copy attachments at a minimum size of  $11 \times 17$  inches and include:
  - a. Existing and proposed ROW (include plat maps and legal descriptions for proposed acquisitions).
  - b. Agency boundaries, dimensions and station numbers.
  - c. Existing and proposed project features such as: pavement width and edge of pavement, curb, gutter and sidewalk, raised median, driveway reconstruction, signal pole locations, etc.
  - d. Typical cross sections.
  - e. Proposed striping.
  - f. Structural sections per the materials report.
  - g. Proposed traffic signals, storm drains, bridges, railroad crossing improvements, safety lighting, etc.
  - h. If requesting funds for traffic signals, include traffic signal warrant(s) prepared by the City Traffic Engineer or City Engineer.
  - i. If the project includes construction, relocation, alteration or widening of any railroad crossing or facility, include a copy of the letter of intent sent to the railroad, a copy of which must be sent to the Public Utilities Commission (PUC). Any project including work of interest to a railroad will not be considered for eligibility until the railroad and PUC have been notified.
  - j. If the project is proposed as a staged project and additional funds will be necessary in subsequent calls for projects, the preliminary project statement should be accompanied with a complete preliminary estimate and schedule for the completion of the entire project.
  - k. If the project is proposed as a safety improvement, provide justifying accident data for the past three years and show the expected decrease in intersection or mid-block accident rate.



4. Current 24-hour traffic counts (taken for a typical mid-week period within the preceding 12-month period) for the proposed segment. Projects submitted without "current counts" will be considered incomplete and non-responsive.



# Sample Resolution for Candidate Orange County Comprehensive Transportation Programs Projects

A resolution of the \_\_\_\_\_ City Council approving the submittal of \_\_\_\_\_ improvement project(s) to the Orange County Transportation Authority for funding under the Comprehensive Transportation Program

THE CITY COUNCIL OF THE CITY OF \_\_\_\_\_\_ HEREBY RESOLVES, DETERMINES, AND ORDERS AS FOLLOWS THAT:

- (a) WHEREAS, the City of \_\_\_\_\_\_ desires to implement the transportation improvements listed below; and
- (b) WHEREAS, the City of \_\_\_\_\_\_ has been declared by the Orange County Transportation Authority to meet the eligibility requirements to receive M2 "Fair Share" funds; and
- (c) WHEREAS, the City's Circulation Element is consistent with the County of Orange Master Plan of Arterial Highways; and
- (d) WHEREAS, the City of \_\_\_\_\_\_ will not use M2 funds to supplant Developer Fees or other commitments;
- (e) WHEREAS, the City/County must include all projects funded by Net Revenues in the seven-year Capital Improvement Program as part of the Measure M2 Ordinance eligibility requirement.
- (f) WHEREAS, the City of \_\_\_\_\_\_ will provide a minimum in \_\_% in matching funds for the \_\_\_\_\_\_ project as required by the Orange County Comprehensive Transportation Funding Programs Guidelines; and
- (g) WHEREAS, the Orange County Transportation Authority intends to allocate funds for transportation improvement projects, if approved, within the incorporated cities and the County; and
- (h) WHEREAS, the City/County authorizes a formal amendment to the seven-year Capital Improvement Program to add projects approved for funding upon approval from the Orange County Transportation Authority Board of Directors, if necessary.

NOW, THEREFORE, BE IT RESOLVED THAT:

The City Council of the City of \_\_\_\_\_\_ hereby requests the Orange County Transportation Authority allocate funds in the amounts specified in the City's application to said City from the Comprehensive Transportation Funding Programs. Said funds, if approved, shall be matched by funds from said City as required and shall be used as supplemental funding to aid the City in the improvement of the following street(s):

ADOPTED BY THE CITY COUNCIL on \_\_\_\_\_, 20\_\_\_\_,

SIGNED AND APPROVED on \_\_\_\_\_\_, 20\_\_\_\_\_,

City Clerk

Mayor

\*Required language a-h

## 2024 Call for Projects



## **Application Review Process**

OCTA staff will conduct a preliminary review of all applications for completeness and accuracy, request supplemental information (i.e., plans, aerial/strip maps, CEQA forms) for projects that appear to rank well during initial staff evaluations, and prepare a recommended program for the TSC. In addition, OCTA may hire a consultant(s) to verify information within individual applications such as, but not limited to, project scope, cost estimates, ADT and LOS. These applications will be selected through a random process.

The following guidelines will be used in reviewing project applications. Any application that does not meet these minimum guidelines must include an explanation of why the guidelines were not met:

- 1. The travel lane width should be no less than 11 feet (12 feet if adjacent to a raised median or other obstruction) for all arterial highways.
- 2. For divided roadways, the minimum median width should be no less than 10 feet to allow for turning movements. Divided roadways are defined as those with either a painted or raised median.
- 3. Arterial highways that are designated for uses in addition to automobile travel (e.g., bicycle, pedestrian, parking) shall provide additional ROW consistent with local jurisdiction standards to facilitate such uses.
- 4. An eight-lane roadway should provide for a continuous median, protected dual or single left-turn pockets as warranted at signalized intersections, single left-turn pockets at non-signalized intersections, and a right-turn lane at signalized intersections where determined necessary by traffic volumes. ROW for a free right-turn lane should be provided at locations warranted by traffic demand.
- 5. A six-lane divided roadway should provide a continuous median, protected dual or single left-turn pockets as warranted by existing traffic at all signalized intersections, and single left-turn pockets at non-signalized intersections. A right-turn option lane should also be provided as warranted by traffic demand.
- 6. A four-lane divided roadway should provide a continuous median, protected dual or single left-turn pockets at all signalized intersections, and a left-turn pocket at all non-signalized intersections. A right-turn lane should also be provided as warranted by traffic demand.
- 7. A four-lane undivided roadway shall provide for a single left-turn pocket at all intersections as warranted by traffic demand.

Applications will be reviewed by OCTA for consistency, accuracy and concurrence. Applications determined complete in accordance with the program requirements will be scored, ranked and submitted to the TSC, TAC and Board for consideration and funding approval.

#### 2024 Call for Projects



Local agencies awarded funding will be notified as to which projects have been funded and from what sources after the Board takes action. A tentative call schedule is detailed below:

Board authorization to issue call: August 14, 2023 Application submittal deadline: October 26, 2023 TSC/TAC Review: February/March 2024 Committee/Board approval: April/May 2024

#### Funding

M2 RCP (Project O) funding will be used for this call.

The CTFP Guidelines include a provision that allows applicants to request ROW and/or construction funding prior to completion of the planning phase (including final design) provided that the phase is underway, substantially complete and the agency will complete the activities within six months of the start of the new phase programmed year. **A** thorough review of eligible activities is not always possible during the call for projects evaluation period. As a result, it is possible that cost elements contained within an application and included in a funding recommendation may ultimately be deemed ineligible for program participation. The applicant is responsible for ensuring projects are implemented according to eligible activities contained within the program guidelines.



# Arterial Capacity Enhancements (ACE)

#### **Overview**

The MPAH serves as the backbone of Orange County's arterial street network. Improvements to the network are required to meet existing needs and address future traffic demand. The ACE improvement category complements freeway improvement initiatives underway, supplements development mitigation activities and enables improvements based upon existing deficiencies.

Projects in the ACE improvement category are selected on a competitive basis. Projects must meet specific criteria in order to compete for funding through this program.

#### Objectives

- Complete MPAH network through gap closures and construction of missing segments
- Relieve congestion by providing additional roadway capacity where needed
- Provide timely investment of M2 Revenues
- Leverage funding from other sources

# **Project Participation Categories**

The ACE category provides capital improvement funding (including planning, design, ROW acquisition and construction) for capacity enhancements on the MPAH for the following:

- Gap closures the construction of a roadway to its full MPAH build-out for the purpose of connecting two existing ends of that roadway by filling in a missing segment or for completing the terminus of an MPAH roadway. This applies to increased roadway capacity only as it relates to vehicular traffic.
- Roadway widening where additional capacity is needed
- New roads / extension of existing MPAH facility

# **Eligible Activities**

- Planning, environmental clearance
- Design
- ROW acquisition
- Construction (including curb-to-curb, lighting, drainage, etc.)



#### Potentially Eligible Items

Below is a list of potentially eligible items. However, final determination of the eligibility of all project related costs will be made at the time of reimbursement. Prior to the submittal of an application for funding, or at any point in the project life cycle, local agencies may meet with OCTA staff to review the eligibility of project related costs. **Application review and approval does not guarantee the eligibility of all items.** 

- Direct environmental mitigation for projects funded by ACE (subject to limitations identified in precepts)
- Storm drains/catch basins/detention basins/bioswales/other pollutant discharge mitigation devices
- Sound walls (in conjunction with roadway improvement mitigation measures)
- Aesthetic improvements including landscaping within the project ROW (eligible improvements up to 10 percent (10%) of construction costs, provided costs are reasonable for the transportation benefit)
- ITS infrastructure (advance placement in anticipation of future project)
- Rehabilitation and/or resurfacing of existing pavement when necessitated by proposed improvement (such as change in profile and cross section)
- Improvements to private property if part of a ROW settlement agreement
- Utility relocation where the serving utility has prior rights as evidenced by a recorded legal document
- Roadway grading within the ROW (inclusive of any TCE and/or ROW agreement related improvements) should not exceed a depth for normal roadway excavation (e.g., structural section). Additional grading will be considered on a case-by-case basis. Agencies shall provide supporting documentation (e.g., soils reports, ROW agreements) to justify the additional grading.
- Additional ROW to accommodate significant pedestrian volumes or bikeways shown on a Master Plan of Bikeways or in conjunction with the "Complete Streets" effort. These will be considered for eligibility on a case-by-case basis during the application process.
- Installation of a pedestrian activated traffic signal where necessitated by pedestrian traffic warrants or other engineering criteria.

Environmental mitigation will be allowed only as required for the proposed roadway improvement, and only as contained in the environmental document. Program participation in environmental mitigation shall not exceed 25 percent (25%) of the total eligible construction costs.



Longitudinal storm drains are eligible for program participation when the storm drain is an incidental part (cost is less than 25 percent (25%) of the total eligible construction cost) of an eligible improvement. Program participation shall not exceed 10 percent (10%) of the cost of storm drain longitudinal/parallel and main lines. Storm drain inlets, connectors, laterals and cross culverts shall have full participation in ACE Program funding. Storm drains outside standard MPAH ROW widths are not eligible, excluding catch basins within reasonable distance and in general proximity to a project intersection (e.g., within ten feet of the curb return). Catch basins and drainage systems extending into adjacent areas (including public streets) shall not be eligible past the first catch basin designated by aforementioned criteria.

The relocation of detention basins/bioswales are potentially eligible dependent on prior rights and will be given consideration on a case-by-case basis (see Utility Relocations below).

Soundwalls are eligible only if they are required as part of the environmental mitigation for the proposed project and the Measure M contribution to the cost of soundwalls shall not exceed 25 percent (25%) of the total eligible construction costs. Aesthetic enhancements and landscaping in excess of minimum environmental mitigation requirements are subject to limitations described in this section above.

Roadway grading is eligible for structural sections if within the standard MPAH cross section for the facility (inclusive of any TCEs). Rough grading can be considered eligible, so long as it supports MPAH improvement(s) within the ROW and does not supplant developer (or any other project obligations). Any proposed rough grading outside of the MPAH ROW will be evaluated by OCTA on a case-by-case basis but must be tied to the MPAH improvement(s) and not supplant developer (or any other project obligations).

# **Utility Relocations**

The expenses associated with the relocation of utilities are eligible for RCP reimbursement only when all conditions listed below have been met:

- The relocation is made necessary due to conflict with proposed improvements.
- The facility to be relocated is within the project right-of-way.
- It has been determined that the local agency is legally liable for either a portion of or all of the relocation costs.

Liability can be determined by property rights, franchise rights/agreements, state and local statutes/ordinances, permits, a finding by the local agency's counsel, or other recorded legal document. Documentation providing proof of the local agency's liability for the costs of utility relocation must be submitted <u>at the time of a with an initial payment</u> request (see Chapter 9). Utilities funded through enterprise funds shall not be eligible for reimbursement.



If a relocation is eligible to be reimbursed, and to be performed by the utility owner or by the utility owner's contractor, the work should be included in the ROW phase costs and clearly identified in the project application submittal. For eligible relocations to be performed during the construction phase by the local agency's contractor, the work should be included in the plans and specifications similar to other construction activities. Adjustment of existing utilities to grade (e.g., water valves, manhole frames and covers), due to new roadway cross sections are either eligible or not eligible in the construction phase subject to the limitations previously described (e.g., prior rights). New or relocated fire hydrants are ineligible.

In all cases, eligible costs shall only include "in-kind" relocation. No reimbursements will be made for betterments above the cost of "in-kind" relocation. Additionally, costs submitted for program reimbursement must include any salvage credits received.


# Ineligible Expenditures

Items that are not eligible under the ACE Program are:

- Grading outside of the roadway ROW not related to a TCE or ROW agreement is generally considered ineligible but can be evaluated by OCTA on a case by case basis, but must be tied to the MPAH improvement(s) and not supplant developer (or any other project obligations).
- Rehabilitation (unless there is a change in profile and cross section unless performed as component of capacity enhancement project)
- Reconstruction <u>(unless in ROW agreement or within project scope)</u>(unless performed as component of capacity enhancement project)
- <u>New Railroad</u> Grade Separation Projects
- Enhanced landscaping, aesthetics and gateway treatments (landscaping that exceeds that necessary for normal erosion control and ornamental hardscape)
- ROW acquisition and construction costs for improvements greater than the typical ROW width for the applicable MPAH Roadway Classification. (See standard MPAH cross sections in Exhibit 7-5) Where full parcel acquisitions are necessary to meet typical ROW requirements for the MPAH classification, any excess parcels shall be disposed of in accordance with the provisions of these guidelines, State statutes as outlined in Article XIX and the California State Controllers Guidelines Relating to Gas Tax Expenditures.
- Utility Betterments
- Construction of new utilities




Exhibit 7-5 Standard MPAH Cross Sections





PRINCIPAL 144 FT (8 LANES, DIVIDED)




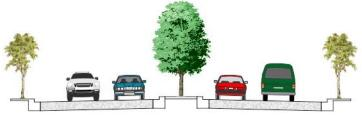


MAJOR 120FT (6 LANES, DIVIDED)



Exhibit 7-5 *continued* Standard MPAH Cross Sections





PRIMARY 100 FT (4 LANES, DIVIDED)

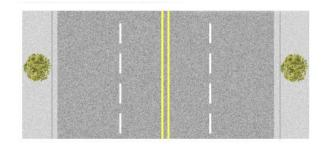
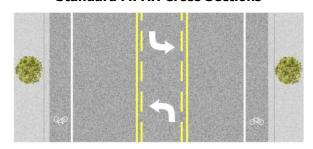







Exhibit 7-5 *continued* Standard MPAH Cross Sections





DIVIDED COLLECTOR 80 FT (2 LANES, DIVIDED)





COLLECTOR 56 FT (2 LANES, UNDIVIDED)



# **Master Plan of Arterial Highway Capacities**

Below are the approximate roadway capacities that will be used in the determination of LOS:

	Level of Service (LOS)				
Type of Arterial	<b>A</b> .5160 v/c	<b>B</b> .6170 v/c	<b>C</b> .7180 v/c	<b>D</b> .8190 v/c	<b>E</b> .91 - 1.00 v/c
8 Lanes Divided	45,000	52,500	60,000	67,500	75,000
6 Lanes Divided	33,900	39,400	45,000	50,600	56,300
4 Lanes Divided	22,500	26,300	30,000	33,800	37,500
4 Lanes (Undivided)	15,000	17,500	20,000	22,500	25,000
2 Lanes Divided	9,000	12,000	15,000	20,000	22,000
2 Lanes (Undivided)	7,500	8,800	10,000	11,300	12,500

Note: Values are maximum Average Daily Traffic

# **Selection Criteria**

Specific selection criteria will be used to evaluate competitive program project applications. Emphasis is placed on existing usage, proposed Vehicle Miles Traveled (VMT), level of services benefits, local match rate funding and overall facility importance. Technical categories and point values are shown on Tables 7-1 and 7-2. Data sources and methodology are described below.

<u>Projected/Current Average Daily Trips (ADT)</u>: Current ADT is the preferred method of measuring congestion. However, traffic counts projected to the year of opening for the project will be allowed as part of the competitive evaluation. These must be submitted along with current 24-hour traffic counts for the proposed segment for comparison purposes. The agency must submit the project's projected ADT, current ADT, the delta, and justification of the increase. Regarding "current" counts, these are defined as those taken for a typical mid-week period within the preceding 12-months. Projects submitted without "current counts" will be considered incomplete and non-responsive. Project applications using projected ADT must use traffic counts taken within the preceding 12 months. Project applications not using projected ADT may use traffic counts taken within the 36 months preceding the release date of the current call. **Note:** New facilities must be modeled through OCTAM and requests should be submitted to OCTA a minimum of six (6) weeks prior to application submittal deadline. **The OCTAM modeling request** 



**deadline is September 14, 2023 for the 2024 Call for Projects.** If modeling requests are not submitted six (6) weeks prior to the application submittal deadline, the application will not be considered. For agencies where event, weekend, or seasonal traffic presents a significant issue, Average Annual Daily Traffic (AADT) counts can be used, provided the agency gives sufficient justification for the use of AADT.

<u>VMT</u>: Centerline length of segment proposed for improvement multiplied by the existing ADT for the proposed segment length. Measurements must be taken proximate to capacity increase. VMT for improvements covering multiple discrete count segments are calculated on a weighted average basis.

<u>Current Project Readiness</u>: This category is additive. Points are earned for the highest qualifying designation at the time applications are submitted. Local agency should select the most current phase of the project.

- Environmental Approvals applies where all environmental clearances have been obtained on the project.
- Preliminary design (35 percent (35%) level) will require certification from the City Engineer and is subject to verification.
- Final Design (PS&E) applies where the jurisdiction's City Engineer or other authorized person has approved the final design.
- ROW (all offers issued) applies where offers have been made for every parcel where acquisition is required and/or offers of dedication or orders of immediate possession have been received by the jurisdiction. Documentation of ROW possession will be required with application submittal.
- ROW (all easements and titles) applies where no ROW is needed for the project or where all ROW has been acquired/dedicated.

<u>Cost Benefit</u>: Total project cost (including unfunded phases) divided by the existing ADT (or modeled ADT for new segments).

<u>Funding Over-Match</u>: The percentages shown apply to match rates above a jurisdiction's minimum local match rate requirement. M2 requires a 50 percent (50%) local match for RCP projects. This minimum match can be reduced by up to 25 percentage points if certain eligible components are met. If a jurisdiction's minimum match target is 30 percent (30%) and a local match of 45 percent (45%) is pledged, points are earned for the 15 percent (15%) over-match differential. The pledged amount is considered the committed match rate and will be required, at a minimum, from the local agency throughout the life of the project.

Transportation Significance: Roadway classification as shown in the current MPAH.

<u>Operational Attributes (within the roadway)</u>: This category is additive. Each category, except Active Transit Routes, must be a new feature added as a part of the proposed



project. Only one feature can be selected for any qualifying category. For example, installation of a bike lane that is identified in an adopted ATP plan can be awarded points under "Bike Lanes" or "Active Transportation Focused Plan Elements," but not both.

- Pedestrian Facilities: Placement of a new sidewalk where **none currently exists** along an entire segment of proposed project.
- Meets MPAH configuration: Improvement of roadway to full MPAH standard for the segment classification.
- Active Transit Route(s): Segments served by fixed route public transit service.
- Bus Turnouts: Construction of bus turnouts.
- Bike Lanes: Installation of new bike lanes
- Median (Raised): Installation of a mid-block raised median where none exists today. Can be provided in conjunction with meeting MPAH standards.
- Safety Improvements: Project features that increase the safety of pedestrians. These elements can include the new installation of: median barriers, curb extensions, residential traffic diverters, pedestrian crossing islands, pedestrian activated signals, crosswalk enhancements, safety signage, and the addition, modification, or improvement of existing pedestrian signals. Other elements of safety may be considered on a case-by-case basis.
- Elements of Approved Active Transportation Plan/Active Transportation Focused Sections of other Types of Mobility Plans: Incorporate project features that are approved in an active transportation plan or if very focused, in active transportation focused sections of other types of plans that improve mobility. These elements can include bike infrastructure and pedestrian elements. Other elements of an active transportation plan may be considered on a case-by-case basis. Documentation of approved plan will be required with application submittal and assignment of points for active transportation focused sections of other types of plans will be considered on a case-by-case basis.
- Sustainability Elements: Includes the use of multiple complete street elements, the
  installation of solar lighting within the roadway cross section, or water conservation
  elements that reduce water consumption, compared to current usage within
  project limits; such as the replacement of existing landscaping with hardscape
  and/or "California Native" drought tolerant type landscaping; the replacement of
  existing sprinklers with drip irrigation systems; the installation of new "grey" or
  recycled water systems where such does not currently exist. Other elements of
  sustainability may be considered on a case-by-case basis. Points are awarded at
  construction phase only.
- Other (e.g., Golf cart paths in conformance with California Vehicle Code and which are demonstrated to remove vehicle trips from roadway).

<u>Improvement Characteristics</u>: Select one characteristic which best describes the project:

#### 2024 Call for Projects



- Gap Closures: the construction of a roadway to its full MPAH build-out for the purpose of connecting two existing ends of that roadway by filling in a missing segment or for completing the terminus of an MPAH roadway. This applies to increased roadway capacity only as it relates to vehicular traffic.
- New Facility/Extensions: Construction of new roadways.
- Bridge crossing: Widening of bridge crossing within the project limits to full MPAH width. Widening beyond MPAH shall not qualify for Project O funding.
- Adds capacity: Addition of through traffic lanes.
- Improves traffic flow: Installation of a median, restricting cross street traffic, adding midblock turn lanes, or elimination of driveways.

LOS Improvement: This category is a product of the existing or projected LOS based upon volume/capacity -- or v/c -- and LOS improvement "with project". **Projects must meet a minimum existing or projected LOS of "D" (.81 v/c) "without project" condition to qualify for priority consideration for funding.** Existing LOS is determined using current 24-hour traffic counts for the proposed segment. However, for projects where traffic volumes follow unconventional patterns, unidirectional volumes may be proposed as an acceptable alternate methodology for determining LOS. If unidirectional volumes are used for LOS calculations, ADT for the proposed direction of improvement shall serve as the basis for ADT, cost benefit and vehicle miles travelled (VMT) scoring categories. Projects that do not meet the minimum LOS "D" can be submitted but are not guaranteed consideration as part of the competitive process.

If during the competitive process, it is determined that additional programming capacity exists after all eligible projects with LOS "D" have been funded, a consideration of projects with a minimum LOS "C" (.71 v/c) may be undertaken. Such consideration will be at the discretion of OCTA. Projects with a LOS better than "C" (.70 v/c) will not be considered.

# **Application Process**

Project grants are determined through a competitive application process. Local agencies seeking funding must complete a formal application and provide supporting documentation that will be used to evaluate the project proposal as outlined below. Detailed instructions and checklists are provided in this chapter.

Complete application

- Funding needs by phase and fiscal year
- Local committed match funding source, confirmed through city council resolution or minute order
- Supporting technical information (including current traffic counts)
- Project development and implementation schedule



- ROW status and detailed plan for acquisition/disposal of excess right-of-way. The ROW acquisition/disposal plan must be submitted using the "ROW acquisition/disposal plan" form provided by OCTA and available for download at <u>https://ocfundtracker.octa.net</u>.
- Any additional information deemed relevant by the applicant
- Grants subject to Master Funding Agreement

Calls are expected to be issued on an annual basis, or as determined by the Board. Complete project applications must be submitted by the established due date to be considered eligible for consideration.

#### **Minimum Eligibility Requirements**

Projects must have an existing or projected LOS "D" (.81 v/c) or worse to qualify for priority consideration for funding in this program.

All project roadways must be identified on the MPAH network. Local streets not shown on the MPAH are not eligible for funding through this program.

#### **New Facilities**

New facilities must be modeled through OCTAM. A local agency planning on submitting a request for funding for a new facility must submit a modeling request a minimum of six (6) weeks prior to the application submittal deadline. If modeling requests are not submitted six (6) weeks prior to the application submittal deadline, the application associated with the related project will not be considered. Any request for modeling **must be submitted to OCTA no later than September 14, 2023** for the 2024 Call for Projects.

<u>Facility Modeling</u>: For consistency purposes, all proposed new facilities will be modeled by OCTA using the most current version of OCTAM. Applicants may supplement their application with a locally-derived model with OCTAM used for validation purposes. The facility will be modeled with the lane capacity reflected in the application.

<u>Average Daily Trips Determination:</u> OCTAM will provide an "existing" ADT using a "with project" model run under current conditions. The ADT for the proposed segment will serve as the ADT value to be considered in the application.

<u>LOS Improvement:</u> LOS on existing facilities may be positively or negatively affected by a proposed new roadway segment through trip redistribution. A current condition model run is generated "with" and "without" the proposed project. The intent is to test the efficacy of the proposed segment. A comparison of these before and after project runs (using current traffic volumes) yields potential discernable changes in LOS. The greatest benefit is generally on a parallel facility directly adjacent to the proposed project. Trip distribution changes generally dissipate farther from the project. For evaluation purposes,



the segment LOS (determined through a simple volume / capacity calculation) for the "with" and "without project" will be used for the existing LOS and LOS improvement calculations.

# Matching Funds

Local agencies are required to provide local match funding for each phase of the project. As prescribed by the M2 Ordinance, the minimum local match requirement is 50 percent (50%) with potential to reduce this amount if certain eligibility requirements are met. The amount pledged during the application process is considered the committed match rate and will be required, at a minimum, from the local agency throughout the life of the project. Actual project contributions by the local agency are dependent on final project costs and may not be equal to the committed match rate in the event of cost overruns. OCTA will not increase the funding grant to cover cost overruns. Ineligible expenditures do not contribute to the local match rate.

#### **Other Application Materials**

Supporting documentation will be required to fully consider each project application. In addition to the funding plan described above, local agencies will be required to submit the following materials:

<u>Council Approval</u>: A Council Resolution or Minute Order action authorizing request for funding consideration with a commitment of local match funding must be provided with the project application. **If a** *draft* **copy of the resolution is provided, the local agency must also provide the date the resolution will be finalized by the local agency's governing body.** A final copy of the City Council approved resolution must be provided at least four (4) weeks **PRIOR** to the consideration of programming recommendations by OCTA's Board of Directors.

<u>Project Documentation:</u> If proposed project has completed initial planning activities (such as PSR or equivalent, EIR, or design), evidence of approval should be included with the application. Satisfactory evidence includes project approval signature page, engineer-stamped site plan, or other summary information to demonstrate completion or planning phases. An electronic copy of the PSR and/or environmental document must be supplied as applicable. The applicant will be asked for additional detailed information if necessary, to adequately evaluate the project application.

<u>Project Summary Information</u>: With each application being recommended for funding, the agency shall submit a PowerPoint presentation summarizing the pertinent project information for review and discussion purposes. The presentation shall be no more than three (3) slides and should contain, at a minimum, a project description, project benefits, location map, and cost estimate. **OCTA staff will request the PowerPoint file when/if a project is recommended for funding.** 



#### Reimbursements

This program is administered on a reimbursement basis for capital improvements, planning, design, and ROW acquisition. Reimbursements will be disbursed upon review and approval of an acceptable initial payment submittal, final report, and consistency with Master Funding Agreement or cooperative agreement if federal funds are awarded. The reimbursement process is more fully described in Chapter 9 of this manual.

#### **Project Cancellation**

If a local agency decides to cancel a project, for whatever reason, the agency shall notify OCTA as soon as possible. Projects deemed infeasible during the planning phase shall bring that phase to a logical conclusion, file a final report, and cancel remaining phases so that remaining funds can be reprogrammed without penalty. All ROW funding received for property acquisition prior to cancellation shall be repaid upon cancellation even if property has been acquired. All construction funding received prior to cancellation shall be repaid upon cancellation shall be repaid upon cancellation.

Cancelled projects will be eligible to reapply upon resolution of issues that led to original project termination. Agencies can resubmit an application for funding consideration once either the cancellation of the existing funding grant has been approved by the OCTA Board or is in the process of approval through the semi-annual review. In the event the OCTA Board does not approve the cancellation, the lead agency will be required to withdraw the application.

# Audits

All M2 payments are subject to audit. Local agencies must follow established accounting requirements and applicable laws regarding the use of public funds. Failure to submit to an audit in a timely manner may result in loss of future funding. Misuse or misrepresentation of M2 funding will require remediation, which may include repayment, reduction in overall grant, and/or other sanctions to be determined. Audits shall be conducted by OCTA's Internal Audit department or other authorized agent either through the normal annual process or on a schedule to be determined by the Board (see Chapter 10).

Proceeds from the sale of excess ROW acquired with program funding must be paid back to the project fund as described in Chapter 9 and the Master Funding Agreement.



# Table 7-1

# Regional Capacity Program

# Street Widening Selection Criteria

Category	Points Possible	Percentage
Facility Usage		25%
Existing ADT & VMT	15	15%
Current Project Readiness	10	10%
Economic Effectiveness		15%
Cost Benefit	10	10%
Funding Over-Match	5	5%
Facility Importance		25%
Transportation Significance	10	10%
Operational Efficiency	15	15%
Benefit		35%
Improvement Characteristics	10	10%
Level of Improvement and Service	25	25%
Total	100	100%



#### **Table 7-2 Street Widening Point Breakdown**

#### ACE SCORING CRITERIA **Point Breakdown for Arterial Capacity Enhancement Projects** Maximum Points = 100

	Points: 25	Facility Importance	Points: 2
	Max Points: 15		Points
		Principal or CMP Route	10
	Points	Major	8
thousand	10	Primary	6
			4
			2
		Collector	2
		Operational Attributes	
			May Dainta
			Max Points
			4
			4
thousand	0		4
			2
	Points	Bus Turnouts	2
thousand	10	Median (Raised)	2
		Safety Improvements	3
			2
			2
			2
			Z
		Demosit	<b>D</b> - 1 - 1
thousand	0		Points:
			Points
	Max Points: 10		10
and Titles)	5		8
	4	Bridge Crossing	8
		Adds Capacity	6
			2
		LOS Improvement	Max Points: 2
	. 511(3, 15		
	Pointc		Points
			5
	-	-	
			4
			3
			2
	4		1
	3	<.81	0
		LOS Improvements with Project (exist.	Volume)
		,	
	U	Existing LOS Starting Point Range	Points
l match/proio	ct coct) minus		5
	cc cost) minus		4
urement.			
			3
	Points		2
	5		1
	4	<.01	0
	3		
	U		
	thousand sincess and Titles) ovals (35%) ued) <b>s</b>	Max Points: 15  Points  thousand 10 thousand 8 thousand 6 thousand 5 thousand 2 thousand 1 thousand 1 thousand 1 thousand 0  Points  thousand 5 thousand 6 thousand 5 thousand 6 thousand 5 thousand 5 thousand 4 thousand 5 thousand 1 thousand 2 thousand 1 thousand 1 thousand 1 thousand 2 thousand 1 thousand 5 thousand 1 thousand 2 thousand 1 thousand 1 thousand 2 thousand 1	Max Points: 15Transportation Significance Range Principal or CMP Route Major Primary Secondary Collectorthousand6thousand5thousand3thousand1thousand1thousand1thousand1thousand1thousand10thousand10thousand10thousand6thousand6thousand6thousand5thousand5thousand2thousand1thousand2thousand10g5sore6thousand2thousand1thousand2thousand2thousand2thousand2thousand2thousand1thousand2thousand2thousand

#### 2024 Call for Projects



# Intersection Capacity Enhancements (ICE)

#### **Overview**

The MPAH serves as the backbone of Orange County's arterial street network. Intersections at each intersecting MPAH arterial throughout the County will continue to require improvements to mitigate current and future needs. The ICE improvement category complements roadway improvement initiatives underway and supplements development mitigation opportunities.

Projects in the ICE improvement category are selected on a competitive basis. Projects must meet specific criteria in order to compete for funding through this program.

For the purposes of the ICE improvement category, the limits of an intersection shall be defined as the area that includes all necessary (or planned) through lanes, turn pockets, and associated transitions required for the intersection. Project limits of up to a maximum of 600 feet for each intersection leg are allowable. Projects that, due to special circumstances, must exceed the 600-foot limit, shall include in their application the request for a technical variance. The project shall be presented to the TSC by the local agency to request approval of the variance.

# Objectives

- Improve MPAH network capacity and throughput along MPAH facilities
- Relieve congestion at MPAH intersections by providing additional turn and through lane capacity
- Improve connectivity between neighboring jurisdictions by improving operations
- Provide timely investment of M2 revenues

# **Project Participation Categories**

The ICE category provides capital improvement funding (including planning, design, ROW acquisition and construction) for intersection improvements on the MPAH network for the following:

- Intersection widening constructing additional through lanes and turn lanes, extending turn lanes where appropriate, and signal equipment
- Street to street grade separation projects

# **Eligible Activities**

- Planning, environmental clearance
- Design (plans, specifications, and estimates)
- ROW acquisition
- Construction (including bus turnouts, curb ramps, median, and striping)

#### 2024 Call for Projects

As of 5/13/2024



# Potentially Eligible Items

Below is a list of potentially eligible items. However, final determination of the eligibility of all project related costs will be made at the time of reimbursement. Prior to the submittal of an application for funding, or at any point in the project life cycle, local agencies may meet with OCTA staff to review the eligibility of project related costs. **Application review and approval does not guarantee the eligibility of all items.** 

- Required environmental mitigation for projects funded by ICE
- Storm drains/catch basins/detention basins/bioswales/other pollutant discharge mitigation devices
- Sound walls (in conjunction with roadway improvement mitigation measures)
- Aesthetic improvements including landscaping within the project ROW (eligible improvements up to 10 percent (10%) of construction costs, provided costs are reasonable for the transportation benefit)
- Signal equipment (as incidental component of program), including the installation or upgrade of pedestrian countdown heads
- Bicycle detection systems
- Rehabilitation and/or resurfacing of existing pavement when necessitated by proposed improvement (such as change in profile and cross section)
- Improvements to private property if part of a ROW settlement agreement
- Utility relocation where the serving utility has prior rights as evidenced by a recorded legal document and are located within the roadway right-of-way.
- Roadway grading within the ROW (inclusive of any TCEs and/or ROW agreement related improvements) should not exceed a depth for normal roadway excavation (e.g., structural section). Additional grading will be considered on a case-by-case basis. Agencies shall provide supporting documentation (e.g., soils reports, ROW agreements) to justify the additional grading.

# **Ineligible Items**

- Grading outside of the roadway ROW not related to a TCE or ROW agreement is generally assumed to be ineligible but can be evaluated by OCTA on a case by case basis, but must be tied to the MPAH improvement(s) and not supplant developer (or any other project obligations).
- ROW acquisition greater than the typical ROW width for the applicable MPAH Roadway Classification. Additional turn lanes not exceeding 12 feet in width needed to maintain an intersection LOS D requiring ROW in excess of the typical ROW width for the applicable MPAH classification shall be fully eligible. Where full parcel acquisitions are necessary to meet typical ROW requirements for the MPAH classification any excess parcels shall be disposed of in accordance with State



statutes and the acquisition/disposal plan submitted in accordance with these guidelines.

• Enhanced landscaping and aesthetic improvements (landscaping that exceeds that necessary for normal erosion control and ornamental hardscape).

Environmental mitigation will be allowed only as required for the proposed roadway improvement and only as contained in the environmental document. Program participation in environmental mitigation shall not exceed 25 percent (25%) of the total eligible project costs.

Longitudinal storm drains are eligible for program participation when the storm drain is an incidental part (cost is less than 25 percent (25%) of the total eligible improvement cost) of an eligible improvement. Program participation shall not exceed 10 percent (10%) of the cost of storm drain longitudinal/parallel and main lines. Storm drain inlets, connectors, laterals and cross culverts shall have full participation in ICE improvement category funding. Storm drains outside standard MPAH ROW widths are not eligible, excluding catch basins within reasonable distance and in general proximity to a project intersection (e.g., within ten feet of the curb return). Catch basins and drainage systems extending into adjacent areas (including public streets) shall not be eligible past the first catch basin.

Soundwalls are eligible only if they are required as part of the environmental clearance for the proposed project and shall not exceed 25 percent (25%) of the total eligible project costs. Aesthetic enhancements and landscaping in excess of minimum environmental mitigation requirements are subject to limitations described in the "Potentially Eligible Item" section above.

The relocation of detention basins/bioswales/other pollutant discharge mitigation devices are potentially eligible dependent on who has prior rights and will be given consideration on a case-by-case basis (see utility relocations below).

Roadway grading is eligible for structural sections if within the standard MPAH cross section for the facility (inclusive of any TCEs). Rough grading can be considered eligible, so long as it supports MPAH improvement(s) within the ROW and does not supplant developer (or any other project obligations). Any proposed rough grading outside of the MPAH ROW, will be evaluated by OCTA on a case-by-case basis but must be tied to the MPAH improvement(s) and not supplant developer (or any other project obligations).

# **Utility Relocations**

The expenses associated with the relocation of utilities are eligible for RCP reimbursement only when all conditions listed below have been met:

- The relocation is made necessary due to conflict with proposed improvements.
- The facility to be relocated is within the project right-of-way.



• It has been determined that the local agency is legally liable for either a portion of or all of the relocation costs.

Liability can be determined by property rights, franchise rights/agreements, state and local statutes/ordinances, permits, a finding by the local agency's counsel, or other recorded legal document. Documentation providing proof of the local agency's liability for the costs of utility relocation must be submitted <u>at the time of a with an initial payment</u> request (see Chapter 9). Utilities funded through enterprise funds shall not be eligible for reimbursement.

If a relocation is eligible to be reimbursed, and to be performed by the utility owner or by the utility owner's contractor, the work should be included in the ROW phase costs and clearly identified in the project application submittal. For eligible relocations to be performed during the construction phase by the local agency's contractor, the work should be included in the plans and specifications similar to other construction activities. Adjustment of existing utilities to grade (e.g., water valves, manhole frames and covers), due to new roadway cross sections are either eligible or not eligible in the construction phase subject to the limitations previously described (e.g., prior rights). New or relocated fire hydrants are ineligible.

In all cases, eligible costs shall only include "in-kind" relocation. No reimbursements will be made for betterments above the cost of "in-kind" relocation. Additionally, costs submitted for program reimbursement must include any salvage credits received.

# Selection Criteria

Specific selection criteria will be used to evaluate competitive program project applications. Emphasis is placed on existing usage, LOS benefits, local match funding, and overall facility importance. Technical categories and point values are shown on Tables 7-3 and 7-4. Data sources and methodology are described below.

<u>Projected/Current Average Daily Trips (ADT)</u>: Current ADT is the preferred method of measuring congestion. However, traffic counts projected to the year of opening for the project will be allowed as part of the competitive evaluation. These must be submitted along with current 24-hour traffic counts for the proposed segment for comparison purposes. The agency must submit the project's projected ADT, current ADT, the delta, and justification of the increase. Regarding "current" counts, these are defined as those taken for a typical mid-week period within the preceding 12-months. Project applications using projected ADT must use traffic counts taken within the preceding 12 months. Project applications not using projected ADT may use traffic counts taken within the preceding 36 months. Project applications without "current" counts will be deemed incomplete and non-responsive. Average ADT for the east and west legs of the intersection will be added to the average ADT for the north and south legs.



For agencies where event or seasonal traffic presents a significant issue, AADT counts can be used, provided the agency gives sufficient justification for the use of AADT.

<u>Current Project Readiness</u>: This category is additive. Points are earned for each satisfied readiness stage at the time applications are submitted. Local agency should select the most current phase of the project.

- Environmental Approvals applies where all environmental clearances have been obtained on the project.
- Preliminary design (35 percent (35%) level) will require certification from the City Engineer and is subject to verification.
- Final Design (PS&E) applies where the jurisdiction's City Engineer or other authorized person has approved the final design.
- ROW (all offers issued) applies where offers have been made for every parcel where acquisition is required and/or offers of dedication or orders of immediate possession have been received by the jurisdiction. Documentation of ROW possession will be required with application submittal.
- ROW (all easements and titles) applies where no ROW is needed for the project or where all ROW has been acquired/dedicated.

<u>Cost Benefit</u>: Total project cost (included unfunded phases) divided by the existing ADT (or modeled ADT for new segments).

<u>Funding Over-Match</u>: The percentages shown apply to match rates above a jurisdiction's minimum match rate requirement. M2 requires a 50 percent (50%) local match for RCP projects. This minimum match can be reduced by up to 25 percentage points if certain eligible components are met. If a jurisdiction's minimum match target is 30 percent (30%) and a local match of 45 percent (45%) is pledged, points are earned for the 15 percent (15%) over-match. The pledged amount is considered the committed match rate and will be required, at a minimum, from the local agency throughout the life of the project.

<u>Coordination with Contiguous project</u>: Projects that complement a proposed arterial improvement project with a similar implementation schedule earn points in this category. This category is intended to recognize large projects that segregate intersection components from arterial components for funding purposes.

<u>Transportation Significance</u>: Roadway classification as shown in the current MPAH.

<u>Operational Attributes (within the roadway)</u>: This category is additive. Each category must be a new feature added as a part of the proposed project. Only one feature can be selected for any qualifying category. For example, installation of a bike lane that is identified in an adopted ATP plan can be awarded points under "Bike Lanes" or "Active Transportation Focused Plan Elements," but not both.



- Bike Lanes: Extension of bike lanes through intersection
- Bus Turnouts: Construction of a bus turnout as a new feature.
- Lowers density: Addition of through travel lanes.
- Channels traffic: Addition and/or extension of turn pockets (other than free right turn).
- Free right turn: installation of new free right or conversion of an existing right turn to free right
- Protected/permissive left turn: Convert from protected to protected/permissive
- Pedestrian Facilities: Placement of a new sidewalk if none currently exists.
- Grade separations: Street to street grade separations and do not apply to rail grade separation projects which are covered by the grade separation program category.
- Safety Improvements: Project features that increase the safety of pedestrians. These elements can include the new installation of: median barriers, curb extensions, residential traffic diverters, pedestrian crossing islands, pedestrian activated signals, crosswalk enhancements, safety signage, and the addition, modification, or improvement of existing pedestrian signals. Other elements of safety may be considered on a case-by-case basis.
- Elements of Approved Active Transportation Plan/Active Transportation Focused Sections of other Types of Mobility Plans: Incorporate project features that are approved in an active transportation plan or if very focused, in active transportation focused sections of other types of plans that improve mobility. These elements can include bike infrastructure and pedestrian elements. Other elements of an active transportation plan may be considered on a case-by-case basis. Documentation of approved plan will be required with application submittal and assignment of points for active transportation focused sections of other types of plans will be considered on a case by case basis.
- Sustainability Elements: Includes the use of multiple complete street elements, the
  installation of solar lighting within the roadway cross section, or water conservation
  elements that reduce water consumption, compared to current usage within
  project limits; such as the replacement of existing landscaping with hardscape
  and/or "California Native" drought tolerant type landscaping; the replacement of
  existing sprinklers with drip irrigation systems; the installation of new "grey" or
  recycled water systems where such does not currently exist. Other elements of
  sustainability may be considered on a case-by-case basis. Points are awarded at
  construction phase only.

LOS Improvement: This category is a product of the existing or projected LOS based upon v/c and LOS improvement "with project" using ICU calculation with 1,700 vehicles per lane per hour and a .05 clearance interval. Calculations will be based upon "current" arterial link and turning movement counts projected to opening year. **Projects must** 



**meet a minimum existing or projected LOS of "D" (.81 v/c) to qualify for priority consideration for funding.** Existing LOS is determined using peak hour traffic counts/turning movements AM/PM peak periods for the proposed segment <u>utilizing</u> ICU methodology <u>and</u> using 1,700 vehicles per lane/per hour and a .05 clearance interval.

For projects where traffic volumes follow unconventional patterns (e.g. unidirectional congestion, large disparity between AM and PM peaks, etc.) HCM 2010 may be proposed as an alternate methodology for determining LOS. HCM calculations must use SYNCHRO and be supported with complete calculation documentation using standard industry approaches and current signal timing plans. If an alternative methodology is proposed, all analysis **must be submitted to OCTA for review no later than September 14, 2023** for the 2024 Call for Projects. OCTA will contract with an independent third-party firm to review the technical analysis. The cost for the review will be charged to the applicant.

Projects that do not meet the minimum LOS "D" can be submitted but are not guaranteed consideration as part of the competitive process.

If during the competitive process, it is determined that additional programming capacity exists after all eligible projects with LOS "D" have been funded, a consideration of projects with a minimum LOS "C" (.71 v/c) may be undertaken. Such consideration will be at the discretion of OCTA. Projects with a LOS better than "C" (.70 v/c) will not be considered.

# Application Process

Project grants are determined through a competitive application process. Local agencies seeking funding must complete a formal application and provide supporting documentation that will be used to evaluate the project proposal as outlined below. Detailed instructions and checklists are provided in this chapter.

Complete application

- Funding needs by phase and fiscal year
- Local match funding source, confirmed through city council resolution or minute order
- Supporting technical information (including current arterial link and turning movement counts)
- Project development and implementation schedule
- ROW status and a detailed plan for acquisition/disposal of excess right-of-way. The ROW acquisition/disposal plan must be submitted using the "ROW acquisition/disposal plan" form provided by OCTA and available for download at <u>https://ocfundtracker.octa.net</u>.
- Any additional information deemed relevant by the applicant
  - Grants subject to master funding agreement



Calls for projects are expected to be issued on an annual basis, or as determined by the Board. Complete project applications must be submitted by the established due date to be considered eligible for consideration.

#### **Minimum Eligibility Requirements**

Projects must have an existing or projected LOS "D" (.81 v/c) or worse to qualify for priority consideration for funding in this program.

All project roadways must be identified on the MPAH network. Local streets not shown on the MPAH are not eligible for funding through this program.

#### Matching Funds

Local agencies are required to provide local match funding for each phase of the project. As prescribed by the M2 Ordinance, the minimum local match requirement is 50 percent (50%) with potential to reduce this amount if certain eligibility requirements are met. The amount pledged during the application process is considered the committed match rate and will be required, at a minimum, from the local agency throughout the life of the project. Actual project contributions by the local agency are dependent on final project costs and may not be equal to the committed match rate in the event of cost overruns. OCTA will not increase the funding grant to cover cost overruns. Ineligible expenditures do not contribute to the local match rate.

#### **Other Application Materials**

Supporting documentation will be required to fully consider each project application. In addition to the funding plan described above, local agencies will be required to submit the following materials:

<u>Council Approval</u>: A Council Resolution or Minute Order action authorizing request for funding consideration with a commitment of local match funding must be provided with the project application. **If a** *draft* **copy of the resolution is provided, the local agency must also provide the date the resolution will be finalized by the local agency's governing body.** A final copy of the City Council approved resolution must be provided at least four (4) weeks **PRIOR** to the consideration of programming recommendations by OCTA's Board of Directors.

<u>Project Documentation:</u> If proposed project has completed initial planning activities (such as PSR or equivalent, EIR, or design), evidence of approval should be included with the application. Satisfactory evidence includes project approval signature page, engineer-stamped site plan, or other summary information to demonstrate completion or planning phases. An electronic copy of the PSR and/or environmental document must be supplied as applicable. The applicant will be asked for additional detailed information only if necessary, to adequately evaluate the project application.

#### 2024 Call for Projects

As of 5/13/2024



<u>Project Summary Information:</u> With each application being recommended for funding, the agency shall submit a PowerPoint presentation summarizing the pertinent project information for review and discussion purposes. The presentation shall be no more than three (3) slides and should contain, at a minimum, a project description, project benefits, location map, and cost estimate. **OCTA staff will request the PowerPoint file when/if a project is recommended for funding.** 

#### Reimbursements

This program is administered on a reimbursement basis for capital improvements, planning, design, and ROW acquisition. Reimbursements will be disbursed upon review and approval of an acceptable initial payment submittal, final report and consistency with Master Funding Agreement or cooperative agreement. The reimbursement process is more fully described in Chapter 9 of this manual.

#### **Project Cancellation**

If a local agency decides to cancel a project, for whatever reason, the agency shall notify OCTA as soon as possible. Projects deemed infeasible during the planning phase shall bring that phase to a logical conclusion, file a final report, and cancel remaining phases so that remaining funds can be reprogrammed without penalty. ROW funding received for property acquisition prior to cancellation shall be repaid upon cancellation even if property has been acquired. Construction funding received prior to cancellation shall be repaid upon cancellation shall be repaid upon cancellation.

Cancelled projects will be eligible for re-application upon resolution of issues that led to original project termination.

# Audits

All M2 payments are subject to audit. Local agencies must follow established accounting requirements and applicable laws regarding the use of public funds. Failure to submit to an audit in a timely manner may result in loss of future funding. Misuse or misrepresentation of M2 funding will require remediation which may include repayment, reduction in overall grant, and/or other sanctions to be determined. Audits shall be conducted by OCTA's Internal Audit department or other authorized agent either through the normal annual process or on a schedule to be determined by the Board (see Chapter 10).

Proceeds from the sale of excess ROW acquired with program funding must be paid back to the project fund as described in Chapter 9 and the Master Funding Agreement.



# Table 7-3

# Regional Capacity Program Intersection Improvement Selection Criteria

Category	Points Possible	Percentage
Facility Usage		25%
Existing ADT	15	15%
Current Project Readiness	10	10%
Economic Effectiveness		20%
Cost Benefit	10	10%
Funding Over-Match	5	5%
Coordination with Contiguous Project	5	5%
Facility Importance		30%
Transportation Significance	10	10%
Operational Efficiency	20	20%
Benefit		25%
LOS Improvement	25	25%
Total	100	100%



# Table 7-4 Intersection Widening Point Breakdown

#### ICE SCORING CRITERIA Point Breakdown for Intersection Capacity Enhancement Projects Maximum Points = 100

$\begin{array}{c} \mbox{ADT Range}^* \\ \mbox{60+} & thousan \\ \mbox{55-59} & thousan \\ \mbox{50-54} & thousan \\ \mbox{45-49} & thousan \\ \mbox{40-44} & thousan \\ \mbox{35-39} & thousan \\ \mbox{30-34} & thousan \\ \mbox{25-29} & thousan \\ \mbox{40-44} & thousan \\ \mbox{40-49} & thousan \\ \mbox{40-44} & thous$	d 13 d 11 d 9 d 7	Transportation Significance Range Principal or CMP Route Major Primary	Points 10 8 6
55 – 59       thousan         50 – 54       thousan         45 – 49       thousan         40 – 44       thousan         35 – 39       thousan         30 – 34       thousan         25 – 29       thousan	d 13 d 11 d 9 d 7	Major Primary	8
50 – 54       thousan         45 – 49       thousan         40 – 44       thousan         35 – 39       thousan         30 – 34       thousan         25 – 29       thousan	d 11 d 9 d 7	Primary	
45 – 49       thousan         40 – 44       thousan         35 – 39       thousan         30 – 34       thousan         25 – 29       thousan	d 9 d 7		6
45 – 49       thousan         40 – 44       thousan         35 – 39       thousan         30 – 34       thousan         25 – 29       thousan	d 9 d 7		0
40 – 44     thousan       35 – 39     thousan       30 – 34     thousan       25 – 29     thousan	d 7	Secondary	4
35 – 39         thousan           30 – 34         thousan           25 – 29         thousan		Collector	2
30 – 34         thousan           25 – 29         thousan	u J	Concetor	2
25 – 29 thousan	4 2	Operational Attributes	
		Operational Attributes	Mary Daintas 2
	d 1	(within the roadway)	Max Points: 2
		Grade Separations	10
*AVG ADT for east and west I		Bike Lanes	5
north and south legs of inters	ection.	Pedestrian Facilities (New)	5
		Bus Turnouts	4
Current Project Readiness	Max Points: 10	Free Right	4
ROW (All Easement and Titles	s) 5	Lowers Density	3
Final Design (PS&E)	4	Channels Traffic	3
Environmental Approvals	2	Protected/Permissive Left Turn	2
Preliminary Design (35%)	2	Safety Improvements	3
ROW (All Offers Issued)	2	Active Transportation Focused Plan	-
	_	Elements	2
oints are additive. Design and RO	W limited to highest	Sustainability Elements	2
ualifying designation.			
conomic Effectiveness	Points: 20	Benefit	Points: 2
Cost Benefit (Total \$/ADT)		LOS Improvement	Max Points: 25
Range*	Points		
< 20	10	Calculation: LOS Imp x LOS Starting Po	int
21 – 30	9		
31 - 50	7	Existing LOS (Peak Hour) Range	Points
51 – 75	5	1.01+	5
76 – 100	3	.96 - 1.00	4
>100	1	.91 – .95	3
*= Total Cost/Average ADT	Ŧ	.9195	2
- Total Cost/Average ADT		.81 – .85	2
unding Over Match (local match/a	rojact cast) minus	.81	0
unding Over-Match (local match/p ninimum local match requirement.		<.01	0
Range*	Points	LOS Reduction w/ Project	
25+%	5	(existing Volume) Range	Points
20 – 24%	4	.20+	5
15 – 19%	3	.16 – .20	4
10 - 14%	2	.10 – .15	3
05 - 09%	1	.05 – .09	2
00 - 04%	0	.01 – .04	1
00 01/0	5	<.01	0
Coordination with Contiguous			0
Project Range	Points		
	5		
Yes	5		
No	U		

#### 2024 Call for Projects

As of 5/13/2024



# Freeway Arterial/Streets Transitions (FAST)

#### **Overview**

The MPAH serves as the backbone of Orange County's arterial street network. Current and future needs at existing interchanges along MPAH highways and freeways will need to be addressed in order to improve connectivity between freeways and MPAH arterials. The interchange improvement program complements roadway improvement initiatives underway as well, and supplements development mitigation opportunities.

Projects in the FAST improvement category are selected on a competitive basis. Projects must meet specific criteria in order to compete for funding through this program.

# Objectives

- Improve transition to and from Orange County freeways with emphasis on MPAH performance
- Provide timely investment of M2 revenues

# **Project Participation Categories**

The FAST category provides capital improvement funding (including planning, design, ROW acquisition and construction) for interchange improvements on the MPAH network for the following:

• MPAH facility interchange connections to Orange County freeways (including onramp, off-ramp and arterial improvements)

# **Eligible Activities**

- Planning, environmental clearance
- Design
- ROW acquisition
- Construction (including ramps, intersection and structural improvements/reconstruction incidental to project)
- Signal equipment (as incidental component of the program)

# Potentially Eligible Items

Below is a list of potentially eligible items. However, final determination of the eligibility of all project related costs will be made at the time of reimbursement. Prior to the submittal of an application for funding, or at any point in the project life cycle, local agencies may meet with OCTA staff to review the eligibility of project related costs. **Application review and approval does not guarantee the eligibility of all items.** 



- Direct environmental mitigation for projects funded by FAST (details below)
- Storm drains/catch basins/detention basins/bioswales/other pollutant discharge mitigation devices (details below)
- Aesthetic improvements including landscaping within the project ROW (eligible improvements up to 10 percent (10%) of construction costs, provided costs are reasonable for the transportation benefit)
- Rehabilitation and/or resurfacing of existing pavement when necessitated by proposed improvement (such as change in profile and cross section)
- Improvements to private property if part of a ROW settlement agreement
- Utility relocation where the serving utility has prior rights as evidenced by a recorded legal document
- Roadway grading within the ROW shall not exceed a depth for normal roadway excavation (e.g. structural section) or as required by TCEs, and/or ROW agreement related improvements. Additional grading will be considered on a case by case basis. Agencies shall provide supporting documentation (e.g. soils reports, ROW agreements) to justify the additional grading.
- Auxiliary lanes if necessitated by interchange improvements
- Soundwalls (in conjunction with roadway improvement mitigation measures)

Environmental mitigation will be allowed only as required for the proposed roadway improvement, and only as contained in the environmental document. Program participation in environmental mitigation shall not exceed 25 percent (25%) of the total eligible project costs.

Longitudinal storm drains are eligible for program participation when the storm drain is an incidental part (cost is less than 25 percent (25%) of the total eligible improvement cost) of an eligible improvement. Program participation shall not exceed 10 percent (10%) of the cost of storm drain longitudinal/parallel and main lines. Storm drain inlets, connectors, laterals and cross culverts shall have full participation in FAST improvement category funding. Storm drains outside standard MPAH ROW widths are not eligible, excluding catch basins within reasonable distance and in general proximity to a project intersection (e.g. within ten feet of the curb return). Catch basins and drainage systems extending into adjacent areas (including public streets) shall not be eligible past the first catch basin.

Soundwalls are eligible only if they are required as part of the environmental mitigation for the proposed project and shall not exceed 25 percent (25%) of the total eligible project cost. Aesthetic enhancements and landscaping in excess of minimum environmental mitigation requirements are eligible at up to 10 percent (10%) of the total eligible construction costs, provided costs are reasonable for the transportation benefit.



The relocation of detention basins/bioswales are potentially eligible dependent on prior rights and will be giving consideration on a case by case basis (see utility relocations below).

Roadway grading is eligible for structural sections if within the standard MPAH cross section for the facility (inclusive of any TCEs). Rough grading can be considered eligible, so long as it supports MPAH improvement(s) within the ROW and does not supplant developer (or any other project obligations). Any proposed rough grading outside of the MPAH ROW, will be evaluated by OCTA on a case-by-case basis but must be tied to the MPAH improvement(s) and not supplant developer (or any other project obligations).

# **Utility Relocations**

The expenses associated with the relocation of utilities are eligible for RCP reimbursement only when:

- The relocation is made necessary due to conflict with proposed improvements.
- The facility to be relocated is within the project right-of-way.
- It has been determined that the local agency is legally liable for either a portion of or all of the relocation costs.

Liability can be determined by property rights, franchise rights/agreements, state and local statutes/ordinances, permits, a finding by the local agency's counsel, or other recorded legal document. Documentation providing proof of the local agency's liability for the costs of utility relocation must be submitted <u>at the time of a with an initial payment</u> request (see Chapter 9). Utilities funded through enterprise funds shall not be eligible for reimbursement.

If a relocation is eligible to be reimbursed, and to be performed by the utility owner or by the utility owner's contractor, the work should be included in the ROW phase costs and clearly identified in the project application submittal. For eligible relocations to be performed during the construction phase by the local agency's contractor, the work should be included in the plans and specifications similar to other construction activities. Adjustment of existing utilities to grade (e.g. water valves, manhole frames and covers), due to new roadway cross sections are either eligible or not eligible in the construction phase subject to the limitations previously described (e.g. prior rights). New or relocated fire hydrants are ineligible.

In all cases, eligible costs shall only include "in-kind" relocation. No reimbursements will be made for betterments above the cost of "in-kind" relocation. Additionally, costs submitted for program reimbursement must be reduced by any salvage credits received.

# **Ineligible Projects**

• Seismic retrofit projects (unless combined with eligible capacity enhancements)



- Grading outside of the roadway ROW not related to a TCE or ROW agreement is generally assumed to be ineligible but can be evaluated by OCTA on a case by case basis but must be tied to the MPAH improvement(s) and not supplant developer (or any other project obligations).
- Enhanced landscaping, aesthetics and gateway treatments (landscaping that exceeds that necessary for normal erosion control and ornamental hardscape).

# **Selection Criteria**

Specific selection criteria will be used to evaluate competitive program project applications. Emphasis is placed on existing usage, level of services benefits, local match funding and overall facility importance. Technical categories and point values are shown on Tables 7-5 and 7-6. Data sources and methodology are described below.

Projected/Current Average Daily Trips (ADT): Current ADT is the preferred method of measuring congestion. However, traffic counts and ramp volumes projected to the year of opening for the project will be allowed as part of the competitive evaluation. These must be submitted along with current 24-hour traffic counts for the proposed segment for comparison purposes. The agency must submit the project's projected ADT, current ADT, the delta, and justification of the increase. Regarding "current" counts, these are defined as those taken for a typical mid-week period within the preceding 12 months. Project applications using projected ADT must use traffic counts taken within the preceding 12 months. Project applications not using projected ADT may use traffic counts taken within the preceding 36 months. Project applications without "current" counts will be deemed incomplete and non-responsive. Average ramp intersection volume for each interchange ramp will be used for the current counts. New facilities will rely on projected ramp volume based upon Caltrans approved projection.

For agencies where event or seasonal traffic presents a significant issue, AADT counts can be used, provided the agency gives sufficient justification for the use of AADT.

Current Project Readiness: This category is additive. Points are earned for each satisfied readiness stage at the time applications are submitted. Local agency should select the most current phase of the project.

- Environmental Approvals applies where all environmental clearances have been obtained on the project.
- Preliminary design (35 percent (35%) level) will require certification from the City Engineer and is subject to verification.
- Final Design (PS&E) applies where the jurisdiction's City Engineer or other authorized person has approved the final design.
- ROW (all offers issued) applies where offers have been made for every parcel • where acquisition is required and/or offers of dedication or orders of immediate



possession have been received by the jurisdiction. Documentation of ROW possession will be required with application submittal.

 ROW (all easements and titles) – applies where no ROW is needed for the project or where all ROW has been acquired/dedicated.

<u>Cost Benefit</u>: Total project cost (including unfunded phases) divided by the existing ADT (or modeled ADT for new segments).

<u>Funding Over-Match</u>: The percentages shown apply to match rates above a jurisdiction's minimum local match requirement. M2 requires a 50 percent (50%) local match for RCP projects. This minimum match can be reduced by up to 25 percentage points if certain eligible components are met. If a jurisdiction's minimum match target is 30 percent (30%) and a local match of 45 percent (45%) is pledged, points are earned for the 15 percent (15%) over-match. The pledged amount is considered the committed match rate and will be required, at a minimum, from the local agency throughout the life of the project.

<u>Coordination with Freeway Project</u>: Interchanges planned to coincide with or accommodate programmed freeway improvements receive points in this category.

Transportation Significance: Roadway classification as shown in the current MPAH.

<u>Operational Attributes (within the roadway)</u>: This category is additive. Each category, except Active Transit Routes, must be a new feature added as a part of the proposed project. Only one feature can be selected for any qualifying category. For example, installation of a bike lane that is identified in an adopted ATP plan can be awarded points under "Bike Lanes" or "Active Transportation Focused Plan Elements," but not both.

- Eliminate left turn conflicts: Ramp intersection reconfiguration which does not permit left turns onto ramps.
- Coordinated signal: Ramp intersections within a coordinated corridor where coordination did not previously exist.
- Add turn lanes: Increase in number of turn lanes on arterial.
- Add traffic control: Signalization of ramp intersection.
- Enhanced ramp storage: Extension or widening of existing ramp to improve offstreet storage capacity.
- Pedestrian facilities: Add crosswalk and/or sidewalk to ramp or bridge crossing within context of interchange improvements.
- Active Transit Route: facility contains a currently active OCTA transit route
- Safety Improvements: Project features that increase the safety of pedestrians. These elements can include the new installation of: intersection median barriers, curb extensions, pedestrian crossing islands, crosswalk enhancements, safety signage, and the addition, modification, or improvement of existing pedestrian signals. Other elements of safety may be considered on a case-by-case basis.



- Elements of Approved Active Transportation Plan/Active Transportation Focused Sections of other Types of Mobility Plans: Incorporate project features that are approved in an active transportation plan or if very focused, in active transportation focused sections of other types of plans that improve mobility. These elements can include bike infrastructure and pedestrian elements. Other elements of an active transportation plan may be considered on a case-by-case basis. Documentation of approved plan will be required with application submittal and assignment of points for active transportation focused sections of other types of plans will be considered on a case-by-case basis.
- Sustainability Elements: Includes the use of multiple complete street elements, the
  installation of solar lighting within the roadway cross section, or water conservation
  elements that reduce water consumption, compared to current usage within
  project limits; such as the replacement of existing landscaping with hardscape
  and/or "California Native" drought tolerant type landscaping; the replacement of
  existing sprinklers with drip irrigation systems; the installation of new "grey" or
  recycled water systems where such does not currently exist. Other elements of
  sustainability may be considered on a case by case basis. Points are awarded at
  construction phase only.

LOS Improvement: This category is a product of the existing or projected LOS based upon v/c and LOS improvement "with project" for arterial based improvements and ICU for intersection-based improvements. **Projects must meet a minimum existing or projected LOS of "D" (.81 v/c) to qualify for priority consideration for funding.** Existing LOS is determined using current 24-hour traffic counts for arterials and peak hour turning movements at intersections for the proposed segment. However, for projects where traffic volumes follow unconventional patterns (e.g. unidirectional congestion, large disparity between AM and PM peaks, etc.) alternate methodologies for determining LOS can be proposed. If HCM 2010 is proposed for intersections as an alternative methodology, all analysis **must be submitted to OCTA no later than September 14, 2023** and the cost for independent review shall be reimbursed by the applicant. Projects that do not meet the minimum LOS "D" can be submitted but are not guaranteed consideration as part of the competitive process.

If during the competitive process, it is determined that additional programming capacity exists after all eligible projects with LOS "D" have been funded, a consideration of projects with a minimum LOS "C" (.71 v/c) may be undertaken. Such consideration will be at the discretion of OCTA. Projects with a LOS better than "C" (.70 v/c) will not be considered.

<u>Improvement Characteristics</u>: Select the attribute that best fits your project definition.

- New facility: New interchange where none exists.
- Partial facility: New interchange which does not provide full access.



- Interchange reconstruction: improvement of existing interchange to provide additional arterial capacity (widening of overcrossing or undercrossing).
- Ramp reconfiguration: Widening of ramp or arterial to improve turning movements or other operational efficiencies.
- Ramp metering: Installation of metering on ramp.

#### **Application Process**

Project grants are determined through a competitive application process. Local agencies seeking funding must complete a formal application and provide supporting documentation that will be used to evaluate the project proposal as outlined below.

Complete application

- Funding needs by phase and fiscal year
- Local match funding source
- Supporting technical information
- Project development and implementation schedule
- ROW status and a detailed plan for acquisition/disposal of excess right-of-way. The ROW acquisition/disposal plan must be submitted using the "ROW acquisition/disposal plan" form provided by OCTA and available for download at <u>https://ocfundtracker.octa.net</u>.
- Any additional information deemed relevant by the applicant
  - Grants subject to a Master Funding Agreement or cooperative agreement if federal funds are awarded

Calls for projects are expected to be issued on an annual basis, or as determined by the OCTA Board of Directors. Complete project applications must be submitted by the established due date to be considered eligible for consideration.

# **Minimum Eligibility Requirements**

Projects must have an existing or projected LOS "D" (.81 v/c) or worse to qualify for priority consideration for funding in this program. Worst peak hour period is used for this evaluation and eligibility purposes.

# Matching Funds

Local agencies are required to provide local match funding for each phase of the project. As prescribed by the M2 Ordinance, a 50 percent (50%) minimum local match is required. A lower local match may be permitted if certain eligibility criteria are met. The amount pledged during the application process is considered the committed match rate and will be required, at a minimum, from the local agency throughout the life of the project. Actual project contributions by the local agency are dependent on final project costs and



may not be equal to the committed match rate in the event of cost overruns. OCTA will not increase the funding grant to cover cost overruns. Ineligible expenditures do not contribute to the local match rate.

#### Reimbursements

This program is administered on a reimbursement basis for capital improvements, planning, design, and ROW acquisition. Reimbursements will be disbursed upon review and approval of an acceptable initial payment submittal, final report and consistency with Master Funding Agreement. The reimbursement process is described in Chapter 9.

#### **Caltrans Coordination**

Caltrans is not eligible to submit applications or receive payment under this program. Only cities or the County of Orange may submit applications and receive funds. This program was designed to benefit local agencies.

Coordination with Caltrans will be essential for most, if not all, of the projects submitted for this program. Local agencies should therefore establish contacts with the Caltrans District 12 Office (Project Development Branch) to ensure that candidate projects have been reviewed and approved by Caltrans. All other affected agencies should be consulted as well.

#### Agencies submitting projects for this program must have confirmation from Caltrans that the proposed improvement is consistent with other freeway improvements as evidenced by an agreement or other formal document.

Applications should be submitted so that interchange projects are done in conjunction with construction of other freeway improvements whenever possible. However, if the interchange project can be done in advance of the freeway project, verification and/or supporting documentation must be submitted showing the interchange improvement has merit for advanced construction and that it will be compatible with the freeway design and operation. Additionally, the interchange improvements should take into account the ultimate freeway improvements if the interchange is to be improved in advance.

#### **Project Cancellation**

If a local agency decides to cancel a project, for whatever reason, the agency shall notify OCTA as soon as possible. Projects deemed infeasible during the planning phase shall bring that phase to a logical conclusion, file a final report, and cancel remaining phases so that remaining funds can be reprogrammed without penalty. ROW funding received for property acquisition prior to cancellation shall be repaid upon cancellation even if property has been acquired. Construction funding received prior to cancellation shall be repaid upon cancellation shall be repaid upon cancellation.



Cancelled projects will be eligible for re-application upon resolution of issues that led to original project termination.

#### Audits

All M2 payments are subject to audit. Local agencies must follow established accounting requirements and applicable laws regarding the use of public funds. Failure to submit to an audit in a timely manner may result in loss of future funding. Misuse or misrepresentation of M2 funding will require remediation which may include repayment, reduction in overall grant, and/or other sanctions to be determined. Audits shall be conducted by OCTA's Internal Audit department or other authorized agent either through the normal annual process or on a schedule to be determined by the Board (see Chapter 10).

Proceeds from the sale of excess ROW acquired with program funding must be paid back to the project fund as described in Chapter 9 and Master Funding Agreement.

#### **Other Application Materials**

Supporting documentation will be required to fully consider each project application. In addition to the funding plan described above, local agencies will be required to submit the following materials:

<u>Council Approval</u>: A Council Resolution or minute order authorizing request for funding consideration with a commitment of local match funding must be provided with the project application. **If a** *draft* **copy of the resolution is provided, the local agency must also provide the date the resolution will be finalized by the local agency's governing body.** A final copy of the City Council approved resolution must be provided at least four (4) weeks **PRIOR** to the consideration of programming recommendations by OCTA's Board of Directors.

<u>Project Documentation:</u> If proposed project has completed initial planning activities (such as PSR or equivalent, EIR, or design), evidence of approval should be included with the application. Satisfactory evidence includes project approval signature page, engineer-stamped site plan, or other summary information to demonstrate completion of planning phases. An electronic copy of the PSR and/or environmental document must be supplied as applicable. The applicant will be asked for additional detailed information only if necessary, to adequately evaluate the project application.

<u>Project Summary Information:</u> With each application being recommended for funding, the agency shall submit a PowerPoint presentation summarizing the pertinent project information for review and discussion purposes. The presentation shall be no more than three (3) slides and should contain, at a minimum, a project description, project benefits, location map, and cost estimate. **OCTA staff will request the PowerPoint file when/if a project is recommended for funding.** 



# Table 7-5

# Freeway/Arterial Street Transitions Interchange Improvement Selection Criteria

Category	Points Possible	Percentage
Facility Usage		20%
Existing ADT	10	10%
Current Project Readiness	10	10%
Economic Effectiveness		25%
Cost Benefit	10	10%
Matching Funds	10	10%
Coordination with Freeway Project	5	5%
Facility Importance		25%
Transportation Significance	10	10%
Operational Efficiencies	15	15%
Benefit		30%
Existing LOS	10	10%
LOS Reduction w/ Project	10	10%
Improvement Characteristics	10	10%
Total	100	100%



# Table 7-6 Interchange Improvement Point Breakdown

#### FAST SCORING CRITERIA Point Breakdown for Freeway/Arterial Street Transitions Projects Maximum Points = 100

			Facility Importance	Points: 25
ADT Range*		Points	Transportation Significance Range	Points
55+	thousand	10	Principal or CMP Route	10
50 – 54	thousand	9	Major	8
45 – 49	thousand	8	Primary	6
40 - 44	thousand	6	Secondary	4
35 – 39	thousand	4	Collector	2
30 - 34	thousand	3		-
25 – 29	thousand	2	Operational Attributes	
20 - 24	thousand	1	(within the roadway)	Max Points: 15
<10 - 19	thousand	0	Pedestrian Facilities (New)	4
*Arterial plus daily				3
· Arterial plus dally	ramp exit volum	e	Eliminate Left Turn Conflict	
		May Daintay 10	Add Turn Lanes	3
Current Project Rea			Enhanced Ramp Storage	3
ROW (All Easemen		6	Coordinated Signal	2
ROW (All Offers Iss		4	Safety Improvements	3
Final Design (PS&E	.)	4	Active Transportation Focused	
PA/ED		2	Plan Elements	2
Project Study Repo	ort or Equiv.	1	Sustainability Elements	2
			Add Traffic Control	1
nts are additive. ROW ignation.	/ is the highest q	ualifying	Benefit	Points: 3
onomic Effectivene	ss	Points: 25	Benefit	romes. s
			LOS Improvement	Max Points: 20
Cost Benefit (Total	\$/ADT)			
Range*		Points	Calculation: Avg. LOS Imp + Avg. LOS	S Starting Point
< 20		10		
20 – 39		8	LOS Reduction w/ Project	<b>-</b>
40 –79		6	(existing Volume) Range	Points
80 – 159		4	.20+	10
160 – 319		2	.16 – .19	8
320 – 640		1	.10 – .15	6
>640		0	.05 – .09	4
nding Over-Match (loc	al match/project	cost) minus	<.05	2
nimum local match red	quirement.			
			Existing LOS Range	Points
Range*		Points	1.06+	10
30+%		10	1.01 - 1.05	8
25 – 29%		8	0.96 - 1.00	6
20 – 24%		6	0.91 – 0.95	4
15 – 19%		4	0.86 - 0.90	2
10 – 14%		2	0.81 - 0.85	1
00 - 09%		1		
nge refers to % points	s above agency r	ninimum	Improvement Characteristics	Max Points: 10
quirement	- /		Improvement Characteristics	Points
Coordination with I	Freeway Mainline	e Improvements	New Facility (Full Interchange)	10
Project Range		Points	New Facility (Partial Interchange)	8
Yes		5	Interchange Reconstruction	6
No		õ	Ramp Reconfiguration	4
		-	Ramp Metering	2
			Kaliji Meleliju	



# **Regional Grade Separation Program (RGSP)**

#### Background

Seven rail crossing projects along the MPAH network were identified by the CTC to receive Trade Corridors Improvement Funds (TCIF). These TCIF allocations required an additional local funding commitment. To meet this need, the Board approved the commitment of \$160 million in RCP (Project O) funds to be allocated from M2. The RGSP captures these prior funding commitments.

Future calls for projects for grade separations are not anticipated.



# Chapter 8 – Regional Traffic Signal Synchronization Program (Project P)

# Overview

The RTSSP (Project P) includes competitive funding for the coordination of traffic signals across jurisdictional boundaries including project based operational and maintenance funding. OCTA will provide funding priority to programs and projects, which are multi-jurisdictional in nature.

The RTSSP is based on the Traffic Signal Synchronization Master Plan (Master Plan). The Board adopted the Master Plan as an element of the MPAH on July 26, 2010. The Master Plan defines the foundation of the RTSSP. The Master Plan consists of the following components:

- Regional signal synchronization network
- Priority corridors for accelerated signal synchronization
- Definition of Traffic Forums
- Model agreements presenting roles and responsibilities for Project P
- Signal synchronization regional assessment every three years
  - NOTE: For Call for Projects 2024, Priority Corridors are an eligible inclusion, but no additional points will be awarded. A Priority Corridor is on the Signal Synchronization Network.

The Master Plan will be reviewed and updated by OCTA. Local agencies are required to adopt and maintain a Local Traffic Signal Synchronization Plan (Local Plan) that is consistent with the Master Plan and shall issue a report on the status and performance of its traffic signal synchronization activities. Details on both the Master Plan and requirements for Local Plan development are available in the <u>Guidelines for the Preparation of Local Signal Synchronization Plans</u> (updated April 2023). These guidelines are available at the following link: <u>https://www.octa.net/pdf/CTFPGuidelines2024.pdf</u>.

The remainder of this chapter details the key components of the RTSSP:

- Funding guidelines for the competitive call for projects
- 2024 Call for Projects

Projects compete for funding as part of the RTSSP. Projects submitted by local agencies as part of the call must meet specific criteria. Projects are rated based on scoring criteria and are selected based on their competitive ratings.



### Objectives

- Synchronize traffic signals across jurisdictions.
  - Monitor and regularly improve the synchronization.
  - Synchronize signals on a corridor, intersecting crossing arterial and/or route basis reflecting existing traffic patterns in contiguous zones or road segments that have common operations.

# 2024 Call for Projects

The following information provides an overview of the 2024 RTSSP (Project P) Call for Projects:

- 1. Projects must result in new, optimized, and field-implemented coordination timing.
- 2. Project shall be a single contiguous corridor or set of contiguous corridors related to each other. Multiple corridors and related systems of corridors that form a "grid" may be submitted as a single optimized timing project. However, the total number of corridors per project will be limited to three (3), and the total number of signalized intersections between these corridors is limited to fifty (50).
- 3. Projects selected will be programmed after July 1 of the programmed year (July 1 June 30).
- 4. Project delays resulting in a time extension request will fall within the process outlined in the CTFP Guidelines.
- 5. Projects are funded for a grant period of three (3) years and are divided into two phases:
  - a. <u>Primary Implementation</u> (PI) includes the required implementation of optimized signal timing as well as any signal improvements proposed as part of a project. A report is required at the conclusion of this phase to document work completed during the PI phase. This PI Report shall be submitted with the final report.
  - b. <u>Ongoing Operations and Maintenance (O&M)</u> includes the required monitoring and improving optimized signal timing in addition to any optional communications and/or detection support. O&M will begin after the optimized signal timing is implemented and be required for the remainder of the project (typically 2 Years). A O&M Report is required at the conclusion of this phase to document work completed during the O&M phase and shall be submitted with the final report.
- 6. Projects shall include a <u>Before and After Study</u>. This study shall collect morning, mid-day, and evening peak periods using travel times, average speeds, green lights to red lights, stops per mile, and the derived corridor synchronization performance index (CSPI) metric. This information shall be collected both before and after signal timing changes have been implemented and approved by all agencies. The study shall compare the information collected both before and after the timing changes.



Comparisons should identify the absolute and percent differences for the entire corridor, by segment, direction, and time period. Segments will be defined by major traffic movements as observed during the project (e.g. commuting segments between freeways, pedestrian-friendly segments in a downtown area, etc.). The Before and After study shall also include field inventory, count data, modeling data, and Greenhouse Gas calculations. The Before and After Study shall be submitted as part of the PI Report.

- 7. Any corridor or portion of a corridor funded through this call cannot re-apply for funding until the three-year grant period is completed and a final report has been submitted to OCTA.
- 8. This chapter identifies the selection criteria for projects, eligible activities, minimum project requirements, data compatibility required as part of any funded project, and other key information.
- 9. Participants in the OCTA Countywide Signal Synchronization Baseline Project (Baseline Project) may elect to waive data collection, timing development, and timing implementation tasks in their application. A waiver will only be accepted if all participating agencies (excluding Caltrans) execute a cooperative agreement with OCTA by no later than the date the funding recommendations are presented to the TSC, as these tasks will be covered in the Baseline Project. Note that "Before" and "After" studies and tasks in the O&M phase will still be required as part of Project P.

Additional details of the specific program's intent, eligible project expenditures, ineligible project expenditures, and additional information that may be needed when applying for funds are included in this chapter. Each section should be read thoroughly before applying for funding. Applications should be prepared for the program that best fits the proposed project.

For specifics on the funding policies that apply to this call, refer to the Program Precepts in Section IV of these guidelines.

# Applications

In order for OCTA to consider a project for funding, applications will be prepared by the local agency responsible for the project application. OCTA shall require agencies to submit applications for the call for projects by **5:00 p.m. on Thursday, October 26, 2023**. Late and/or incomplete submittals will not be reviewed or considered. The local agency responsible for the project application must submit the application and any supporting documentation via OCFundtracker as outlined below.

A separate application package must be completed for each individual project and uploaded to OCFundtracker. **One (1) unbound printed hardcopy and one electronic copy on a USB, thumb drive, memory stick, or via electronic file upload and/or email** of each complete application shall also be mailed or delivered to:

#### 2024 Call for Projects



Orange County Transportation Authority 550 South Main Street P.O. Box 14184 Orange, California 92863-1584 Attn: Adrian Salazar Email: <u>asalazar@octa.net</u>

# Application Process

Project grants are determined through a competitive application process administered by OCTA. Agencies seeking funding must complete an online application, a supplemental application in the latest format, and provide supporting documentation that will be used to evaluate the project proposal as outlined below. Key information to be provided as part of the application process includes:

- Funding needs by phase and fiscal year
- Percent match rate per phase including funds type, source, and description (minimum 20 percent (20%))
- Lead agency (default local agency)
- Lead and supporting agencies' contact information
- Supporting technical information
- Project development and implementation schedule
- Environmental clearances and other permits
- Any additional information deemed relevant by the applicant
- Complete photographic field review (including cabinet interiors and communication facilities) for all projects that exceed one million dollars in capital improvements. Original photos shall be uploaded to OCFundtracker or included with electronic copy of application.

A call for projects for the funding cycle will be issued as determined by the Board. Complete project applications must be submitted by the established due dates to be considered eligible for consideration.

An application should be submitted for a single corridor or route corridor project. Multiple corridors that form a "grid" may be submitted as separate or single project(s). However, the total number of corridors per route or grid corridor projects will be limited to three (3) and the total number of intersections between these corridors are limited to fifty (50). A single corridor project not proposed as a connected route or grid project may be submitted and is not subject to the 50-intersection limit. The following instructions should be used in developing project applications.

Applications will be reviewed by OCTA for consistency, accuracy, and concurrence. Once applications have been completed in accordance with the Program requirements, the

#### 2024 Call for Projects

As of 5/13/2024



projects will be scored, ranked, and submitted to the TSC, TAC, and the Board for consideration and funding approval. OCTA reserves the right to evaluate submitted project costs for reasonableness as part of the review and selection process and suggest potential revisions to make the cost more appropriate. Grants will be subject to funding agreements with OCTA.

### **Other Application Materials**

Supporting documentation is required to fully consider each project application. A Supplemental Application (available on the OCTA website and OCFundtracker) is <u>required</u> to be completed for each project application and included in the electronic submittal. **Any Supplemental Application not submitted in the 2024 format will NOT be considered.** The template is distributed with other application materials at the issuance of the Call for Projects. In addition to the funding plan described above, local agencies will be required to submit additional materials.

<u>Lead Agency</u>: Eligible jurisdictions consistent with Measure M2 ordinance definitions and requirements.

<u>Participating Agencies</u>: All participating agencies must be identified and adopted City Council resolutions or Minute Order actions authorizing the participating agency's support of the project under the lead agency must be included. If the application claims Caltrans as a participant, then it shall contain a letter of support from Caltrans for the specific project and letters of support from all applicable agencies pledging to sign a cooperative agreement with Caltrans at the start of the project. The lead agency shall also pledge this commitment in the cover letter of the application. The required Caltrans fee will be a line item in the improvements list. The applicable agencies will be required to cover the required 20% match for the Caltrans line items. All agencies that have a Caltrans intersection/ramp in their jurisdiction are required to sign a cooperative agreement with Caltrans in order for the entire project to claim Caltrans as a participant.

<u>Council Approval</u>: A Council Resolution or Minute Order action authorizing request for funding consideration with a commitment of project local match funding must be provided with the project application from all participating agencies. **If a** *draft* **copy of the resolution is provided, the local agency must also provide the date the resolution will be finalized by the local agency's governing body.** A final copy of the City Council approved resolution must be provided at least four (4) weeks **PRIOR** to the consideration of programming recommendations by OCTA's Board of Directors.

#### Lead Agency

This Program is administered through a single lead agency: See Lead Agency definition above.



<u>Local Agency Lead</u>: Only the lead agency will receive payments in accordance with the CTFP Guidelines regarding payment for costs related to project for optimized signal timing development, capital improvements, planning, and related design. Payments will be disbursed consistent with Chapter 9. The lead agency is responsible for reimbursing other agencies as part of the effort. Additionally, the lead agency is also responsible for ensuring that all agencies participating in the project provide the local match proposed in the project application.

OCTA Lead (NOT AVAILABLE FOR 2024 CALL FOR PROJECTS): OCTA may, at the request of the involved local agencies, act as the lead agency for RTSSP projects. If the involved local agencies would like OCTA to implement a project on the signal synchronization network, the local agency shall work cooperatively with OCTA to develop the scope of work and cost elements of the project. For example, accounting for OCTA's administrative and project management efforts by incorporating an additional 10 percent of the total project cost when calculating the Cost Benefit of the project. The lead local agency shall contact OCTA with **a written request at least four weeks prior to deadline for submittal of the project grant application**. Applications must be prepared by a designated local agency acting in a lead capacity during grant preparation. Applications must include a complete photographic field review (as outlined above) when submitted. The application will be scored using the criteria outlined in the following sections. Based on local agency interest and OCTA resource availability, a limited number of projects can be developed and implemented by OCTA.

If any projects that are designated as OCTA led are awarded funding, OCTA will then be responsible for implementation of the project, including optimized signal timing development, capital improvements, planning, and related design. OCTA will implement the project based on the cost estimates developed in the application. Project elements may be modified based on final costs with the agreement of all participating agencies. OCTA will be responsible for ensuring that all agencies participating in the project provide the local match as identified in the project application (minimum 20 percent (20%)).

# **OCFundtracker Application Components**

Final applications MUST be submitted via OCFundtracker and in hard copy format. Selection criteria must be inputted as part of the OCFundtracker online application and includes the following categories of information:

Transportation Significance, Number of Jurisdictions, Project Scale, Economic Effectiveness, Project Characteristics, Current Project Status, and Funding Match Rate.

# Application Review and Program Adoption

OCTA staff will conduct a preliminary review of all applications for completeness and accuracy, may request supplemental information for projects during initial staff



evaluations, and prepare a recommended program of projects to the TSC and TAC. In addition, OCTA may hire a consultant(s) to verify information within individual applications including, but not limited to, project scope, cost estimates, vehicle miles traveled, and average daily traffic.

Final programming recommendations will be provided to the TSC and TAC for approval. Recommendations will be presented to the Board, who will approve projects for funding under the CTFP.

Local agencies awarded funding will be notified as to which projects have been funded and from what sources after the Board takes action. A tentative call schedule is detailed below:

Board authorization to issue call: August 14, 2023 Application submittal deadline: October 26, 2023 TSC/TAC Review: February/March 2024 Committee/Board approval: April/May 2024

# **Checklist Guide**

The "Project P Regional Traffic Signal Synchronization Program Application Checklist" has been provided for the RTSSP (Exhibit 8-1). The checklist identifies the basic documentation required for the program. In addition to items required at the time of project submittal, additional items that are not specified may be requested later. The checklist should be provided as a table of contents for **each** application submitted. For any items that are required for the candidate project or program that are missing or incomplete, an explanation should be included in a cover letter with the application.

#### Sample Resolution Form

A resolution or minute action must be approved by the local agency's governing body. A sample resolution is included as Exhibit 8-2. Local agencies, at a minimum, must include items a-h from the sample resolution. The mechanism selected shall serve as a formal request for RTSSP funds and will state that matching funds will be provided by the agency, if necessary. All project requests (i.e., multiple corridors proposed for RTSSP funds) must be included in this action.

#### **Project Definition**

Local agencies are required to submit complete projects that, at minimum, result in fieldimplemented coordinated timing. Project tasks that are eligible for funding can consist of design, engineering, construction, and construction management. Partial projects that include design improvements, but do not field implement the improvements are ineligible.

#### 2024 Call for Projects

As of 5/13/2024



Projects must consist of a corridor along the priority corridor network, signal synchronization network, or the MPAH. Projects previously awarded RTSSP funding must be complete with a Final Report submitted to OCTA. Projects can be the full length of the corridor or a segment that complies with the minimum project requirements identified later in the chapter.

All participating agencies <u>(except Caltrans)</u> in the application must be participants of the OCTA Baseline Project in order to be eligible to waive the data collection, timing development, and timing implementation tasks of the Project P project.

Applicant agency and owning agency must demonstrate through simulation, or actual vehicle counts showing Origin – Destination that proposed linked corridors do form a route. A "grid" project shall consist of one main corridor that is specifically identified in the application with a maximum of two crossing corridors to make a grid. Grid projects shall also be multijurisdictional with a minimum of two local agencies, excluding Caltrans. For a grid project, applicant agency and owning agency must demonstrate through simulation or actual vehicle counts the following:

- Show that timing changes on the main corridor will greatly impact the crossing corridor(s)
- Crossing corridors shall have closely spaced signals in close proximity to the main corridor with timing changes along these crossings impacting the operation of the main corridor

All corridors in the grid shall individually meet the Minimum Eligibility Requirements and, as part of the project, travel time studies shall also be collected along all corridors making the grid.

Multimodal consideration of bicyclists and pedestrians along or crossing the intersection or roadway may enhance overall circulation. Therefore, active transportation elements may be included as part of the project as outlined in the following section.

# **Eligible Activities**

The primary purpose of Project P is to provide funding for projects that develop and maintain corridor-based, multi-jurisdictional signal synchronization along corridors throughout Orange County. All projects funded by Project P must be corridor-based and have a signal coordination component that includes the following:

 Developing and implementing new signal synchronization timing parameters based on current travel patterns, and federal and state traffic signal timing mandates and guidance, including but not limited to the Manual on Uniform Traffic Control Devices (MUTCD). These tasks may be waived if the applicants (excluding <u>Caltrans</u>) are participating in the Baseline Project.



- Monitor, maintain (minimum quarterly/maximum monthly) and/or regularly improve the newly implemented signal synchronization timing and parameters for the remainder of the project. As part of the closeout process, an O&M Report is required to document activities of the O&M phase.
- "Before" and "after" studies for the project comparing travel times, average speeds, ratio of green lights passed to red lights stopped (greens per red), average stops per mile, and emissions of greenhouse gases. The results of the "before" and "after" studies shall be included in the PI Report.

In addition to developing optimized signal timing, a project may include other improvements, as long as they contribute to the goal of multi-agency signal synchronization of corridors throughout Orange County. These improvements are restricted to the signal synchronization project limits (main corridor) but may include synchronization with traffic signalized intersections on the MPAH that are within 2,700 feet from either direction of the project corridor. These offset signals; however, will not be counted towards the total number of signals on the project (for implementation of timing plans only). Projects waiving the development of optimized signal timing through the participation of the Baseline Project are eligible to include signal improvements at offset signals, as the Baseline Project will be evaluating timing countywide. No additional funds will be allocated for offset signals. All offset signal improvements must adhere to the CTFP Guidelines for eligibility. All improvements must be designed to enhance the specific project. Expenditures related to the design of systems, permitting, and environmental clearance are eligible for funding.

Caltrans encroachment permits and agency to Caltrans Cooperative Agreement fees are eligible activities. This includes Caltrans labor, such as expenses for reviewing signal timing plans, providing signal timing parameters, and providing existing timing sheets, etc. Applicant must specify how the project intends to handle Caltrans intersections.

#### Ineligible Expenditures

- Isolated traffic signal improvements
- Traffic hardware (pole, mast arms, lights, electrical, signs, etc.)
- Regular signal operation and maintenance (such as replacement of light bulbs or communication repairs)
- Field display equipment (Traffic signal heads other than pedestrian countdown, or special bicycle, or Transit Vehicle signal heads)
- Feasibility studies
- Relocation of utilities except for electrical service requirements
- Right-of-way
- Rewiring of complete intersection because of age or isolated mitigation



# Funding Estimates

The streets and roads component of M2 is to receive 32 percent (32%) of net revenues, 4 percent (4%) of which are allocated for the RTSSP. The RTSSP will make an estimated \$270 million (2009 dollars) available over the course of the 30-year M2 Program. Programming estimates are developed in conjunction with a call for projects cycle corresponding to concurrent funding agreements with all local agencies.

The RTSSP targets over 2,000 intersections across Orange County for coordinated operations. Because of the limited amount of funds available for the RTSSP, project cap of \$75,000 per signal or \$250,000 per project corridor mile included as part of each project (whichever is higher) has been established for this call for projects. Note that offset signals will not be counted towards the total number of signals on the project for purposes of calculating the project cap.

# **Selection Criteria**

Specific selection criteria will be used to evaluate competitive program project applications. Emphasis is placed on furthering the overall goal of multi-jurisdictional, corridor-based signal synchronization.

<u>Transportation Significance</u>: Points are awarded for projects that include offset signals along the project corridor, route, or grid. These offset signals do not count towards the project cap; however, are in relatively close proximity to affect the operation of the corridor(s). The applicant shall identify the number of offset signals on the corridor and the percentage of those offset signals that will be included in the project.

Vehicle miles traveled (VMT) is calculated as the centerline length of segment(s) on the corridor, route, or grid proposed for synchronization multiplied by the existing average daily traffic (ADT) for the proposed segment(s) length. For instance, for a three-mile segment with one-mile interval ADT data at of 200 vehicles, 300 vehicles, and 400 vehicles, the VMT would be calculated as:

200 vehicles \* 1 mile + 300 vehicles \* 1 mile + 400 vehicles \* 1 mile = 900 vehicle miles.

VMT should be calculated by the smallest segmentation on which the city typically collects ADT data. ADT must be based upon actual count information taken within 36 months preceding the application date and include 24-hour, midweek, bi-directional counts for each segment. All supporting data shall be organized in order in which they appear for the calculation of the VMT. Data from the OCTA Traffic Flow Map may not be used. Furthermore, outdated and/or non-compliant counts may result in project ineligibility (maximum: 25 points).

<u>Economic Effectiveness</u>: Total project cost divided by Existing VMT. If the applicant is electing OCTA to be the lead agency, the total project cost in this calculation must also



include an additional 10 percent (10%) of the total project for OCTA administrative and project management efforts. This additional 10% is used to determine the project effectiveness only and is not counted towards the overall project budget cap (maximum: 10 points).

<u>Project Characteristics:</u> Points are awarded based on the project's average improvement score. Eligible improvements for each intersection are assigned an improvement score based on factors, such as priority for overall signal operations and existing conditions. Intersection improvement scores are then averaged together, and the average project score is used in the point breakdown table in the Project Characteristics. For instance, a maximum score of 50 is awarded to projects that are timing only without any capital improvements or average scores accumulate if a signal synchronization project is combined with eligible improvements. The following improvements and requirements only apply to signalized intersections that are part of the application.

Eligible Improvements	Score Based on Status	
Signal Timing (No Capital)	Online	Offline
Timing Only	50	30
Timing + Traffic Responsive (license only)	50	15
Timing + Peer-to-Peer (configuration only)	50	40
Timing + Traffic Adaptive (license only)	40	1
Signal Communication	No Time Source	Time Source
Above ground (e.g., wireless, cellular, etc.)	50	30
Fiber Optic underground	25	15
All other (e.g., copper, aerial fiber, GPS, etc.)	5	1
Field Elements	None/5+ Years	Within 5 years
ATC signal controller	50	10
Signal cabinet on existing foundation	30	10
Signal cabinet on new foundation	15	5
BBS/USP (attached)	20	10
BBS/UPS on existing foundation	10	5
BBS/UPS on new foundation	5	1
CCTV	30	10
Vehicle detection (ATSPM inputs + counts)	50	30
Vehicle detection (ATSPM inputs)	40	20
Vehicle detection + bicycle detection	30	15
Vehicle detection	30	15
Bicycle detection	30	15

#### 2024 Call for Projects



Eligible Improvements	Score Based on Status	
Pedestrian detection (audible)	50	30
Pedestrian detection	30	15
Active transportation/pedestrian safety	50	30
Transit Signal Priority	30	10
EVP (hybrid or GPS)	40	10
EVP (infrared)	30	10
Speed feedback signs (existing post)	40	10
Speed feedback signs (new post)	20	10
Corridor Performance Monitoring	40	10
Minor Signal Operational Improvements	None/5+ Years	Within 5 years
Channelization	40	20
Signal phasing improvement	50	25
TMC/TOC	None/10+ Years	Within 10 years
Central System (server, licenses, workstations)	40	20
Display (video wall, VMS, etc.)	30	10
UPS	20	5
Caltrans	Participation	No Participation
Cooperative Agreement	50	25

Signal Timing (No Capital). Improvements in this category can only be selected if the entire project is a timing only project without any field improvements. Scores for this improvement category can be claimed for any one of the following depending on the status of the signal, whether is it online (connected to a central system and active) or offline (either connected and not active or not connected to a central system):

- Traffic Responsive only if all signals, in at least one agency on the project, are included in the system.
- Peer-to-Peer program on traffic control devices that have existing connectivity.
- Adaptive traffic signal systems only if all signals, in at least one agency on the project, are included in the system.

Signal Communication. Scores for this improvement category varies depending on the type of improvement coupled with the existing status of the signal, whether there is an existing reliable time source (e.g., GPS, master controller, direct connection to central system, etc.) that will keep the signal in synchronization along the corridor:

• Above ground communication installations, such as wireless radios and cellular devices, that are quick to build are the preferred medium to ensure all signals are online and operating. This should not include any construction between signalized intersections.



- New or upgraded fiber optic communication systems
  - New contemporary communication system improvements (e.g., Ethernet) including all conduits, pull boxes, fiber optic and/or copper cabling (not to exceed 120 strands), network switches and distribution systems. These systems should be sufficiently sized for the needs/capacity of the Intelligent Transportation System (ITS) network. Excess capacity is deemed nonparticipating and also, cannot be used as part of the required project match.
  - Software and hardware for system traffic control.
  - Control and monitoring interconnect conduit (including upgrades or replacement of existing systems).
  - Communication closure systems of conduit, cable, and associated equipment that are outside of project limits but complete a designated communications link to an existing network for the Advanced Transportation Management System (ATMS) for an agency or agencies. Only communication links that are installed from a central location and/or communications hub to the project corridor that does not currently have a fiber connection to a central location are eligible.
- All other communication mediums, such as GPS clocks, copper twisted pair or aerial interconnect between signalized intersections, are eligible to ensure signals are online and in operation but are not encouraged.

Field Elements. This improvement category is focused on the field equipment/devices that will ensure the signals are enhanced to support advanced signal operations. Scores for this improvement category will vary depending on the existing lifespan of equipment/devices being upgraded. It is the applicant agency's responsibility to ensure the appropriate score is assigned, and OCTA may request for supporting documentation.

- Traffic signal controller replacement of antiquated units with Advanced Transportation controller (ATC) units. ATC shall comply with latest industry standards.
- Controller cabinet (assemblies) replacements that can be shown to enhance signal synchronization.
- Traffic signal Battery Backup System (BBS) or Uninterruptible Power Supply (UPS) that includes cabinet, batteries, and necessary configurations.
- Closed Circuit Television (CCTV). Intelligent cameras that include analytics, such as automated continuous counts are the preferred solution. If implemented, these cameras may require a data sharing agreement with OCTA in the future.
- Vehicle Detection System (VDS)
  - The ideal implementation for signal operations is a detection system that will increase the number of inputs, including separate bicycle and pedestrian detection inputs, into the signal controller for the purpose of signal performance



measures, such as Automated Traffic Signal Performance Measures (ATSPM). Additionally, inputs that are specifically set to capture turning movement counts at the intersection.

- Inductive loops, video detection, radar, sonar, thermal, hybrids thereof, and other types of vehicle detection systems that can distinguish bicycles. This includes implementing a separate bicycle minimum and/or clearance parameter in the traffic signal controller.
- Installation of new and/or improved traffic control devices to improve the accessibility, mobility, and safety of the facility for pedestrians and bicyclists. Americans with Disabilities Act (ADA) compliant pedestrian signals include, but not limited to, tactile and audible buttons in countdown signal heads.
- Active Transportation/Pedestrian Safety related elements
  - High-Intensity Activated crosswalk signaling systems (HAWK) Pedestrian detection modules Bicycle detection modules.
  - Rectangular Rapid Flashing Beacon Systems (RRFB) including striping, legends, and signage.
- Transit Signal Priority (TSP) intersection control equipment only.
- Emergency Vehicle Preempt (EVP) intersection control equipment only.
- Corridor Performance Monitoring implementations, such as Bluetooth and/or connected vehicle roadside units for signals on the project. If implemented, these items will require a data sharing agreement with OCTA.

Minor Signal Operational Improvements. Scores for this improvement category will vary depending on the existing lifespan. It is the applicant agency's responsibility to ensure the appropriate score is assigned, and OCTA may request for supporting documentation.

- Channelization (signing, striping, raised pavement markers, in lane flashing guidance or warning marking systems, and legends) improvements required for traffic signal phasing.
- Traffic signal phasing improvements that will improve traffic flow and system performance including protected permissive left turn phasing and shared pedestrian phasing, excluding display equipment and other ineligible activities as mentioned in these guidelines.

Traffic Management Center (TMC)/Traffic Operations Center (TOC). Scores for this improvement category will vary depending on the existing lifespan of equipment or software being upgraded. It is the applicant agency's responsibility to ensure the appropriate score is assigned, and OCTA may request for supporting documentation.

- Central system
  - New TMCs or TOCs, such as a new Advanced Traffic Management System (ATMS). Any project funded under this category should plan for center-to-center communication (C2C) with nearby agencies and/or OCTA.



- Upgrades to existing TMCs or TOCs. Any project funded under this category should plan for C2C with nearby agencies and/or OCTA.
- Motorist information systems (up to 10 percent (10%) of total project costs for PI phase only).
- Automated Traffic Signal Performance Measures (ATSPM) system can only be implemented if all signals, in at least one agency on the project, are included in the system, which will also be used during the O&M phase of the project. If implemented, these items will require a data sharing agreement with OCTA.
- Video display equipment, including wall monitors, screens, mounting cabinets, and optical engines (up to 10 percent (10%) of total construction costs for PI phase only).
- Uninterruptible Power Supply (UPS) for ATMS shall solely provide electrical power for ATMS Server(s), one dedicated workstation <u>workstation station</u> (console terminal) and related communications devices. UPS for ATMS is not intended to provide power to entire TMC, and approval of request for UPS is at the sole discretion of OCTA.

Caltrans. Scores for this category will depend on the commitment of a cooperative agreement with Caltrans that results in active Caltrans participation and inclusion of Caltrans as a partnering agency. The associated timing fee is an eligible expense. Note that if a cooperative agreement with Caltrans will not be executed, the participating agencies will still be responsible for modeling any Caltrans signalized intersections within the project limits.

Each project intersection that has proposed improvements will receive an average score per the specific improvements noted above and the project's score will be an average of all intersection averages (maximum: 20 points).

<u>Project Scale:</u> Points are earned for including more intersections along the signal synchronization network. For a grid, the number of signals and percent of signals being retimed will only be calculated for the corridor that is designated as the Main Corridor (maximum: 20 points).

Note: Due to the length of Pacific Coast Highway (PCH) and the fact that broad portions of it are a Caltrans' owned facility, for CTFP project scoring purposes only, the "Percent of Main Corridor Being Retimed" scoring criteria (identified in Table 8-1) can be divided into the four following segments.

- 1. San Gabriel River (Los Angeles County Line) to North of Goldenwest Street
- 2. Goldenwest Street to School/State Park
- 3. South of School State Park to Doheny Park Road



4. South of Doheny Park Road to County Line

If an application is proposed to span two or more segments of PCH the "Percent of Main Corridor Being Retimed" calculation will be based upon the number of signals in the project application divided by total number of signals in the applicable segments.

<u>Number of Jurisdictions:</u> Points are earned for including multiple local agencies as part of the project (maximum: 10 points).

<u>Current Project Status</u>: Points are earned based on the current status of the project development. Points for re-timing of a corridor can be claimed only if at least 75% of the previous project (RTSSP or Measure M Signal Improvement Program) is part of the new application OR at least 75% of the corridor (on MPAH) has never been funded. Points can also be claimed for applicants who provide evidence that they can complete primary implementation within twelve months. Agencies that receive points for this category **cannot request delays or time extensions throughout the life of the project**. Note: Applications that designate OCTA as the lead agency or are participating in the Baseline Project are not eligible to claim implementation within 12 months (maximum: 10 points).

<u>Funding Match:</u> The percentages shown in Table 8-1 apply to overall match rates. M2 requires a 20 percent (20%) local match for RTSSP projects. Project match rates above 20 percent (20%) are limited to dollar match only (maximum: 5 points).



#### **Table 8-1 Point Breakdown**

**RTSSP SCORING CRITERIA** 

Point Breakdown for Regional Traffic Signal Synchronization Program Projects

Maximum Points = 100

Inclusion of offset signals within 2700'       Points       Number of Signals on Main Corridor         90% or above       10         90% or above       10         00       00         Participation in the Baseline Project       10         AND $40 - 49$ Vehicle Miles Traveled (VMT) $40 - 49$ Range       Points         250 + 24 thousand       10         150 - 199 thousand       6         100 - 149 thousand       3         0 - 99 thousand       1         Calculation: ADT x segment length       (Applies only to coordinated segments of project)         Cost Benefit (Total \$/\MT)       Range       Points: 10 $a - 5$ 9 $a - 20$ 4 $27 + 4$ 10 $3 - 5$ 9 $a - 5$ 9 $a - 5$ 9 $a - 20$ 4 $27 + 4$ 10	Transportation Significance	Points: 25	Project Scale	Points: 20
90% or above       10 $50 - 89\%$ 5 $< 50\%$ 0         OR       Coordinated by Project         Participation in the Baseline Project       10         AND $40 - 49$ 8         Vehicle Miles Traveled (VMT)       Range       Points         250+       thousand       15         200 - 249       thousand       6         100 - 149       thousand       6         100 - 149       thousand       6         100 - 149       thousand       10         Calculation: ADT x segment length       (Applies only to coordinated segments of project)       Percent of Main Corridor Signals Being         Cost Benefit (Total §/VMT)       Range       Points: 10         Calculation: ADT x segment length       6       6 - 6 - 69% $< 3 - 5$ 9       6 - 8       8 $= -11$ 7       2       2 $12 - 14$ 6       2       2 $27 + 26$ 2       2       2 $27 + 26$ 2       2       2 $2 - 24$ 10       5       10 $15 - 24$ 5       10       5 <t< td=""><td></td><td></td><td></td><td></td></t<>				
$ \begin{array}{c c c c c c c c c c c c c c c c c c c $				
$ \begin{array}{c c c c c c c c c c c c c c c c c c c $		-	1	Points
OR Participation in the Baseline Project AND $40 - 49$ 8 0 - 33         8 0 - 33         6 20 - 29         6 4         10           Webice Miles Traveled (VMT)         Project Attracted (VMT) <td></td> <td></td> <td></td> <td></td>				
Participation in the Baseline Project       10         AND         Vehicle Miles Traveled (VMT)         Range       Points $250+$ thousand       10 $150 \cdot 199$ thousand       10 $150 \cdot 199$ thousand       1 $0 \cdot 99$ thousand       1 $0 - 39 - 99$ thousand       1 $0 - 39 - 99$ thousand       1 $0 - 39 - 99$ thousand       1 $0 - 68 - 89$ 8       70 - 79%       6 $6 - 517 - 75$ 5       10       75 - 09 $12 - 14$ 6       1       5 or more       10 $12 - 14$ 6       2       2       4 $25 - 34$ 10		Ū.		
AND $20 - 29$ 4 2Vehicle Miles Traveled (VMT) Range 200 - 24 thousand 150 - 199Points $20 - 29$ 4 2 $<10$ $100 - 149$ thousand 10 $100 - 149$ thousand 10 $100 - 149$ $20 - 29$ 4 $2$ $<10$ $100 - 149$ thousand 10 $100 - 149$ $30$ $0 - 99$ $40$ $20 - 29$ thousand 10 $30$ $0 - 99$ $10$ $20 - 29$ $100 - 139$ $40$ $80$ $0 - 99$ thousand 		10		
AND       10 - 19       2         Vehicle Miles Traveled (VMT)       15       0       0         250 + thousand       10       15       0         100 - 149 thousand       10       10       10         Calculation: ADT x segment length       (Applies only to coordinated segments of project)       0       99% or above       10         Range       Points:       10       0       99% or above       10       0         3 - 5       9       6       6       60       69%       4       50       50%       0         Cost Benefit (Total \$/VMT)       Range       Points: 10       10 <td< td=""><td></td><td>10</td><td></td><td></td></td<>		10		
And         Vehicle Miles Traveled (VMT)       Points         Z50 + 24 thousand       10         150 - 199 thousand       6         100 - 149 thousand       1         Calculation: ADT x segment length       Range       Points:         (Applies only to coordinated segments of project)       Points:       0         Cost Benefit (Total \$/VMT)       Points:       0 $3 - 5$ 9       6         6 - 8       8       9         9 - 11       7       7         12 - 14       6       15         15 - 17       5       9         6 - 8       8       9         9 - 11       7       7         12 - 14       6       10         12 - 14       6       10         74 - 26       2       2         27 +       1       0         Current Project Status         9 - 4       1         15 - 24       5         5 - 14       2         0 - 4       1         Overall Match %         Project Status       Points: 5         5 - 14       2         0 - 4 <td></td> <td></td> <td></td> <td></td>				
Vehicle Miles Traveled (VMT) RangePoints 200 - 249AND $250 + thousand 1015200 - 249thousand 10150 - 199thousand 30 - 99thousand 30 - 99thousand 10 - 99thousand 30 - 99thousand 1Calculation: ADT x segment length(Applies only to coordinated segments of project)Economic Effectivenessq - 3Points: 10Cost Benefit (Total $/VMT)Rangeq - 5Pointsa - 596 - 689 - 11712 - 14615 - 17518 - 20421 - 23324 - 26227 + 11Total Number of Involved JurisdictionsPoints: 10Total Number of Involved JurisdictionsPoints: 1075 - 441025 - 341025 - 341025 - 341025 - 341025 - 341025 - 341025 - 341025 - 341025 - 341025 - 341025 - 341025 - 341025 - 341025 - 341025 - 341025 - 341026 - 4175 - 1420 - 4175 - 1420 - 4112 - 14513 - 34\%$	AND			
RangePoints250+thousand15200 - 249thousand10150 - 199thousand30 - 99thousand1Calculation: ADT x segment length (Applies only to coordinated segments of project) $80 \cdot 89\%$ 8Cost Benefit (Total \$/VMT) RangePoints: 10 $< 3$ 10 $3 - 5$ 96 - 889 - 11712 - 14615 - 17518 - 20421 - 23324 - 26227+1	Vahiela Miles Travalad (V/MT)		< 10	0
$250^{+}$ $200^{-} 249$ thousand15 15 15 $200^{-} 249$ thousand16 10 149 $150^{-} 199$ thousand17 $10^{-} 199^{-} 100^$		Dointo		
200 - 249       thousand       10         150 - 199       thousand       3         0 - 99       thousand       1         Calculation: ADT x segment length (Applies only to coordinated segments of project)       90% or above       10         Cost Benefit (Total \$/VMT)       80 - 89%       8 $3 - 5$ 9       6       6         6 - 8       9       9       5 or 59%       2 $3 - 5$ 9       6       60 - 69%       4 $3 - 5$ 9       6       8       70 - 79%       6         6 - 8       9       11       7       5         12 - 14       6       15       17       5         18 - 20       4       21 - 23       3       6         27 +       1       7       1       7         Project Characteristics       Max Points: 20       7       7         8 - 50       20       3       6       2         24 - 26       2       2       4       1       0          15       -24       5       5       5       1         15 - 24       5       5       1       1			AND	
ISD - 199       thousand       6         100 - 149       thousand       3         0 - 99       thousand       1         Calculation: ADT x segment length (Applies only to coordinated segments of project) $80^{\circ}$ 89%       8         Economic Effectiveness       Points: 10 $80^{\circ}$ 6.8       8 $3 - 5$ 9 $6 - 8$ 8 $9 - 11$ 7       2 $50^{\circ}$ 59%       2 $2 - 3$ 10 $3 - 5$ 9 $6 - 8$ 8 $9 - 11$ 7 $5$ $8 - 20$ $4$ $50^{\circ}$ 59% $2$ $2 - 14$ $6$ $6 - 8$ $8$ $9 - 11$ $7$ $7$ $12 - 14$ $6$ $2$ $2$ $7$ $7$ $7$ $12 - 14$ $6$ $2$ $2$ $4$ $1$ $0$ Project Characteristics       Max Points: 20 $7$ $7$ $5$ $5$ $7$ $10$ $4$ $8$ $2$ $4$ $1$ $0$ Project Characteristics       Max Points: 20 $7$ $7$ $7$ $5$ <		-	Percent of Main Corridor Signals Being	
Range       Points $0 - 99$ thousand       1 $2aculation: ADT x segment length       0 - 99 0 - 99 (Applies only to coordinated segments of project)       0 - 89\% 8 2conmic Effectiveness       Points: 10         Cast Benefit (Total $/VMT)       Points       0 - 59\% 4 3 - 5 9 6 - 8 8 9 - 13 7 5 9 6 - 8 9 6 - 8 8 9 - 11 7 5 12 - 14 6 10 21 - 23 3 4 21 - 23 3 6 27 + 26 2 20 7 + 26 2 20 3 - 5 - 50 20 3 - 44 10 45 - 50 20 3 - 44 10 15 - 24 5 5 - 14 2 0 - 4 1 10 15 - 24 5 5 0 - 4 1 10 15 - 24 5 $		-		
D - 99       thousand       1         Calculation: ADT x segment length (Applies only to coordinated segments of project)       90% or above       10         Economic Effectiveness Cost Benefit (Total \$/VMT) Range $3 - 5$ Points: 10         Calculation: ADT x segment length (Applies only to coordinated segments of project)       Points: 10         Cost Benefit (Total \$/VMT) Range 				Dointo
Calculation: ADT x segment length (Applies only to coordinated segments of project)       80 - 89%       8         Calculation: ADT x segment length (Applies only to coordinated segments of project)       9       9         Economic Effectiveness < 3		-		
Calculation: ADT x segment length (Applies only to coordinated segments of project)To - 79%6Economic EffectivenessPoints: 10Cost Benefit (Total \$/VMT) RangePoints: 10 $3 - 5$ 90 $4 - 3$ 10 $3 - 5$ 9 $6 - 8$ 8 $9 - 11$ 7 $12 - 14$ 6 $15 - 17$ 5 $18 - 20$ 4 $21 - 23$ 3 $24 - 26$ 2 $27 +$ 1Project CharacteristicsMax Points: 20Project Average Improvement Score RangePoints $\frac{45 - 50}{25 - 34}$ 10 $15 - 24$ 5 $5 - 14$ 2 $0 - 4$ 1 $7 - 79\%$ $6 - 8$ $9 - 11$ $7 - 79\%$ $7 - 79\%$ $6 - 8$ $9 - 11$ $7 - 79\%$ $7 - 70\%$ $7 - 70\%$	0 - 99 thousand	1		
(Applies only to coordinated segments of project) $(Applies only to coordinated segments of project)(Applies only to$				
$\begin{array}{c c c c c c c c c c c c c c c c c c c $	Calculation: ADT x segment length			
< 50% $< 50%$ $< 50%$ $< 50%$ $< 50%$ $< 50%$ $< 50%$ $< 50%$ $< 50%$ $< 50%$ $< 50%$ $< 50%$ $< 50%$ $< 50%$ $< 50%$ $< 50%$ $< 50%$ $< 50%$ $< 50%$ $< 50%$ $< 50%$ $< 50%$ $< 50%$ $< 50%$ $< 50%$ $< 50%$ $< 50%$ $< 50%$ $< 50%$ $< 50%$ $< 50%$ $< 50%$ $< 50%$ $< 50%$ $< 50%$ $< 50%$ $< 50%$ $< 50%$ $< 50%$ $< 50%$ $< 50%$ $< 50%$ $< 50%$ $< 50%$ $< 50%$ $< 50%$ $< 50%$ $< 50%$ $< 50%$ $< 50%$ $< 50%$ $< 50%$ $< 50%$ $< 50%$ $< 50%$ $< 50%$ $< 50%$ $< 50%$ $< 50%$ $< 50%$ $< 50%$ $< 50%$ $< 50%$ $< 50%$ $< 50%$ $< 50%$ $< 50%$ $< 50%$ $< 50%$ $< 50%$ $< 50%$ $< 50%$	(Applies only to coordinated segments of	project)	60 - 69%	
Economic EffectivenessPoints: 10Cost Benefit (Total \$/VMT)RangePoints $3 - 5$ 9 $6 - 8$ 8 $9 - 11$ 7 $12 - 14$ 6 $15 - 17$ 5 $18 - 20$ 4 $21 - 23$ 3 $24 - 26$ 2 $27 +$ 1Current Project StatusProject CharacteristicsMax Points: 20Project Average Improvement ScorePointsRangePoints $45 - 50$ 20 $35 - 44$ 15 $25 - 34$ 10 $15 - 24$ 5 $5 - 14$ 2 $0 - 4$ 1Current Project StatusPoints5Implementation within 12 months5Implementation within 12 months5Overall Match %Points: 5 $0 - 4$ 1 $0 - 4$ 1			50 - 59%	2
Cost Benefit (Total \$/VMT) RangeRangePoints $3 - 5$ 9 $6 - 8$ 8 $9 - 11$ 7 $12 - 14$ 6 $15 - 17$ 5 $18 - 20$ 4 $21 - 23$ 3 $24 - 26$ 2 $27 +$ 1 Project Characteristics Max Points: 20 Project Average Improvement Score Range Points $\frac{Range}{27 + 1}$ Project Average Improvement Score Range Points $5 - 14$ $0 - 4$ $11$ $27 - 34$ $15 - 24$ $5 - 14$ $0 - 4$ $15 - 24$ $5 - 14$ $0 - 4$ $1 - 4$ $20 - 4$ $1 - 4$ $1 - 4$ $1 - 4$ $1 - 4$ $2 - 34$ $1 - 4$ $2 - 34$ $1 - 4$ $2 - 34$ $1 - 4$ $2 - 34$ $2 - 34$ $1 - 4$ $2 - 34$ $2 - 34$ $2 - 34$ $3 - 44$ $2 - 25$ $5 - 14$ $2 - 24$ $5 - 14$ $2 - 24$ $5 - 14$ $2 - 24$ $5 - 14$ $2 - 25$ $5 - 14$ $2 - 25$ $2 - 28\%$ $3 - 44$ $3 - 39\%$ $3 - 34$ $3 - 44$ $3 - 39\%$ $3 - 30 - 34\%$ $3 - 30 - 34\%$ $3 - 30 - 34\%$ $3 - 30 - 34\%$ $3 - 30 - 34\%$ $3 - 30 - 34\%$ $3 - 39\%$ <td></td> <td>Delates 10</td> <td>&lt; 50%</td> <td>0</td>		Delates 10	< 50%	0
RangePoints $< 3$ 10 $3-5$ 9 $6-8$ 8 $9-11$ 7 $12-14$ 6 $15-17$ 5 $18-20$ 4 $21-23$ 3 $24-26$ 2 $27+$ 1		Points: 10		
< 3       10 $3 - 5$ 9 $6 - 8$ 8 $9 - 11$ 7 $12 - 14$ 6 $15 - 17$ 5 $18 - 20$ 4 $21 - 23$ 3 $24 - 26$ 2 $27 +$ 1         Project Characteristics       Max Points: 20         Project Average Improvement Score       Points         Range       Points $45 - 50$ 20 $35 - 44$ 15 $25 - 34$ 10 $15 - 24$ 5 $5 - 14$ 2 $0 - 4$ 1         Verail Match %       Points: 5 $5 - 39%$ 3 $0 - 4$ 1         Verail Match %         Overail Match %         Solution of the second s		Deinte	Calculation: Number of signals in project	t divided by tota
$\begin{array}{c ccccccccccccccccccccccccccccccccccc$			signals in full corridor length.	
6-8       8 $9-11$ 7 $12-14$ 6 $15-17$ 5 $18-20$ 4 $21-23$ 3 $24-26$ 2 $27+$ 1         Project Characteristics       Max Points: 20         Project Average Improvement Score       Points         Range       Points $45-50$ 20 $35-44$ 15 $15-24$ 5 $5-14$ 2 $0-4$ 1 $0-4$ 1 $0-4$ 1 $0-4$ 1 $5-14$ 2 $0-4$ 1 $15-24$ 5 $5-14$ 2 $0-4$ 1 $20-4$ 1 $50+%$ 5 $50+%$ 9 $0-4$ 1 $20-4$ 1 $20-4$ 1 $20-4$ 1 $20-4$ 1 $20-4$ 1 $20-4$ 1			5	
9 - 11       7         12 - 14       6         15 - 17       5         18 - 20       4         21 - 23       3         24 - 26       2         27+       1         Project Characteristics       Max Points: 20         Project Average Improvement Score       Points         Range       Points $45 - 50$ 20 $35 - 44$ 15 $25 - 34$ 10 $15 - 24$ 5 $5 - 14$ 2 $0 - 4$ 1         Funding Match       Points: 5         Overall Match %       Point $50 - 39\%$ 3 $0 - 4$ 1				
$\begin{array}{c ccccccccccccccccccccccccccccccccccc$			Number of Jurisdictions	Points: 10
15 - 17       5       Range       Points         18 - 20       4       3       6         21 - 23       3       6       2         24 - 26       2       4       1         Project Characteristics       Max Points: 20       6       2         Project Average Improvement Score       Points       6       2         A5 - 50       20       1       0         35 - 44       15       5       10       1         15 - 24       5       5       5       5         5 - 14       2       1       0         0 - 4       1       1       1       5         Funding Match       Points         5 - 14       2       2       1       12         0 - 4       1       1       5       1       1         Funding Match       Points       5         0 - 4       1       5       1       1         0 - 4       1       2       1       1       5         10       2       2       1       5       1         0 - 4       1       2       1       1       1	9 – 11	7	Number of Sunsaletions	10111031 10
15 - 17       5 $18 - 20$ 4 $21 - 23$ 3 $24 - 26$ 2 $27 +$ 1         Project Characteristics       Max Points: 20         Project Average Improvement Score       Points         Range       Points $45 - 50$ 20 $35 - 44$ 15 $25 - 34$ 10 $15 - 24$ 5 $5 - 14$ 2 $0 - 4$ 1         Verall Match %         Overall Match %         Overall Match %         Overall Match % $50 + %$ 3 $50 + %$ 3 $30 - 34%$ 2 $25 - 29%$ 1		6	Total Number of Involved Jurisdictions	
$\begin{array}{c ccccccccccccccccccccccccccccccccccc$	15 - 17	5		
$\begin{array}{c ccccccccccccccccccccccccccccccccccc$	18 – 20	4		
$\begin{array}{c ccccccccccccccccccccccccccccccccccc$	21 – 23	3		
$\begin{array}{c c c c c c c c c c c c c c c c c c c $	24 – 26	2		
Project CharacteristicsMax Points: 20Project Average Improvement Score RangePoints45 - 502035 - 441525 - 341015 - 2455 - 1420 - 4111Funding 75% of previous project5 - 1420 - 41Funding MatchPoints: 51010101110111011 <td>27+</td> <td>1</td> <td></td> <td></td>	27+	1		
Project CharacteristicsMax Points: 20Project Average Improvement ScorePoints $asnge$ Points $45 - 50$ 20 $35 - 44$ 15 $25 - 34$ 10 $15 - 24$ 5 $5 - 14$ 2 $0 - 4$ 1Funding MatchPoints: 5Overall Match %Points: 5 $0 - 4$ 3 $0 - 4$ 1				
Project Average Improvement Score RangeRangePoints $45 - 50$ 20 $35 - 44$ 15 $25 - 34$ 10 $15 - 24$ 5 $5 - 14$ 2 $0 - 4$ 1Funding MatchPoints: 5Overall Match %Points: 5 $0 - 4$			1	0
Range         Points           45 - 50         20           35 - 44         15           25 - 34         10           15 - 24         5           5 - 14         2           0 - 4         1           Funding 75% of previous project           0 - 4         1           Funding Match           Points: 10           Overall Match %           Points: 5           0/-4           1           Overall Match %           Point           50+%         3           30 - 34%         2           25 - 29%         1	Project Characteristics	1ax Points: 20		
35 - 44       15       Project Status       Point         25 - 34       10       Re-timing 75% of previous project       5         15 - 24       5       Timing 75% of new eligible project       5         5 - 14       2       Implementation within 12 months       5         0 - 4       1       Funding Match       Points: 5         Overall Match %         0 - 49%       3         30 - 34%       2       2         25 - 29%       1	Range	Points	Current Project Status	Points: 10
35 - 44     13       25 - 34     10       15 - 24     5       5 - 14     2       0 - 4     1       Funding Match       Point: 5       0 - 4     1       Overall Match %       0 - 4     35 - 39%       30 - 34%     2       25 - 29%     1		-	Project Status	Point
$ \begin{array}{cccccccccccccccccccccccccccccccccccc$		-		
5 - 14       2       Implementation within 12 months       5         0 - 4       1       Funding Match       Points: 5         Overall Match %       Point         50+%       5         40 - 49%       4         35 - 39%       3         30 - 34%       2         25 - 29%       1	25 – 34	10	Re-timing 75% of previous project	
0 - 4         1         Funding Match         Points: 5           Overall Match %         Point           50+%         5           40 - 49%         4           35 - 39%         3           30 - 34%         2           25 - 29%         1	15 – 24		i iming 75% of new eligible project	5
Overall Match %         Point           50+%         5           40 - 49%         4           35 - 39%         3           30 - 34%         2           25 - 29%         1			Implementation within 12 months	5
50+%       5         40 - 49%       4         35 - 39%       3         30 - 34%       2         25 - 29%       1			Funding Match	Points: 5
50+%       5         40 - 49%       4         35 - 39%       3         30 - 34%       2         25 - 29%       1			Overall Match %	Point
40 - 49%       4         35 - 39%       3         30 - 34%       2         25 - 29%       1				
35 - 39%       3         30 - 34%       2         25 - 29%       1				
30 - 34% 2 25 - 29% 1				
25 - 29% 1				
~ 25%				
< 23 70 0			< 25%	0

#### 2024 Call for Projects

As of 5/13/2024



#### Minimum Eligibility Requirements

All local agencies may participate in the RTSSP. Caltrans facilities are eligible for the RTSSP, but Caltrans cannot act as the lead agency. Local agencies will be required to provide a minimum of 20 percent (20%) matching funds for eligible projects (see definition of matching funds below).

The goal of the RTSSP is to provide regional signal synchronization that crosses jurisdictional, geographical, or physical boundaries. To be eligible for RTSSP funding, a project must meet the following requirements:

- 1. Be on a street segment that is part of the signal synchronization network, or the MPAH. The project must be consistent with Local Signal Synchronization Plans and support the Regional Traffic Signal Synchronization Master Plan goals.
- 2. Be multi-jurisdictional, have documented support from all participating local agencies (cities, County, or Caltrans) and a minimum of 20 signals.

or

Be multi-jurisdictional, have documented support from all participating local agencies (cities, County, or Caltrans) and a minimum distance of five miles.

or

Include at minimum three local agencies, have documented support from all participating local agencies (cities, County, or Caltrans), and have a minimum intersection density of four intersections per mile with a minimum of eight signals.

or

Include the full length of the signal synchronization network corridor, or MPAH corridor.

# **Matching Funds**

Local agencies along the corridor are required to provide a minimum local match funding of 20 percent (20%) for each phase of the project. As prescribed by the M2 Ordinance, this includes local sources, M2 Fair Share, and other public or private sources (herein referred to as a "cash match"). Projects can designate local matching funds as cash match, in-kind match provided by local agency staff and equipment, or a combination of both.

"In-kind match" is defined as those actions that local agencies will do in support of the project including staffing commitment and/or new eligible signal system investment related to improved signal synchronization. Examples of staffing commitment include, but are not limited to, implementation of intersection or system timing parameters, review of timing documentation, meeting participation, conducting or assisting in before/after



studies, and other similar efforts that directly enhance the signal synchronization project. Please note, any over-match commitment is subject to the same audit and requirements as in-kind match.

Administrative staff time for documentation of in-kind services is ineligible. Staff time charged to a project is limited to the caps as described in these guidelines. Allowable signal system investment would be improvements that are "eligible activities" per the funding guidelines, which can be shown to improve signal synchronization and would not include any prior investments made by the agency. For OCTA-led projects, match for equipment shall be in cash except when an agency elects to purchase equipment per the application. Project match beyond 20 percent (20%) is limited to cash match only.

In-kind match must be defined for each local agency as part of the supplemental application. In-kind match must be identified as staffing commitment and/or new signal system investment. The supplemental application template will include a section to input in-kind match type as well as additional data related to the match:

- Staffing commitment
  - Staff position
  - Number of hours
  - Hourly (fully burdened) rate
  - Total cost
- New signal system investment (limited to eligible activities)
  - Cost of any signal system investment
  - Benefit to project

For OCTA-led projects, O&M activities will be permitted in-kind match only for local agency oversight functions. Contract activities will require cash match. Local agency contributions identified as cash match in the application cannot be converted into in-kind match.

OCTA staff will review in detail the presented cash and in-kind match by local agency for reasonableness.

Additionally, for projects designating OCTA as lead agency, a consultant traffic engineering firm may be contracted to provide staff and services to implement the project. Therefore, in-kind match designated as staffing commitment under an OCTA-led agency option shall be limited. The following will be used as a guide for staffing commitment, when the local agency develops the application:

- <u>Primary Implementation (PI)</u> (12 months)
  - Project Administration Each local agency traffic engineer or equivalent participates in approximately 10-15 hours per month of project administration (meetings, review of reports, minutes, and other administration).



- Signal Synchronization Timing Each local agency traffic engineer or equivalent reviews consultant developed draft and final timing plans for intersections within the local agency, approximately 2-4 hours per local agency intersection.
- Before and After Study Each local agency traffic engineer or equivalent reviews consultant developed draft and final project Before and After Study, approximately 2-5 hours per local agency.
- Engineering design/review Each local agency traffic engineer or equivalent reviews consultant developed engineer design within the local agency, approximately 2-4 hours per affected local agency intersection.
- System integration Each local agency traffic engineer or equivalent provides support for this function (hours vary depending on improvements).
- Construction management Each local agency traffic engineer or equivalent provides construction management support including inspection (hours vary depending on improvements).
- <u>Ongoing O&M</u> (24 months) Each local agency traffic engineer or equivalent participates in continued project level meetings of 2-5 hours per local agency per month to review consultant traffic engineering progress. In addition, each local agency traffic engineer or equivalent reviews consultant developed draft and O&M Report.

For projects designating a local agency as lead, the above may be used as a guide with additional local match related to implementation, development, design, monitoring and other costs that the local agency may choose to include as local match. For instance, O&M may be performed by in-house staff and be calculated using a different formula (e.g., 2-5 hours per local agency signal for 24 months).

Participating agencies pledging in-kind services shall be responsible for keeping track of said hours and/or improvements. In-kind services are part of the total project cost. As indicated in the Precepts, "Construction Engineering, Construction Management, Material Testing, Engineering Support, and/or Project Management construction support shall not exceed 15-20 percent (1520%) of the total eligible project cost" M2 grant, subject to the match requirement. For OCTA-led projects, an in-kind services match report will be requested throughout the project to ensure agencies meet their promised in-kind match. All submissions shall include backup documentation, such as accounting/payroll detailed summaries, third-party invoices (consultant, contractor, and equipment) and are subject to Audit.

# **Project Cancellation**

If a local agency decides to cancel a project, for whatever reason, the agency shall notify OCTA as soon as possible. Projects deemed infeasible shall bring that phase to a logical



conclusion, file a final report, and cancel remaining phases so that remaining funds can be reprogrammed without penalty.

Cancelled projects will be eligible for re-application upon resolution of issues that led to original project termination.

If a lead agency decides to cancel a project before completion of the entire project, for whatever reason, the agency shall notify OCTA as soon as possible. It is the responsibility of the project lead agency to repay OCTA for any funds received.

#### **Project Extensions**

Local agencies are provided <u>at least</u> 36 months to expend the funds from the date of encumbrance. Agencies can request timely-use of funds extensions through the SAR in accordance with the CTFP guidelines. Local agencies should issue a separate NTP when combining contracts for both the PI and O&M phases. NTP requirement should be identified in the initial contract/agreement to avoid obligation of both phases at the same time. If this procedure is followed by the local agency the NTP date will be considered the date of encumbrance for the O&M phase.

#### Audits

All M2 payments are subject to audit. Local agencies must follow established accounting requirements and applicable laws regarding the use of public funds. Failure to submit to an audit in a timely manner may result in loss of future funding. Misuse or misrepresentation of M2 funding will require remediation which may include repayment, reduction in overall grant, and/or other sanctions to be determined. Audits shall be conducted by OCTA Internal Audit Department or other authorized agent either through the normal annual process or on a schedule to be determined by the Board.

# Data Compatibility

All count data, including average daily traffic (ADT) and intersection turning movement (ITM), collected as part of any funded project shall be provided to OCTA in Microsoft Excel format. Any data files containing numeric intersection or node identifiers shall use the same node identification (ID) numbers as is stored and maintained by OCTA. OCTA will provide a listing of intersections and corresponding unique node ID numbers upon request. Each count data filename shall describe the year the counts were collected, agency, type of count file, intersection name, and OCTA node ID number. As an example, a turning movement count file recently collected for the intersection of Harbor Boulevard and Wilson Street in the City of Costa Mesa would be given the filename 2020\_CostaMesa\_ITM\_Harbor-Wilson\_4534.xls.

All traffic signal synchronization data collected and compiled as part of any funded project for both existing (before) and final optimized (after) conditions shall be provided to OCTA

#### 2024 Call for Projects

As of 5/13/2024



in Synchro version 10 or later format. This data shall include validated network layout, node, link, lane, volume, timing, and phase data for all coordinated times. The nodes for these files shall also correspond to the OCTA node ID numbers.

#### **Project Summary Information**

For each application that is recommended for funding, the agency shall submit a PowerPoint presentation summarizing the pertinent project information for TAC review and discussion purposes. The presentation shall be no more than three (3) slides and should contain, at a minimum, a project description, project benefits, location map, and cost estimate. **OCTA staff will request the PowerPoint file when/if a project is recommended for funding.** 

**Comprehensive Transportation Funding Programs** 



#### Exhibit 8-1

#### **Project P – Regional Traffic Signal Synchronization Program Application Checklist**

DTCCD	Project P Application Checklist	Page
K133P	Online Application – submitted through OCFundTracker	
a.	Transportation Significance	
b.	Economic Effectiveness	
с.	Project Characteristics	
d.		
e.		Online
f.	Current Project Status	
g.	Funding Over-Match	
ĥ.	Cabinet photos, equipment specifications, as-built drawings, cabinet drawings, etc.	
Sectio	n 1: Key Technical Information	
a.		
b.	Project Limits	
с.		
d.		
e.		
f.	Lead Agency	
g.	Designation of the corridor to synchronize	
ĥ.	Project start and end date	
i.	Previous funding	
j.	Contact Information	
k.		
I.	Offset signalized intersections that are part of the project	
	Project Map Depicting the Project Limits	
C+	- 2. Designed Cignificance	
	n 2: Regional Significance n 3: Acknowledgement of Required Tasks	
	n 4: Funding Needs/Costs for Proposed Project by Task	
	Summary of Project Cost	
a.		
	Summary of Cost by Agency	
b.	Summary of Cost by Agency Summary of Intersection Improvement Costs	
b. c.	Summary of Intersection Improvement Costs	
b. c. <b>Sectio</b>		
b. c. Sectio Sectio	Summary of Intersection Improvement Costs n 5: Detailed Local Match Commitment	
b. c. Sectio Sectio a.	Summary of Intersection Improvement Costs n 5: Detailed Local Match Commitment n 6: Project Schedule for the 3 Year Grant Period by Task	
b. c. <b>Sectio</b> Sectio a. b.	Summary of Intersection Improvement Costs n 5: Detailed Local Match Commitment n 6: Project Schedule for the 3 Year Grant Period by Task Project State and End Dates Project Schedule by Task	
b. c. Sectio Sectio a. b. Appen	Summary of Intersection Improvement Costs n 5: Detailed Local Match Commitment n 6: Project Schedule for the 3 Year Grant Period by Task Project State and End Dates Project Schedule by Task	
b. c. Sectio Sectio a. b. Appen a.	Summary of Intersection Improvement Costs  n 5: Detailed Local Match Commitment n 6: Project Schedule for the 3 Year Grant Period by Task Project State and End Dates Project Schedule by Task  dices	
b. c. Sectio Sectio a. b. Appen a. b.	Summary of Intersection Improvement Costs  n 5: Detailed Local Match Commitment n 6: Project Schedule for the 3 Year Grant Period by Task Project State and End Dates Project Schedule by Task  dices Calculations and Estimated Points	
b. c. Sectio a. b. Appen a. b. c.	Summary of Intersection Improvement Costs	



#### Exhibit 8-2

#### Sample Resolution for Orange County Regional Traffic Signal Synchronization Program Projects

A resolution of the \_\_\_\_\_ City Council approving the submittal of \_\_\_\_\_ improvement project(s) to the Orange County Transportation Authority for funding under the competitive Measure M2 Regional Traffic Signal Synchronization Program.

THE CITY COUNCIL OF THE CITY OF \_\_\_\_\_\_ HEREBY RESOLVES, DETERMINES, AND ORDERS AS FOLLOWS THAT:

- a) WHEREAS, the Measure M2 Regional Traffic Signal Synchronization Program targets over 2,000 signalized intersections across Orange County to maintain traffic signal synchronization, improve traffic flow, and reduce congestion across jurisdictions; and
- b) WHEREAS, the City of \_\_\_\_\_ has been declared by the Orange County Transportation Authority to meet the eligibility requirements to receive revenues as part of Measure M2;
  - c) WHEREAS, the CITY must include all projects funded by Net Revenues in the seven-year Capital Improvement Program as part of the Renewed Measure M Ordinance eligibility requirement.
- d) WHEREAS, the CITY authorizes a formal amendment to the seven-year Capital Improvement Program to add projects approved for funding upon approval from the Orange County Transportation Authority Board of Directors, if necessary.
- e) WHEREAS, the City of \_\_\_\_\_ has currently adopted a Local Signal Synchronization Plan consistent with the Regional Traffic Signal Synchronization Master Plan as a key component of local agencies' efforts to synchronizing traffic signals across local agencies' boundaries; and
  - f) WHEREAS, the City of \_\_\_\_\_\_ will provide matching funds for each project as required by the Comprehensive Transportation Funding Programs Procedures Manual; and
- g) WHEREAS, the City of \_\_\_\_\_\_ will not use Renewed Measure M funds to supplant Developer Fees or other commitments; and
- h) WHEREAS, the City of \_\_\_\_\_\_ desires to implement multi-jurisdictional signal synchronization listed below; and

#### NOW, THEREFORE, BE IT RESOLVED THAT:

The City Council of the City of \_\_\_\_\_\_\_ hereby requests the Orange County Transportation Authority allocate funds in the amounts specified in the City's application to said City from the Regional Traffic Signal Synchronization Program. Said funds, if approved, shall be matched by funds from said City as required and shall be used as supplemental funding to aid the City in signal synchronization along the following street(s):

\*Required language a-h

#### 2024 Call for Projects

As of 5/13/2024



# **Chapter 9 – Reimbursements and Reporting**

#### **Procedures for Receiving Funds**

An implementing agency must encumber funds OCTA awards to a project phase within the fiscal year the grant is programmed (July 1-June 30). Prior to the encumbrance of funds, an agency must have a fully executed letter agreement with OCTA. An agency encumbers funds by awarding a contract, completing the appraisal or issuing an offer letter for one parcel of right-of-way, or by providing expense reports with supporting documentation to prove an agency's workforce costs (provided that the agency intends to complete the phase with agency staff). OCTA shall consider the primary contract(s) or the contract with the largest dollar amount, associated with the phase's tasks, when an agency uses a contract to show encumbrance of CTFP funds. Once an agency encumbers CTFP funds for a phase, it can begin the process for receiving payment of the funds.<sup>10</sup>

OCTA will release funds through two payments. The initial payment will provide up to 75 percent (75%) of the <u>CTFP grant share of the</u> contract award or <u>grant programmed</u> amount, whichever is less. OCTA will disburse the final payment, 25 percent (25%) of eligible funds, after it approves the final report (See Precept 34).

For situations where a grant exceeds \$2 million, the final report retention shall be capped at \$500,000 per project phase but shall in no case be less than 10 percent (10%) of the grant for that phase. Should the 75/25 payment distribution ratio result in a final payment retention that exceeds \$500,000, the payment percentages will be adjusted to meet the \$500,000 cap until the 10 percent (10%) threshold is reached (See Precept 35).

Agencies shall submit payment requests to OCTA in a timely fashion. The M2 Ordinance requires the submittal of a final report within 180 days of the project phase completion date (See M2 Ordinance/definitions/Precept 36). Failure to submit a final report within the 180-day time frame will result in an agency being found ineligible to receive net revenues. Per the M2 Ordinance, no provision for extension is allowed. The term "project phase completion" refers to the date that the local agency has paid the final contractor/consultant invoice (including retention) for work performed and any pending litigation has been adjudicated for the engineering phase or for the ROW phase, and all liens/claims have been settled for the construction phase.

OCTA will provide a separate CTFP payment supplement that includes sample forms and instructions for payment submittals and can be downloaded from the OCFundtracker

<sup>&</sup>lt;sup>10</sup> Funds from state and federal sources funds will undertake a separate process. Local agencies must contact Caltrans local assistance for reimbursement.



database. Payment submittals are described in this chapter and must be submitted through OCTA's online database, OCFundtracker: <u>http://ocfundtracker.octa.net</u>. Detailed instructions for OCFundtracker are available online at the previously mentioned website. Staff is also available to assist agencies with this process. Agencies must upload appropriate backup documentation to the database. OCTA may request hardcopy payment requests.

#### Availability of Funds

The funds granted by OCTA for each phase will be available on July 1, the first day of the fiscal year in which the funds are programmed and upon implementation of the letter agreement for the specific project.

#### **Cancellation of Project**

If a local agency decides to cancel a project, for whatever reason, the agency shall notify OCTA as soon as possible. Projects deemed infeasible during the planning phase shall bring that phase to a logical conclusion, file a final report, and cancel remaining phases so that remaining funds can be reprogrammed without penalty. ROW funding received for property acquisition prior to cancellation shall be repaid upon cancellation, regardless of whether property has been purchased or not. Construction funding received prior to cancellation shall be repaid upon cancellation.

Cancelled projects will be eligible for re-application upon resolution of issues that led to original project termination.



# **Project O - Regional Capacity Program Initial Payment**

#### **Payment Requests**

An agency shall use the report and checklist provided in the CTFP Payment Supplement (see <u>https://ocfundtracker.octa.net/report\_payment\_excel.asp</u>) in order to determine the reporting and documentation requirements for initial payment requests. Payment requirements are located in the Guidelines. Staff may request additional documentation that is not listed on the checklist prior to approving the request.

The <u>checklists and</u> interactive electronic versions of all payment forms can be downloaded via OCFundtracker at <u>http://ocfundtracker.octa.net</u>.

OCTA usually releases funds through two payments. The initial payment will constitute 75 percent (75%) of the eligible contract award or allocation amount, whichever is less. In addition to the bid abstract, OCTA will require local agencies to submit appropriate backup documentation for all project phases to support the initial payment request. OCTA will release the final payment of remaining balance, usually the final 25 percent (25%) of CTFP grant funds, when the project is complete and OCTA accepts the final report. The balance is determined based on final costs for CTFP eligible program expenditures. Prior to submitting the report, review the program specific section in these guidelines that addresses the final report process.

OCTA will reimburse costs associated with the Measure M informational signs (fabrication, installation, and removal) and do not count against a project's grant. Measure M informational "Funded By" sign removal costs should be requested in the Final Report.

Prior to submitting an initial payment request, a local agency may request a meeting with OCTA staff to determine eligible/ineligible items prior to requesting reimbursement.

Below is additional information regarding the documentation requirements of initial payment requests:

1. Invoice – For initial payments, an agency shall invoice for 75 percent (75%) of the <u>CTFP grant share of the primary</u> contract(s) amount or <u>grant\_programmed</u> amount, whichever is less. For situations where a grant exceeds \$2 million, the final report retention shall be capped at \$500,000 per project phase but shall in no case be less than 10 percent (10%) of the grant for that phase. Should the 75/25 payment distribution ratio result in a final payment retention that exceeds \$500,000, the payment percentages will be adjusted to meet the \$500,000 cap until the 10 percent (10%) threshold is reached (See Precept 35). Agencies seeking initial payment for the planning, environmental and preliminary engineering work performed by local agency forces, must submit payroll records and City Council budget allocation with the initial payment request. The payroll records should identify the project name, date of expenditures, amount, and employee position. It is recommended that a unique



project key be created for each project and all project charges be billed under that job code. OCTA staff can provide a sample of acceptable form of payroll report upon local agency request.

- Project Certification Letter The public works director, or appropriate equivalent, shall submit a certification letter, with applicable statements, using the Project Certification Form 10-2. This will include the certification that the project being reimbursed has met the signage requirements laid out in Precept 21.
- 3. Documentation of the Contract Award The agency shall submit a minute order, agency resolution, or other council/board action showing award of the contract and the contract amount. After contract award, the agency shall submit the project name, contractor/consultant company name, and project scope including bid/task list, for each contract. The city clerk, clerk of the board, or appropriate equivalent shall certify minutes. Agencies that use on-call consultants shall submit a purchase order or Notice to Proceed (NTP) that includes the project-specific scope of work for the contractor.
- 4. Revised Cost Estimate The agency shall use the format provided in the Revised Costs Estimate Form 10-3.
- 5. Work Schedule OCTA prefers a complete project schedule, but an agency may provide as little as the expected start and completion dates for preliminary engineering, final engineering, right-of-way, and construction phases on the Engineering & Construction Phase Initial Report Form 10-1A.
- 6. ROW Documents Each parcel shall include an appraiser's report, written offer letter, plat map, and legal description legal description with map, square footage of parcel(s), plat map (where applicable), and parcel map (where applicable). Agencies may submit, equivalent documentation for OCTA's consideration on a case-by-case basis. Agencies attempting to acquire five or more parcels for a project shall include a parcel location map. Initial payments for ROW will be considered after submittal of documentation of an issuance of an offer. ROW agreement with the property owners and/or upon City Council Resolution initiating a property acquisition in accordance with the Code of Civil Procedure per §1230.010, et. seq.
- Plans, Specifications, & Estimate (PS&E) Certification Agencies shall submit a PS&E certification using the PS&E Certification Form 10-4. The agency engineer shall certify that the local agency properly prepared and approved plans and specifications in accordance with authorized procedures and adopted standards, followed approved scope of work, and incorporated materials report.
- 8. Layout Plans An agency shall not submit layout plans that print on paper larger than 11 inches by 17 inches.



- 9. Documentation of Decision to Use Local Agency Forces For all project phases, for any work performed by local agency forces in lieu of a primary contract, local agency must document that local agency forces could perform the work more cost effectively or timely than a contractor; and documentation of this decision can be supplied in case of audit.
- 10. Documentation Supporting Local Agency Liability for Utility Relocation Costs Local agency liability can be supported by the documentation of property rights, franchise rights/agreements, state and local statutes/ordinances, permits, or a finding by the local agency's counsel.

#### Reimbursement

OCTA shall not reimburse for a project prior to the beginning of the fiscal year of the grant. If an agency receives an advancement and begins work prior to the start of the fiscal year of the grant, the agency may request an initial payment against the grant. If an agency receives an advancement and completes a project prior to the start of the fiscal year of the grant, OCTA shall disburse the grant in a single payment. OCTA must accept the final report prior to issuing a payment.

#### **Calculation of Payment**

Once an agency encumbers Measure M funds, the agency may request a maximum of 75 percent (75%) of the <u>CTFP share of the</u> contract award amount or <del>programmed grant</del> amount, whichever is less. For situations where a grant exceeds \$2 million, (See Precept 36). An example of calculating the initial funding request for a standard 75/25 payment is described below.

#### Example:

<u>Example:</u>	CTFP Grant Allocation	OCTA Match Rate	Local Agency Match Rate	
	\$200,000	80%	20%	
	Step 1 Eligible Expenses x OG \$ 225,000.00 X	CTA Match Rate = Pro ( 80% =	duct <u>\$ 180,000.00</u>	
	Step 2 Check if Product is gre CTFP Allocation Amo		<u>\$200,000</u>	
	Step 3Use the lower of the Product or AllocationIn this case the \$180,000 amount is less			
2024 Call for Pr		1,000 amount by <b>75%</b> (Ir	nitial Payment Percentage	
	\$180,000 X	( 75% =	\$135,000,00	



# **Project O - Regional Capacity Program Final Report and Payment Process**

The remaining CTFP funds are reimbursed to the lead agency following completion of the final reporting process. This final payment is calculated by considering the grant allocation amount, the minimum local agency match rate, how much has been previously reimbursed as part of the initial payment, and the total eligible costs that can be applied to the grant (see program specific eligibility sections). M2 funds are applied proportionally to all eligible project expenses. Prior to submitting the Final Report, review the following section which includes items important to the final reporting process. The CTFP Payment Supplement provides additional instructions and sample forms to complete payment requests. Payment requirements are located in this chapter.

#### Project Cost Changes

If the contract price is lower than the amount programmed, and the agency requested additional items and/or change orders during construction/study, OCTA may approve the additional costs during the review of the final report. OCTA will review these reports to:

- 1. Determine that the agency submitted proper justification for the change order(s)
- 2. Determine if the items are eligible for reimbursement
- 3. Confirm that expenses are within the project's original scope of work
- 4. The lead agency should provide information supporting the need for the change orders in the final report. Changes in project limits for construction projects are not eligible for reimbursement.

#### **Final Payment Documentation Requirements**

The items listed below are to be submitted to complete the final reporting process.

- Invoice For final payments, an agency shall invoice for the remaining balance of the OCTA share of eligible costs contract amount or up to the grant programmed amount, whichever is less. Final payment request invoices shall normally be approximately 25 percent (25%) of the eligible funds. Interest earned by an agency for initial payments received shall be applied to and deducted from the final payment balance amount.
- Project Certification Letter The public works director, or appropriate equivalent, shall submit a certification letter, with applicable statements, using the Project Certification Form 10-2. This will include the certification that the project being reimbursed has meet the signage requirements laid out in Precept 21.
- 3. Documentation of the Contract Award The agency shall submit a minute order, agency resolution, or other council/board action showing award of the contract and the contract amount. After contract award, the agency shall submit the project name,



contractor/consultant company name, and project scope including bid/task list, for each contract. The city clerk, clerk of the board, or appropriate equivalent shall certify minutes. Agencies that use on-call consultants <u>shall-would need to</u> submit a purchase order<u>or NTP</u> that includes the scope of work for the contractor.

- 4. PS&E Certification Agencies shall submit a PS&E certification using the PS&E Certification Form 10-4. The agency engineer shall certify that the local agency properly prepared and approved plans and specifications in accordance with authorized procedures and adopted standards, followed approved scope of work, and incorporated materials report.
- 5. Final Report Form The local agency shall prepare a final report form using the Engineering & Construction Phase Final Report Form 10-5A.
- 6. Division of Costs Supportive material shall equal the <u>D</u>ivision of <u>Costs Form 10-6</u> totals that are located in the final report form.
- 7. OCTA shall reimburse general lump sum pay items, appraisal cost, <u>and design\_</u>, and <u>construction engineering in the same ratio as the total ROW acquisition or construction costs. For instances</u>

Where ineligible costs are twenty percent (20%) or greater of the overall project cost, indicating considerable work outside of the goal and purpose of Project O, shared project costs that cannot be directly attributed to the eligible or ineligible work, will be prorated based on the share of the project that is eligible compared to ineligible.

- 7.8. Proof of Project Payment The required documentation that will be submitted includes approved contract invoices and may also include, but is not limited to, supportive material for agency work forces, equipment, material, and corresponding proof of payment. Additional records are required to be maintained as outlined in the Audit (Chapter 10).
- 8.9. Layout Plans An agency shall not submit layout plans that print on paper larger than 11 inches by 17 inches (where applicable). Agencies shall submit the most recently updated final design plans or "as-built" plans.
- 9.10. Documentation of Decision to Use Local Agency Forces or Agency Work Force For all project phases, for any work performed by local agency forces or agency work force in lieu of a primary contract for that phase, local agency must document that local agency forces could perform the work more cost effectively or, more timely than a contractor or provide other appropriate justification. Documentation of this decision can be supplied in case of would also be required for audit.



- <u>10.11.</u> Documentation Supporting Local Agency Liability for Utility Relocation Costs

   Local agency liability can be supported by the documentation of property rights, franchise rights/agreements, state and local statutes/ordinances, permits, or a finding by the local agency's counsel.
- 11.12. ROW Documents Each parcel shall include an appraiser's report, written offer letter, plat map, and legal description legal description with map, square footage of parcel(s), plat map (where applicable), and parcel map (where applicable). Agencies may submit equivalent documentation for OCTA's considerations on a case-by-case basis. Agencies attempting to acquire five or more parcels for a project shall include a parcel location map.
- <u>12.13.</u> Summary of ROW Acquisition Agencies shall submit a summary of ROW acquisition as described in the Summary of ROW acquisition Form 10-5B.
- **13.14.** Notice of Completion An agency shall submit The Notice of Completion form to certify the phase completion date (Form 10-7). See Definition 22 for phase completion date.
- 14.15. Before and After Project Photos (<u>implementation and construction phases</u> where applicable) – photographs showing the project before and after the improvements. <u>Photographs should be high quality resolution images in JPEG or PNG</u> <u>file formats.</u>

Electronic copies of all payment forms can be downloaded from OCFundtracker.

# Timely Final Reports

OCTA will work with local agencies to ensure the timeliness of final reports by utilizing the following procedures:

- 1. Local agencies to <u>should</u> notify OCTA of the project phase completion date within 30 days of completion.
- 2. Local agencies to file a final report within 180 days of project phase completion date.
- 3. OCTA to issue a notification to the project manager, public works directors or TAC representative(s) 90 days after the project completion date, as reported in OCFundtracker, to remind local agencies that the final report is due in 90 days. OCTA staff will provide guidance to assist in preparation of the final report.
- 4. OCTA to may issue a final notice letter to the project manager, public works directors or TAC representative(s) with a copy to the agency's management and finance director if OCTA does not receive the final report within 180 days of the project completion date. The final notice letter will inform the local agencies that if OCTA does not receive a response to the final notice letter and the final report within 180



days, then the funds will be unencumbered and OCTA shall request that the agency return disbursed funds, plus interest.

5. OCTA to issue the final payment to local agencies within 60 days of receiving the complete final report and all supporting documentation.

#### Failure to Submit Final Report

Agencies who fail to submit a Final Report will be required to repay applicable M2 funds received for the project in a manner consistent with the Master Funding Agreement and/or will be found ineligible to receive M2 Net Revenues.

#### **Excess Right-of-Way**

Agencies that use Net Revenues (through CTFP or LFS programs) to acquire project ROW shall dispose of land deemed in excess of the proposed transportation use. Excess land sold by the lead agency will be disposed of in accordance with the process established in Government Code, Article 8, Surplus Land, Section 54220-54232, etc. Seq. and the ROW acquisition/disposal plan submitted as part of the application process. The agency shall return proceeds from the sale to OCTA. OCTA shall return the funds to the program of origin for future use.

Proceeds from the sale of excess ROW shall be returned to OCTA in proportion to the amount of M2 funds used in the purchase.

Agencies shall submit ROW documents for all parcels utilizing M2 Net Revenues. Agencies must submit the following documents:

- Summary of the ROW required for the project
- Plat maps and legal descriptions for ROW acquisitions
- Parcel location map
- Identification of anticipated excess right-of-way, if any
- Appraisal reports for excess right-of-way
- ROW acquisition/disposal plan

OCTA shall consider excess ROW with a value of \$10,000.00 or less as an uneconomic remnant. OCTA shall determine if excess ROW is to be considered an uneconomic remnant.

The agency shall submit a fair market value appraisal report for the excess land of each parcel. Appraisers must conduct appraisals in accordance with the Uniform Standards of Professional Appraisal Practice (USPAP). If an agency suspects that the excess ROW has a value of \$10,000.00 or less, the agency may conduct a limited fair market value appraisal to confirm the value of the excess right-of-way. The agency shall submit the appraisals with the ROW final report.

#### 2024 Call for Projects



OCTA shall retain from the final payment the value of excess ROW that is proportional to OCTA's percentage match rate to the project up to OCTA's match rate of ROW grant. However, if the local agency provided additional funds beyond what was originally estimated, OCTA will be reimbursed based on its proportional share of the cost of right-of-way.

An agency may include incidental expenditures from the disposal of property in their final report for the ROW grant.

An agency shall begin the process to sell excess ROW within 60 days after acceptance of the construction improvements.

OCTA shall not close out the ROW grant or construction grant until the agency and OCTA resolve questions regarding excess right-of-way.

#### Example:

OCTA's ROW grant:			\$500,000
OCTA grant match rate			75%
Parcel Costs:			
Cost – Parcel 1: Cost – Parcel 2: Cost – Parcel 3: Cost – Parcel 4:			\$300,000 \$380,000 \$120,000 <u>\$100,000</u>
Total ROW Costs:			\$900,000
Payment with no excess	ROW:		\$500,000
Excess right-of-way			
Value of excess ROW for Value of excess ROW for Value of excess ROW for Value of excess ROW for	parcel 2: parcel 3:		\$200,000 \$105,000 \$ 0 <u>\$ 0</u>
Total Value of excess RO	W:		\$305,000
OCTA contribution to ROW acquisition:			
CTFP ROW contribution ÷ Agency total cost of right-of-way			/ay
\$500,000	÷ \$900,000 = 56%		
OCTA's shall reduce the	final ROW payment by:		
Parcel 1: Parcel 2:	\$200,000 x 56% = \$105,000 x 56% =	+	\$112,000 <u>\$58,800</u>

#### 2024 Call for Projects



Total:		\$170,800
Payment (incorporating excess right-of-way):		\$500,000
	-	\$ <u>170,800</u>
		\$329,200

#### **Agency Work Force and Equipment Rental**

An agency must provide supporting documentation for work completed by agency staff or the use of agency work force. The decision or justification that local agency forces could perform the work more cost effectively, more timely than a contractor or other justification must be documented. It is recommended that a unique project job key be created for each project and all project charges be billed under that job code. The agency shall multiply the fully burdened labor rate by the number of hours for each staff person assigned to the project. An agency may add actual overhead costs at an allowable rate up to 30 percent (30%) of payroll and fringe benefits. Where an agency due to size cannot calculate its specific overhead rate, an agency may refer to the Cost Accounting Policies and Procedures Manual (CAPPM) of the California Uniform Public Construction Cost Accounting Commission, which allows for a fixed overhead rate billing dependent on city size. Where an agency has actual overhead costs that exceed 30 percent (30%), these will be accepted when a fully audited cost allocation plan is provided and approved by the appropriate governmental entity listed in the CAPPM or 2 Code of Federal Regulations Part 225.

An agency must provide supporting documentation for equipment used by local agency staff. An agency may use local agency or Caltrans surcharge and equipment rental rates.

#### Technical and/or Field Review

Once an agency submits a final report for a project, OCTA shall review the report for compliance with the CTFP Guidelines and may conduct a technical and/or field review. As part of the technical/field review of a CTFP project, OCTA may:

- review ROW acquisitions and the potential for excess right-of-way
- compare hourly breakdown of staff time compared to staff time sheets
- conduct a project field review ensure improvements are within scope
- review items that agencies self-certify
- verification of the reasonableness of project costs

OCTA may review all phases of the project.

OCTA will use the project cost estimate forms submitted with the application and revised where appropriate, project accounting records and the final report as the primary items to conduct the review. Agencies must maintain separate records for projects (i.e.,

#### 2024 Call for Projects



expenditures, interest) to ensure compliance. OCTA will only reimburse eligible CTFP items listed on the cost estimate. The implementing agency is expected to complete the entire scope of work as presented in the original application.

See Chapter 10 for independent audit requirements beyond the technical/field review.

## Reporting of Local Fair Share (LFS)

For the purposes of reporting non-project work (maintenance, repair, and other nonproject related costs) funded by Measure M LFS funds, the Measure M2 expenditure report cited M2 Ordinance, Section III(B)(8) shall satisfy reporting requirements. If LFS funds are used for projects, the local agency shall also include <u>a list of those projects and</u> <u>the utilized LFS</u> funds and/or other Measure M2 funds in the <u>Project Final Report cited in</u> <u>Section III(B)(9)Measure M2 expenditure report</u>.

#### **Project P - Regional Traffic Signal Synchronization Program Reimbursements and Reporting Requirements**

The previous sections of this chapter outline the process and requirements regarding reimbursements and reporting for all competitive programs that are part of Measure M2. A lead agency shall also use the following additional reporting and documentation requirements specific to any competitive project funded through RTSSP (Project P) as part of the reimbursement process.

## **Procedures for Receiving Funds**

RTSSP (Project P) funds projects with a three (3) year grant. Projects are divided into two components for the purposes of reimbursements and reporting: <u>PI</u> and <u>Ongoing</u> <u>O&M</u>.

Primary Implementation (PI) includes the following:

- Project administration (required)
- Developing and implementing optimized signal synchronization timing (required)
- Producing a PI Report, which includes the <u>Before and After Study</u> for the proposed project (required)
- Engineering design of signal improvements for the project (optional)
- System integration (optional)
- Proposed signal improvements, construction support, and contingency (optional):
  - New or upgraded detection
  - New or upgraded communication systems
  - Intersection/field system modernization and replacement
  - Minor signal operation improvements



- Traffic management centers
- Real-time traffic actuated operations and demonstration projects
- Contingencies (optional)
- Construction management (optional)

Ongoing Operation and Maintenance (O&M) includes the following:

- Monitoring and improving optimized signal timing (required)
- Communications support (optional)
- Detection support (optional)
- O&M report (required)

A lead agency must encumber funds OCTA allocates to a project within the fiscal year of the grant and after funding agreements with OCTA are executed. A lead agency encumbers funds by awarding a contract or providing expense reports to prove the lead or a participating agency's workforce costs, provided that the lead agency intends to complete the <u>PI</u> with lead agency or participating agency staff. Once an agency encumbers RTSSP (Project P) funds for <u>PI</u>, it can begin the process for receiving payment of the funds. Note that only the lead agency will receive payment of funds from OCTA. Any funds that are due to other participating agencies are the responsibility of the lead agency and not OCTA.

The project lead agency must submit payment requests through OCTA's online database, <u>OCFundtracker</u>. Additional details about the retention caps, timely payment requests, project closeout, and payment are available in Chapter 9.

## Availability of Funds

The funds allocated for projects will be available to project lead agencies July 1<sup>st</sup> of the programmed year and after funding agreements with OCTA are executed.

## **Initial Payment Requests for Primary Implementation**

The initial payment will provide up to 75 percent (75%) of funds for the <u>PI</u> of the project. The following information specific to the RTSSP (Project P) Project is provided regarding the documentation requirements for initial payment of <u>PI</u> after an agency encumbers funds for the project.

The interactive electronic versions of all payment forms can be downloaded via OCFundtracker.

The final report has been provided so a lead agency can determine the reporting and documentation required for an initial payment request. Staff may request additional



documentation that is not listed on the PI Report prior to approving the request. The <u>checklist and</u> electronic versions of the forms are available through OCFundtracker.

Below is additional information regarding documentation requirements for RTSSP payment requests. The CTFP Payment Supplement provides instructions and sample forms for the items listed.

- Invoice For initial payments, the lead agency shall invoice for 75 percent (75%) of the <u>CTFP grant share of the</u> contract amount or <u>grant programmed</u> amount of the project's <u>PI</u>, whichever is less. For final payments of the <u>PI</u>, the lead agency shall invoice the remaining balance of the project's <u>PI</u> phase contract amount or programmed amount, whichever is less
- Project Certification Letter (initial and final)
- Revised Cost Estimate (initial)
- PS&E Certification (initial and final)
- Certification of Phase (initial)
- Report Submission
- Division of Cost Schedule (final)
- Work Schedule OCTA requires a complete project schedule, including expected start and competition dates for tasks in the <u>PI</u> and <u>Ongoing O&M</u> phases (initial and final)
- ROW Documents No requirements as ROW is not a part of RTSSP
- <u>Before and After Project Photos (PI phase) photographs showing the project before and after the improvements. Photographs should be high quality resolution images in JPEG or PNG file formats (final).</u>

Detail<u>s</u> on other aspects on Initial Payment Requests for <u>PI</u> including project advancement and reimbursement is available in this chapter.

#### **Example of Initial Reimbursement for Primary Implementation (PI):**



CTFP Grant	OCTA Match	Local Agency
Allocation	Rate	Match Rate
\$960,000.00	80%	20%

#### Step 1

Eligible Expenses x OCTA Match Rate = Product \$1,000,000.00 x 80% = \$800,000.00

## Step 2

Check if Product is greater than or less than CTFP Grant Allocation Amount: \$800,000 vs \$960,000

## Step 3

Use the lower of the Product or CTFP Grant Allocation In this case, the \$800,000.00 amount is lower

## Step 4

Then multiply the amount by **75%** (Initial Payment Percentage)

\$800,000.00	Х	75%	=	\$600,000.00
				Invoice Amount



## Final Payment Requests for Primary Implementation

OCTA will release the remaining balance to the lead agency, approximately 25 percent (25%) of funds for the <u>PI</u>, when the project's <u>PI</u> phase is complete and OCTA receives the project <u>Before and After Study</u>. The balance is determined based on the final costs for the eligible RTSSP expenditures. The <u>Before and After Study</u> is defined as the following:

This study shall at minimum collect morning and evening peak period using travel times, average speeds, green lights to red lights, stops per mile, and the derived CSPI metric. In addition, greenhouse gas and gasoline savings should be identified. This information shall be developed both before any signal timing changes have been made and after the PI. The study shall compare the information collected both before and after the timing changes. Comparisons shall identify the absolute and percent differences for the entire corridor, by segment, direction, and time period. Segments will be defined by major traffic movements as observed during the project (e.g. commuting segments between freeways, pedestrian-friendly segments in a downtown area, etc.).

The PI Report, which includes the <u>Before and After Study</u> for RTSSP, shall be included as a requirement at the end of the Primary Implementation phase and as part of the Final Report as required by the M2 Ordinance, Attachment B, Section III.A.9.

## Payment Requests for Ongoing Operations and Maintenance

The payments for the <u>Ongoing O&M</u> portion of the project award will cover the remainder of the grant period after the <u>PI</u> phase is completed and will be paid as a reimbursement upon proof of work/payment and receipt of invoice. The invoice should include the Final O&M report with details on the ongoing O&M work done including the required (1) work monitoring and improving optimized signal timing; and optional (2) communications and detection support.

## **O&M Report**

The O&M Report shall be completed in accordance with all CTFP Guidelines upon the end of the O&M phase. In addition, the O&M Report shall summarize the O&M period, documenting the O&M efforts and procedures for continuing maintenance. At a minimum, the O&M Report shall include when travel runs were conducted and issues and solutions throughout the phase. The report shall document all planned and programmed improvements on the study corridor as well as recommendations for further infrastructure improvements that would likely enhance the corridor signal coordination project results.



# **Project X - Environmental Cleanup Program Reimbursements & Reporting Requirements**

The CTFP Payment Supplement provides instructions and sample forms for ECP (Project X) projects. The interactive electronic versions of all payment forms can be downloaded via OCFundtracker. These processes are applicable to the Tier 1 and Tier 2 Grant Programs:

#### Initial payments:

- Invoice For initial payments, an agency shall invoice for 75 percent (75%) of the <u>CTFP grant share of the</u> contract amount or <u>grant programmed</u> amount, whichever is less. For situations where a grant exceeds \$2 million, the final report retention shall be capped at \$500,000 per project phase; but, shall in no case be less than 10 percent (10%) of the grant for that phase. Should the 75/25 payment distribution ratio result in a final payment retention that exceeds \$500,000, the payment percentages will be adjusted to meet the \$500,000 cap until the 10 percent (10%) threshold is reached (See Precept\_-35).
- 2. Project Certification Letter The public works director, or appropriate equivalent, shall submit a certification letter, with applicable statements, using the Project Certification Form 10-2.
- 3. Documentation of the Contract Award The agency shall submit a minute order, agency resolution, or other council/board action showing award of the contract and the contract amount. After contract award, the agency shall submit the project name, contractor/consultant company name, and project scope including bid/task list, for each contract. The city clerk, clerk of the board, or appropriate equivalent shall certify minutes. Agencies that use on-call consultants shall submit a purchase order that includes the scope of work for the contractor.
- 4. Revised Cost Estimate The agency shall use the format provided in the Revised Costs Estimate Form 10-3.
- 5. PS&E Certification The agency shall provide PS&E certification using the PS&E Certification Form 10-4. The agency engineer shall certify that the local agency properly prepared and approved plans and specifications in accordance with authorized procedures and adopted standards, followed approved scope of work, and incorporated materials report.<sup>-</sup>
- 6. ECP (Project X) Initial <u>Payment The agency shall prepare an initial payment report</u> form using the ECP Initial Payment Report 10-5A. Form 10-15 must be submitted
- Location Maps of Installation The agency shall provide a map that shows the specific locations Best Management Practices (BMP) devices were installed with catch basin identification numbers, as applicable.-



#### Final Reporting Process:

The items listed below are to be submitted to complete the final reporting process. A final report must be filed within 180 days of the project phase completion. Additionally, an exception to Precept 29: agencies may appeal to the ECAC and the OCTA Board on any issues that the agency and OCTA cannot resolve, as such are the approving bodies for this program.

- Invoice For final payments, an agency shall invoice for the remaining balance of the the OCTA share of contract amounteligible costs or up to the grant programmed amount, whichever is less. Final payment request invoices shall normally be approximately 25 percent (25%) of the eligible funds. Interest earned by an agency for initial payments received shall be applied to and deducted from the final payment balance amount.
- Project Certification Letter The public works director, or appropriate equivalent, shall submit a certification letter, with applicable statements, using the Project Certification Form 10-2.
- 3. Documentation of the Contract Award The agency shall submit a minute order, agency resolution, or other council/board action showing award of the contract and the contract amount. After contract award, the agency shall submit the project name, contractor/consultant company name, and project scope including bid/task list, for each contract. The city clerk, clerk of the board, or appropriate equivalent shall certify minutes. Agencies that use on-call consultants would need to shall submit a purchase order or NTP that includes the scope of work for the contractor.
- 4. PS&E Certification Agencies shall submit a PS&E certification using the PS&E Certification Form 10-4.
- 5. Final Report Division of Costs Schedule The agency shall use the format provided in Form 10-6.
- 6. Certification of Phase Completion <u>An The</u> agency shall certify the phase completion date using the Form 10-7. See definition 22 for phase completion date.
- 7. ECP (Project X) Final Report Form 10-16 <u>– The agency shall prepare a final report</u> form using the ECP Final Report Form 10-16.
- 8. Location Maps of Installation The agency shall provide a map that shows the specific locations BMP devices were installed with catch basin identification numbers, as applicable.-
- 9. Proof of Project Payment The required documentation that will be submitted includes approved contract invoices and may also include, but is not limited to,

#### 2024 Call for Projects



supportive material for agency work forces, equipment, material, and corresponding proof of payment. Additional records are required to be maintained as outlined in the Audit chapter.

10. Form 10-17 (where applicable) Supporting documentation for O&M costs (if used as local match).

For Tier 1 of the ECP (Project X), where ongoing O&M of the project were pledged as a local match, as part of the semi-annual review reporting process, OCTA will verify local agency O&M expenditures to ensure local match commitments are being met. Local agencies must complete the In-Kind O&M Report Form 10-17 for each ECP (Project X) grant as part of their semi-annual review updates.



## **Chapter 10 – Audits**

#### **Independent Audit Process Overview**

Independent audits of CTFP projects may be initiated by OCTA's Internal Audit Department (or agent thereof). The project information on file at OCTA will serve as the primary source of information for each audit. However, additional information may be requested of local agencies.

Accurate records detailing specific expenditures for each CTFP project must be maintained by local agencies. These records must show that proper accounting and cash management procedures were followed, the project was completed in accordance with the application and the CTFP guidelines, and that all records and documentation related to the project were adequately maintained. Consistent with the M2 Ordinance, local agencies must also establish a separate fund accounting system for Measure M funds transactions and expenditures.

Local agencies must maintain a complete set of records in accordance with generally accepted accounting principles, and with reasonable notice, shall permit the authorized representatives of OCTA to inspect and audit all work, materials, payroll, contracts, books, accounts, and other data and for a period of five (5) years after final payment by OCTA for CTFP projects. For the LFS program, it shall be for a period of five (5) years after expenditure of funds or five (5) years after final payment of debt service where LFS revenues were pledged, whichever is longer. OCTA has the right to reproduce any such books, records, and accounts. The provision with respect to audits should be extended to/and included in contracts with the local agency's contractor(s).

#### **Record Requirements to Demonstrate Compliance**

A description of the required records is given below.

## Contracts

For all contract expenses the following records must be maintained:

- 1. The original executed contract
- 2. Evidence the procurement of contracted public works and architectural and engineering services followed applicable state laws and local agency procurement requirements
- 3. All contractor invoices received
- 4. All contract change order documents
- 5. Proof of payment to contractors
- 6. Project "as built" or other final plans



7. Sign-off on completion by Local Agency (letter of acceptance)

#### **Materials and other**

For all materials and other miscellaneous expenses charged to the Comprehensive Transportation Programs project, the following records must be maintained:

- 1. Original invoice and purchase order
- 2. Proof of delivery
- 3. Evidence of reasonableness of price, if total cost of purchase is over \$51,000.
- 4. Proof of payment

#### **Direct labor**

For all direct labor charged to a project, including engineering labor, the following records must be maintained:

- 1. Summary time sheets showing total time charged to the project by the different individuals working on it
- 2. Individual time sheets or timecards showing the total time worked by the individual for each period (day, week, etc.) and the different tasks to which the individual's time was charged
- 3. Personnel files showing the individuals' pay rates
- 4. Payroll reports showing the computations of paychecks for the applicable periods

#### Equipment

Equipment rental charges related to a project shall be documented by the following records:

- 1. Vendor's or local agency's invoice showing hours, rate, and type of equipment and location of rented equipment
- 2. Evidence of quotes obtained to determine best rate (documented phone quotes are acceptable)
- 3. Documentation of project need for equipment

#### Local agency work\_force

For all construction <del>phase</del> work performed by local agency <u>work</u> forces <u>and</u>, the decision that local agency forces could perform the work more cost effectively, <u>or more</u> timely than a contractor <u>or other justification</u> must be documented.



# Chapter 11 – Environmental Cleanup Program (Project X)

## Overview

The ECP, herein referred to as Project X, provides M2 revenues to improve overall water quality in Orange County from transportation-generated pollution. Specifically, OCTA's Ordinance No. 3 (Ordinance), dated July 24, 2006, provides that 2 percent (2%) of gross M2 revenues be dedicated to protecting Orange County beaches and waterways from the conveyance of urban runoff associated with transportation-generated pollution. Project X ensures that funds will be used on a countywide competitive basis to meet federal Clean Water Act standards for controlling transportation-generated pollution by funding nationally recognized Best Management Practices (BMPs).

As required by the Ordinance, an Environmental Cleanup Allocation Committee (ECAC), representing a broad cross-section of the water quality community, was formed in October 2007 to provide guidance on program design and funding. The goal of Project X is to fund projects on a countywide, competitive basis. This will assist the County of Orange and Orange County cities in reducing transportation-related water quality pollution by meeting Clean Water Act standards for local waterways and beaches.

Proposed projects must demonstrate a direct nexus (connection) to a reduction of transportation-related pollution as developed and defined by the ECAC in conformity with the Ordinance. All proposing agencies must demonstrate an understanding of how their proposed projects meet the following transportation pollution nexus definition:

- Transportation-related activities can be a contributor of pollutants and/or impairments to receiving waters via aerial deposition, storm, and non-storm water discharges. Transportation-related activities are associated with the operation, construction, and maintenance of public roads, highways, and other ground transportation systems.
- The conveyance of transportation-related pollutants to surface and groundwater can
  occur from precipitation, runoff, and leachate entering or discharging from public
  roads, highways, and other ground transportation systems via drainage systems, such
  as catch basins, curbs, gutters, ditches, manmade channels, retention basins, or
  storm drains. The quality and quantity of these discharges vary considerably and are
  affected by hydrology, geology, land use, season, and sequence and discharge of
  hydrologic events.
- Pollutant sources can encompass right-of-way, properties, facilities, and activities related to motor vehicles, highway maintenance, construction site runoff, maintenance facility runoff, illegal dumping, spills, and landscaping care. Pollutant categories include but are not limited to metals (such as copper, lead, and zinc), organic chemicals and compounds (hydrocarbons), pesticides, sediment, nutrients (nitrogen and phosphorus), litter, oxygen demanding substances (decaying



vegetation, animal waste, and other organic matter), groundwater dewatering discharges, and pathogenic material.

Project X funds are designed to supplement, not supplant, existing water quality programs. Proposed projects must improve and not replace existing pollution reduction efforts by an eligible party. Funds will be awarded to the most competitive projects with the highest benefit to water quality.

The intent of Project X is to provide funding for water quality projects that do not replace existing transportation water quality expenditures. In other words, if a project has components which would replace features already in place or which would fulfill project specific mitigation, those components would not be eligible for funding consideration. Some upgrades and expansions may be eligible with appropriate supporting justification.

Proposed projects, which support compliance with the 2015 adopted Trash Provisions, are eligible for Project X funding provided the funds do not replace established and programmed funds and the funds are not applied to any mandated project design features or required mitigation measures.

The eligibility of the project and its components will be determined during the evaluation process. Contact Adrian Salazar at (714) 560-5363, or <u>asalazar@octa.net</u> with questions.



## Tier 1 Grant Program

## Overview

The Tier 1 Grant Program is designed to mitigate the more visible forms of pollutants, such as litter and debris, which collect on roadways and in the catch basins (storm drains) prior to being deposited in waterways and the ocean. It consists of grant funding for Orange County local governments to purchase equipment and upgrades for existing catch basins and other related BMPs (i.e., "street-scale" low flow diversion projects). Examples include screens, filters, and inserts for catch basins, as well as other devices designed to remove the above-mentioned pollutants. To date, 13 Tier 1 calls for projects have been held. Through this process, many of the opportunities for street-scale BMPs have been fulfilled. Water quality projects, regardless of technology, are eligible for Tier 1 funding provided they have a verifiable benefit to water quality and fall within the maximum per project programming cap. The intent of this funding program is for project applicants to complete the work generally within one year from the letter agreement execution date.

## **Tier 1 Project Types**

Tier 1 projects funded in the past include the following types. A description of each project type is provided below:

- 1) Automatic Retractable Screen and other debris screens or inserts: screen or insert units prevent debris from entering the storm drain system.
- Irrigation system retrofits with non-spraying heads to reduce runoff: these projects decrease runoff from highway medians by using more efficient irrigation systems and/or replacing existing landscape to reduce the amount of water used in irrigation.
- 3) Continuous Deflection Separator (CDS): CDS units screen, separate, and trap debris, sediment, oil, and grease from storm water runoff.
- 4) Linear Radial Gross Solid Removal Device (GSRD): GSRDs are certified full capture systems which efficiently remove large solids from runoff water flows.
- 5) Marina Trash Skimmer: these devices draw in floating debris, such as plastics, bottles, paper, oil sheen, and driftwood. The installation of marina trash skimmers will reduce the amount of trash and debris reaching the open ocean.
- 6) Bioswales and Bioretention systems: pollutants and sediments are captured and subsequently removed from stormwater runoff.
- 7) Trash Boom: a floating boom placed across a channel captures trash and debris that have reached flood channels from being further conveyed to downstream receiving waters.



#### **Pre-Application Process**

In order to ensure the best use of M2 funds and assist eligible jurisdictions with the Tier 1 Grant Program, applicants may engage in a pre-application process with OCTA staff in project planning, cost estimate development, and determination of likely projected competitiveness. Specific meeting times will be established once the call is initiated. After the call for projects deadline and submittal of the grant application, applicants will not be able to change the content of the application or scope of the project.

## **Eligible Applicants**

Project X funds can be used to implement transportation-related water quality improvement projects to assist Orange County cities and the County of Orange to meet federal Clean Water Act standards for urban runoff and State Water Resources Control Board requirements for trash capture. Applicants eligible for Project X funds include the 34 Orange County cities plus the County of Orange. Eligible applicants must meet the transportation requirements discussed in the M2 Ordinance.

Third parties, such as water and wastewater public entities, environmental resource organizations, nonprofit 501(c) environmental institutions, and homeowners' associations cannot act as the lead agency for a proposed project; however, these agencies can coordinate with an eligible Orange County city and/or the County of Orange.

Two or more agencies may participate in a project. If a joint application among agencies and/or third-party entities is submitted, a preliminary agreement with joint or third-party entities must be provided as part of the application. In order to meet Ordinance requirements, an eligible applicant must be the lead agency for the funding application. If a project includes more than one jurisdiction and is being submitted as a joint application, one agency shall act as lead agency and must provide a resolution of support from all joint applicants.

Each eligible jurisdiction must meet the eligibility criteria as set forth in Chapter 1 of these guidelines.

#### Project Programming

The Tier 1 Grant Program approach is designed to be consistent with Chapter 2 of the CTFP Guidelines regarding the provisions below:

- Program Consolidation
- Funding Projections
- Project Cost Escalation
- Programming Adjustments
- Programming Policies



- Schedule Change Requests
- Timely-Use of Funds
- Project Advancements
- Semi-Annual Review

Refer to Chapter 2 for explanations of the above provisions.

## **Funding Estimates**

Approximately \$3.5 million is available for the 2024 Tier 1 call for projects.

The maximum amount for the Tier 1 Grant Program is \$600,000 per project. The maximum amount that an eligible local agency can receive in this funding period is \$600,000.

## Matching Funds

For the Tier 1 Grant Program, a minimum local match of 20 percent (20%) of the eligible project cost is required. The matching funds shall be provided as a cash contribution.

Retroactive expenditures cannot be credited towards the matching fund threshold or project expenditures.

## Overmatch

For the Tier 1 Grant Program, administering agencies may "overmatch" Project X projects; that is, additional cash match may be provided for the project. Applicants will receive additional points in the evaluation process for matching with cash above the minimum requirement. Proposals that exceed the 20 percent (20%) minimum funding match will be given an additional one-half point for every five percent (5%) over the minimum cash match (up to five bonus points).

Additionally, administering agencies must commit to cover any future cost overruns if the project is underfunded. Any work not eligible for Project X reimbursement must be funded by other means by the project applicant and cannot count as match. These non-eligible items should not be included in the cost estimate breakdown in the application.

## Reimbursements

For the Tier 1 Grant Program, OCTA will release funds through two payments. The initial payment will constitute 75 percent (75%) of the <u>CTFP grant share of the</u> contract award or <u>grant programmed</u> amount at contract award, <u>whichever is less</u>. OCTA will disburse the final payment, approximately 25 percent (25%) of eligible funds, after approval of the final report. Further information on reimbursements can be located within Chapter 9 of the CTFP Guidelines.



#### Scope Reductions/Modifications and Cost Savings

Any proposed scope modifications, such as a change in BMP device quantities and/or the adjustment of device locations of an approved project must be submitted to OCTA <u>staff</u> for review and approval in advance of the change to ensure consistency with Tier 1 Grant Program requirements. The proposed modifications must mitigate the same pollutants, affect the same waterways, and meet all other provisions as stipulated in these guidelines.

OCTA staff will review and provide notification to the local agency of either approval or rejection of the scope change or if the modification warrants Board approval. If the proposed scope modification is approved by OCTA, any cost savings will be proportionally shared between OCTA and the grantee; for example, a reduction in Project X funds must be applied proportionally to maintain the approved local match percentage. All cost savings will be returned to the Tier 1 Grant Program for reallocation for subsequent calls for projects.

## 2024 Tier 1 Call for Projects

The Tier 1 call will be open for 60 days. 2024 Tier 1 Call for Projects applications must be received by OCTA **no later than 5:00 p.m. on Thursday, April 25, 2024**. OCTA allocates funds on July 1 of each year. <u>Tier 1 projects are not eligible for delay</u> <u>requests</u>; please refer to Precept 17 for additional information. Funds will become available upon execution of a letter agreement. Projects that do not award construction contracts by December 31, 2025 will not be considered.

After Tier 1 applications are reviewed by OCTA, an advisory panel will review and rank projects. Following a review by the ECAC, a recommended priority list of projects will be forwarded to the OCTA Board for approval in fall 2024. Funds allocated for projects are final once approved by the OCTA Board. No additional funds will be allocated to the project. Grantees are responsible for any costs exceeding the allocated amount.

## Tier 1 Selection Criteria

OCTA will evaluate all proposals that meet the mandatory prerequisites based on competitive selection criteria (Exhibit 11-1) with the following categories:

- Project Need, Transportation Nexus, and Water Quality Benefits (15 points)
- Cost/Benefit (16 points)
- Pollutant Reduction Benefits (12 points)
- Effectiveness Against More Visible Forms of Pollutants (10 points)
- Justification for Project Devices Considered and Proposed (5 points)
- Proposed Device Performance Efficiency and/or Effectiveness (6 points)
- Project Readiness (6 points)
- Secondary attributes\* (5 points)
- Methodology for Measuring Pollutant Reduction Before and After Implementation (10 points)
- Operations and Maintenance Plan (15 points)



\*Note: Project elements which may qualify for points under the "secondary attributes" category do not need to be eligible expenditures. See Eligible Expenditures and Ineligible Expenditures sections for further information.

Each proposal can receive a maximum of 100 points, exclusive of five bonus points for cash overmatch. See Exhibit 11-1 for scoring categories and point distribution.



#### Exhibit 11-1 (Tier 1 Scoring Criteria)

Sc	oring C	riteria				Points Possible
			he selected BMP(s), including nexus to s) will achieve. (up to 15 Points)	transportation pollutar	nts, and detail the benefits to	15
	conducte		oints): Based on information provided the total project cost to the area of prio provide <sup>1</sup> :			16
	• Ту	pes(s) of BMP(	s) proposed			
	• Nu	umber of each E	BMP type			
	• To	otal drainage are	ea(s) contributing to each BMP type			
			ge area(s) that is/are considered priori d urban, public transportation stations		lensity residential, industrial,	
		•	o provide geospatial information (thro BMP location(s) for the project.	ugh ArcGIS and/or Goo	gle Earth) that identifies the	
			efits: Based on treatment capacity and $B + (B \times 3) + (C \times 6) = (up to 12 poin)$		fit will be calculated using the	12
	Line		Factor	Points Available		
	A		nt of 1 year, 1-hour event flowrate n priority land uses to the BMP(s)	0 to 1	_	
	В		nt of 85th percentile, 24-hr design event th ow-impact development (LID) or treatment	at 0 to 1.5		
	С	<ul> <li>2/3 point</li> </ul>	for high capacity systems for filters/biofilters r zero-discharge BMPs	0 to 1		
		re not expected to	o calculate the score for question 2 and que on the application materials provided by the		onsultant will provide the analysis	
		clude high-capacit /infiltration).	y systems (i.e., hydrodynamic separators),	filters/biofilters, or zero-dis	scharge BMPs (i.e.,	
		ctive will the pro (up to 10 points	oposed project be in dealing with the r ;)	nore visible forms of po	llutants, such as a litter and	10
5. \	What oth	er BMP types w	vere considered for this project? Why v	vas the proposed BMP o	hosen? (5 points)	5
6. F			roposed BMP performance efficiency a apacity, etc. (up to 6 points)	nd/or effectiveness, inc	luding pollutant capture,	6
7. F			project schedule will be reviewed by the perational following OCTA Board of Dir			6
	Less tha 4 - 8 mc	n 4 Months onths		8 - 12 months More than 12 months	(2 points) (1 point)	

**Comprehensive Transportation Funding Programs** 



<ol> <li>Secondary Attributes: Will the proposed project provide any benefits beyond water quality improvement (i.e., water use efficiency, public awareness, flooding control, recreation, habitat, sustainability)? (up to 5 points)</li> </ol>	5
9. What is the methodology for measuring pollutant reduction before and after the BMP is implemented? How frequently will monitoring and performance assessment occur? (up to 10 points)	10
10. Provide an O&M plan for the lifespan of the proposed project. Include schedule of inspections, cleaning, removal and disposal of pollutants, repairs, etc. (up to 15 points)	15
-	100
11. <b>BONUS:</b> Are local matching funds in excess of the 20% minimum cash being proposed? If yes, at what percentage? (.5 point for each 5% cash overmatch, up to 5 points)	5



## **Application Process**

The following information, which is to be completed within the Tier 1 Grant Application Form, available electronically from OCTA, is required to evaluate and select projects. A checklist is included in the Tier 1 Grant Application Form to assist eligible agencies in assembling project proposals. The following project information will be necessary as part of the application process:

- Project Title
- Lead Agency Information
- Proposed Schedule
- Project Management
- Description and Scope of Proposed Project
- Integrated Regional Water Management Plan (IRWMP) identification (if applicable)
- Project Readiness
- Performance Metrics
- Detailed Project Estimate
- Minimum 20% Local Match (cash match only)
- Joint-Application (if applicable)

In addition to the completed Tier 1 Grant Application, the following documentation is required as part of the application process:

- Project design or concept drawings, including preliminary design calculations, of proposed BMPs.
- Precise maps to show tributary drainage area and proposed location(s) for BMP installation including geospatial information (through ArcGIS and/or Google Earth)
- Digital project site photos
- Preliminary agreements with joint and/or third-party entities if part of the funding application (if applicable)
- A city council resolution specific to each proposed project and funding commitment must be approved by the local jurisdiction's governing body prior to the Board approval of grant funds. A sample resolution is included as Exhibit 11-2. Local agencies, at a minimum, must include items a-I. The mechanism selected shall serve as a formal request for CTFP funds and states that matching funds will be provided by the agency. A final resolution authorizing a request for funding consideration with a commitment of local match funding must be provided with the project application. If a *draft* copy of the resolution is provided, the local agency must also provide the date the resolution will be finalized by the local agency's governing body. For a project to be considered for funding the City Council approved resolution must be provided at least four (4) weeks PRIOR to the programming recommendations being presented to OCTA's Board.



One unbound original hardcopy and one electronic copy of the complete application form and supporting documentation materials must be submitted to OCTA by the application deadline. Electronic application materials can be submitted via email as an attachment, or via a link to an online storage device site, such as DropBox or OneDrive. Submittal via USB drive is also allowed. CD/DVD files will not be accepted. There is no maximum length for proposals. All pages must be numbered and printed on 8 1/2 x 11 sheets of white paper. Use separate sheets of paper if necessary. Maps and drawings can be included on 11 x 17 sheets, folded into the proposal. The original proposal should be left unbound for reproduction purposes.

Application materials are to be submitted by the call for projects deadline to the following OCTA staff email and via hardcopy by mail or in person:

Adrian Salazar Orange County Transportation Authority asalazar@octa.net

By mail: Adrian Salazar Orange County Transportation Authority P.O. Box 14184 Orange, CA 92863-1584 Tel: (714) 560-5363 In person: Orange County Transportation Authority 600 South Main Street Orange, CA 92863-1584

Note: if submitting via email, please note that certain attachments may be subject to file size or file type restrictions, which may prevent emails from being successfully sent to OCTA. OCTA staff will provide a confirmation email that the application was successfully received by the deadline.

Applications are considered final once the electronic application has been submitted. OCTA will document the submittal date and time and download the files for storage and application review. Any applications that do not contain all required information and documentation will be disqualified. Revisions may be allowed if changes are made prior to the application deadline.



#### Exhibit 11-2 (Tier 1 Sample Resolution)

RESOLUTION NO.

A RESOLUTION OF THE CITY COUNCIL/BOARD OF THE CITY/COUNTY OF \_\_\_\_\_

AUTHORIZING AN APPLICATION FOR FUNDS FOR THE ENVIRONMENTAL CLEANUP, TIER 1 GRANT PROGRAM UNDER ORANGE COUNTY LOCAL TRANSPORTATION ORDINANCE NO. 3 FOR (PROJECT NAME).

(a) WHEREAS, Orange County Local Transportation Ordinance No. 3, dated July 24, 2006, and is known and cited as the Renewed Measure M Transportation Ordinance and Investment Plan makes funds available through the Environmental Cleanup Program to help protect Orange County beaches and waterways from transportationgenerated pollution (urban runoff) and improve overall water quality; and

(b) WHEREAS, the Environmental Cleanup, Tier 1 Grant Program consists of funding purchases and installation to catch basins with Best Management Practices, such as screens, filters, inserts, and other "street-scale" low flow diversion projects; and

(c) WHEREAS, OCTA has established the procedures and criteria for reviewing proposals; and

(d) WHEREAS, (ADMINISTERING AGENCY) possesses authority to nominate water quality improvement projects that have a transportation pollution nexus to finance and construct the proposed project; and

(e) WHEREAS, by formal action the (GOVERNING BODY) authorizes the nomination of (PROJECT NAME), including all understanding and assurances contained therein, and authorizes the person identified as the official representative of the (ADMINISTERING AGENCY) to act in connection with the nomination and to provide such additional information as may be required; and

- (f) WHEREAS, the (ADMINISTERING AGENCY) will maintain and operate the equipment acquired and installed; and
  - (g) WHEREAS, the (ADMINISTERING AGENCY) will give OCTA's representatives access to and the right to examine all records, books, papers or documents related to the funded Tier 1 Grant Project; and

(h) WHEREAS, the (ADMINISTERING AGENCY) will cause work on the project to be commenced within a reasonable time after receipt of notification from OCTA and that the project will be carried to completion with reasonable diligence; and

(i) WHEREAS, the (ADMINISTERING AGENCY) will comply where applicable with provisions of the California Environmental Quality Act, the National Environmental Policy Act, the American with Disabilities Act, and any other federal, state, and/or local laws, rules and/or regulations; and

(j) WHEREAS, the (ADMINSTERING AGENCY) must include all projects funded by Net Revenues in the seven-year Capital Improvement Program as part of the Renewed Measure M Ordinance eligibility requirement; and

(k) WHEREAS, the (ADMINSTERING AGENCY) authorizes a formal amendment to the seven-year Capital Improvement Program to add projects approved for funding upon approval from the Orange County Transportation Authority Board of Directors; and

(I) WHEREAS, the City/County of \_\_\_\_\_\_ will provide a minimum of 20% in matching funds for the (PROJECT NAME) as required by the Orange County Comprehensive Transportation Funding Programs Guidelines.

NOW, THEREFORE, BE IT RESOLVED that the City/County of \_\_\_\_\_\_\_\_\_ hereby authorizes (NAME OF AGENCY REPRESENTATIVE) as the official representative of the (ADMINISTERING AGENCY) to accept funds for the Environmental Cleanup, Tier 1 Grant Program for (PROJECT NAME).

BE IT FURTHER RESOLVED that the City/County of \_\_\_\_\_\_ agrees to fund its share of the project costs and any additional costs over the identified programmed amount.



#### **Eligible Expenditures**

- Tier 1 projects must meet the transportation nexus as outlined previously in this chapter.
- Project X funds must be for capital improvements.
- For <u>Tier 1, construction support construction management, project management</u> and final design (for Project X Tier 1 projects only), combined costs cannot exceed <u>2015</u> percent (<u>2015</u>%) of <u>the M2 grant subject to match requirement.total</u> construction cost.
- Project X funds can only be used for facilities that are in public ownership for public use; however, water quality improvements on private property, which are connected to municipal separate storm sewer systems, are eligible if part of a right of way agreement (For example, a homeowner association can coordinate through an eligible agency for funding if the proposed project is connected to a public facility). Administering agencies shall provide supporting documentation to justify improvements on private property.
- Reducing volume of surface flows is an integral factor of improving water quality, therefore, projects that have water-saving features (i.e., drip systems) are eligible for funding consideration.

## Ineligible Expenditures

- O&M costs are not eligible expenditures. O&M costs cannot be utilized as a source of matching funds.
- Project X funds are not to be used for planning but can be used for final design, subject to the restrictions above.
- Expenditures prior to the grantee executed letter agreement date cannot be considered eligible for funding or match.
- Landscaping installation and replacement are not eligible for funding consideration.
- Replacement of equipment funded with Project X funds that is still within its anticipated useful life (based on manufacturer's specifications).
- Capital equipment purchases related to regular on-going street maintenance efforts, including, but not limited to: trash receptacles, vacuum trucks and/or equipment, street sweepers, signage, etc.

## **Reporting and Reimbursement**

A final report must be filed within 180 days of the project being completed with information as shown in Form 10-16. See Chapter 9 for the process and requirements regarding reimbursements and reporting for the Tier 1 Grant Program.



Additionally, an exception to Precept #36: Agencies may appeal to the ECAC and the OCTA Board on any issues that the agency and OCTA cannot resolve, as such are the reviewing and approving bodies, respectively, for this program.

#### **Technical and/or Field Review**

Once an agency submits a final report for a project, OCTA shall review the report for compliance with the CTFP guidelines and may conduct a field review. OCTA will use the project cost estimate forms submitted with the application and revised where appropriate, project accounting records and the final report as the primary items to conduct the review. Agencies must maintain separate records for projects (i.e., expenditures, interest) to ensure compliance. Only CTFP eligible items listed on a project's cost estimate form will be reimbursed. See Chapter 10 for independent audit requirements beyond the technical and/or field review.

#### **Additional Information**

Questions regarding these procedures and criteria should be directed to:

By mail: Adrian Salazar Orange County Transportation Authority P.O. Box 14184 Orange, CA 92863-1584 Tel: (714) 560-5363 In person: Orange County Transportation Authority 600 South Main Street Orange, CA 92863-1584

Via email: asalazar@octa.net



## Tier 2 Grant Program

The Tier 2 Grant Program consists of funding larger scale, potentially multi-jurisdictional, capital-intensive structural treatment BMP projects. Proposed projects will be evaluated based on their water quality improvement benefits and cost-effectiveness under the scoring criteria guidelines. Examples of large-scale BMPs include constructed wetlands, detention/infiltration basins and other large BMPs that mitigate litter and debris, heavy metals, organic chemicals, sediment, nutrients, and other transportation-related pollutants. Funds will be awarded through a competitive grant process geared towards awarding funds to the highest scoring, most cost-effective projects.

For the 2024 call for projects (call), applicants will use a web-based platform called OC Stormwater Tools (OCST) as part of the application process. The OCST platform was originally developed by Orange County Public Works (OCPW). The OCST platform has been in use for over five years supporting Orange County cities and the County of Orange in managing stormwater BMP inventories, establishing facility delineations, and modeling the performance of the BMPs. It is maintained by OCPW. In 2022, OCTA and OCPW partnered to develop the Planning Module in OCST. The OCST Planning Module allows users to access mapping layers to view priority areas, evaluate the performance of candidate BMPs, and submit selected projects for consideration in the Tier 2 Grant Program, in combination with traditional application forms. Use of the OCST Planning Module to submit the project drainage area and facility design information is a requirement for Tier 2 funding applicants.

## **Pre-Application Process**

In order to facilitate a jurisdiction's best use of Project X funds, Tier 2 applicants may engage in a pre-application process with OCTA staff to assist jurisdictions in project planning, proposal and cost estimate development, and determination of likely projected competitiveness in the scoring criteria. The pre-application timeframe is defined as the time between the initiation of the call and one week prior to the application deadline date. After the call deadline and submittal of the grant application, applicants will not be able to change the content of their application or scope of the project.

## **Eligible Applicants**

Project X funds can be used to implement transportation-related water quality improvement projects to assist Orange County cities and the County of Orange meet federal Clean Water Act standards for urban runoff. Applicants eligible for Project X funds include the 34 Orange County cities plus the County of Orange. Eligible applicants must meet the transportation requirements discussed in the M2 Ordinance.



For Tier 2 multi-agency collaborations, eligible jurisdictions may partner with other entities such as special districts and non-profits, but the lead agency must be an M2 eligible jurisdiction.

Third parties, such as water and wastewater public entities, environmental resource organizations, non-profit 501(c) environmental institutions, and homeowners' associations cannot act as the lead agency for a proposed project, however; these agencies can coordinate with an M2 eligible Orange County city and/or the County of Orange to submit a project application. All project partners must contribute to the project in some capacity (i.e., monetary contribution, time contribution, etc.).

Two or more agencies may participate in a project. If a joint application among agencies and/or an application is submitted for the benefit of third-party entities is submitted, a preliminary agreement with joint or third-party entities must be provided as part of the application. In order to meet M2 Ordinance requirements, an eligible applicant must be the lead agency for the funding application. If a project includes more than one jurisdiction and is being submitted as a joint application, one agency shall act as the lead agency and must provide a resolution of support from the partnering agency. In addition, the applicant shall provide a schedule by which the lead agency will obtain a final agreement with a third party. The final agreement must be executed prior to contract award date.

Each eligible jurisdiction must meet the eligibility criteria as set forth in Chapter 1 of the Comprehensive Transportation Funding Program (CTFP) Guidelines. For example, to apply for CTFP funding, local agencies must fulfill an annual eligibility process. Eligibility packages are due to OCTA by June 30 of each year. The M2 Eligibility Preparation Manual outlines the eligibility requirements in detail.

In order for an applicant to accept Project X funding for their proposed project, OCTA has certain requirements that must be met. These requirements include adhering to the OCTA CTFP Guidelines; meeting a ten-year BMP Operations and Maintenance (O&M) commitment; and commitment to maintain and monitor the project commensurate with the design life.

#### **Project Programming**

The Tier 2 Grant Program is designed to be consistent with Chapter 2 of the CTFP Guidelines regarding the provisions below:

- Program Consolidation
- Sequential Programming Process
- Funding Projections
- Project Cost Escalation
- Programming Adjustments
- Project Readiness



- Programming Policies
- Schedule Change Requests
- Timely-Use of Funds
- Project Advancements
- Semi-Annual Review

Refer to Chapter 2 for explanations of the above provisions.

## **Funding Estimates**

Approximately \$15 million is available for the 2024 Tier 2 call. The maximum amount for the Tier 2 Grant Program is \$2.5 million per project. The maximum amount that an eligible local agency can receive in this funding period is \$2.5 million.

## 2024 Tier 2 Call Implementation Timeline

The Tier 2 call will be open for 90 days. 2024 Tier 2 call applications must be received by OCTA **no later than 5:00 PM on Thursday, May 16, 2024**. OCTA is seeking applications for projects, which can be awarded no later than December 31, 2025. Funds will become available upon execution of a letter agreement. Projects that do not award construction contracts by December 31, 2025 will not be considered.

After Tier 2 applications are reviewed by OCTA staff for completeness and accuracy, an evaluation panel will review and rank projects. Following review and recommendation by the ECAC, a recommended priority list of projects will be presented to the OCTA Board for approval. Funding amounts allocated for projects are final once approved by the OCTA Board. No additional funds will be allocated to the project. Grantees are responsible for any costs exceeding the allocated amount.

## Matching Funds

For the Tier 2 Grant Program, a minimum local match of fifty percent (50%) of the eligible project phase cost is required. The matching funds shall be provided by cash contributions. Previously completed phases of a project may not be attributed to the match. Prior expenditures cannot be used as matching funds. There is a potential to reduce matching funds up to 15 percent (15%) for project readiness (at time of application submittal) as follows:

- Environmental (5%): The environmental document has been completed and certified.
- Design (5%): The project has completed 100% design plans.
- Right of Way (5%): This reduction applies to only those projects that require right of way acquisition, and acquisition has been completed.

If a joint application among agencies and/or third-party project partners is submitted,



matching funds documentation must clearly identify the entity providing the funds for each line item in the matching funds description. Additionally, preliminary agreements are required to be submitted with the grant application that contains the matching funds commitments from a supporting agency.

Matching rate commitments identified in the project grant application shall remain constant throughout the project. Match rate commitments may not be reduced for any reason.

#### **Operations and Maintenance**

Applicants must submit a draft BMP O&M Plan covering a minimum of ten years after project completion. The BMP O&M Plan must document (through the resolution) project O&M financial commitment and sustainability for ten years. Applicants must include project assessment and monitoring of performance as part of the O&M Plan. OCTA may request to review this plan from time to time.

For guidance, please refer to Section 2.8 and Appendix G of the Technical Guidance Document for the Preparation of Conceptual/Preliminary and/or Project Water Quality Management Plans at:

https://ocgov.app.box.com/v/SDR-WQIP-Clearinghouse/file/252490400944

#### **Eligible Expenditures**

- Tier 2 projects must meet the transportation nexus as outlined previously in this chapter.
- Project X funds are designed to fund capital improvements. Tier 2 funds are designed to be strictly used for project construction costs, although up to ten percent (10%) of the total grant may be used for preliminary project design, environmental, and engineering costs.
- For Tier 2, construction <u>support management and project management</u> cannot exceed <u>2015</u> percent (<u>2015</u>%) of the-<u>M2 grant subject to match requirement total</u> <u>construction costs</u>.
- Project X funds can only be used for facilities that are in public ownership for public use; however, water quality improvements on private property, which are connected to municipal separate storm sewer systems, are eligible if part of a right of way agreement (For example, a homeowner's association coordinate through an eligible agency for funding if the proposed project is connected to a public facility). Agencies shall provide supporting documentation to justify improvements on private property.

#### Ineligible Expenditures (including, but not limited to)

• Non-capital expenses for enhancements such as education, recreation, etc.



- Expenditures prior to letter agreement execution
- Amenities such as benches, lighting, signage, waste receptacles, etc.
- Landscaping and vegetation not directly related to improving water quality (i.e., ornamental shrubs, trees)
- Irrigation (sprinklers or drip systems) not directly related to plant establishment of water quality features
- Trails/sidewalks, unless contributing to water quality improvement
- 0&M
- Planning activities beyond ten percent (10%) of grant
- Replacement of existing water quality features still within anticipated useful life (based on manufacturer's specifications).

#### Reimbursements

For the Tier 2 Grant Program, OCTA will typically release funds through two payments. The initial payment will constitute 75 percent (75%) of the <u>CFTP grant share of the</u> contract award or <u>grant programmed</u> amount at time of award, whichever is lower. OCTA will disburse the final payment, approximately 25 percent (25%) of eligible funds, after approval of the final report. Further information on reimbursements can be found within Chapter 9 of the CTFP Guidelines.

Additionally, administering agencies must commit to cover any future cost overruns if the project is underfunded. Any work not eligible for Project X reimbursement must be funded through other means by the project applicant and cannot count as match. These non-eligible items should not be included in the cost estimate breakdown in the application.

## Scope Reductions and Cost Savings

Any proposed scope reductions of an approved project must be submitted to OCTA to ensure consistency with the Tier 2 Grant Program requirements. If the proposed scope reduction is approved by OCTA, cost savings will be proportionally shared between OCTA and the grantee. A reduction in Project X funds must be applied proportionally to maintain the approved local match percentage. All cost savings will be returned to the Tier 2 Grant Program for reallocation to subsequent calls.

## Tier 2 Selection Criteria

OCTA will evaluate all proposals that meet the mandatory prerequisites based on competitive selection criteria (Exhibit 11-3) with the following categories:

- Problem and source identification
- Project design
- Project implementation and readiness
- Project benefits



• Performance metrics

Each proposal can receive a maximum of 100 points. Tier 2 selection criteria include both technical scoring criteria –70 percent (70%) weighting – and non-technical scoring criteria –30 percent (30%) weighting.

A focus on several overarching concepts is emphasized in the funding guidelines and scoring criteria:

- Focus on a clear and measurable transportation nexus, defined as total lane miles in the project catchment area, as defined by the MPAH
- Priority in the scoring criteria is given to projects in areas of highest water quality need, as established by predicted pollutant loading, receiving water monitoring, and the extent of impairment of receiving waters (i.e., higher priority given to 303(d) listed water bodies or project in a water quality plan)
- Quantification of project benefits where possible in terms of a load reduction metric (pollutants or water volumes)
- Emphasis on cost beneficial projects
- Emphasis on project readiness, and ability to leverage funding
- Emphasis on other regional and environmental benefits
- Emphasis on multi-jurisdictional and public benefits

## **Application Process**

The technical scoring will be calculated wholly within the OCST Planning Module. The Tier 2 Grant Application Form (available electronically from OCTA) is required to evaluate general project information, funding, and to score non-technical project components. See Exhibit 11-3 for Tier 2 Scoring Criteria.

The applicant will be required to enter the technical project information into the OCST Planning Module (https://planning.ocstormwatertools.org/), populate the project with attributes necessary to quantify performance, and elect to share the project with OCTA within the Planning Module.

## **OCST Planning Module Project Entry**

Complete the workflow for adding the project in the OCST Planning Module. The Planning Module Project workflow includes the following steps:

- 1. Log in to <a href="https://planning.ocstormwatertools.org/">https://planning.ocstormwatertools.org/</a>. If a user is not yet registered in this system, use the "Create Account" button to set username and password; permission to act on behalf of a city or the County will be assigned by the system administrators.
- 2. Under "Quick Actions", select "Add a Project".



- 3. Complete the Project Basics form using the same project name as in the Application Form. Enter project information such as Project Name, Description, and Primary Contact Person. Check the box to compute metrics for the OCTA M2 Tier 2 Grant Program.
- 4. Select "OCTA M2 Tier 2 Grant Program" to view scores (this does not enable sharing with OCTA, it will just calculate scoring metrics for the project for applicant review).
- 5. On the "Stormwater Treatments / Proposed Treatment BMPs" page, enter BMP type and location, and modeling attributes (a set of key design parameters used to estimate performance). More than one BMP can be entered within a project.
- 6. On the "Stormwater Treatments / Delineations" page, define the upstream delineation using the web map.
- 7. On the "Stormwater Treatments / Modeled Performance and Grant Metrics" page, select "Calculate" to review modeling results and preliminary grant scoring metrics for the project.
- 8. Review results.
- 9. On the "Review and Share" page, click the button to "Share" the project with the OCTA M2 Tier 2 Grant Program. This will add the project to the grant application reviewers dashboard. While a project is being shared it cannot be edited.

If an applicant believes an edit is needed, or if a change is requested by OCTA, the applicant may "Revoke" the project sharing status, make the edit, and re-share the project. Projects must be shared with the OCTA M2 Tier 2 Grant Program before the call for projects closes in order for the application to be considered eligible for funding.

**Important Note:** All Tier 2 score metrics computed by the Planning Module are preliminary. Final project scores will be calculated by OCTA after the call is closed, including comparisons between submitted projects.

In addition to entering project information into the OCST Planning Module and the Tier 2 Grant Application Form, the following items are required to be included within the submitted proposal:

- Project design or concept drawings, including preliminary design calculations, of proposed BMP. This should clearly justify the modeling attributes entered into the OCST Planning Module.
- Environmental Document (if applicable)
- Preliminary Cooperative Agreement(s) with joint and/or third-party entities (if applicable)
- Project Cost Estimate
- Maps
- Project site photos



- Project master schedule
- City Council resolution specific to the project and funding commitment must be approved by the local jurisdiction's governing body prior to the Board approval of grant funds. A sample resolution is included as Exhibit 11-4. Local agencies, at a minimum, must include items a-I. The mechanism selected shall serve as a formal request for CTFP funds and states that matching funds will be provided by the agency. A final resolution authorizing a request for funding consideration with a commitment of local match funding must be provided with the project application. If a draft copy of the resolution is provided, the local agency must also provide the date the resolution will be finalized by the local agency's governing body. A final copy of the City Council approved resolution must be provided at least four (4) weeks PRIOR to the consideration of programming recommendations by OCTA's Board.
- 10-year draft BMP O&M Plan

For the Tier 2 Grant Program, one unbound original and one electronic copy of the complete application form and supporting documentation materials must be submitted to OCTA by the application deadline. Electronic application materials can be submitted via email as an attachment, or via a link to an online storage device site, such as DropBox or OneDrive. Submittal via USB drive is allowed. CD/DVD files will not be accepted.

There is no maximum length for proposals. All pages must be numbered and printed on  $8 \ 1/2 \ x \ 11$  sheets of white paper. Use separate sheets of paper if necessary. Maps and drawings can be included on  $11 \ x \ 17$  sheets, folded into the proposal. *The original proposal should be left unbound for reproduction purposes.* 

Application materials are to be submitted by the call for projects deadline to the following OCTA staff email and via hardcopy by mail or in person:

Adrian Salazar Orange County Transportation Authority <u>asalazar@octa.net</u> By mail: Adrian Salazar Orange County Transportation Authority P.O. Box 14184 Orange, CA 92863-1584

In person: Orange County Transportation Authority 600 South Main Street Orange, CA 92863-1584



Tel: (714) 560-5363

#### Note: if submitting via email, please note that certain attachments may be subject to file size or file type restrictions, which may prevent emails from being successfully sent to OCTA. OCTA staff will provide a confirmation email that the application was successfully received by the deadline.

Applications are considered final once the electronic application has been submitted. OCTA will document the submittal date and time and download the files for storage and application review. Any applications that do not contain all required information and documentation will be disqualified. Revisions may be allowed if changes are made prior to the application deadline.

#### **Reporting and Reimbursement**

The Tier 2 Grant Program is consistent with Chapter 9 of the CTFP Guidelines regarding the process and requirements of reimbursements and reporting including semi-annual reviews. Upon completion of project construction, a 10-year final BMP O&M Plan is required to be submitted along with the final report.

Additionally, an exception to Precept #39: Agencies may appeal to the ECAC and the OCTA Board on any issues that the agency and OCTA cannot resolve.

#### Technical and/or Field Review

Once an agency submits a final report for a project, OCTA shall review the report for compliance with the CTFP Guidelines and may conduct a field review. OCTA will use the project cost estimate forms submitted with the application and revised where appropriate, project accounting records and the final report as the primary items to conduct the review. Agencies must maintain separate records for projects (i.e., expenditures, interest) to ensure compliance. Only CTFP eligible items listed on a project's cost estimate form will be reimbursed. See Chapter 10 for independent audit requirements beyond the technical and/or field review.



	Tier 2 Scoring Criteria		
<b>Technical Scoring – 70 points</b> (Points awarded based on scoring metrics computed within OCST Planning Module)			
Scoring Metric	Description	Points	
Transportation Priority Index (TPI)	The TPI is developed based on density of roadway lane miles within pre-defined catchment areas.	5	
WQ Need Analysis	WQ Need is based on the presence of TMDLs and 303(d) list impairments, as well as receiving water quality monitoring data.	40	
BMP Performance	BMP performance is a normalized score based on the total inflow volume, Water Quality Load Reduction Index, the ratio of wet to dry weather pollutant load reduction, and project cost.	25	
	<b>Ion-technical Scoring – 30 points</b> ded based upon information provided by applicant)		
Multiple Benefits <ul> <li>Drainage</li> <li>Recreation</li> <li>Habitat</li> <li>Water Resources</li> </ul>	Describe the benefits of the proposed project above and beyond water quality improvement (load reduction benefit).	10	
Cost/Benefit	Describe how the project is designed to maximize benefits while reducing costs, such as by aligning with parallel project efforts in the region and/or obtaining additional sources of funding beyond the minimum required match.	10	
Regional Benefit	Describe how the proposed project would provide a regional benefit.	5	
Project Readiness	Describe the proposed project's readiness with regard to concept development, cost estimates, design, environmental compliance, and construction documents.	5	
	Total	100	

# Exhibit 11-3 Tier 2 Scoring Criteria



#### Exhibit 11-4 SAMPLE AGENCY RESOLUTION REQUESTING FUNDS FOR PROPOSED PROJECT

RESOLUTION NO.

#### A RESOLUTION OF THE CITY COUNCIL/BOARD OF THE CITY/COUNTY OF \_\_\_\_\_\_ AUTHORIZING AN APPLICATION FOR FUNDS FOR THE ENVIRONMENTAL CLEANUP, TIER 2 GRANT PROGRAM UNDER ORANGE COUNTY LOCAL TRANSPORTATION ORDINANCE NO. 3 FOR

(NAME OF PROPOSAL) PROJECT.

(a) WHEREAS, Orange County Local Transportation Ordinance No. 3, dated July 24, 2006, and is known and cited as the Renewed Measure M Transportation Ordinance and Investment Plan makes funds available through the Environmental Cleanup Program to help protect Orange County beaches and waterways from transportation-generated pollution (urban runoff) and improve overall water quality; and

(b) WHEREAS, the Environmental Cleanup, Tier 2 Grant Program consists of funding regional, potentially multi-jurisdictional, capital-intensive projects, such as constructed wetlands, detention/infiltration basins and bioswales, which mitigate pollutants including litter and debris, heavy metals, organic chemicals, sediment, and nutrients; and

(c) WHEREAS, OCTA has established the procedures and criteria for reviewing proposals; and

(d) WHEREAS, (ADMINISTERING AGENCY) possesses authority to nominate water quality improvement projects that have a transportation pollution nexus to finance and construct the proposed project; and

(e) WHEREAS, by formal action the (GOVERNING BODY) authorizes the nomination of (NAME OF PROPOSAL), including all understanding and assurances contained therein, and authorizes the person identified as the official representative of the (ADMINISTERING AGENCY) to act in connection with the nomination and to provide such additional information as may be required; and

(f) WHEREAS, the (ADMINISTERING AGENCY) will maintain and operate the equipment acquired and installed; and

(g) WHEREAS, the (ADMINISTERING AGENCY) will give OCTA's representatives access to and the right to examine all records, books, papers or documents related to the funded Tier 2 Grant Project; and

(h) WHEREAS, the (ADMINISTERING AGENCY) will cause work on the project to be commenced within a reasonable time after receipt of notification from OCTA and that the project will be carried to completion with reasonable diligence; and

(i) WHEREAS, the (ADMINISTERING AGENCY) will comply where applicable with provisions of the California Environmental Quality Act, the National Environmental Policy Act, the American with Disabilities Act, and any other federal, state, and/or local laws, rules and/or regulations; and

(j) WHEREAS, the (ADMINSTERING AGENCY) must include all projects funded by Net Revenues in the sevenyear Capital Improvement Program as part of the Renewed Measure M Ordinance eligibility requirement; and



(k) WHEREAS, the (ADMINSTERING AGENCY) authorizes a formal amendment to the seven-year Capital Improvement Program to add projects approved for funding upon approval from the Orange County Transportation Authority Board of Directors; and

(I) WHEREAS, the City/County of \_\_\_\_\_\_ is committing to a minimum match of up to 50% for the (PROJECT NAME) as required by the Orange County Comprehensive Transportation Funding Programs Guidelines.

NOW, THEREFORE, BE IT RESOLVED that the City/County of \_\_\_\_\_\_, hereby authorizes (NAME OF AGENCY REPRESENTATIVE) as the official representative of the (ADMINISTERING AGENCY) to accept funds for the Environmental Cleanup, Tier 2 Grant Program for (NAME OF PROPOSAL).

BE IT FURTHER RESOLVED that the City/County of \_\_\_\_\_\_, agrees to fund its share of the project costs and support any additional costs over the grant funding.



This page intentionally left blank