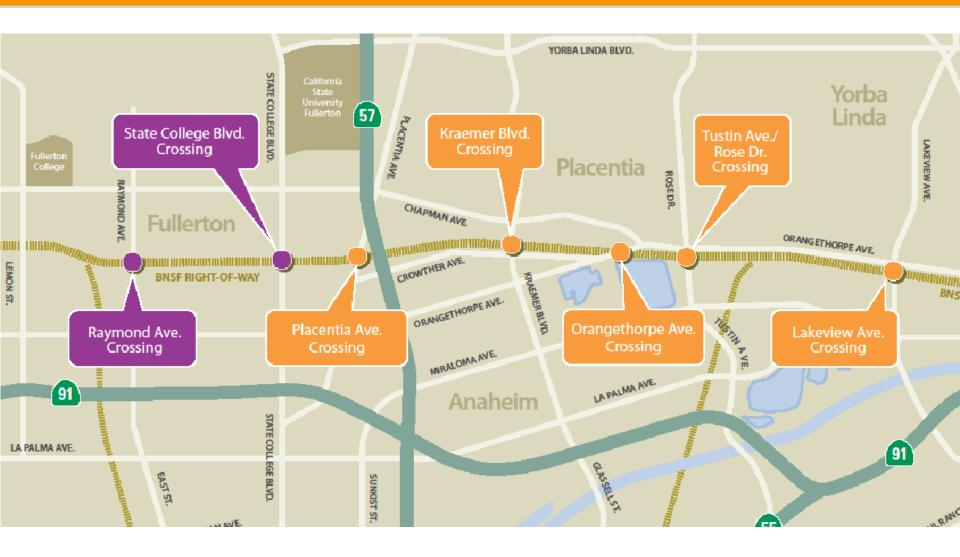
Adopt Resolutions of Necessity for the Raymond Avenue Railroad Grade Separation Project



Grade Separation Project Locations



Grade Separation Projects Overview



Raymond Avenue Grade Separation



Raymond Avenue Grade Separation



Raymond Avenue Grade Separation Project Design



Not to Scale, For Presentation Purposes Only

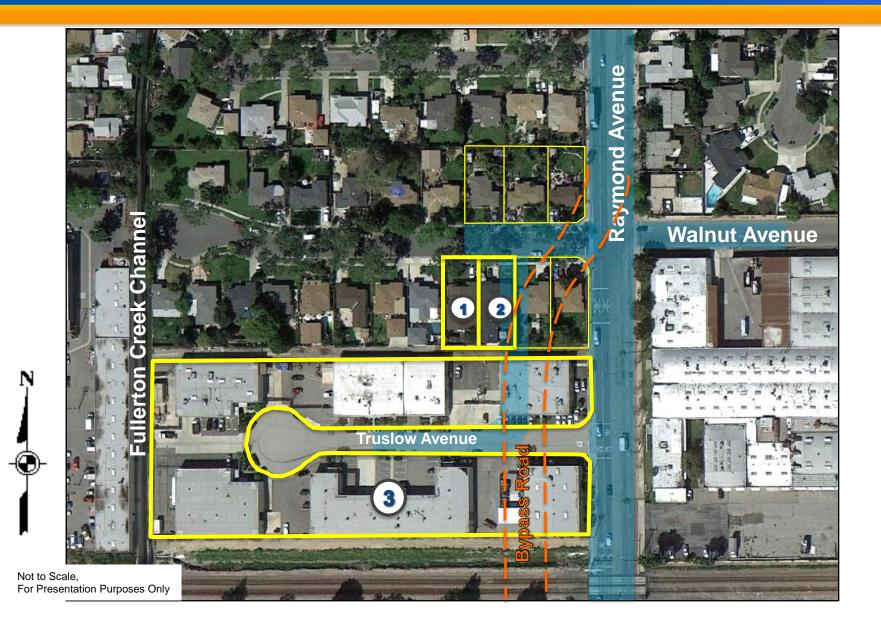
N

Project Impact Area



Continuous Temporary BNSF Track (Shoofly)

Northwest Quadrant





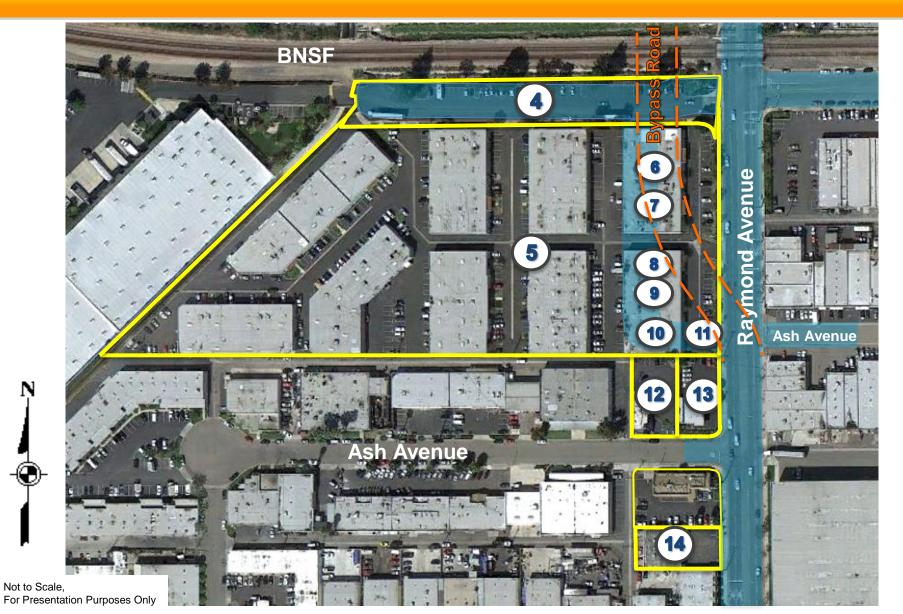
For Presentation Purposes Only



For Presentation Purposes Only



Southwest Quadrant



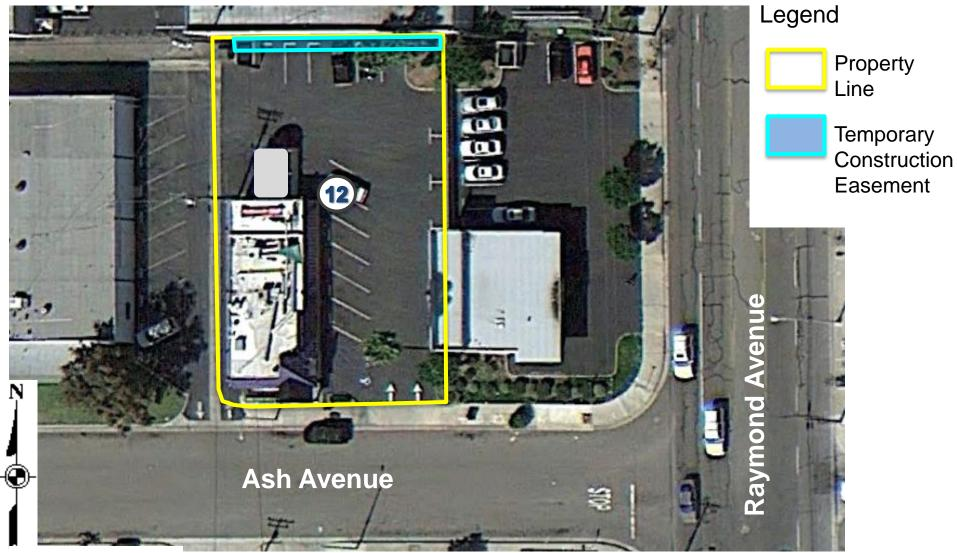


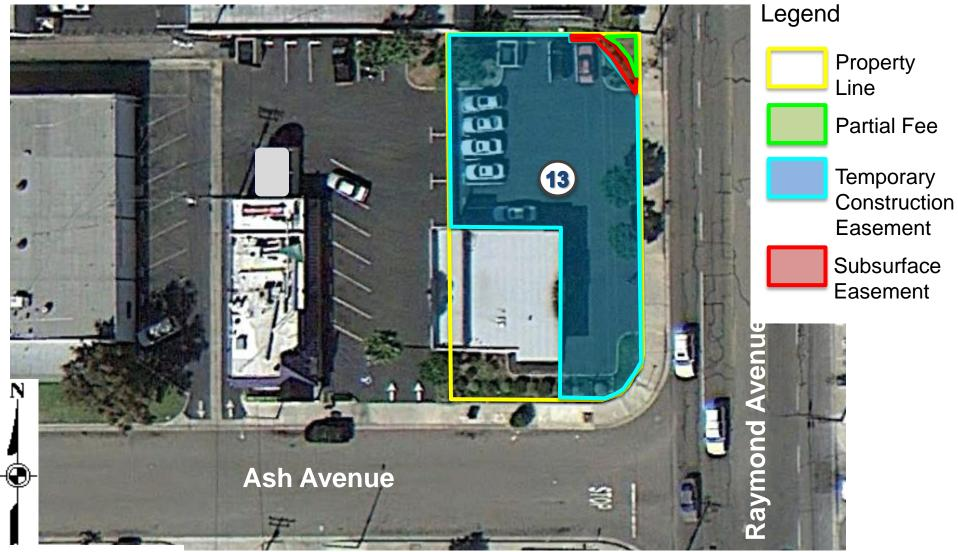
Not to Scale, For Presentation Purposes Only



Resolutions of Necessity Nos.2013-115
2013-116
2013-116
2013-1172013-118
2013-119
2013-120









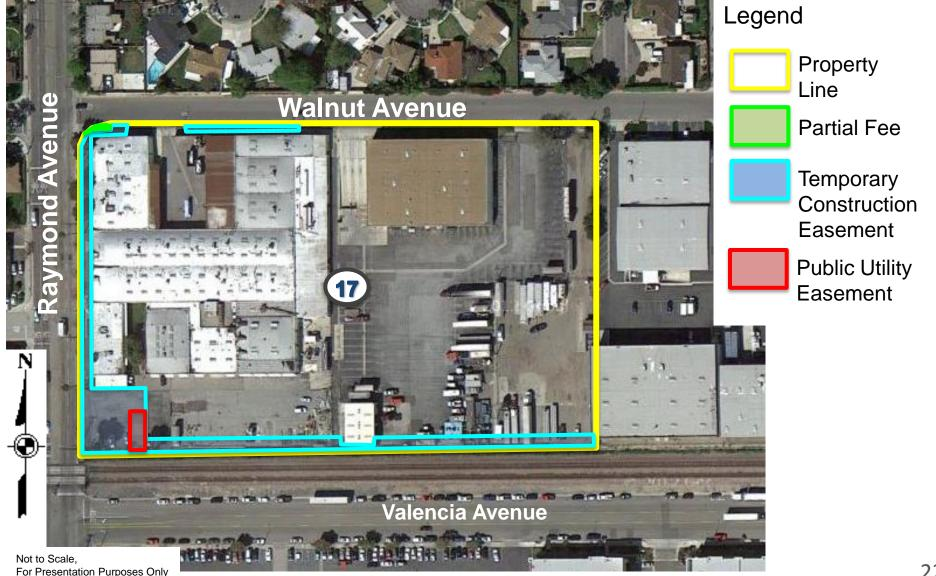
Northeast Quadrant



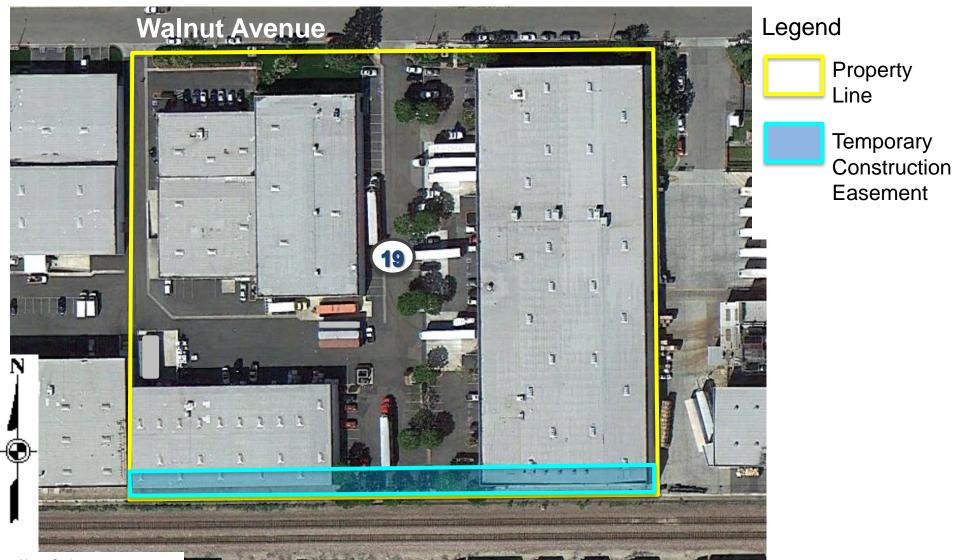


For Presentation Purposes Only

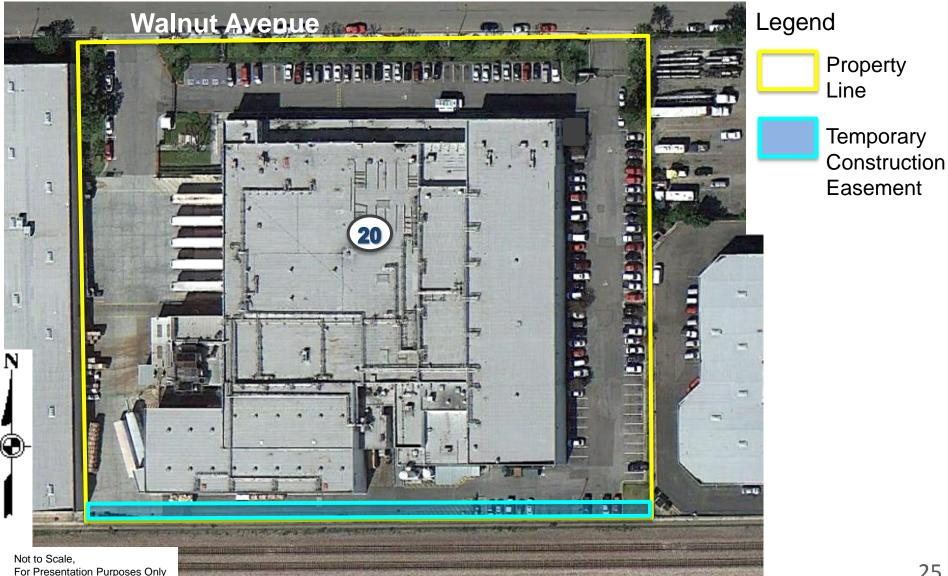






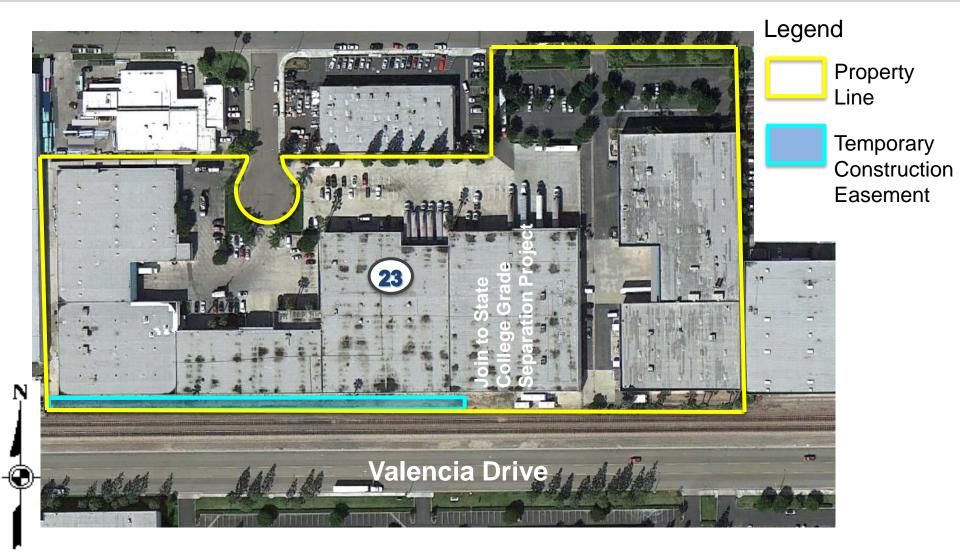


Not to Scale, For Presentation Purposes Only











Southeast Quadrant









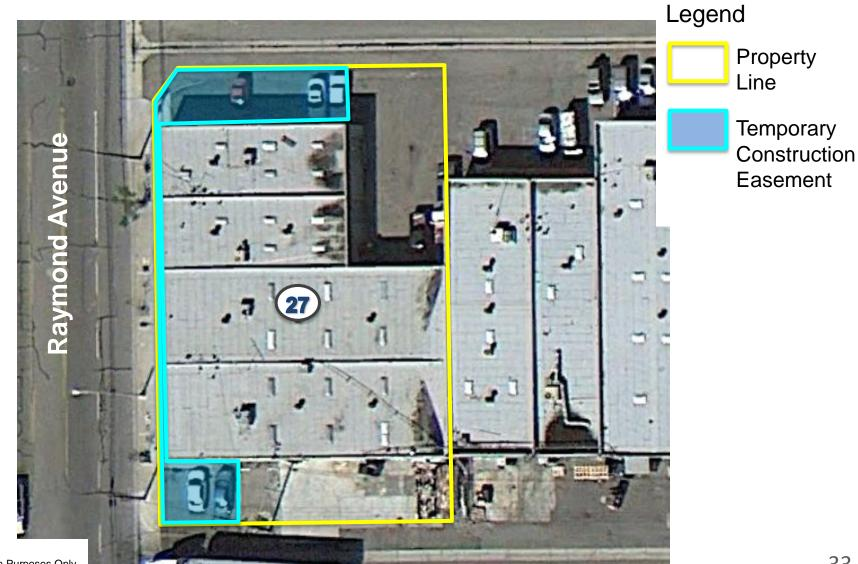
Not to Scale, For Presentation Purposes Only

Ν



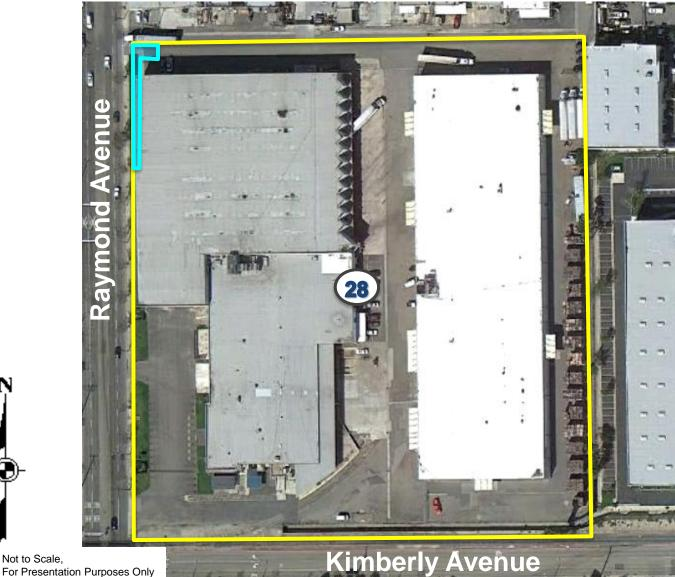
Not to Scale, For Presentation Purposes Only

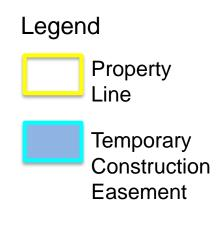
N



Not to Scale, For Presentation Purposes Only

N





Not to Scale,



Summary

- 1. The public interest and necessity require the proposed project.
- 2. The proposed project is planned in a manner that will be most compatible with the greatest public good and the least private injury.
- 3. The property is necessary for the proposed project.
- 4. An offer to acquire the property in compliance with Government Code Section 7267.2 has been made to the owner of record.