

# AGENDA

- 1. Welcome
- 2. Pledge of Allegiance
- 3. Approval of Minutes/Attendance Report for September 12, 2023
- 4. Action Items
  - A. Annual Eligibility Review Subcommittee Eligibility Review Andrew Ramirez, *Annual Eligibility Subcommittee Chair* Recommended Action: Receive and Review
  - B. M2 Quarterly Revenue & Expenditure Report (September) Sean Murdock, *Director, Finance and Administration* Recommended Action: Receive and File

# 5. Presentation Items

- A. TOC Request for Compliance Audit OCTA Board Action Janet Sutter, *Executive Director, Internal Audit*
- B. Amendment to the OCLTA Measure M2 Ordinance No. 3 Andy Oftelie, *Chief Financial Officer, Finance and Administration* Kia Mortazavi, *Executive Director, Planning*
- C. Sales Tax Forecast Sean Murdock, *Director, Finance and Administration*
- D. Measure M2 2023: Next 10 Delivery Plan Francesca Ching, *Measure M Program Manager*

# 6. OCTA Staff Updates (5 Minutes)

- A. I-405 Improvement Project Christina Byrne, Department Manager, Public Outreach
- B. Staff Liaison Update Alice Rogan, *Director, Marketing and Public Outreach*
- 7. Annual Eligibility Review Subcommittee Report
- 8. Audit Subcommittee Report
- 9. Environmental Oversight Committee Report
- **10. Committee Member Reports**
- 11. Public Comments\*

# 12. Adjournment

The next meeting will be held on March 12, 2024 at 5pm

Agenda Descriptions: The Agenda descriptions are intended to give notice to members of the public of a general summary of items of business to be transacted or discussed.

Public Comments: At this time, members of the public may address the Taxpayer Oversight Committee (TOC) regarding any items within the subject matter jurisdiction of the TOC, provided that no action may be taken on off-agenda items unless authorized by law. Comments shall be limited to three (3) minutes per person, unless different time limits are set by the Chairman, subject to the approval of the TOC.

Any person with a disability who requires a modification or accommodation in order to participate in this meeting should contact the OCTA at (714) 560 5611, no less than two (2) business days prior to this meeting to enable OCTA to make reasonable arrangements to assure accessibility to this meeting.

# Information Items

Measure M2 Taxpayer Oversight Committee



# **INFORMATION ITEMS**

	Staff Report Title	Board Meeting Date
1.	Environmental Mitigation Program Endowment Fund Investment Report for June 30, 2023	September 25, 2023
2.	Measure M2 Quarterly Progress Report for the Period of April 2023 Through June 2023	September 25, 2023
3.	Measure M2 Next 10 Delivery Plan: Market Conditions Key Indicators Analysis and Forecast	October 9, 2023
4.	OC Streetcar Project Quarterly Update	October 23, 2023
5.	First Quarter Fiscal Year 2023-24 Capital Action Plan Performance Metrics	November 13, 2023
6.	Agreement with Grand Jurors Association of Orange County for Recruitment Services for Measure M2 Taxpayer Oversight Committee	November 13, 2023
7.	2024 Project V Community-Based Transit/Circulators Program Guidelines and Call for Projects	November 13, 2023

Measure M2 Taxpayer Oversight Committee Orange County Transportation Authority 550 S. Main Street, Orange CA, Room 07 September 12, 2023 @ 5:00 p.m.

# **MEETING MINUTES**

# **Committee Members Present:**

Andrew Hamilton, Auditor-Controller Ajay Khetani, Fourth District Representative Andrew Ramirez, First District Representative Mark W. Eisenberg, Fifth District Representative Mark Kizzar, Second District Representative Michael Neben, Third District Representative Monica Shin, First District Representative Shannon O'Toole, Fifth District Representative

# **Committee Members Absent:**

Kirk Watilo, Third District Representative Naresh D. Patel, First District Representative

# **Orange County Transportation Authority Staff Present:**

Alice Rogan, Director, Marketing and Public Outreach Andrew Oftelie, Chief Financial Officer, Finance and Administration Christina Byrne, Department Manager, Public Outreach Francesca Ching, Measure M Program Manager Janet Sutter, Executive Director, Internal Audit Kia Mortazavi, Executive Director of Planning Marissa Espino, Public Outreach Section Manager

# Woodruff & Smart

James Donich, OCTA General Counsel

# 1. Welcome

Chair Andrew Hamilton called the Orange County Transportation Authority (OCTA) Taxpayer Oversight Committee (TOC) meeting to order.

# 2. Pledge of Allegiance

Shannon O'Toole led the Pledge of Allegiance

# 3. Approval of Minutes/Attendance Report for July 11, 2023

A motion was made by Michael Neben to approve the July 11, 2023 TOC Minutes/Attendance Report with two corrections to the spelling of his name. Motion was seconded by Shannon O'Toole. Motion carried.

# 4. Action Items

A. Rescind Direction on Action Item 4A from July 11, 2023.

Andrew Hamilton, Taxpayer Oversight Committee Chair, provided background on the previous motions passed by the committee at the July 11, 2023 meeting.

Mr. Hamilton commented that staff was supporting this item which, if passed, will go to the Finance and Administration (F&A) Committee. James Donich responded that staff cannot support or give the impression of supporting an action. Staff can take it to the OCTA Board. OCTA staff cannot agree or approve anything. Mr. Hamilton then clarified that staff is supporting taking it forward if passed.

Mr. Hamilton commented that a motion for all three related items could be taken together (Agenda Action Items 4A, 4B, 4C). Shannon O'Toole responded she had several questions as she was not at the last meeting.

Shannon O'Toole commented that she is a retired Executive Director for HUD (Housing and Urban Development) who managed compliance audits and is seeking to understand the scope of work that is in place, what is being done now and why we need to do something in addition to that.

Shannon O'Toole said she was trying to understand the reach of the committee and the reports that have come through the Audit Subcommittee. To her knowledge, these reports have been approved. She does not want to be redundant in adding another layer, time, or expense.

Monica Shin commented that she feels this is extra cost and not necessarily needed. There is a good history of all parties acting in good faith. The finding for Cypress is indicative of the processes working; it is not necessary for an auditing firm to come in and help in that way.

Mr. Hamilton commented that the Measure says an independent outside audit is needed to ensure voter mandates are met and to protect this fund against cheaters. James Donich responded that Mr. Hamilton did properly cite the section of the Transportation Investment Plan, but it is specifically stating an independent outside audit the OCLTA fund, which is the financial statement audit. It does not state an independent outside compliance audit is required. There is a certain misinterpretation there.

Discussion among committee members and staff related to the Triennial Report began as Monica Shin commented that the report reflected that the TOC had been performing their responsibilities and certifying the monies had been spent in accordance with the plan. Mr. Hamilton responded this was a performance audit and not a compliance audit.

Alice Rogan commented that the TOC had approved a limited compliance audit at the last meeting and Shannon O'Toole commented that the agenda today was rescinding that. Mr. Hamilton responded that the actions today were to clear up any potential confusion between what was passed at the July 11, 2023 meeting and the Audit Charter.

Committee Members and OCTA staff discussed the potential cost of the audit and the budget. Janet Sutter provided the cost information obtained from the current auditor, Crowe, for the addition of the limited compliance audit for 2023 and for the estimate for a full compliance audit of time and expense. Additional information was provided on the budget for all of the audits performed in response to the question of the cost of the Financial Audit.

Mr. Hamilton asked for a motion to vote on the items bundled together. Shannon O'Toole asked for each item to be voted on separately. Mr. Hamilton stated it made more sense to take them all together. A discussion ensued about the need to have a limited compliance audit performed for year 2023, or to wait another year, and include the full compliance audit for year 2024 and annually thereafter.

Mark Kizzar commented that there are two certifications required, one being from the Chair. Mr. Hamilton was not in that role in the past. It was stated that the Audit Subcommittee does not have concerns about past compliance, but the Chair will not certify without this audit.

James Donich commented to move forward, take Item 4A separately, if that action passes to rescind, then items 4B and 4C can be considered by the committee. If Item 4A is not passed, then the action taken at the last committee would be in full force as the recommendation to OCTA F&A Committee.

Mark Eisenberg questioned if it would make more sense to vote on Items 4B and 4C first, and if passed rescind Item 4A. James Donich replied no, as you would then have two conflicting actions by the committee. The question is whether the committee wants to rescind the earlier action and replace with B and C.

Mark Eisenberg asked if they could bundle B and C. James Donich responded it did not appear there were committee members willing to. To move forward, see if the committee will rescind the action, Item 4A.

Mark Eisenberg asked how many votes were needed. James Donich responded with eight members present, you would need five affirmative votes.

Mark Eisenberg made a motion in respect to the Action Items identified under Item 4, that they be bundled and moved to pass 4A, 4B, 4C collectively. Mr. Hamilton called for a second. Monica Shin asked to clarify whether this was a motion to bundle. James Donich stated the motion is to approve A, B and C, as one bundle. Mr. Hamilton seconded the motion. The votes were 4 yes, 4 no. The motion failed.

Mark Kizzar made a motion to pass Action Item 4A. Rescind direction on Action Item 4A from July 11, 2023.

Michael Neben seconded the motion. The votes were 7 yes, Shannon O'Toole voted no. Motion passed.

B. Request to OCLTA for Provision of a Limited Measure M2 Compliance Audit for the Fiscal Year Ending 2023 and authorize contract amendment with Crowe LLP to conduct the Limited Measure M2 Compliance Audit for the Fiscal Year Ending 2023.

Mark Eisenberg made a motion to pass Action Item 4B. Mark Kizzar seconded the motion. Votes were 6 yes, Monica Shin voted no and Shannon O'Toole abstained. Motion passed.

C. Request to OCLTA for Provision of a Measure M2 Compliance Audit for Fiscal Years Ending 2024 and annually thereafter, consistent with current approved Audit Charter.

Mark Eisenberg made a motion to approve Action Item 4C. Monica Shin seconded the motion. Motion passed unanimously.

# 5. Presentation Items

A. Measure M2 Quarterly Progress Report (Q4) Francesca Ching, Measure M Program Manager presented the item.

# Committee Member Comments:

A committee member asked about the 7% of projects that were cancelled, why they were cancelled and who cancelled them, the cities, us or lack of compliance. Francesca Ching responded the cancelled projects were all initiated by the local jurisdictions; they are the ones that request the cancellation through the semi-annual review process, and we present them to the Board and they approve them. None are OCTA initiated.

A committee member asked if any of the projects that were cancelled received Measure M2 funds. Kia Mortazavi responded if a project is initiated and then cancelled, OCTA requests return of the funds.

A committee member asked when we give the cities M2 funds, whether there is a requirement that they use it as a percentage of their budget. Kia Mortazavi responded there are two things. We provide the cities with flexible dollars, called Local Fair Share required to be spent for transportation purposes. Additionally, there are competitive dollars which have a local matching fund requirement that ranges from 25 to 50 percent. If a project is cancelled, we ask for our share back.

A committee member asked when money is received back from a city what fund does it go into. Kia Mortazavi responded it goes into the source fund where it originated and is re-distributed for subsequent call for projects.

A committee member asked where the money is going for roads being built that have toll requirements, such as the 405 project where some Measure M money was spent. Kia Mortazavi responded no Measure M funds are being used on the toll components of the 405. The Measure M portion adds the general-purpose lane and the express lane component is being funded with toll revenue bonds and a TIFIA (Transportation Infrastructure Finance and Innovation Act) loan.

A committee member asked if OCTA issued the TIFIA loan. Andrew Oftelie responded it is a direct loan from the Federal Government.

A committee member asked who the borrower is. Andrew Oftelie responded the 405 Express Lanes Enterprise Fund is the borrower. The general-purpose lane is being paid for by Measure M and the Express Lanes are being paid for by the tolls collected. As there are no tolls being collected from the 405, we had to borrow for it from the Federal Government. Measure M has not been pledged to pay back the TIFIA loan, only the tolls collected from the 405 will pay back that loan.

A committee member asked what happens after the loan is paid off. Andrew Oftelie responded OCTA has tolling authority for 35 years after the start of revenue service, after that point it will be remitted back to Caltrans (California Department of Transportation) as the owner-operator and they will decide what to do.

# 6. OCTA Staff Updates

A I-405 Improvement Project Update Christina Byrne, Department Manager, Public Outreach presented the update.

# Committee Member Comments:

A committee member stated that the HOV lane on the 22 going west into the 405 looks like it will be a toll lane and asked whether the HOV lane disappears. Christina Byrne responded yes, the HOV lanes will be converted to two Express lanes.

B. Staff Liaison Update

Alice Rogan, Marketing and Public Outreach Director, commented that Janet Sutter asked for a committee member to volunteer to participate on the panel for the procurement of the selection of the external auditor. Andrew Hamilton and Monica Shin volunteered. Janet Sutter provided a timeline for the evaluation of proposals in November with meetings or interviews in the December timeframe. Mr. Hamilton asked for more information related to participation and Janet Sutter provided an overview of activities. Mr. Hamilton inquired if there was room for two members; however, Monica Shin deferred.

# 7. Annual Eligibility Review Subcommittee Report

There was no report.

# 8. Audit Subcommittee Report

There was no report.

# 9. Environmental Oversight Committee Report

Marissa Espino, Public Outreach provided the update.

There were no committee member comments.

# **10.** Committee Members Reports

A committee member requested the project lettering headers for each column be retained on the second page of the M2 Revenue and Expenditure Report.

# **11. Public Comments**

There were no public comments.

# 12. Adjournment

Chair Andrew Hamilton adjourned the meeting at 6:38 p.m.

The next meeting will be held on December 12, 2023 at 5 p.m.

# Taxpayer Oversight Committee Fiscal Year 2023-2024 Attendance Record

X = Present		E = Excused * = Absence Pending Approval						Inexcused Abs	= Resigned			
Meeting Date	11 July	Aug.	12 Sept.	Oct.	Nov.	12 Dec	Jan.	Feb.	12 March	Apr.	May	11 Jun.
Naresh D. Patel	Х		*									
Andrew Ramirez	Х		Х									
Monica Shin	Х		Х									
Mark Kizzar	E		Х									
Michael Neben	Х		Х									
Kirk Watilo	Х		*									
Rasik N. Patel	Х		*									
Ajay Khetani	Х		Х									
Shannon O'Toole	E		Х				_					
Mark W. Eisenberg	Х		Х									
Andrew Hamilton	Х		Х									

	Absences Pending Approval										
Meeting Date Name Reason											
September 12, 2023	Naresh D. Patel	Personal									
September 12, 2023	Kirk Watilo	Vacation									
September 12, 2023	Rasik N. Patel	Personal									

# Action Items



# December 12, 2023

То:	Taxpayer Oversight Committee
From:	Orange County Transportation Authority Staff
Subject:	Measure M2 Annual Eligibility Review

# Overview

The Measure M2 Ordinance requires all local agencies in Orange County to annually satisfy eligibility requirements to receive Measure M2 net revenues. The Annual Eligibility Review Subcommittee has convened and completed its review process for the current review cycle and required eligibility items are presented for the Taxpayer Oversight Committee confirmation of receipt and review.

# Recommendation

Affirm that the Taxpayer Oversight Committee has received and reviewed the Congestion Management Program, Local Signal Synchronization Plan, Mitigation Fee Program, and Pavement Management Plan submittals for applicable local jurisdictions in Orange County.

# Background

According to the Measure M2 (M2) Ordinance, the Taxpayer Oversight Committee (TOC) shall receive and review local jurisdictions' Congestion Management Program (CMP), Local Signal Synchronization Plan (LSSP), Mitigation Fee Program (MFP), Pavement Management Plan (PMP), and Expenditure Report submittals.

The Annual Eligibility Review (AER) Subcommittee has been designated by the TOC to first receive and review eligibility submittals with support from Orange County Transportation Authority (OCTA) staff to ensure that required documents have been submitted and reviewed. For this eligibility cycle, CMP, LSSP, MFP, and PMP submittals were due for review by the AER Subcommittee.

# Discussion

Local jurisdictions are required to annually submit eligibility packages by June 30th. For this eligibility cycle, OCTA staff reviewed local jurisdictions' CMP, LSSP, MFP, and PMP submittals to ensure timeliness and accuracy. Staff also worked closely with local jurisdictions to obtain additional information and/or back up materials as needed. For reference, the PMP submittal schedule is included as Attachment A<sup>1</sup>.

The AER Subcommittee convened on October 23, 2023, to discuss the required eligibility components and affirmed its receipt and review of all 35 local jurisdictions' CMP, LSSP, MFP, and PMP submittals consistent with M2 eligibility submittal requirements. Summary compliance tables for local jurisdictions' CMP (Attachment B), LSSP (Attachment C), MFP (Attachment D), and PMP (Attachment E) submittals are provided.

Accordingly, TOC affirmation of its receipt and review of all 35 local jurisdictions' CMP, LSSP, MFP, and PMP submittals consistent with M2 eligibility submittal requirements is now requested.

The City of Cypress (City) submitted the required documentation to satisfy M2 eligibility submittal requirements this cycle; however, the City is currently ineligible to receive net M2 revenues due to a previous and separate Board of Directors (Board) action. OCTA is working with the City to complete all the terms included in a settlement agreement. Affirmation of receipt and review of the City's submittal documents will not modify their existing ineligible status.

# Next Steps

Upon TOC affirmation of receipt and review of these eligibility submittals, staff will recommend the OCTA Regional Transportation Planning Committee and the Board, in February, to approve the 34 currently eligible local agencies as eligible to continue to receive M2 net revenues, and to receive and file the M2 eligibility verification documents submitted by the City.

# Summary

All local jurisdictions in Orange County submitted required M2 eligibility materials for the current review cycle. The AER Subcommittee has completed its review of required CMP, LSSP, MFP, and PMP documentation, and these materials are now offered for TOC affirmation of receipt and review.

<sup>&</sup>lt;sup>1</sup> For this eligibility review cycle, PMPs were required from 14 local jurisdictions. The remaining 21 local jurisdictions' PMPs will be submitted and reviewed during the next eligibility review cycle.

# Measure M2 Annual Eligibility Review

# Attachments

- A. Local Agency Pavement Management Plan (PMP) Submittal Schedule
- B. 2023 Congestion Management Program Summary of Compliance
- C. 2023/24 Measure M2 Eligibility 2023 Local Signal Synchronization Plan Update Summary
- D. FY2023/2024 Measure M2 Eligibility Mitigation Fee Program Compliance Summary
- E. 2023 Measure M2 Eligibility Summary Table of Pavement Management Plan (PMP) Elements

Local Agency	Updated PMP
Aliso Viejo	June Even Year
Anaheim	June Odd Year
Brea	June Odd Year
Buena Park	June Even Year
Costa Mesa	June Even Year
County of Orange	June Odd Year
Cypress	June Odd Year
Dana Point	June Odd Year
Fountain Valley	June Even Year
Fullerton	June Even Year
Garden Grove	June Even Year
Huntington Beach	June Even Year
Irvine	June Odd Year
La Habra	June Odd Year
La Palma	June Even Year
Laguna Beach	June Even Year
Laguna Hills	June Even Year
Laguna Niguel	June Even Year
Laguna Woods	June Even Year
Lake Forest	June Odd Year
Los Alamitos	June Odd Year
Mission Viejo	June Even Year
Newport Beach	June Odd Year
Orange	June Even Year
Placentia	June Even Year
Rancho Santa Margarita	June Even Year
San Clemente	June Odd Year
San Juan Capistrano	June Odd Year
Santa Ana	June Even Year
Seal Beach	June Even Year
Stanton	June Odd Year
Tustin	June Odd Year
Villa Park	June Even Year
Westminster	June Even Year
Yorba Linda	June Even Year

# Local Agency Pavement Management Plan (PMP) Submittal Schedule<sup>1</sup>

<sup>1</sup>Shaded local agencies submitted a PMP update during this eligibility review cycle.

# ATTACHMENT B

# 2023 Congestion Management Program Summary of Compliance

Jurisdiction	Capital Improvement Program	Deficiency Plan	Land Use	Level of Service	2023 Compliance
Aliso Viejo *	Yes	N/A	Yes	N/A	Yes
Anaheim	Yes	N/A	Yes	Yes	Yes
Brea	Yes	N/A	Yes	Yes	Yes
Buena Park	Yes	N/A	Yes	Yes	Yes
Costa Mesa	Yes	N/A	Yes	Yes	Yes
Cypress	Yes	N/A	Yes	Yes	Yes
Dana Point	Yes	N/A	Yes	Yes	Yes
Fountain Valley *	Yes	N/A	Yes	N/A	Yes
Fullerton	Yes	N/A	Yes	Yes	Yes
Garden Grove	Yes	N/A	Yes	Yes	Yes
Huntington Beach	Yes	N/A	Yes	Yes	Yes
Irvine	Yes	N/A	Yes	Yes	Yes
La Habra	Yes	N/A	Yes	Yes	Yes
La Palma*	Yes	N/A	Yes	N/A	Yes
Laguna Beach	Yes	N/A	Yes	Yes	Yes
Laguna Hills	Yes	N/A	Yes	Yes	Yes
Laguna Niguel	Yes	N/A	Yes	Yes	Yes
Laguna Woods	Yes	N/A	Yes	Yes	Yes
Lake Forest	Yes	N/A	Yes	Yes	Yes
Los Alamitos	Yes	N/A	Yes	Yes	Yes
Mission Viejo	Yes	N/A	Yes	Yes	Yes
Newport Beach	Yes	N/A	Yes	Yes	Yes
Orange	Yes	N/A	Yes	Yes	Yes
Placentia	Yes	N/A	Yes	Yes	Yes
Rancho Santa Margarita *	Yes	N/A	Yes	N/A	Yes
San Clemente *	Yes	N/A	Yes	N/A	Yes
San Juan Capistrano	Yes	N/A	Yes	Yes	Yes
Santa Ana	Yes	N/A	Yes	Yes	Yes
Seal Beach *	Yes	N/A	Yes	N/A	Yes
Stanton	Yes	N/A	Yes	Yes	Yes
Tustin	Yes	N/A	Yes	Yes	Yes
Villa Park *	Yes	N/A	Yes	N/A	Yes
Westminster	Yes	N/A	Yes	Yes	Yes
Yorba Linda *	Yes	N/A	Yes	N/A	Yes
County *	Yes	N/A	Yes	N/A	Yes

\*No CMP intersections within jurisdiction

I certify that the information contained in this table is accurate representation of materials submitted to OCTA for purposes of meeting requirements related to the Congestion Management Program.

Angel Jofw Angel Garfio, OCTA

#### 2023/24 Measure M2 Eligibility 2023 Local Signal Synchronization Plan Update Summary



	Annual			Every Thr	very Three Years				
Agency	Traffic Forum	Adoption*	Regional Plan Consistency	3-Year Capital Plan	Status/ Performance	Timing Updates			
Aliso Viejo	Compliant	Yes	Compliant	Compliant	Compliant	Compliant			
Anaheim Compliant Ye		Yes	Compliant	Compliant	Compliant	Compliant			
Brea	Compliant	Yes	Compliant	Compliant	Compliant	Compliant			
Buena Park	Compliant	Yes	Compliant	Compliant	Compliant	Compliant			
Costa Mesa	Compliant	Yes	Compliant	Compliant	Compliant	Compliant			
County of Orange	Compliant	Yes	Compliant	Compliant	Compliant	Compliant			
Cypress	Compliant	Yes	Compliant	Compliant	Compliant	Compliant			
Dana Point	Compliant	Yes	Compliant	Compliant	Compliant	Compliant			
Fountain Valley	Compliant	Yes	Compliant	Compliant	Compliant	Compliant			
Fullerton	Compliant	Yes	Compliant	Compliant	Compliant	Compliant			
Garden Grove	Compliant	Yes	Compliant	Compliant	Compliant	Compliant			
Huntington Beach	Compliant	Yes	Compliant	Compliant	Compliant	Compliant			
Irvine	Compliant	Yes	Compliant	Compliant	Compliant	Compliant			
La Habra	Compliant	Yes	Compliant	Compliant	Compliant	Compliant			
La Palma	Compliant	Yes	Compliant	Compliant	Compliant	Compliant			
Laguna Beach	Compliant	Yes	Compliant	Compliant	Compliant	Compliant			
Laguna Hills	Compliant	Yes	Compliant	Compliant	Compliant	Compliant			
Laguna Niguel	Compliant	Yes	Compliant	Compliant	Compliant	Compliant			
Laguna Woods	Compliant	Yes	Compliant	Compliant	Compliant	Compliant			
Lake Forest	Compliant	Yes	Compliant	Compliant	Compliant	Compliant			
Los Alamitos	Compliant	Yes	Compliant	Compliant	Compliant	Compliant			
Mission Viejo	Compliant	Yes	Compliant	Compliant	Compliant	Compliant			
Newport Beach	Compliant	Yes	Compliant	Compliant	Compliant	Compliant			
Orange	Compliant	Yes	Compliant	Compliant	Compliant	Compliant			
Placentia	Compliant	Yes	Compliant	Compliant	Compliant	Compliant			
Rancho Santa Margarita	Compliant	Yes	Compliant	Compliant	Compliant	Compliant			
San Clemente	Compliant	Yes	Compliant	Compliant	Compliant	Compliant			
San Juan Capistrano	Compliant	Yes	Compliant	Compliant	Compliant	Compliant			
Santa Ana	Compliant	Yes	Compliant	Compliant	Compliant	Compliant			
Seal Beach	Compliant	Yes	Compliant	Compliant	Compliant	Compliant			
Stanton	Compliant	Yes	Compliant	Compliant	Compliant	Compliant			
Tustin	Compliant	Yes	Compliant	Compliant	Compliant	Compliant			
Villa Park	Compliant	Yes	Compliant	Compliant	Compliant	Compliant			
Westminster	Compliant	Yes	Compliant	Compliant	Compliant	Compliant			
Yorba Linda	Compliant	Yes	Compliant	Compliant	Compliant	Compliant			

I certify that the information contained in this table is an accurate representation of materials submitted to OCTA for the purposes of meeting Renewed Measure M eligibility requirements related to the Signal Synchronization. (Ordinance No. 3, Attachment B, Section III.A.5 & A.6)

Paul Rodriguez, Principal

Rodriguez Consulting Group

Alicia Yang, Project Manager

Orange County Transportation Authority

\*Refers to confirmation that local agency's governing body approved adoption of applicable resolution

#### FY2023/2024 Measure M2 Eligibility Mitigation Fee Program Compliance Summary

Agency	MFP Concurrence Resolution <sup>1</sup>	Supporting Documentation <sup>2</sup>	Status Recommendation
Aliso Viejo	Yes	Provided	Meets Requirement
Anaheim	Yes	Provided	Meets Requirement
Brea	Yes	Provided	Meets Requirement
Buena Park	Yes	Provided	Meets Requirement
Costa Mesa	Yes	Provided	Meets Requirement
County of Orange	Yes	Provided	Meets Requirement
Cypress	Yes	Provided	Meets Requirement
Dana Point	Yes	Provided	Meets Requirement
Fountain Valley	Yes	Provided	Meets Requirement
Fullerton	Yes	Provided	Meets Requirement
Garden Grove	Yes	Provided	Meets Requirement
Huntington Beach	Yes	Provided	Meets Requirement
Irvine	Yes	Provided	Meets Requirement
La Habra	Yes	Provided	Meets Requirement
La Palma	Yes	Provided	Meets Requirement
Laguna Beach	Yes	Provided	Meets Requirement
Laguna Hills	Yes	Provided	Meets Requirement
Laguna Niguel	Yes	Provided	Meets Requirement
Laguna Woods	Yes	Provided	Meets Requirement
Lake Forest	Yes	Provided	Meets Requirement
Los Alamitos	Yes	Provided	Meets Requirement
Mission Viejo	Yes	Provided	Meets Requirement
Newport Beach	Yes	Provided	Meets Requirement
Orange	Yes	Provided	Meets Requirement
Placentia	Yes	Provided	Meets Requirement
Rancho Santa Margarita	Yes	Provided	Meets Requirement
San Clemente	Yes	Provided	Meets Requirement
San Juan Capistrano	Yes	Provided	Meets Requirement
Santa Ana	Yes	Provided	Meets Requirement
Seal Beach	Yes	Provided	Meets Requirement
Stanton	Yes	Provided	Meets Requirement
Tustin	Yes	Provided	Meets Requirement
Villa Park	Yes	Provided	Meets Requirement
Westminster	Yes	Provided	Meets Requirement
Yorba Linda	Yes	Provided	Meets Requirement

<sup>1</sup> Refers to confirmation that local agency's governing body approved adoption of applicable resolution

<sup>2</sup>Local agencies are required to provide at least one supporting document (e.g. nexus study, fee schedule, 5-year expenditure report, policy document, process methodology, etc.).

I certify that the information contained in this table is an accurate representation of materials submitted to OCTA for the purposes of meeting Renewed Measure M eligibility requirements related to the Mitigation Fee Program. (Ordinance No. 3, Attachment B, Section III.A.2)

Paul Rodriguez, Principal

Rodriguez Consulting Group

Local Agency	Current Network PCI	Current MPAH PCI	Current Local PCI	Projected Network PCI	Projected MPAH PCI	Projected Local PCI	7 Year R&R Plan Limits	7 Year R&R Plan Areas	7 Year R&R Plan Class	7 Year R&R Plan PCI	7 Year R&R Plan Inspection Dates	7 Year R&R Plan Treatment Type	7 Year R&R Plan Treatment Cost	7 Year R&R Plan Treatment Year	QA/QC	7 Years Current Budget \$ x 10 <sup>6</sup>	7 Years Maintain Network PCI \$ x 10 <sup>6</sup>	7 Years Improve Network PCI \$ x 10 <sup>6</sup>	Certification Form	Compliant PMP (Y or N)
Anaheim	F	F	F	F	F	F	✓	~	~	~	~	✓	~	~	~	~	~	~	~	Y
Brea	G	G	G	G	G	G	~	~	~	~	~	~	~	~	~	~	~	~	~	Y
County of Orange	G	G	G	G	G	G	~	~	~	~	~	✓	~	~	~	~	~	~	~	Y
Cypress	VG	VG	G	VG	VG	VG	~	~	~	~	~	~	~	~	~	~	~	~	~	Y
Dana Point	G	VG	G	G	G	G	~	~	~	~	~	✓	~	~	~	~	~	~	~	Y
Irvine	G	G	VG	G	VG	G	~	~	~	~	~	✓	~	~	~	~	~	~	~	Y
La Habra	G	G	G	G	G	G	~	~	~	~	~	✓	~	~	~	~	~	~	~	Y
Lake Forest	G	F	G	VG	G	VG	~	~	~	~	~	✓	~	~	~	~	~	~	~	Y
Los Alamitos	F	F	G	F	F	VG	~	~	~	~	~	✓	~	~	~	~	~	~	~	Y
Newport Beach	G	G	G	G	G	G	~	~	~	~	~	✓	~	~	~	~	~	~	~	Y
San Clemente	G	G	G	G	G	G	✓	~	~	~	~	✓	✓	~	~	~	~	✓	✓	Y
San Juan Capistrano	F	F	F	G	G	G	✓	~	~	~	~	✓	✓	~	~	~	~	~	~	Y
Stanton	F	G	F	F	F	F	✓	~	~	~	~	✓	~	~	~	~	~	~	~	Y
Tustin	G	G	VG	G	G	G	✓	~	~	~	~	~	~	~	~	~	~	~	✓	Y

# 2023 Measure M2 Eligibility Summary Table of Pavement Management Plan (PMP) Elements

Legend										
Abbreviation	PCI									
VG	85-100									
G	75-84									
F	60-74									
Р	41-59									
VP	0-40									
	Abbreviation VG G F P									

Acronyms								
Micro	MicroPaver Pavement Management Program							
MPAH	Master Plan of Arterial Highways							
PCI	Pavement Condition Index							
QA/QC	Quality Assurance/Quality Control Plan							
R&R	Road Maintenance & Rehabilitation Plan							
SS	StreetSaver Pavement Management Program							

I certify that the information contained in this table is an accurate representation of materials submitted to OCTA for purposes of meeting requirements related to the Pavement Management Plan.

Auger-

Harry W. Thomas, OCTA



#### Schedule 1

#### Measure M2 Schedule of Revenues, Expenditures and Changes in Fund Balance as of September 30, 2023 (Unaudited)

(\$ in thousands)		Quarter Ended Sept 30, 2023		Year to Date Sept 30, 2023		Period from Inception to Sept 30, 2023
				(A)		(B)
Revenues:	•		•	440.045	•	4 05 4 070
Sales taxes Other agencies' share of Measure M2 costs:	\$	110,615	\$	110,615	\$	4,051,673
Project related		4,205		4,205		842,291
Non-project related		-		-		454
Interest:						
Operating: Project related		64		64		5,161
Non-project related		5,411		5,411		88,727
Bond proceeds		724		724		95,970
Debt service		248		248		2,006
Commercial paper		-		-		393
Capital grants Right-of-way leases		-		-		-
Project related		18		18		1,683
Non-project related		-		-		17
Proceeds on sale of assets held for resale		-		-		13,428
Donated assets held for resale						2 071
Project related Non-project related		-		-		2,071
Miscellaneous:						
Project related		-		-		331
Non-project related		-		-		129
Total revenues		121,285		121,285		5,104,334
Expenditures:						
Supplies and services:						
Sales tax administration fees		882		882		39,781
Professional services:						
Project related Non-project related		1,018 2		1,018 2		539,859
Administration costs:		2		2		37,932
Project related		2,991		2,991		120,205
Non-project related:						
Salaries and Benefits Other		1,106		1,106		41,456
Other:		1,714		1,714		69,168
Project related		6		6		6,314
Non-project related		41		41		5,415
Payments to local agencies:						
Project related		14,485		14,485		1,342,699
Non-project related Capital outlay:		-		-		-
Project related		3,672		3,672		2,245,563
Non-project related		(100)		(100)		31
Debt service:						
Principal payments on long-term debt Interest on long-term debt and		-		-		95,485
commercial paper		16,976		16,976		336,552
		,		,		,
Total expenditures		42,793		42,793		4,880,460
Excess (deficiency) of revenues						
over (under) expenditures		78,492		78,492		223,874
Other financing sources (uses):		-, -		-, -		- , -
Transfers out:						
Project related		(1,586)		(1,586)		(498,998)
Transfers in:				( )		
Project related		191		191		348,874
Non-project related Bond proceeds		-		-		453 804,625
Payment to refunded bond escrow agent		-		-		(45,062)
Total other financing sources (uses)		(1,395)		(1,395)		609,892
Excess (deficiency) of revenues						
over (under) expenditures	~		~	77 00-	~	000 -0-
and other sources (uses)	\$	77,097	\$	77,097	\$	833,766

#### Measure M2 Schedule of Calculations of Net Revenues and Net Bond Revenues (Debt Service) as of September 30, 2023 (Unaudited)

(\$ in thousands)		arter Ended pt 30, 2023 (actual)		Year to Date ept 30, 2023 (actual) (C.1)		Period from Inception through Sept 30, 2023 (actual) (D.1)		Period from October 1, 2023 through March 31, 2041 (forecast) ( <i>E.1</i> )		Total (F.1)
Revenues:										
Sales taxes	\$	110,615	\$	110,615	\$	4,051,673	\$	10,710,815	\$	14,762,488
Operating interest		5,411		5,411		88,727		562,199		650,926
Subtotal		116,026		116,026		4,140,400		11,273,014		15,413,414
Other agencies share of M2 costs		-		-		454		-		454
Miscellaneous		-		-		129		-		129
Total revenues		116,026		116,026		4,140,983		11,273,014		15,413,997
Administrative expenditures:										
Sales tax administration fees		882		882		39,781		88,059		127,840
Professional services		2		2		34,157		92,836		126,993
Administration costs:										
Salaries and Benefits		1,106		1,106		41,456		109,373		150,829
Other		1,714		1,714		69,168		183,323		252,491
Other		41		41		2,395		6,392		8,787
Capital outlay		(100)		(100)		31		-		31
Environmental cleanup		81		81		49,387		214,182		263,569
Total expenditures		3,726		3,726		236,375		694,165		930,540
Net revenues	\$	112,300	\$	112,300	\$	3,904,608	٩	10,578,849	\$	14,483,457
Bond revenues:				(C.2)		(D.2)		(E.2)		(F.2)
Proceeds from issuance of bonds	\$		\$		\$	804,625	\$		\$	804,625
Interest revenue from bond proceeds	φ	- 724	φ	- 724	φ	95,970	φ	- 62.145	φ	158,115
Interest revenue from debt service funds		248		248		2,006		4,928		6,934
Interest revenue from commercial paper		240		240		393		4,520		393
Total bond revenues		972		972		902,994		67,073		970,067
Financing expenditures and uses:										
Professional services		-		-		3,775		-		3,775
Payment to refunded bond escrow		-		-		45,062		-		45,062
Bond debt principal		-		-		95,485		585,005		680,490
Bond debt and other interest expense		16,976		16,976		336,552		357,615		694,167
Other		-		-		3,020		-		3,020
Total financing expenditures and uses		16,976	_	16,976		483,894		942,620	_	1,426,514
Net bond revenues (debt service)	\$	(16,004)	\$	(16,004)	\$	419,100	\$	(875,547)	\$	(456,447)

#### Measure M2 Schedule of Revenues and Expenditures Summary as of September 30, 2023 (Unaudited)

Project	Description (G)	N	al Net Revenue Inception to larch 31, 2041 (ual) + (forecast	:	Net Revenues Inception to Sept 30, 2023 (actual) (/)		Expenditures Inception to Sept 30, 2023 (actual) (J)	I	imbursements Inception to ept 30, 2023 (actual) (K)	s	(J) - (K) = (L) Net M2 Cost Inception to Sept 30, 2023 (actual) (L)
	(\$ in thousands)										
	Freeways (43% of Net Revenue	s)									
A	I-5 Santa Ana Freeway Interchange Improvements	\$	570,867	\$	153,901	\$	10,909	\$	8,786	\$	2,123
В	I-5 Santa Ana/SR-55 to El Toro		364,626		98,300		30,731		19,114		11,617
С	I-5 San Diego/South of El Toro		761,561		205,310		361,766		52,953		308,813
D	I-5 Santa Ana/San Diego Interchange Upgrades		313,370		84,482		2,976		527		2,449
Е	SR-22 Garden Grove Freeway Access Improvemen	ts	145,753		39,294		5		-		5
F	SR-55 Costa Mesa Freeway Improvements		444,548		119,846		107,527		46,128		61,399
G	SR-57 Orange Freeway Improvements		314,220		84,711		54,802		13,714		41,088
н	SR-91 Improvements from I-5 to SR-57		170,046		45,843		34,959		824		34,135
I	SR-91 Improvements from SR-57 to SR-55		505,886		136,382		56,275		54,481		1,794
J	SR-91 Improvements from SR-55 to County Line		427,786		115,327		18,410		16,943		1,467
к	I-405 Improvements between I-605 to SR-55		1,303,035		351,286		1,473,986		294,988		1,178,998
L	I-405 Improvements between SR-55 to I-5		388,311		104,685		9,243		6,954		2,289
М	I-605 Freeway Access Improvements		24,292		6,549		6,408		16		6,392
N	All Freeway Service Patrol		182,192		49,117		6,398		-		6,398
	Freeway Mitigation		311,394		83,949		60,796		6,007		54,789
	Subtotal Projects		6,227,887		1,678,982		2,235,191		521,435		1,713,756
	Net (Bond Revenue)/Debt Service		-		-		168,154		-	_	168,154
	Total Freeways %	\$	6,227,887	\$	1,678,982	\$	2,403,345	\$	521,435	\$	1,881,910 50.4%
	Street and Roads Projects (32% of Net	Reve	enues)								
0	Regional Capacity Program	\$	1,448,364	\$	390,466	\$	809,616	\$	507,884	\$	301,732
Р	Regional Traffic Signal Synchronization Program		579,320		156,180		108,963		20,438		88,525
Q	Local Fair Share Program		2,607,022		702,829		677,827		77		677,750
	Subtotal Projects		4,634,706		1,249,475		1,596,406		528,399		1,068,007
	Net (Bond Revenue)/Debt Service		-		-		49,269		-		49,269
	Total Street and Roads Projects	\$	4,634,706	\$	1,249,475	\$	1,645,675	\$	528,399	\$	1,117,276
	%					-					29.9%

#### Measure M2 Schedule of Revenues and Expenditures Summary as of September 30, 2023 (Unaudited)

		(Ona	uuiteuj						,	
		Total Net Re	venues	Net Revenues	E	xpenditures	Rei	mbursements		J) - (K) = (L) Net M2 Cost
		Inceptior	ı to	Inception to	h	nception to		nception to		Inception to
		March 31,	2041	Sept 30, 2023	Se	ept 30, 2023	Se	ept 30, 2023	S	ept 30, 2023
Project	Description	(actual) + (fo		(actual)		(actual)		(actual)		(actual)
	(G)	(H)	,	(1)		(J)		(K)		(L)
	(\$ in thousands)					( )				
	Transit Projects (25% of Net Reve	nues)								
R	High Frequency Metrolink Service	\$ 1,444,	510 \$	376,838	\$	433,525	\$	98,954	\$	334,571
S	Transit Extensions to Metrolink	په 1,444, 1,278,		344,686	φ	433,525 195,438	φ	2,133	φ	193,305
T	Metrolink Gateways	74,0		344,000		98,220		60,956		37,264
U U	Expand Mobility Choices for Seniors and Persons	74,	020	50,515		90,220		00,950		57,204
0		500	240	400.000		405 005		00		404.047
V	with Disabilities	502,2		129,626		125,035		88		124,947
	Community Based Transit/Circulators	289,		78,071		18,977		1,537		17,440
W	Safe Transit Stops	31,9	964	8,617		1,459		26		1,433
	Subtotal Projects	3,620,8	864	976,151		872,654		163,694		708,960
	Net (Bond Revenue)/Debt Service			-		27,554		-		27,554
	Total Transit Projects	\$ 3,620,8	864 \$	976,151	\$	900,208	\$	163,694	\$	736,514
	%	+ -,,	<u> </u>		-		<u>+</u>		+	19.7%
	Measure M2 Program	\$ 14,483,4	457 \$	3,904,608	\$	4,949,228	\$	1,213,528	\$	3,735,700
		Total Net Re	venues	Net Revenues	E	xpenditures	Rei	mbursements	1	Vet M2 Cost
		Inception		Inception to	li	nception to		nception to		Inception to
		March 31,	2041	Sept 30, 2023	Se	ept 30, 2023	Se	ept 30, 2023	S	ept 30, 2023
Project	Description	(actual) + (fo	recast)	(actual)		(actual)		(actual)		(actual)
	(G)	(H.1)		(1.1)		(J)		(K)		(L)
	(\$ in thousands)									
	Environmental Cleanup (2% of Rev	enues)								
х	Clean Up Highway and Street Runoff									
	that Pollutes Beaches	\$ 308,2	268 \$	82,808	\$	49,387	\$	311	\$	49,076
		· · · · ·		, ,	<u> </u>		<u> </u>		<u> </u>	,
	Net (Bond Revenue)/Debt Service			-		-		-		-
	Total Environmental Cleanup	\$ 308,2	268 \$	82,808	\$	49,387	\$	311	\$	49,076
	%	φ 300,.	<u>200</u>	02,000	φ	49,307	φ	311	φ	1.2%
	Taxpayer Safeguards and Aud	its								
		<b>•</b> • • • • • •	407 *	~~	<b>^</b>	00 704	•		•	00 70 /
		\$ 221,4	437 \$		\$	39,781	\$	-	\$	39,781
	Collect Sales Taxes (1.5% of Sales Taxes)	ψ 221,	<u> </u>	60,775	Ψ					
	Collect Sales Taxes (1.5% of Sales Taxes)	Ψ 221,	<u> </u>	00,775	<u> </u>					1.0%
	%	<u>·</u> ,		, <u>,</u>		11 456	¢	50	¢	1.0%
	· · · · · · · · · · · · · · · · · · ·	<u>\$ 154,</u>		41,404	\$	41,456	\$	52	\$	

# Presentation Items



# September 27, 2023

То:	Finance and Administration Committee
From:	Darrell E. Johnson, Chief Executive Officer
	Janet Sutter, Executive Director

**Subject:** Request from the Measure M2 Taxpayer Oversight Committee to Obtain Independent Public Accounting Firm Services to Perform Measure M2 Compliance Audits on an Annual Basis Starting with Fiscal Year 2023

# Overview

The Measure M2 Taxpayer Oversight Committee is requesting the Orange County Transportation Authority Board of Directors authorize an amendment to Agreement No. C-8-1911 with Crowe LLP, to provide a limited Measure M2 compliance audit for fiscal year 2023 and authorize annual Measure M2 compliance audits starting with fiscal year 2024.

# Recommendations

- A. Approve a request of the Measure M2 Taxpayer Oversight Committee and authorize the Chief Executive Officer to execute Amendment No. 6 to Agreement No. C-8-1911 between the Orange County Transportation Authority and Crowe LLP, to provide a limited Measure M2 compliance audit for fiscal year 2023, on a time-and-expense basis, not to exceed \$125,000, and to extend the agreement through June 30, 2024. This limited compliance audit excludes testing at the local jurisdiction level. This will increase the maximum obligation of the agreement to a total contract value of \$1,647,505.
- B. Approve a request of the Measure M2 Taxpayer Oversight Committee for an annual Measure M2 compliance audit starting with fiscal year 2024. Contained in this request is the ability for the compliance audit to include testing at the local jurisdiction level.

Request from the Measure M2 Taxpayer Oversight Committee toPage 2Obtain Independent Public Accounting Firm Services to PerformMeasure M2 Compliance Audits on an Annual Basis Starting withFiscal Year 2023

C. Approve an amendment to the Orange County Transportation Authority's Fiscal Year 2023-24 Budget, Executive Office Division, in the amount of \$965,000, to accommodate the amendment to Agreement No. C-8-1911, and to encumber additional funds for auditing services to be procured for the fiscal years ending 2024, 2025, and 2026. Additional auditing services are to be determined by the Orange County Transportation Authority Board of Directors upon request by the Taxpayer Oversight Committee and not linked to or directed by the Taxpayer Oversight Committee Audit Subcommittee Charter.

# Background

On November 7, 2006, Orange County voters approved the Measure M2 (M2) Ordinance No. 3 (M2 Ordinance), the Renewed Measure M2 Transportation Investment Plan (M2 Plan), a one-half cent sales tax for transportation improvements that will fund projects, programs, and services through 2041. Measure M2 and its predecessor Measure M – approved by voters in 1990 – is administered by the Orange County Transportation Authority Board of Directors (Board) acting as the Orange County Local Transportation Authority (OCLTA).

As mandated by the M2 Ordinance, an independent M2 Taxpayer Oversight Committee (TOC) has been established and is responsible for overseeing that the Orange County Transportation Authority (OCTA) is in compliance with the M2 Ordinance. The TOC is made up of two members from each of the five supervisorial districts chosen through a random drawing following a screening process administered by the Orange County Grand Jurors' Association. In addition, per the M2 Ordinance, the Orange County Auditor-Controller acts as the Chairperson of the TOC.

As spelled out in the M2 Ordinance, the TOC is responsible for reviewing annual audits, along with other materials, and holding an annual public hearing to determine whether OCTA is proceeding in accordance with the M2 Plan. In addition, following the public hearing, the TOC Chairperson is required to annually certify whether revenues have been spent in compliance with the M2 Plan. The TOC has found OCTA has proceeded in accordance with the M2 Plan, and previous auditor-controllers have certified that revenues were spent in compliance with the M2 Plan for the past 32 years, since the inception of Measure M.

For fiscal year (FY) 2021-22, the TOC held the required annual public hearing at its meeting on June 13, 2023. The TOC voted 7-1 to affirm that OCTA was

# Request from the Measure M2 Taxpayer Oversight Committee toPage 3Obtain Independent Public Accounting Firm Services to PerformMeasure M2 Compliance Audits on an Annual Basis Starting withFiscal Year 2023

proceeding in accordance with the M2 Plan. Newly elected Orange County Auditor-Controller, Andrew Hamilton, voted no. Mr. Hamilton subsequently provided a certification for FY 2021-22.

Following the vote, Mr. Hamilton requested an additional annual audit be performed beyond what has been provided to the TOC for the past 32 years in order to provide a certification in the future. The requested audit would be in addition to the financial statement audit of the OCLTA fund and agreed-upon procedures applied by the independent auditors to determine compliance with the annual OCLTA appropriations limit, the accuracy of the year-end M2 Revenue and Expenditure Report, and selected jurisdictions' compliance with Local Fair Share, Senior Mobility, and Senior Non-Emergency Medical Transportation Program funds. A summary of existing M2 Ordinance safeguard requirements and deliverables provided to the TOC for consideration in making its annual finding and for the auditor-controller to consider in making an annual certification can be found in Attachment A.

# Discussion

The M2 Ordinance states that through OCTA, the TOC may contract for independent analysis or examination of issues within its purview. It should be noted that OCTA's Finance and Administration Committee serves as OCTA's audit committee and is therefore responsible for reviewing the scope of auditing services and making recommendations to the full OCTA Board.

At its September 12, 2023 meeting, the TOC voted to request that OCTA provide for a "Limited M2 Compliance Audit" for FY 2022-23, to be included as an amendment with Crowe LLP (Crowe), OCTA's existing independent third-party auditor. The TOC also voted to request OCTA provide a "Measure M2 Compliance Audit" for FY 2023-24 and annually thereafter.

The FY 2022-23 limited compliance audit would consist of an audit of OCTA's compliance with the M2 Ordinance, excluding testing at the local jurisdiction level. Starting with FY 2023-24, the TOC is requesting OCTA provide an independent audit of OCTA's compliance with the M Ordinance, including testing at the local jurisdiction level, and that it be consistent with the current TOC Audit Charter (Charter).

The Charter is a document developed by the TOC outlining responsibilities of its Audit Subcommittee and is not part of, nor required, by the M2 Ordinance. The Charter, for example, indicates that the Audit Subcommittee will review results

# Request from the Measure M2 Taxpayer Oversight Committee to Page 4 Obtain Independent Public Accounting Firm Services to Perform Measure M2 Compliance Audits on an Annual Basis Starting with Fiscal Year 2023

of annual audits. Recently, the TOC voted to include review of a compliance audit in its Charter.

Per OCTA legal counsel, requiring that future audits be consistent with the Charter implies that financial decisions that rest with the Board will be subject to the Charter going forward. To allow the Charter to control future audit scope would remove the Board's decision-making ability and place it with the TOC. This could result in unlimited audit scope and unlimited financial obligations outside of the Board's control. Accordingly, audit scope and financial control should reside with the Board in accordance with the M2 Ordinance.

The TOC's request for additional compliance audits is within its purview but upon OCTA's legal counsel review, linking those audits to the Charter would result in a drastic change to the ability of the Board to manage the M2 Plan as promised to voters in the M2 Ordinance.

# Audit Services

Crowe, under Agreement No. C-8-1911, provides independent auditing services to OCTA and its related entities, including the OCLTA. Auditing services relating to the OCLTA and M2 compliance include an annual financial statement audit of the OCLTA fund and agreed-upon procedures services relating to the appropriation limit worksheet, the M2 Revenue and Expenditure Report, and local jurisdictions' funding under the Local Fair Share, Senior Mobility, and Senior Non-Emergency Medical Transportation programs. The limited compliance audit would be a companion product to the services already provided and would consist of an audit of OCTA's compliance with the M2 Ordinance, excluding testing at the local jurisdiction level. Costs of current auditing services related to the OCLTA are fixed at \$67,700. Crowe has agreed to provide the additional services on a time-and-expense basis and estimates additional cost of approximately \$108,000. To accommodate any potential overruns to the estimate, staff is requesting an amendment to the agreement with Crowe, for the additional time-and-expense services, with a maximum obligation up to \$125,000.

A new competitive procurement for all auditing services is expected to be released in October 2023, for a three-year period, starting with FY 2023-24, with one, two-year option term. If approved by the Board, the upcoming procurement will require firms to bid a firm-fixed price for this additional task. Crowe provided an estimate of approximately \$280,000 annually, to perform the compliance audit on an ongoing basis, including testing at the local jurisdiction level. Staff

# Request from the Measure M2 Taxpayer Oversight Committee toPage 5Obtain Independent Public Accounting Firm Services to PerformMeasure M2 Compliance Audits on an Annual Basis Starting withFiscal Year 2023

expects that a more competitive price may be achieved when obtaining competitive bids for the entire suite of audit services.

# Procurement Approach

This procurement was handled in accordance with OCTA's Board-approved procedures for professional and technical services, which conform to both federal and state laws. The original agreement was awarded on a competitive basis and includes a three-year initial term for \$888,300, and one, two-year option term. This agreement has been previously amended as shown in Attachment B.

The proposed Amendment No. 6 is to increase the maximum obligation by \$125,000, bringing the total contract value to \$1,647,505, for the provision of a limited M2 compliance audit. Crowe applied its standard hourly rates to estimate the cost for the additional services, which is deemed fair and reasonable as Crowe's standard hourly rates are consistent with the rates charged to other clients for similar services. Additionally, the proposed Amendment No. 6 extends the term of the agreement through June 30, 2024.

# **Fiscal Impact**

Amend the Orange County Transportation Authority's Fiscal Year 2023-24 Budget, Executive Office Division, in the amount of \$965,000, to accommodate for provision of additional audit services. This amendment will be funded with local funds.

# Summary

The TOC is requesting the Board provide resources for provision of M2 compliance audits on an annual basis, starting with the FY ended June 30, 2023.

Request from the Measure M2 Taxpayer Oversight Committee toPage 6Obtain Independent Public Accounting Firm Services to PerformMeasure M2 Compliance Audits on an Annual Basis Starting withFiscal Year 2023

# **Attachments**

- A. Existing Ordinance Safeguard Requirements and Additional Deliverables
- B. Crowe LLP Agreement No. C-8-1911 Fact Sheet

Authorized by:

Janet Sutter Executive Director, Internal Audit 714-560-5591

Pia Veesapen Director, Contracts Administration and Materials Management 714-560-5619



# November 6, 2023

<i>To:</i> Executive Committee

From:

Darrell E. Johnson, Chief Executive Officer

Proposed Amendment to the Orange County Local Transportation Subject: Authority Measure M2 Ordinance No. 3

# Overview

The Renewed Measure M Transportation Ordinance and Investment Plan Ordinance No. 3 requires an independent Taxpayer Oversight Committee to review annual audits and make a determination whether the Orange County Local Transportation Authority is proceeding in accordance with what was promised to the voters. In addition, it requires the Chair of the Taxpayer Oversight Committee to provide an annual certification of whether revenues have been spent in compliance with the Renewed Measure M Transportation Investment Plan. An amendment is being proposed to provide additional clarity to the well-established functions and responsibilities of the Taxpayer Oversight Committee and the Chair of the Taxpayer Oversight Committee.

# Recommendations

- Direct staff to set a date of January 8, 2024, for a public hearing and Board A. of Directors action to consider adoption of the amendment to the Orange County Local Transportation Authority Measure M2 Ordinance No. 3 to address inconsistencies and interpretations of the individual responsibility of the Chair of the Taxpayer Oversight Committee as it relates to the annual certification that revenues have been spent in compliance with the Renewed Measure M Transportation Investment Plan.
- Β. Direct staff to initiate the process to amend the Orange County Local Transportation Authority Measure M2 Ordinance No. 3 to clarify the functions and responsibilities of the Taxpayer Oversight Committee and the Chair of the Taxpayer Oversight Committee in providing annual certification that revenues have been spent in compliance with the Renewed Measure M Transportation Investment Plan.

# Background

In July 2006, the Board of Directors (Board) approved the Orange County Local Transportation Authority (OCLTA) Renewed Measure M (M2) Ordinance No. 3 (M2 Ordinance), including the M2 Transportation Investment Plan (Plan), to place the M2 Plan on the November 2006 ballot. In November 2006, voters approved the M2 Plan, a one-half cent sales tax for transportation improvements. The Orange County Transportation Authority (OCTA) is committed to fulfilling the commitments made in M2. This means delivering all projects and programs included in the Plan and complying with specific requirements identified in the M2 Ordinance. One of the initial requirements in the M2 Ordinance was the establishment of a Taxpayer Oversight Committee (TOC).

Originally established in 1990, under the original Measure M (M1), the TOC is an independent, 11-member committee that is comprised of two members from each of the five supervisorial districts in the County and is chaired by the Orange County Auditor-Controller (Auditor-Controller). The M2 Ordinance Attachment C, Section IV defines the duties and responsibilities of the TOC; one of those responsibilities states that the TOC "shall review yearly audits and hold an annual public hearing to determine whether the Authority is proceeding in accordance with the Plan. The Chair shall annually certify whether the Revenues have been spent in compliance with the Plan."

For the past 32 consecutive years (including 20 years from M1), the TOC has determined that OCTA has proceeded in accordance with the Plan. Traditionally, the TOC would review yearly audits and hold an annual public hearing, where a formal vote took place to determine whether OCTA has been proceeding in accordance with the Plan. Additionally, the Chair of the TOC would certify that M2 Revenues "have been spent in compliance with the Plan." In past years, this certification has been provided via a transmittal letter from the Chair of the TOC to the Chair of the OCTA Board. This transmittal letter informs the Chair of the OCTA Board that the required public hearing was held, that the TOC found that OCTA was proceeding in accordance with the Plan and that the Chair of the TOC certifies that M2 Revenues have been spent in compliance with the Plan based on the information provided to the TOC for that year.

# Discussion

The current Auditor-Controller, Andrew Hamilton, assumed office on January 2, 2023. As part of his review of his responsibilities as Chair of the TOC, Mr. Hamilton requested additional auditing services be performed beyond what has been historically undertaken by OCTA. Mr. Hamilton stated that these additional auditing services were necessary for him to feel comfortable given his individual responsibility for certifying that M2 Revenues have been spent in compliance with the Plan.

# Proposed Amendment to the Orange County Local *Page 3* Transportation Authority Measure M2 Ordinance No. 3

On September 12, 2023, the TOC voted to request that the OCTA Board approve the additional audits Mr. Hamilton requested. While some TOC members questioned the need for these additional auditing services, they ultimately acquiesced due to Mr. Hamilton's explanation that he needed the additional services to provide the annual certification as the TOC Chair.

On September 27, 2023, the OCTA Finance and Administration (F&A) Committee considered the TOC request for additional auditing services. While the F&A Committee did recommend providing the additional auditing services for the next two years, there was a discussion regarding the language in the M2 Ordinance related to the TOC Chair's annual certification requirement.

The discussion among the F&A Committee members centered around the intent of the M2 Ordinance related to the TOC Chair's annual certification and the TOC's action to determine whether OCTA is proceeding in accordance with the Plan. It was noted that a review of certifications provided by prior Auditor-Controllers suggested that the annual certification was simply an acknowledgment of the vote of the TOC. The F&A Committee requested that staff and legal counsel review the M2 Ordinance language and return with any recommendation needed to make the certification requirements clear and consistent with prior actions and the intent of the M2 Ordinance.

M2 Ordinance Inconsistencies

There are a few references in the M2 Ordinance related to the certification requirements. In Section IV.D on page C-4 of Attachment C in the M2 Ordinance, the language reads:

"The Committee shall review yearly audits and hold an annual public hearing to determine whether the Authority is proceeding in accordance with the Plan. The Chair shall annually certify whether the Revenues have been spent in compliance with the Plan."

There is similar language in Section 10.2 on Page 5 of the M2 Ordinance that provides additional context:

"The County of Orange Auditor-Controller ("Auditor-Controller"), in the capacity as Chair of the Taxpayer Oversight Committee, shall annually certify whether the Revenues have been spent in compliance with the Ordinance."

On page 28 of Attachment A in the M2 Ordinance there is language that reads:

"The annual audits, and annual reports detailing project progress, will be sent to the Orange County taxpayers every year and will be reviewed in

# Proposed Amendment to the Orange County Local *Page 4* Transportation Authority Measure M2 Ordinance No. 3

public session by a special Taxpayer Oversight Committee that can raise fiscal issues, ask tough questions, and must independently certify, on an annual basis, that transportation dollars have been spent strictly according to the Renewed Measure M Investment Plan."

On page 29 of Attachment A in the M2 Ordinance there is language that reads:

*"Spending decisions must be annually reviewed and certified by an independent Taxpayer Oversight Committee"* 

Lastly, on page 29 of Attachment A in the M2 Ordinance there is language that reads:

"The elected Auditor/Controller of Orange County must annually certify that spending is in accordance with the Plan"

In the five excerpts in the M2 Ordinance related to certification that M2 Revenues have been spent properly, two of them state that the "Committee" will provide the certification, while the other three references state that the "Chair" will provide the certification. However, in two of the three references that state the "Chair" will provide the annual certification, there is qualifying language that suggests the Chair is certifying the actions of the TOC.

The language in Section IV.D. on page C-4 of Attachment C mentions the Chair's certification responsibility after a sentence that describes that the entire Committee will be reviewing information in a public setting and will make a determination if OCTA is proceeding in accordance with the Plan. The placement of those two sentences together is important – determining whether M2 Revenues have been spent in compliance with the Plan is a subset of determining whether OCTA is proceeding in accordance with the Plan. Said differently, it is not possible to determine that OCTA is proceeding in accordance with the Plan. This is further indication that the Chair's certification is simply acknowledging and reporting the determination of the TOC.

In reference to the Chair's certification in Section 10.2 on page 5, there is an added phrase that says the certification is "in the capacity as Chair of the Taxpayer Oversight Committee" which suggests the Chair is simply certifying the actions of the Committee.

Also, in determining the intent of the M2 Ordinance, it is useful to review the certifications from prior auditor-controllers. As described above, prior auditor-controllers ostensibly viewed the annual certification as an extension of the annual compliance finding vote taken by the TOC (Attachment A).

# Proposed Amendment to the Orange County Local *Page 5* Transportation Authority Measure M2 Ordinance No. 3

Furthermore, leaving the annual certification in the hands of one member of the TOC weakens the intent of the TOC and effectively reduces the responsibility of compliance determination to one individual regardless of the opinions formed by other members of the TOC. A key feature of the Measure M safeguards is the involvement of an independent, non-elected, externally screened, expert panel of voters with knowledge of the various jurisdictions across the County to certify OCTA's compliance with voter commitments. Staff and legal counsel believe the intent of the M2 Ordinance was to empower the TOC as an entire body and not leave the compliance determination in the hands of one member.

Proposed Amendments to the M2 Ordinance

After a careful review, and consultation with legal counsel, it is recommended that the language in the M2 Ordinance be modified in a few areas to eliminate any ambiguity and ensure consistency throughout the M2 Ordinance. Attachment B provides information on the amendment process, the language on amendments from the M2 Ordinance, and a history of prior M2 amendments.

It is recommended that Section IV.D. on page C-4 of Attachment C in the M2 Ordinance be changed to the following:

"The Committee shall review yearly audits and hold an annual public hearing to determine whether the Authority is proceeding in accordance with the Plan. The Committee will also annually certify whether the Revenues have been spent in compliance with the Plan."

It is recommended that Section 10.2 on page 5 of the M2 Ordinance be amended to read:

*"The Taxpayer Oversight Committee shall annually certify whether the Revenues have been spent in compliance with the Ordinance."* 

And lastly, page 29 of Attachment A in the M2 Ordinance should be amended to read:

*"The Taxpayer Oversight Committee must annually certify that spending is in accordance with the Plan"* 

A summary of the M2 Ordinance excerpts and proposed changes is included as Attachment C. Going forward, if this proposed amendment is accepted, the TOC – with the Auditor-Controller as Chair – should continue its practice of holding a compliance vote every year. In addition, the TOC should also vote to certify as to whether revenues have been spent in compliance with the Plan.

#### Proposed Amendment to the Orange County Local Page 6 Transportation Authority Measure M2 Ordinance No. 3

The process and timing for amending the M2 Ordinance is shown below:

Actions	Date				
OCTA Executive Committee considers M2	November 6, 2023				
amendment					
Board considers M2 amendment and sets a public	November 13, 2023				
hearing date for January 8, 2024					
Proposed amendment sent to local jurisdictions for	November 13 – 16, 2023				
public review prior to public hearing					
Taxpayer Oversight Committee provided an	November 13, 2023				
update on M2 amendment					
Issue public hearing notice (at least 30 days prior	November 13 – 17, 2023				
to public hearing)					
Public hearing on M2 amendment and roll call vote	January 8, 2024				
by Board (requires two-thirds vote)					
Adopted M2 amendment transmitted to local	January 8 – 11, 2024				
jurisdictions					
Amendment effective 45 days following adoption	February 22, 2024				

# Summary

An amendment to the Orange County Local Transportation Authority Ordinance No. 3 is proposed to clarify the requirements related to the annual certification that M2 Revenues have been spent in compliance with the Plan.

# **Attachments**

- A. Prior Year Taxpayer Oversight Committee Chair Certification Letters
- Procedures to Amend the Renewed Measure M Transportation B. Investment Plan and Ordinance No. 3, Language Excerpt and Amendment History
- C. Ordinance No. 3 Proposed Amendment Excerpts

Prepared by:

Approved by:

Kia Mortazavi Executive Director, Planning

Francesca Ching Section Manager. Measure M2 Program Management Office (714) 560-5741 (714) 560-5625





February 10, 2009

- To: Peter Buffa, Chairman Board of Directors Orange County Transportation Authority
- From: Taxpayers Oversight Committee
- Subject 18<sup>th</sup> Annual Measure M Public Hearing

In accordance with both Policy Resolution No. 1 "Citizens Oversight Committee," and Attachment C "Taxpayers Oversight Committee," the Taxpayers Oversight Committee (TOC) is required to conduct an annual public hearing to determine whether the Orange County Transportation Authority (Authority) is proceeding in accordance with the M1-Countywide Traffic Improvement and Growth Management Plan (Plan), dated May 22, 1989 and the M2-Renewed Measure M Transportation Ordinance and Investment Plan dated July 24, 2006.

The TOC conducted the annual public hearing on February 10, 2009. No items were presented at the hearing to indicate that the Authority was not proceeding in accordance with the M1 and the M2 Plans during 2008.

Based upon the above-mentioned hearing, 2007/08 LTA financial audit results and all other information the TOC has to date, the TOC hereby finds the Authority is proceeding in accordance with the both the M1 and the M2 Plans.

In addition, in accordance with Ordinance No. 2, Section 12, Paragraph B.3, I certify that the expenditures from the trust fund, through f scal year ending June 30, 2008, have been spent on specific transportation purposed identified in the M1 Expenditure Plan. To date, total expenditures related to the M2 Expenditure Plan are less than one-tenth of one percent of the nominal dollars expected to be expended over the life of the plan. As a result, total expenditures to date under the M2 Expenditure Plan are immaterial.

David Sundstrom, Chairman Measure M Taxpayers Oversight Committee Orange County Auditor-Controller





February 9, 2010

To: Jerry Amante, Chairman Board of Directors Orange County Transportation Authority

From: Taxpayers Oversight Committee

Subject: 19<sup>th</sup> Annual Measure M Public Hearing

In accordance with both Policy Resolution No. 1 "Citizens Oversight Committee," and Attachment C "Taxpayers Oversight Committee," the Taxpayers Oversight Committee (TOC) is required to conduct an annual public hearing to determine whether the Orange County Transportation Authority (Authority) is proceeding in accordance with the Measure M (M1) Countywide Traffic Improvement and Growth Management Plan, dated May 22, 1989 and the Renewed Measure M (M2) Transportation Ordinance and Investment Plan dated July 24, 2006.

The TOC conducted the annual public hearing on February 9, 2010. No items were presented at the hearing to indicate that the Authority was not proceeding in accordance with the M1 and the M2 Plans during 2009.

Based upon the above-mentioned hearing, 2008/09 LTA financial audit results and all other information the TOC has to date, the TOC hereby finds the Authority is proceeding in accordance with the both the M1 and the M2 Plans.

Also, in accordance with Ordinance No. 2, Section 12, Paragraph B.3, I certify that the expenditures from the trust fund, through fiscal year ending June 30, 2009, have been spent on specific transportation purposes identified in the M1 Expenditure Plan. In addition, in accordance with Ordinance No. 3, Section 10, Paragraph 3, I certify that the expenditures, as part of the M2 Early Action Plan, through fiscal year ending June 30, 2009, have been spent in compliance with the M2 Transportation Ordinance and Investment Plan.

Sincerely.

David Sundstrom, Chairman Measure M Taxpayers Oversight Committee Orange County Auditor-Controller

February 8, 2011

- To: Patricia Bates, Chairman Board of Directors Orange County Transportation Authority
- From: Taxpayers Oversight Committee

Subject: 20<sup>th</sup> Annual Measure M Public Hearing

In accordance with both Policy Resolution No. 1 "Citizens Oversight Committee," and Attachment C "Taxpayers Oversight Committee," the Taxpayers Oversight Committee (TOC) is required to conduct an annual public hearing to determine whether the Orange County Transportation Authority (Authority) is proceeding in accordance with the Measure M (M1) Countywide Traffic Improvement and Growth Management Plan, dated May 22, 1989 and the Renewed Measure M (M2) Transportation Ordinance and Investment Plan dated July 24, 2006.

The TOC conducted the annual public hearing on February 8, 2011. No items were presented at the hearing to indicate that the Authority was not proceeding in accordance with the M1 and the M2 Plans during 2010.

Based upon the above-mentioned hearing, 2009/10 Local Transportation Authority (LTA) financial audit results and all other information the TOC has to date, the TOC hereby finds the Authority is proceeding in accordance with both the M1 and the M2 Plans.

Also, in accordance with Ordinance No. 2, Section 12, Paragraph B.3, I certify that the expenditures from the trust fund, through fiscal year ending June 30, 2010, have been spent on specific transportation purposes identified in the M1 Expenditure Plan. In addition, in accordance with Ordinance No. 3, Section 10, Paragraph 3, I certify that the expenditures, as part of the M2 Early Action Plan, through fiscal year ending June 30, 2010, have been spent in compliance with the M2 Transportation Ordinance and Investment Plan.

Sincerely,

David Sundstrom, Chairman Measure M Taxpayers Oversight Committee Orange County Auditor-Controller

M2

January 30, 2012

- To: Paul Glaab, Chairman Board of Directors Orange County Transportation Authority
- From: Taxpayers Oversight Committee

Subject: 21st Annual Measure M Public Hearing

In accordance with both Policy Resolution No. 1 "Citizens Oversight Committee," and Attachment C "Taxpayers Oversight Committee," the Taxpayers Oversight Committee (TOC) is required to conduct an annual public hearing to determine whether the Orange County Transportation Authority (Authority) is proceeding in accordance with the Measure M (M1) Countywide Traffic Improvement and Growth Management Plan, dated May 22, 1989 and the Renewed Measure M (M2) Transportation Ordinance and Investment Plan dated July 24, 2006.

The TOC conducted the annual public hearing on January 30, 2012. No items were presented at the hearing to indicate that the Authority was not proceeding in accordance with the M1 and the M2 Plans during 2011.

Based upon the above-mentioned hearing, 2010/11 Local Transportation Authority (LTA) financial audit results and all other information the TOC has to date, the TOC hereby finds the Authority is proceeding in accordance with both the M1 and the M2 Plans.

Also, in accordance with Ordinance No. 2, Section 12, Paragraph B.3, I certify that the expenditures from the trust fund, through fiscal year ending June 30, 2011, have been spent on specific transportation purposes identified in the M1 Expenditure Plan. In addition, in accordance with Ordinance No. 3, Section 10, Paragraph 3, I certify that the expenditures, as part of the M2 Early Action Plan, through fiscal year ending June 30, 2011, have been spent in compliance with the M2 Transportation Ordinance and Investment Plan.

Sincerely

David Sundstrom, Chairman Measure M Taxpayers Oversight Committee Orange County Auditor-Controller

ее 🦚

February 12, 2013

- To: Gregory T. Winterbottom, Chairman Board of Directors Orange County Transportation Authority
- From: Taxpayers Oversight Committee
- Subject: 22nd Annual Measure M Public Hearing

In accordance with both Policy Resolution No. 1 "Citizens Oversight Committee," and Attachment C "Taxpayers Oversight Committee," the Taxpayers Oversight Committee (TOC) is required to conduct an annual public hearing to determine whether the Orange County Transportation Authority (Authority) is proceeding in accordance with the Measure M (M1) Countywide Traffic Improvement and Growth Management Plan, dated May 22, 1989 and the Renewed Measure M (M2) Transportation Ordinance and Investment Plan dated July 24, 2006.

The TOC conducted the annual public hearing on February 12, 2013. No items were presented at the hearing to indicate that the Authority was not proceeding in accordance with the M1 and the M2 Plans during 2012.

Based upon the above-mentioned hearing, 2011/12 Local Transportation Authority (LTA) financial audit results and all other information the TOC has to date, the TOC hereby finds the Authority is proceeding in accordance with both the M1 and the M2 Plans.

Also, in accordance with Ordinance No. 2, Section 12, Paragraph B.3, I certify that the expenditures from the trust fund, through fiscal year ending June 30, 2012, have been spent on specific transportation purposes identified in the M1 Expenditure Plan. In addition, in accordance with Ordinance No. 3, Section 10, Paragraph 2, I certify that the M2 revenues, through fiscal year ending June 30, 2012, have been spent in compliance with the M2 Transportation Ordinance and Investment Plan.

for Drines

Jan Grimes, Chair Measure M Taxpayers Oversight Committee Orange County Interim Auditor-Controller



February 11, 2014

To: Shawn Nelson, Chairman Board of Directors Orange County Transportation Authority

From: Taxpayer Oversight Committee

Subject: 23rd Annual Measure M Public Hearing

In accordance with both Policy Resolution No. 1 "Citizens Oversight Committee," and Attachment C "Taxpayer Oversight Committee," the Taxpayer Oversight Committee (TOC) is required to conduct an annual public hearing to determine whether the Orange County Transportation Authority (Authority) is proceeding in accordance with the Measure M (M1) Countywide Traffic Improvement and Growth Management Plan, dated May 22, 1989 and the Renewed Measure M (M2) Transportation Ordinance and Investment Plan dated July 24, 2006.

The TOC conducted the annual public hearing on February 11, 2014. No items were presented at the hearing to indicate that the Authority was not proceeding in accordance with the M1 and the M2 Plans during 2013.

Based upon the above-mentioned hearing, 2012/13 Local Transportation Authority (LTA) financial audit results and all other information the TOC has to date, the TOC hereby finds the Authority is proceeding in accordance with both the M1 and the M2 Plans.

Also, in accordance with Ordinance No. 2, Section 12, Paragraph B.3, I certify that the expenditures from the trust fund, through fiscal year ending June 30, 2013, have been spent on specific transportation purposes identified in the M1 Expenditure Plan. In addition, in accordance with Ordinance No. 3, Section 10, Paragraph 2, I certify that the M2 revenues, through fiscal year ending June 30, 2013, have been spent in compliance with the M2 Transportation Ordinance and Investment Plan.

for Frines

Jan Grimes, Chair Measure M Taxpayer Oversight Committee Orange County Auditor-Controller

M2

February 10, 2015

- To: Jeffrey Lalloway, Chairman Board of Directors Orange County Transportation Authority
- From: Taxpayer Oversight Committee

Subject: 24th Annual Measure M Public Hearing

In accordance with both Policy Resolution No. 1 "Citizens Oversight Committee," and Attachment C "Taxpayer Oversight Committee," the Taxpayer Oversight Committee (TOC) is required to conduct an annual public hearing to determine whether the Orange County Transportation Authority (Authority) is proceeding in accordance with the Measure M (M1) Countywide Traffic Improvement and Growth Management Plan, dated May 22, 1989 and the Renewed Measure M (M2) Transportation Ordinance and Investment Plan dated July 24, 2006.

The TOC conducted the annual public hearing on February 10, 2015. No items were presented at the hearing to indicate that the Authority was not proceeding in accordance with the M1 and the M2 Plans during 2014.

Based upon the above-mentioned hearing, 2013/14 Local Transportation Authority (LTA) financial audit results and all other information the TOC has to date, the TOC hereby finds the Authority is proceeding in accordance with both the M1 and the M2 Plans.

Also, in accordance with Ordinance No. 2, Section 12, Paragraph B.3, I certify that the expenditures from the trust fund, through fiscal year ending June 30, 2014, have been spent on specific transportation purposes identified in the M1 Expenditure Plan. In addition, in accordance with Ordinance No. 3, Section 10, Paragraph 2, I certify that the M2 revenues, through fiscal year ending June 30, 2014, have been spent in compliance with the M2 Transportation Ordinance and Investment Plan.

Sincerely.

Eric Woolery, Chair Measure M Taxpayer Oversight Committee Orange County Auditor-Controller

April 12, 2016

- To: Lori Donchak, Chair Board of Directors Orange County Transportation Authority
- From: Taxpayer Oversight Committee
- Subject: 25th Annual Measure M Public Hearing

In accordance with both Policy Resolution No. 1 "Citizens Oversight Committee," and Attachment C "Taxpayer Oversight Committee," the Taxpayer Oversight Committee (TOC) is required to conduct an annual public hearing to determine whether the Orange County Transportation Authority (Authority) is proceeding in accordance with the Measure M (M1) Countywide Traffic Improvement and Growth Management Plan and the Renewed Measure M (M2) Transportation Ordinance and Investment Plan.

The TOC conducted the annual public hearing on April 12, 2016. No items were presented at the hearing to indicate that the Authority was not proceeding in accordance with the M1 and the M2 Plans during 2015.

Based upon the above-mentioned hearing, 2014/15 Local Transportation Authority (LTA) financial audit results and all other information the TOC has to date, the TOC hereby finds the Authority is proceeding in accordance with both the M1 and the M2 Plans.

Also, in accordance with Ordinance No. 2, Section 12, Paragraph B.3, I certify that the expenditures from the trust fund, through fiscal year ending June 30, 2015, have been spent on specific transportation purposes identified in the M1 Expenditure Plan. In addition, in accordance with Ordinance No. 3, Section 10, Paragraph 2, I certify that the M2 revenues, through fiscal year ending June 30, 2015, have been spent in compliance with the M2 Transportation Ordinance and Investment Plan.

Eric Woolery, Chair Measure M Taxpayer Oversight Committee Orange County Auditor-Controller



April 11, 2017

- To: Michael Hennessey, Chair Board of Directors Orange County Transportation Authority
- From: Taxpayer Oversight Committee

Subject: 26<sup>th</sup> Annual Measure M Public Hearing

In accordance with Attachment C "Taxpayer Oversight Committee," the Taxpayer Oversight Committee (TOC) is required to conduct an annual public hearing to determine whether the Orange County Transportation Authority (Authority) is proceeding in accordance with the Renewed Measure M (M2) Transportation Ordinance and Investment Plan.

The TOC conducted the annual public hearing on April 11, 2017. No items were presented at the hearing to indicate that the Authority was not proceeding in accordance with the M2 Plans during 2016.

Based upon the above-mentioned hearing, 2015/16 Local Transportation Authority (LTA) financial audit results and all other information the TOC has to date, the TOC hereby finds the Authority is proceeding in accordance with the M2 Plan.

Also, in accordance with Ordinance No. 3, Section 10, Paragraph 2, I certify that the M2 revenues, through fiscal year ending June 30, 2016, have been spent in compliance with the M2 Transportation Ordinance and Investment Plan.

Eric Woolery, Chair Measure M Taxpayer Oversight Committee Orange County Auditor-Controller



April 10, 2018

To: Lisa Bartlett, Chairwoman Board of Directors Orange County Transportation Authority

From: Taxpayer Oversight Committee

Subject: 27<sup>th</sup> Measure M2 Annual Public Hearing

In accordance with Attachment C "Taxpayer Oversight Committee," the Taxpayer Oversight Committee (TOC) is required to conduct an annual public hearing to determine whether the Orange County Transportation Authority (Authority) is proceeding in accordance with the Renewed Measure M (M2) Transportation Ordinance and Investment Plan.

The TOC conducted the annual public hearing on April 10, 2018. No items were presented at the hearing to indicate that the Authority was not proceeding in accordance with the M2 Transportation Ordinance and Investment Plan during 2017.

Based upon the above-mentioned hearing, 2016/17 Local Transportation Authority (LTA) financial audit results and all other information the TOC has to date, the TOC hereby finds the Authority is proceeding in accordance with the M2 Transportation Ordinance and Investment Plan.

Also, in accordance with Ordinance No. 3, Section 10, Paragraph 2, I certify that the M2 revenues, through fiscal year ending June 30, 2017, have been spent in compliance with the M2 Transportation Ordinance and Investment Plan.

Sincerely,

Eric Woolery, Chair Measure M2 Taxpayer Oversight Committee Orange County Auditor-Controller



June 11, 2019

To: Tim Shaw, Chairman Board of Directors Orange County Transportation Authority

From: Taxpayer Oversight Committee

Subject: 28<sup>th</sup> Measure M2 Annual Public Hearing

In accordance with Attachment C "Taxpayer Oversight Committee," the Taxpayer Oversight Committee (TOC) is required to conduct an annual public hearing to determine whether the Orange County Transportation Authority (Authority) is proceeding in accordance with the Renewed Measure M (M2) Transportation Ordinance and Investment Plan.

The TOC conducted the annual public hearing on June 11, 2019. No items were presented at the hearing to indicate that the Authority was not proceeding in accordance with the M2 Transportation Ordinance and Investment Plan during 2018.

Based upon the above-mentioned hearing, 2017/18 Local Transportation Authority (LTA) financial audit results and all other information the TOC has to date, the TOC hereby finds the Authority is proceeding in accordance with the M2 Transportation Ordinance and Investment Plan.

Also, in accordance with Ordinance No. 3, Section 10, Paragraph 2, I certify that the M2 revenues, through fiscal year ending June 30, 2017, have been spent in compliance with the M2 Transportation Ordinance and Investment Plan.

E- 76 Woolen

Eric Woolery, Chair Measure M2 Taxpayer Oversight Committee Orange County Auditor-Controller



June 9, 2020

To:	Steve Jones, Chairman
	Board of Directors
	Orange County Transportation Authority

From: Taxpayer Oversight Committee

Subject: 29<sup>th</sup> Measure M2 Annual Public Hearing

In accordance with Attachment C "Taxpayer Oversight Committee," the Taxpayer Oversight Committee (TOC) is required to conduct an annual public hearing to determine whether the Orange County Transportation Authority (Authority) is proceeding in accordance with the Renewed Measure M (M2) Transportation Ordinance and Investment Plan.

The TOC conducted the annual public hearing on June 9, 2020. No items were presented at the hearing to indicate that the Authority was not proceeding in accordance with the M2 Transportation Ordinance and Investment Plan during 2019.

Based upon the above-mentioned hearing, 2018/19 Local Transportation Authority (LTA) financial audit results and all other information the TOC has to date, the TOC hereby finds the Authority is proceeding in accordance with the M2 Transportation Ordinance and Investment Plan.

Also, in accordance with Ordinance No. 3, Section 10, Paragraph 2, I certify that the M2 revenues, through fiscal year ending June 30, 2019, have been spent in compliance with the M2 Transportation Ordinance and Investment Plan.

Frank Davies, Chair Measure M2 Taxpayer Oversight Committee Orange County Auditor-Controller



June 9, 2021

- To: Andrew Do, Chairman Board of Directors Orange County Transportation Authority
- From: Taxpayer Oversight Committee

Subject: 30<sup>th</sup> Measure M2 Annual Public Hearing

In accordance with Attachment C "Taxpayer Oversight Committee," the Taxpayer Oversight Committee (TOC) is required to conduct an annual public hearing to determine whether the Orange County Transportation Authority (Authority) is proceeding in accordance with the Renewed Measure M (M2) Transportation Ordinance and Investment Plan.

The TOC conducted the annual public hearing on June 8, 2021. No items were presented at the hearing to indicate that the Authority was not proceeding in accordance with the M2 Transportation Ordinance and Investment Plan during 2020.

Based upon the above-mentioned hearing, 2019/20 Local Transportation Authority (LTA) financial audit results and all other information the TOC has to date, the TOC hereby finds the Authority is proceeding in accordance with the M2 Transportation Ordinance and Investment Plan.

Also, in accordance with Ordinance No. 3, Section 10, Paragraph 2, I certify that the M2 revenues, through fiscal year ending June 30, 2020, have been spent in compliance with the M2 Transportation Ordinance and Investment Plan.

Frank Davies, Chair Measure M2 Taxpayer Oversight Committee Orange County Auditor-Controller



June 14, 2022

- To: Mark A. Murphy, Chairman Board of Directors Orange County Transportation Authority
- From: Taxpayer Oversight Committee
- Subject: 31st Measure M Annual Public Hearing

In accordance with Attachment C of the Renewed Measure M (M2) Ordinance No. 3 (M2 Ordinance), the Taxpayer Oversight Committee (TOC) is required to conduct an annual public hearing to determine whether the Orange County Local Transportation Authority (OCLTA) is proceeding in compliance with the M2 Ordinance and Investment Plan (Plan).

The TOC conducted the annual public hearing on June 14, 2022. No items were presented at the hearing to indicate that the OCLTA was not proceeding in accordance with the Renewed Measure M Transportation Ordinance and Plan during 2021.

Based upon the above-mentioned hearing, fiscal year 2020-21 Local Transportation Authority (LTA) financial audit results and all other information the TOC has to date, the TOC hereby finds the OCLTA is proceeding in accordance with the M2 Ordinance and Plan.

Also, in accordance with the M2 Ordinance No. 3, Section 10, Paragraph 2, I certify that the M2 revenues, through fiscal year ending June 30, 2021, have been spent in compliance with the M2 Ordinance and Plan.

Frank Davies, Chair Measure M Taxpayer Oversight Committee Orange County Auditor-Controller

June 23, 2023

Hon. Gene Hernandez Chair, Board of Directors Orange County Transportation Authority 550 S. Main Street Orange, CA 92868

In accordance with Attachment C of the Renewed Measure M Transportation Ordinance and Investment Plan – Ordinance No. 3, the Taxpayer Oversight Committee (TOC) is required to conduct an annual public hearing to determine whether the Orange County Local Transportation Authority (OCLTA) is proceeding in accordance with the Renewed Measure M Transportation Ordinance and Investment Plan.

Based upon the above-mentioned hearing and the information presented at the meeting performed for fiscal year 2021-22, the TOC found that OCTA is proceeding in accordance with the Renewed Measure M Transportation Ordinance and Investment Plan.

I can attest, per attachment D, Section IV, Paragraph D, that the TOC conducted the annual public hearing on June 13, 2023. Although I voted in opposition to the motion based on my comments in the meeting, I witnessed the committee approve the item to certify that OCLTA is proceeding in accordance the Renewed Measure M Transportation Plan during Fiscal Year 2021-2022.

Furthermore, Renewed Measure M Transportation Ordinance and Investment Plan – Ordinance No. 3, requires my certification, under Section 10, Paragraph 2, "whether the Revenues have been spent in compliance with the Plan."

In contrast with my "no" vote in the above stated TOC action, I can certify under Section 10, Paragraph 2, based on the following:

- information presented at the TOC meeting on June 13, 2023;
- that these related procedures presented at the same meeting could protect against "cheaters"; and
- assurance that OCTA is in compliance with Measure M2 from Internal Audit Director, Chief Financial Officer and OCTA Legal Counsel; that

no information has come to my attention that would lead to my conclusion that OCLTA is not in compliance with the revenues being spent according to the mandates of the Plan.

Going forward, I am requesting an "independent, outside audit" to provide an opinion on OCTA's material compliance with the Ordinance.

Sincere rew N. Hamilton

Chair, Taxpayer Oversight Committee

#### ATTACHMENT B

#### PROCEDURES TO AMEND THE RENEWED MEASURE M TRANSPORTATION INVESTMENT PLAN AND ORDINANCE NO. 3 LANGUAGE EXCERPT AND AMENDMENT HISTORY

#### PROCEDURES

The Orange County Local Transportation Authority (OCLTA) Ordinance No. 3 and Renewed Measure M (M2) Transportation Investment Plan (Plan) approved by the OCLTA Board of Directors (Board) on July 24, 2006, includes the following procedures to amend the OCLTA M2 Ordinance and the M2 Plan approved by Orange County voters on November 6, 2007, by the OCTLA Board:

A proposed amendment which eliminates a program or project specified on page 31 of the Plan shall not be adopted unless the Board adopts a finding that the transportation purpose of the program or project to be eliminated will be satisfied by a different program or project.

A proposed amendment which changes in funding categories, programs, or projects identified within the expenditure plan, page 31 of the Plan, shall be first approved by a two-thirds vote of the Taxpayers Oversight Committee.

Proposed amendments to the Plan and Ordinance No. 3 shall be presented to the Board. The Board shall set a date no sooner than 30 days thereafter for a public hearing to consider the proposed amendment(s), and the proposed amendment(s) shall be transmitted to the County Board of Supervisors and the city council of each Orange County city not less than 30 days prior to the public hearing.

Local agencies may offer comments in writing or in person at the public hearing and such comments shall be incorporated into the public record of the hearing.

The Board shall hold a public hearing prior to the adoption of the amendment.

The amendment shall be passed by a roll call vote with at least a two-thirds majority of Board members.

The Orange County Transportation Authority shall give written notice of the amendment to the County Board of Supervisors and all city councils.

Amendment(s) to the Plan or Ordinance No. 3 shall become effective 45 days after adoption.

In addition, a proposed amendment which changes funding allocations among the four major categories of: freeway projects, streets and roads projects, transit projects, and environmental cleanup projects, as identified on page 31 of the Plan; or which changes funding allocations for Local Fair Share Program net revenues (Section IV, C, 3 of Attachment B) shall be approved by a simple majority vote of the electors before going into effect.

#### Orange County Local Transportation Authority Ordinance No. 3 Amendment Excerpt Page 7

#### SECTION 12. AMENDMENTS

The Authority may amend the Ordinance, including the Plan, to provide for the use of additional federal, state, and local funds, to account for unexpected revenues, or to take into consideration unforeseen circumstances. The Authority shall notify the board of supervisors and the city council of each city in the county and provide them with a copy of the proposed amendments, and shall hold a public hearing on proposed amendments prior to adoption, which shall require approval by a vote of not less than two thirds of the Authority Board of Directors. Amendments shall become effective forty-five days after adoption. No amendment to the Plan which eliminates a program or project specified on Page 31 of the Plan shall be adopted unless the Authority Board of Directors adopts a finding that the transportation purpose of the program or project to be eliminated will be satisfied by a different program or project. No amendment to the Plan which changes the funding categories, programs or projects identified on page 31 of the Plan shall be adopted unless the amendment to the Plan is first approved by a vote of not less than two thirds of the Committee. In addition, any proposed change in allocations among the four major funding categories of freeway projects, street and road projects, transit projects and Environmental Cleanup projects identified on page 31 of the Plan, or any proposed change of the Net Revenues allocated pursuant to Section IV C 3 of Attachment B for the Local Fair Share Program portion of the Streets and Roads Projects funding category, shall be approved by a simple majority vote of the electors before going into effect.

#### Ordinance No. 3 Amendment History

#### **Ordinance Amendments**

- 1. November 25, 2013: Strengthens the eligibility and selection process for Taxpayers Oversight Committee (TOC) members to prevent any person with a financial conflict of interest from serving as a member. Also requires currently elected or appointed officers who are applying to serve on the TOC to complete an "Intent to Resign" form.
- December 14, 2015 (corrected March 14, 2016): Accounts for additional funding from Project T allocated to the Fare Stabilization Program by changing Attachment B language to reflect a 1.47% delegation (rather than 1%) of Project U funding towards Fare Stabilization. Corrected amendment language was presented to the Board of Directors (Board) on March 14, 2016.
- 3. June 22, 2020: Temporarily changes the maintenance of effort requirements for fiscal year 2019-20 and fiscal year 2020-21 to assist local jurisdictions through the unprecedented period of uncertainty due to the economic impacts of the 2020 coronavirus pandemic.
- 4. May 24, 2021: Extends temporary changes for maintenance of effort requirements for fiscal year 2020-21 into fiscal year 2021-22 to continue assisting local jurisdictions during the coronavirus pandemic.

#### Plan Amendments

- 1. November 9, 2012: Reallocation of funds within the freeway program between State Route 91 and Interstate 405
- 2. December 14, 2015 (corrected March 14, 2016): Closeout of Project T and reallocation of remaining funds within the Transit Program between Metrolink Service Expansion Project (Project R) and Fare Stabilization Program (Project U). Corrected amendment language was presented to the Board on March 14, 2016.

Reference	Original	Proposed Changes
Section 10.2 – Page 5	The County of Orange Auditor- Controller ("Auditor-Controller"), in the capacity as Chair of the Taxpayer Oversight Committee, shall annually certify whether the Revenues have been spent in compliance with the Ordinance.	The Taxpayer Oversight Committee shall annually certify whether the Revenues have been spent in compliance with the Ordinance.
Attachment A – Page 28	The annual audits, and annual reports detailing project progress, will be sent to the Orange County taxpayers every year and will be reviewed in public session by a special Taxpayer Oversight Committee that can raise fiscal issues, ask tough questions, and must independently certify, on an annual basis, that transportation dollars have been spent strictly according to the Renewed Measure M Investment Plan.	No Change
Attachment A – Page 29	Spending decisions must be annually reviewed and certified by an independent Taxpayer Oversight Committee.	No Change
Attachment A – Page 29 Attachment C – Section IV. D – Page C-4	The elected Auditor/Controller of Orange County must annually certify that spending is in accordance with the Plan. The Committee shall review yearly audits and hold an annual public hearing to determine whether the Authority is proceeding in accordance with the Plan. The Chair shall annually certify, whether the Devenues	The Taxpayer Oversight Committee must annually certify that spending is in accordance with the Plan. The Committee shall review yearly audits and hold an annual public hearing to determine whether the Authority is proceeding in accordance with the Plan. The
	certify whether the Revenues have been spent in compliance with the Plan.	Committee will also certify whether the Revenues have been spent in compliance with the Plan.

No. - Number



#### September 27, 2023

Septembe	r 27, 2023
То:	Finance and Administration Committee
From:	Darrell E. Johnson, Chief Executive Officer
Subject:	2023 Measure M2 Sales Tax Forecast

#### Overview

The Orange County Transportation Authority contracts with MuniServices, LLC and three universities to forecast Measure M2 taxable sales. MuniServices, LLC and the three universities have each provided updated forecasts and staff has incorporated the new information into the annual update for the long-range forecast of Measure M2 taxable sales.

#### Recommendation

Receive and file as an information item.

#### Background

On March 28, 2016, the Orange County Transportation Authority (OCTA) Board of Directors (Board) directed staff to forecast Measure M2 (M2) taxable sales by utilizing MuniServices, LLC (MuniServices) forecasted taxable sales growth rates for the first five years of the forecast period, and average growth rates based on forecasted taxable sales from three universities: Chapman University (Chapman), California State University, Fullerton (CSUF), and University of California, Los Angeles (UCLA), for the remaining years.

OCTA received the final M2 sales tax payment for fiscal year (FY) 2022-23 in August 2023 and has prepared the 2023 M2 sales tax forecast.

#### Discussion

M2 sales tax receipts for FY 2022-23 increased by 3.35 percent compared to the prior FY. Total M2 sales tax receipts for FY 2022-23 are \$439 million, which is the highest amount of M2 sales tax receipts received in any FY. The 2023 M2 sales tax forecast was completed incorporating the final sales tax receipts for FY 2022-23 and the updated sales tax forecasts provided by MuniServices, CSUF,

#### 2023 Measure M2 Sales Tax Forecast

Chapman, and UCLA. The new forecast projects sales tax available to support the M2 program to be \$14.8 billion over the 30-year period. This represents a year-over-year decrease of \$0.2 billion in forecasted sales tax when compared to last year's forecast of \$15 billion.

The MuniServices forecast includes the period from FY 2023-24 through FY 2027-28. The average annual sales tax growth rate over that period based on the MuniServices forecast is 3.4 percent. The three-university average annual growth rate for the remaining years (FY 2028-29 through FY 2040-41) is 3.3 percent and the average annual growth rate over the entire forecast period is also 3.3 percent.

Staff will continue to monitor the short- and long-term impacts of several variables on M2 sales tax revenues. These variables include inflation, interest rates, Orange County's population growth, and the likelihood of a mild recession. Staff will also determine the impacts of the updated M2 sales tax forecast to M2 programs and projects and return to the Board in November 2023 with an updated Next 10 Plan.

#### Summary

OCTA has finalized sales tax receipts for FY 2022-23 and completed the 2023 M2 sales tax forecast based on updated sales tax forecasts from MuniServices, CSUF, Chapman, and UCLA. It is anticipated that total sales tax available to support the M2 program will be \$14.8 billion. This represents a year-over-year decrease of \$0.2 billion in sales tax when compared to last year's forecast of \$15 billion. Staff will determine the impacts of the forecast to M2 programs and projects and return to the Board in November 2023 with an updated Next 10 Delivery Plan.

#### Attachment

A. Orange County Transportation Authority M2 Sales Tax Revenue Forecast – 2023

#### Prepared by:

Sam Kaur Department Manager, Revenue Administration (714) 560-5889 Approved by:

Andrew Oftelie Chief Financial Officer, Finance and Administration (714) 560-5649



#### Orange County Transportation Authority M2 Sales Tax Revenue Forecast - 2023 In Nominal Dollars

			Chapman		UCLA		CSUF	CSUF		MuniServices		d Forecast
	Fiscal	Actual	Gross	Growth	Gross	Growth	Gross	Growth	Gross	Growth	Gross	Blended
	Year	Growth	Sales Tax*	Rate	Sales Tax	Rate	Sales Tax	Rate	Sales Tax	Rate	Sales Tax	Growth Rate
	2011 *	6.50%	61,756,868	-	61,756,868	-	61,756,868	-	61,756,868	-	61,756,868	-
	2012	6.20%	250,892,931	-	250,892,931	-	250,892,931	-	250,892,931	-	250,892,931	-
	2013	6.17%	266,384,076	-	266,384,076	-	266,384,076	-	266,384,076	-	266,384,076	-
	2014	4.96%	279,599,946	-	279,599,946	-	279,599,946	-	279,599,946	-	279,599,946	-
	2015	4.30%	291,615,675	-	291,615,675	-	291,615,675	-	291,615,675	-	291,615,675	-
Actuals	2016	3.20%	300,944,523	-	300,944,523	-	300,944,523	-	300,944,523	-	300,944,523	-
stua	2017	2.60%	308,768,664	-	308,768,664	-	308,768,664	-	308,768,664	-	308,768,664	-
Ă	2018	4.12%	321,480,529	-	321,480,529	-	321,480,529	-	321,480,529	-	321,480,529	-
	2019	3.38%	332,358,188	-	332,358,188	-	332,358,188	-	332,358,188	-	332,358,188	-
	2020	-4.33%	317,963,821	-	317,963,821	-	317,963,821	-	317,963,821	-	317,963,821	-
	2021	8.61%	345,345,181	-	345,345,181	-	345,345,181	-	345,345,181	-	345,345,181	-
	2022	23.04%	424,896,566	-	424,896,566		424,896,566	-	424,896,566	-	424,896,566	-
	2023	3.35%	439,123,114	-	439,123,114		439,123,114	-	439,123,114	-	439,123,114	-
n	2024		441,182,120	0.5%	441,354,741	0.5%	452,183,424	3.0%	449,505,318	2.4%	449,505,318	2.4%
Short-Term	2025		467,525,892	6.0%	449,486,718	1.8%	467,689,392	3.4%	467,135,217	3.9%	467,135,217	3.9%
÷	2026		481,894,927	3.1%	466,356,629	3.8%	485,811,771	3.9%	485,874,110	4.0%	485,874,110	4.0%
ho	2027		500,085,447	3.8%	487,228,593	4.5%	502,846,624	3.5%	503,519,498	3.6%	503,519,498	3.6%
s	2028		519,605,238	3.9%	508,362,997	4.3%	519,211,647	3.3%	520,083,522	3.3%	520,083,522	3.3%
	2029		540,217,001	4.0%	530,111,358	4.3%	534,767,534	3.0%			539,571,030	3.7%
	2030		562,130,189	4.1%	551,656,833	4.1%	548,683,670	2.6%			558,857,052	3.6%
	2031		582,402,744	3.6%	573,100,500	3.9%	561,846,866	2.4%			577,285,494	3.3%
	2032		604,355,344	3.8%	594,846,438	3.8%	575,442,395	2.4%			596,496,681	3.3%
۶	2033		627,381,085	3.8%	616,957,036	3.7%	589,952,973	2.5%			616,476,600	3.3%
err	2034		650,896,815	3.7%	639,302,060	3.6%	605,565,167	2.6%			637,059,510	3.3%
Long-Term	2035		674,732,654	3.7%	662,111,745	3.6%	621,352,680	2.6%			657,948,637	3.3%
ũ	2036		700,946,384	3.9%	685,325,640	3.5%	637,297,318	2.6%			679,786,414	3.3%
	2037		726,328,167	3.6%	709,041,450	3.5%	653,199,581	2.5%			701,487,136	3.2%
	2038		751,566,399	3.5%	733,346,994	3.4%	668,894,059	2.4%			723,245,915	3.1%
	2039		780,684,764	3.9%	757,976,308	3.4%	684,409,758	2.3%			746,275,131	3.2%
	2040		806,753,992	3.3%	782,877,943	3.3%	700,300,676	2.3%			768,530,047	3.0%
	2041 *		627,361,631	3.7%	606,152,293	3.2%	537,149,243	2.3%			594,054,512	3.1%
		Total	\$ 14,987,180,874	3.6%	\$ 14,736,726,356	3.5%	\$ 14,287,734,859	2.8%			\$ 14,764,321,908	3.3%

\*\* Fiscal year 2011 includes sales tax receipts for one quarter and fiscal year 2041 represents forecasted sales tax receipts for three quarters.



November	6, 2023
То:	Executive Committee
From:	Darrell E. Johnson, Chief Executive Officer
Subject:	Measure M2 2023 Update: Next 10 Delivery Plan

#### Overview

The Measure M2 Next 10 Delivery Plan aims to strategically deliver Measure M2 freeway, roadway, transit, and environmental projects. A comprehensive review of the M2 Next 10 Delivery Plan was recently conducted to incorporate updates to the Measure M2 sales tax revenue forecast, external funding assumptions, and project information. As a result of this review, staff has prepared the 2023 update of the Measure M2 Next 10 Delivery Plan. The 2023 update verifies the realization of Measure M2 near-term commitments through fiscal year 2032, maintains fiscal sustainability, and strives to deliver transportation benefits expeditiously to the benefit of the Orange County community. The draft update is presented to the Board of Directors for review and approval.

#### Recommendations

- A. Adopt the 2023 Measure M2 Next 10 Delivery Plan.
- B. Direct staff to continue to work with Metrolink to develop a financially sustainable service plan.
- C. Direct staff to continue to monitor revenue and project cost shifts that could affect the delivery plan and return to the Board of Directors with changes if necessary.

#### Background

On November 7, 2006, Orange County voters, by nearly 70 percent, approved the Renewed Measure M Transportation Investment Plan (Plan) for the Measure M2 (M2) one-half cent sales tax for a period of 30 years through 2041. The M2 Plan defines the general scope of the programs and projects that are to be delivered within four primary categories: freeways, streets and roads, transit, and environmental programs. The M2 Plan summary page is included as Attachment A.

The Orange County Transportation Authority (OCTA) is committed to delivering the programs and projects in the M2 Plan, fulfilling the promises made to voters. Fulfilling this commitment began with the development of delivery plans to expedite the implementation of M2 projects and programs. The delivery plans validate OCTA's ability to deliver the M2 Plan consistent with commitments to voters, outline a near-term work plan to promote effectiveness and efficiency, establish a common understanding among M2 stakeholders, set a baseline upon which future changes are measured, and provide the basis for the preparation of OCTA's budgets and financial plans for capital projects. To date, the Board of Directors (Board) has adopted three types of delivery plans:

- The 2007 Early Action Plan to mobilize the M2 Plan;
- The 2012 M2020 Plan to outline a delivery plan through 2020;
- The 2016 Next 10 Delivery Plan (Next 10 Plan), which replaced the M2020 plan and addressed economic changes and impacts to M2 Plan delivery.

Since 2016, the Next 10 Plan has been regularly updated. The latest update of the Next 10 Plan was presented to the Board in November 2022 and spanned fiscal year (FY) 2022-23 to FY 2031-32. The draft 2023 update of the Next 10 Plan maintains the same time frame. The Next 10 Plan is intended to be a living document with delivery time frames that shift every two years to ensure the outlook on revenues, project costs, and delivery schedules remain current and provides a path forward.

OCTA receives annual updates to the M2 sales tax revenue forecasts; the most recent update was presented to the Board on October 9, 2023. Sales tax collections for FY 2022-23 grew by 3.35 percent to \$439 million, which is the highest annual sales tax collection for M2. Despite this, the 2023 M2 sales tax revenue forecast is estimated to be \$14.8 billion, which represents a 1.3 percent decrease from what was assumed in the 2022 Next 10 Plan. In the long term, the revenue forecasts assume an annual average growth rate of approximately 3.3 percent. While a reduction in sales tax revenues affects the M2 Program as a whole, in most areas of the M2 Plan, programs can be scaled to available revenues.

OCTA also monitors construction market conditions key indicators to provide insight on potential construction cost drivers that could affect projects delivered within the Next 10 Plan timeframe. On October 9, 2023, the fall market conditions analysis and forecast which was presented to the Board, indicated a potential for a return to a normal inflationary environment due to a gradual decline of inflation in the near term.

#### Discussion

The 2023 Next 10 Plan, as well as prior delivery plans, were developed based on three fundamental principles: fulfill the commitment to voters, ensure fiscal sustainability, and implement projects and programs effectively and expeditiously. First, the annual review of the Next 10 Plan tests and validates whether the complete M2 Plan can be delivered consistent with the commitments to voters. Second, financial analysis of the latest revenue forecast and project information ensures that the rate of expenditures is financially sustainable and that M2 can withstand economic fluctuations over the life of M2 through 2041. Third, the Next 10 Plan aims to implement projects and programs effectively and expeditiously so the public can realize the benefits of M2 as early as possible.

The 2023 update of the Next 10 Plan, included as Attachment B, incorporates the \$14.8 billion 2023 M2 sales tax revenue forecast, programmed external revenues, and refined project information. Through this effort, OCTA can confirm that the M2 Plan remains deliverable; however, this update continues to emphasize that Metrolink operations require close monitoring. Additional details on Metrolink are included under the transit section of this report. The 2023 update also continues progress on near-term projects and prepares additional projects for delivery while optimizing the level of debt financing, which assumes no additional bond issuances through 2041. An M2 cash flow summary chart reflecting prudent annual ending balances through 2041 is included as Attachment C.

Sales tax revenues and market pressures will continue to fluctuate due to unpredictable changes in the economy. OCTA will also need to monitor and manage regulatory risks. However, these uncertainties do not alter the M2 commitments. Some of the strategies that OCTA will continue to employ to uphold voter-commitments include using innovative project delivery methods, managing the scope and cost of remaining freeway projects in conjunction with the California Department of Transportation, working proactively with stakeholders and communities, continuing to closely monitor market conditions, and pursuing external grants to supplement M2 funds.

The 2023 Next 10 Plan outlines an investment of approximately \$5.6 billion to improve the local transportation system from FY 2022-23 through FY 2031-32 (Attachment C); the planned deliverables along with progress to date are included as Attachment D. The following sections provide a brief overview of what is included in the 2023 Next 10 Plan.

#### Freeway Program

The M2 Freeway Program consists of 13 projects listed in the M2 Plan, which have been subdivided into 30 project segments for delivery purposes. The included projects have defined project scopes and cannot be scaled to available revenue. As of June 2023, 13 project segments have been completed, five are in construction, and eight are initiating design/readying for construction. The remaining four project segments are currently in various stages of project development. With this progress, OCTA remains on track to complete 27 of the 30 freeway projects, effectively 90 percent of the M2 Freeway Program by 2030, ten years in advance of the M2 Plan horizon. This outcome fulfills the goal of delivering project benefits early, despite extraordinary financial and regulatory challenges.

Included in the M2 Freeway Program is the Environmental Mitigation Program. OCTA has purchased seven properties and is addressing the balance of the freeway program mitigation needs through restoration projects on 12 publicly owned properties. The 2023 Next 10 Plan accounts for the recurring costs for the management and support of the program, as well as an annual deposit of approximately \$2.9 million to fund a non-wasting endowment to maintain the purchased properties. While the performance of the endowment fund may affect the timeframe for full funding, current projections indicate that OCTA remains on track to meet the endowment target of \$46.2 million in FY 2027-28. Regular reports on the status of the endowment are provided to the Board as a standalone item.

Streets and Roads Program

The M2 streets and roads elements are programmatic and scale to available revenues. The M2 Streets and Roads Program includes three programs: Regional Capacity Program (RCP {Project O}), Regional Traffic Signal Synchronization Program (RTSSP {Project P}), and the Local Fair Share Program (Project Q). The RCP makes funding available on an annual basis to address roadway bottlenecks and close gaps in the regional roadway network. The RTSSP provides ongoing funding support to ensure a network of 2,000 intersections across the County remain coordinated to minimize stop-and-go traffic. Lastly, the Local Fair Share Program will continue to provide flexible funding to local jurisdictions to improve and maintain streets or for other local transportation priorities including bicycle trails, sidewalks, or community transit services. The assumptions for the funding of the three programs remain on a pay-as-you-go basis. The 2023 Next 10 Plan assumes annual calls for projects (call) for Project O and Project P, as well as provide a reliable, flexible funding source for local jurisdictions for transportation improvements through 2041.

#### Transit Program

The M2 Transit Program includes funding for Metrolink operations, station and infrastructure improvements (Project R), implementation of the OC Streetcar (Project S), expanded mobility for seniors and persons with disabilities (Project U), funding for community-based transit circulators (Project V), and enhanced passenger amenities for Orange County's busiest transit stops (Project W).

Close monitoring of Metrolink operations is necessary to ensure sustainability through 2041. Metrolink ridership recovery continues to struggle, which impacts farebox revenues and cost recovery. To exacerbate this shortfall, operating costs have also increased. Metrolink has maintained approximately 85 percent of pre-pandemic service levels in order to manage costs while also working on campaigns to attract more riders and studies to enhance crew and equipment efficiency. Without changes in service levels, ridership growth, and operations and rehabilitation costs, the current service cannot be sustained beyond FY 2031-32. Staff has identified and is proposing to program Transit and Intercity Rail Capital Program formula funds to help sustain Metrolink service. If this is approved in the coming months, the infusion of external funds is anticipated to extend Metrolink operations through FY 2037-38. OCTA will continue to actively engage with Metrolink and the other member agencies to monitor ridership levels and the financial impacts to M2.

Railroad track stabilization efforts in south Orange County have become a major focus area given its importance to continued operation of Metrolink in Orange County. To date, OCTA has invested \$12 million of M2 funds along with \$16 million of state and federal funds to ensure the safety of the railroad track. While emergency work has been completed and service has resumed, long-term solutions need to be developed to ensure the ability to provide rail service in this portion of the County. In partnership with key stakeholders, a planning study is currently underway to identify and evaluate short- and medium-term solutions with the goal of protecting the rail line in place. A separate study will follow to evaluate potential long-term solutions which may include relocation of the rail line. The lead agency for the long-term study has not been identified. As these studies progress, future updates to the Next 10 Plan will incorporate more current information.

Project S, transit extensions to Metrolink, funds the capital and long-term operating cost of the OC Streetcar, which is slated to be operational in 2024/early 2025. In addition, the amount of funding through 2041 for any additional extensions to Metrolink has been updated and is estimated to be approximately \$704 million in the current plan.

Project U is made up of three programs: Senior Mobility Program, Senior Non-Emergency Medical Transportation Program, and Fare Stabilization Program. While all three programs adjust to available revenue, the Fare Stabilization Program requires a minimum level of funding, which presented a challenge when sales tax revenues significantly decreased. OCTA proactively addressed this challenge with an early amendment to M2 Ordinance No. 3 to provide additional funding by transferring the savings from completed transit projects to this program. The 2023 Next 10 Plan projects adequate and stable funding for all three Project U programs through 2041.

Both Project V and Project W are funded on a pay-as-you-go basis. OCTA continues to communicate with local cities to support successful Project V services and evaluate opportunities for future service additions. The next Project V call for project is anticipated for issuance in late 2023. Through Project W, OCTA will continue to have the capacity to invest in amenities at the County's busiest transit stops.

Environmental Cleanup Program

The Environmental Cleanup Program (ECP) also adjusts to available revenues and is funded on a pay-as-you-go basis. ECP projects prevent the flow of trash and debris into waterways. The 2023 Next 10 Plan assumes continued commitment to annual water quality spot-improvement grants. Funding for larger scale, system-level improvements are assumed to occur in 2024, with future grant opportunities based on project success, local jurisdiction interest, and detailed cash flow analysis.

Key Risks and Actions to Protect M2 Delivery

Delivering a major program such as M2 is not without challenges. OCTA remains cognizant and continues to monitor delivery risks. A table of risks is included on pages six through eight in Attachment B, with the two key risks highlighted below.

 Financial – The 2023 sales tax revenue forecast of \$14.8 billion represents a slight decrease. While this may not affect the M2 programs that can scale to available revenue, programs that cannot do so easily, such as Metrolink, may be impacted. Additionally, 18 years of M2 delivery remain; fluctuations in economic conditions may affect future sales tax revenue forecasts.

Current external funding commitments are assumed in the M2 cash flow for the 2023 Next 10 Plan, but prospects of future revenues for highway projects are uncertain. State transportation policies continue to shift towards projects that reduce automobile travel, which could affect access to currently programmed, as well as future, state funding opportunities for

#### Measure M2 2023 Update: Next 10 Delivery Plan

the M2 Freeway Program. These policies are more suited for the advancement of transit projects where OCTA has more flexibility in defining the scale of project scopes. However, external funding opportunities for transit capital projects are contingent on developing plans to sustain the ongoing operational cost of such services as the grants primarily fund the initial capital costs. Future updates of the Next 10 Plan may include outcome of transit project development activities.

- Regulatory Current state planning and project approval policies place great emphasis on reducing travel by automobile and encourage project alternatives that promote short trips where possible, such as travel by transit, bicycling or walking, and use of zero-emission vehicles. These requirements will affect the project environmental review process. The majority of M2 freeway projects, where this risk could manifest itself, have obtained the necessary approvals, but if the approvals require a review or revision, these new requirements could impact delivery. This risk is compounded by the fact that the current rules do not permit OCTA to take credit for M2-funded services such as regional rail service or community-based transit circulators.
- Climate Over the past several years, coastal storm surges, combined with several other environmental factors, have damaged the Los Angeles – San Diego - San Luis Obispo rail corridor. These events have required increased maintenance and emergency repairs to stabilize the rail infrastructure. The emergency repairs have also led to intermittent service loss and delays. Although the affected portion of the railroad tracks in the City of San Clemente is located in Orange County, this rail corridor is vital for State-supported intercity rail (Pacific Surfliner), freight connection to the Port of San Diego, and plays a strategic role in the operations of Camp Pendleton. The long-term solution will require collaboration from key stakeholders to develop and implement. OCTA will be an active participant in the process; future implications to M2 with respect to service levels or costs are unknown at this time.

Updated revenue assumptions and commitments result in a delivery plan that ensures the M2 promises to voters are upheld. This balanced plan not only allows OCTA to maintain current commitments but will also allow OCTA to weather reasonable changes to cost or revenues in the future while reducing reliance on debt financing.

#### Measure M2 2023 Update: Next 10 Delivery Plan

#### Summary

Staff has reviewed and updated the Next 10 Plan with the \$14.8 billion sales tax revenue forecast, revised external funding, and refined project information. Strategic financial decisions to date result in a delivery plan that fulfills OCTA's commitment to the voters of Orange County. The 2023 updated Next 10 Plan is presented for Board review and approval.

#### **Attachments**

- A. Measure M Investment Summary
- B. 2023 Update, Next 10 Delivery Plan, 2023-2032, Draft
- C. 2023 Updated Next 10 Delivery Plan, Measure M2 Investments
- D. 2023 Updated Next 10 Delivery Plan, Progress on Deliverables

Prepared by:

Francesca Ching Section Manager, Measure M2 Program Management Office (714) 560-5625 Approved by:

Kia Mortazavi Executive Director, Planning (714) 560-5741

#### ATTACHMENT A



## Measure M Investment Summary

31

LOCATION	PROJECTS	COSTS 2005 estimates in millions	
Freeway Projects (in millions)			\$4,871.1
<ul> <li>I-5 Santa Ana Freeway Interchange Improvements</li> <li>I-5 Santa Ana/San Diego Freeway Improvements</li> <li>SR-22 Garden Grove Freeway Access Improvements</li> <li>SR-55 Costa Mesa Freeway Improvements</li> <li>SR-57 Orange Freeway Improvements</li> <li>SR-91 Riverside Freeway Improvements</li> <li>I-405 San Diego Freeway Improvements</li> <li>I-605 Freeway Access Improvements</li> <li>All Freeway Service Patrol</li> </ul>		\$470.0 1,185.2 120.0 366.0 258.7 908.7* 1,392.5* 20.0 150.0	
Streets & Roads Projects (in millions)         Regional Capacity Program         Regional Traffic Signal Synchronization Program         Local Fair Share Program	0 D 0	\$1,132.8 453.1 2,039.1	\$3,625.0
Transit Projects (in millions) High Frequency Metrolink Service Transit Extensions to Metrolink Metrolink Gateways Expand Mobility Choices for Seniors and Persons with Disabilities Community Based Transit/Circulators Safe Transit Stops	R S T U V	\$1,129.8* 1,000.0 57.9* 392.8* 226.5 25.0	\$2,832.0
Environmental Cleanup (in millions) Clean Up Highway and Street Runoff that Pollutes Beaches	8	\$237.2	\$237.2
Taxpayer Safeguards and Audits (in millions)       Collect Sales Taxes (State charges required by law)         Oversight and Annual Audits       Total (2005 dollars in millions)		\$178.0 118.6	\$296.6 \$11,861.9

\*Asterisk notes project estimates that have been amended since 2006.





# DELIVERY PLAN 2023-2032

# DRAFT



JPDATED NOVEMBER 2023



On November 13, 2023, the Orange County Transportation Authority (OCTA) Board of Directors (Board) will consider adoption of the Draft 2023 Updated Next 10 Delivery Plan (Next 10 Plan). The 2023 Next 10 Plan maintains the time frame of fiscal year (FY) 2022-23 through FY 2031-32 and incorporates refined project information including cost estimates, schedules, and available external funding.

#### Printed November 2023

For the latest version of the Next 10 Plan, including any edits or corrections, please visit: <u>www.octa.net/Next10</u>

For status updates on M2 projects and programs, including quarterly progress reports, please visit: <u>www.octa.net/m2</u> This page intentionally left blank

### Next 10 Plan Table of Contents

1.1	Introduction	3
1.2.	2023 Review	5
1.3.	Delivery Risks	5
1.4.	Guiding Principles	
1.5.	Updated Next 10 Plan Deliverables	9
1.6.	Oversight and Safeguards	14
1.7.	Sustainable Communities Strategy	15
1.8.	Funding Assumptions	
	Funding and Financing	
1.10	. Future Outlook	
Maa	sura M2 Transportation Invostment Plan	

#### II. Measure M2 Transportation Investment Plan

**Development of Next 10 Plan** 

2.1.	Freeway Program	
	Map of Freeway Program	25
	Project Schedules	26
	Program Fact Sheets (A – N)	
	Freeway Environmental Mitigation	
2.2.	Streets and Roads Program	
	Map of Streets and Roads Projects	73
	Funding Chart	74
	Program Fact Sheets (O, P, and Q)	75
2.3.	Transit Program	
	Map of Transit Projects	85
	Project Schedules	
	Program Fact Sheets (R, S, T, U, V, and W)	
2.4.	Environmental Cleanup Program	
	Next 10 Plan Project Schedule	103
	Program Fact Sheet (X)	
	<b>C</b>	

#### III. Appendix

Ι.

3.1.	Next 10 Plan Funding Assumptions	1	1	1
3.2.	Common Abbreviations	1	1	4

This page intentionally left blank



# Introduction



This page intentionally left blank



#### **1.1. Introduction**

Voters initially endorsed Measure M (M1) in 1990 with a sunset in 2011. On November 7, 2006, Orange County voters, by a margin of 69.7 percent, approved the Renewed Measure M Transportation Investment Plan (Plan) for the Measure M2 (M2) one-half cent sales tax for transportation improvements. With the approval of M2, the voters agreed to a continued investment of local tax dollars in Orange County's transportation infrastructure for another 30 years to 2041.

Since M2 (also branded externally as OC Go) approval, the OCTA Board has continued to pursue the expeditious implementation of M2 through the adoption of delivery plans. These delivery plans validate OCTA's ability to deliver the entire slate of M2 Plan elements, outline a near-term work plan to promote effectiveness and efficiency, establish a common understanding among M2 stakeholders, set a baseline upon which future changes are measured, and provide the basis for the preparation of OCTA's annual budgets for capital projects. They are developed based on three fundamental principles: to fulfill the commitments as promised to the voters, ensure fiscal sustainability, and implement projects and programs effectively and expeditiously. The goal is to bring transportation improvements to Orange County residents and commuters earlier, and as appropriate, address changes in sales tax revenue projections through strategic financing and augmenting the M2 Program with external revenue.

To date, there have been three delivery plans: Early Action Plan (EAP) adopted in 2007, M2020 Plan adopted in 2012 (intended to go through 2020), and the Next 10 Plan adopted on November 14, 2016. Due to significant changes in sales tax revenue projections, the M2020 Plan was replaced after four years with the Next 10 Plan that covered fiscal year (FY) 2016-17 through FY 2025-26. The Next 10 Plan was last updated in 2022 and spanned FY 2022-23 to FY 2031-32; the 2023 update maintains the same time frame. The intent is for the Next 10 Plan to be a living document with delivery time frames shifted every two years to ensure revenue and project information stay current.

To ensure and reconfirm the ability to deliver M2 through 2041, annual reviews and updates of the Next 10 Plan have taken place incorporating changes in sales tax revenue forecast assumptions, external revenue, and project cost and schedule refinement.

A summary of the adopted Next 10 Plan and annual updates of the base assumptions follow:

- The 2016 adopted Next 10 Plan set M2 project and program priorities based on a revenue forecast of \$14.2 billion through 2041. The Next 10 Plan revenues were augmented by net excess 91 Express Lanes revenue, in an amount not to exceed the project costs for two eligible projects on State Route 91 (SR-91) Project I between State Route 57 (SR-57) and State Route 55 (SR-55) and Project J between State Route 241 (SR-241) and the Riverside County Line. Net excess 91 Express Lanes revenue is designated for improvements on the SR-91 corridor.
- The 2017 update incorporated a revised \$13.5 billion revenue forecast and required bonding adjustments and inclusion of the full amount of eligible excess 91 Express Lanes revenue. The update also designated Project I as one of the priority projects for advancement through construction.
- The 2018 update incorporated a revised \$13.1 billion revenue forecast offset by an early \$300 million increase in captured external revenue. The update also responded to construction market concerns of potential project cost increases in the freeway program by incorporating a program level line item for economic uncertainty to ensure OCTA could weather fluctuations in M2 revenue receipts. The 2018 update anticipated up to four bond issuances during the Next 10 Plan period to accommodate market changes if necessary.
- The 2019 update incorporated a revised \$13.4 billion revenue forecast, which was the first increase in the M2 forecast since 2014. The increase was driven by the growing economy and the implementation of the Wayfair decision in California. The Wayfair related legislation enabled the collection of sales tax for out-of-state transactions. As a result of the decision, increased sales tax receipts were incorporated in the short-term forecast provided by MuniServices, LLC, which increased the overall long-term forecast.
  - The 2020 update incorporated a revised \$11.6 billion revenue forecast, the lowest since M2 inception. The substantial decrease was driven by uncertainties regarding the economic impacts of the coronavirus (COVID-19) pandemic. The update also shifted the time frame from FY 2016-17 through FY 2025-26 to FY 2020-21 through FY 2029-30 for more strategic, forward-thinking planning and adjusted commitments as appropriate. To maintain progress on near-term projects and ready additional projects for delivery per Board direction, one bond issuance was anticipated.
  - The 2021 update incorporated a revised \$13.2 billion revenue forecast. While the COVID-19 pandemic negatively impacted sales tax revenues through the first half of FY 2020-21, the second half of the FY showed tremendous growth as the Orange County economy began emerging from the pandemic. Sales tax collections for FY 2021-22 grew by 8.6 percent to \$345 million. As a result of higher sales tax

collections, the 2021 update reduced the amount of the one bond issuance anticipated.

• The 2022 update incorporated a revised \$15 billion revenue forecast. Orange County's economy continued to strongly emerge from the COVID-19 pandemic. Sales tax collections for FY 2021-22 grew by 23 percent to \$424 million, which is the highest annual sales tax collection for M2. As a result of the higher sales tax collections, the 2022 update eliminated the one bond issuance with no additional bonding anticipated through 2041.

#### 1.2. 2023 Review

The 2023 M2 sales tax revenue forecast of \$14.8 billion was presented to the Board on October 9, 2023. This represents a -1.3 percent, or a \$200 million decrease from what assumed the 2022 Next 10 Plan. Sales was in tax collections for FY 2022-23 grew by 3.35 percent to \$439 million, which is the highest annual sales tax collection for M2. Future year annual growth rates are forecasted to average approximately 3.3 percent. While a reduction in sales tax revenues affects the M2 Program as a whole, in most areas of the M2 Plan, programs can be scaled to available revenues.

Staff has reviewed and updated the cash flow for the complete M2 Plan of projects and programs. The 2023 update incorporates the latest M2 sales tax revenue forecast, current programmed external revenues, revised bonding assumptions, and refined project information. Through this process, staff confirms that the M2 Program remains deliverable; however, this update continues to emphasize that Metrolink operations require close monitoring.

#### 1.3. Next 10 Plan Delivery Risks

Delivering a major program such as M2 is not without challenges. OCTA remains cognizant and continues to monitor delivery risks. Three key risks are highlighted below.

<u>Financial</u> – The 2023 sales tax revenue forecast of \$14.8 billion represents a slight decrease. While this may not affect the M2 programs that can scale to available revenue, programs that cannot do so easily such as Metrolink may be impacted. Additionally, 18 years of M2 delivery remain; fluctuations in economic conditions may affect future sales tax revenue forecasts.

Current external funding commitments are assumed in the M2 cash flow for the 2023 Next 10 Plan, but prospects of future revenues for highway projects are uncertain. State transportation policies continue to shift towards projects that reduce automobile travel, which could affect access to currently programmed as well as future state funding opportunities for the M2 Freeway Program.

<u>Regulatory</u> – Current state planning and project approval policies place great emphasis on reducing travel by automobile and encourage project alternatives that promote short trips where possible, travel by transit, bicycling or walking, and use of zero-emission vehicles. These requirements will affect the project environmental review process. The majority of M2 freeway projects, where this risk would manifest itself, have obtained the necessary approvals, but if the approvals require a review or revision, these new requirements could impact delivery.

<u>Climate</u> – Over the past several years, coastal storm surges, combined with several other environmental factors, have damaged the Los Angeles – San Diego - San Luis Obispo rail corridor. These events required increased maintenance and emergency repairs to stabilize the rail infrastructure. The emergency repairs have also led to intermittent service loss and delays. Although the affected portion of the railroad tracks in the City of San Clemente is located in Orange County, this rail corridor is vital for State-supported intercity rail (Pacific Surfliner), freight connection to the Port of San Diego, and plays a strategic role in the operations of Camp Pendleton. The long-term solution will require collaboration from key stakeholders to develop and implement. OCTA will be an active participant in the process; future implications to M2 with respect to service levels or costs are unknown at this time.

A summary of risks, explanations, and suggested management actions are included in Exhibit 1.3. These are tracked, updated, and included in the M2 Quarterly Progress Reports presented to the Board throughout the year.

	Risk	Explanation	Action
	Moderate		One to Watch
	Financial		
1	Sales tax revenues are driven by economic conditions. The 2023 M2 revenue forecast is \$14.8 billion, which represents a \$200 million (-1.3 percent) year-over- year decrease from the 2022 forecast.	While the 2023 M2 sales tax revenue forecast is slightly lower, in most areas of the M2 Plan, programs can be scaled to available revenues. Additionally, 18 years of M2 delivery remain and fluctuations in economic conditions may affect future revenue projections.	Staff will continue to monitor sales tax revenue receipts to ensure delivery of M2 as promised to voters.
2	Reduced external funding opportunities for the M2 freeway program.	State and federal priorities continue to shift and favor projects that reduce automobile travel, which could affect access to currently programmed as well as future external funding opportunities for the M2 freeway projects.	Current external funding commitments are assumed in the M2 cash flow for the 2023 Next 10 Plan, but prospects of future revenues for freeway projects are low.

#### Exhibit 1.3: Summary of Delivery Risks

	Risk	Explanation	Action
3	Potential for an environment of increasing cost for M2 capital projects.	The fall 2023 update of the Next 10 Plan Market Conditions Forecast and Risk Analysis anticipates a tempering of inflationary pressures in 2024, 2025, and 2026. This is due to a decline of building permits, a slight increase in California unemployment rates, and moderating construction wages. Additionally, a majority of construction material costs declined.	The Next 10 Plan Market Conditions Forecast and Risk Analysis report is updated biannually and provides a three-year look ahead. OCTA will continue to monitor bid results and market conditions affecting project costs.
4	Schedule and scope changes on capital projects that impact delivery and project costs.	Changes as a result of updated highway standards, new regulatory requirements, or issues identified in the field may impact scope, schedule, and costs substantially.	OCTA will work closely with project partners and project contractors to limit changes in scope and schedules.
5	Increase Southern California Regional Rail Authority (Metrolink) train service as an alternative to driving within the limits of available revenue.	COVID-19 altered travel behavior, which has affected ridership and farebox revenues. The cost of Metrolink service continues to grow as contracted rates increase, the system ages, track-sharing arrangements with BNSF Railway Company (BNSF) are revised, and new air quality requirements are implemented.	External funding (one-time federal funds through the Coronavirus Aid, Relief and Economic Security Act, Coronavirus Response and Relief Supplemental Appropriations Act, and Infrastructure Investment and Jobs Act) has helped alleviate some near-term financial concerns, but increasing operational costs and slow ridership recovery affect long-term sustainability. OCTA will continue to work closely with Metrolink and member agencies to ensure cost increases are minimized, while continuing to seek external revenue.
	Resource		
6	Substantial work underway in the region has resulted in significant demand for professional and skilled labor which may impact delivery given the volume of the M2 capital program.	The fall 2023 update of the Next 10 Plan Market Conditions Forecast and Risk Analysis reflects a slight increase in unemployment rates. This may temper costs and reduce delivery risk.	OCTA will monitor resources for professional and skilled labor needed for project delivery. Expert and timely coordination between OCTA and project partners is imperative to manage this risk.

	Risk	Explanation	Action
7	New operational responsibilities with the OC Streetcar.	With the implementation of the OC Streetcar service, OCTA will be increasing its overall role in operations.	To ensure the success of the OC Streetcar, OCTA hired a streetcar operations manager with proven start-up experience to oversee start- up and daily operations. A contractor with extensive experience in operations of rail systems was selected to handle the startup and revenue operation phases.
	Climate		
8	Climate-related hazards could affect M2 investments.	OCTA has experienced hazards affecting M2 investments. The 2022 Coastal Fire impacted the M2 Environmental Mitigation Program (EMP) Pacific Horizon Preserve. Additionally, tidal events, ocean currents and waves, storm surges, and slope movement affect OCTA's railroad track in San Clemente.	OCTA has developed Fire Management Plans (FMP) for the seven properties purchased as part of the M2 Freeway EMP. Additionally, the Board adopted resolutions to authorize OCTA to take all necessary actions to address the emergency need for railroad track stabilization and protection.
	Regulatory		
9	Changing federal and state directives could affect M2 freeway project approvals.	Current state planning and project approval policies place great emphasis on reducing travel by automobile and encourage project alternatives that promote short trips where possible, travel by transit, bicycling or walking, and use of zero-emission vehicles. These requirements will affect the project environmental review process.	The majority of M2 freeway projects, where this risk would manifest itself, have obtained the necessary approvals. If the approvals require a review or revision, these new requirements could impact delivery.

#### 1.4. Guiding Principles

During the development of the EAP, guiding principles were established that set direction for staff on establishing priorities for freeway project delivery. These guiding principles continue to instruct us and were used to identify projects to recommend moving from the environmentally cleared/shelf-ready list to advancement through construction.

- Project Readiness
- Congestion Relief and Demand
- External Funding Availability
- Public Opinion and Support
- Project Sequencing and Connectivity
- Project Duration

#### 1.5. Updated Next 10 Plan Deliverables

Significant M2 progress and accomplishments have been made since 2007. The 2023 update of the Next 10 Plan confirms that M2 can be delivered consistent with the commitment to voters, however, Metrolink operations require close monitoring. To outline a near-term work plan to promote effectiveness and efficiency, ten deliverables on program and project delivery have been defined during the ten-year period from FY 2022-23 through FY 2031-32, equating to approximately \$5.6 billion invested to improve the local transportation system.

#### <u>Freeways</u>

#### 1. Deliver 13 freeway improvement projects through construction (Projects A-M).

**Status:** The M2 Freeway Program is currently made up of 30 projects/project segments of which 13 have been completed to date. Deliverable 1 includes 13 projects to be delivered through construction; Exhibit 1.5.1 reflects the projects along with latest phase, schedule and cost information. For more details, see updates in Section 2.1.

In	Construction		Construction Complete	Cost*
1.	Project C, D	Interstate 5 (I-5) between State Route 73 (SR-73) and Oso Parkway/Avery Parkway Interchange	2024	\$229.4
2.	Project C, D	I-5 between Oso Parkway and Alicia Parkway/La Paz Road Interchange	2024	\$227.0
3.	Project C	I-5 between Alicia Parkway and El Toro Road	2024	\$203.5
	Project C, D	I-5 between SR-73 and EI Toro Road Landscaping	2027	\$12.4
4.	Project F	SR-55 between Interstate 405 (I-405) and I-5	2027	\$505.7
5.	Project K	I-405 between SR-73 and Interstate 605 (I-605)	2024	\$1,620.0
			Subtotal	\$2,798.0
In	Design		Construction Complete	Cost*
6.	Project B	I-5 between I-405 and Yale Avenue	2029	\$230.5
7.	Project B	I-5 between Yale Avenue and SR-55	2029	\$200.4
8.	Project F	SR-55 between I-5 and SR-91	2029	\$131.3
9.	Project G	SR-57 Northbound from Orangewood Avenue to Katella Avenue	2028	\$71.8
10	. Project I	SR-91 between SR-55 and Lakeview Avenue	2028	\$126.3
				\$208.4

Exhibit 1.5.1. Phase, Schedule, and Cost of Deliverable 1 Projects

In Design		Construction Complete	Cost*
12. Project I	SR-91 between Acacia Street and La Palma Avenue	2029	\$116.2
13. Project M	I-605 Katella Avenue Interchange	2026	\$29.0
		Subtotal	\$1,113.9
	D	eliverable 1 Total	\$3,911.9

\*Cost in millions

#### 2. Prepare remaining freeway improvement projects for delivery (Projects A-M).

**Status:** The four remaining projects (of the 30 total) are environmentally cleared or on track to be cleared by 2032, making them shelf-ready for future advancement; Exhibit 1.5.2 reflects the projects along with environmental clearance schedule and estimated cost. The 2023 update captures additional phases for two projects. Exhibit 2.1.3 reflects project schedules including these additional phases.

- OCTA is proposing to include the final design phase of the SR-57 Northbound from Lambert Road to Orange/Los Angeles County Line project in the 2024 State Transportation Improvement Program (STIP). The Board approved the finalization and submittal of the 2024 STIP on October 9, 2023. The California Transportation Commission (CTC) is anticipated to adopt the program in March 2024.
- OCTA is coordinating with the Riverside County Transportation Commission (RCTC) to advance the SR-91 between SR-241 and State Route 71 (SR-71) project through construction within the Next 10 Plan time frame. M2 is only responsible for the Orange County portion of this project.

The completion of the SR-91 between SR-241 and SR-71 project in addition to the 13 projects in Deliverable 1 would bring the total number of completed projects to 27 by 2030, which equates to approximately 90 percent of the M2 Freeway Program. For more details, see program updates in Section 2.1.

Remaining Projects		Environmentally Clear Shelf-Ready	Cost*
1. Project D	I-5 EI Toro Road Interchange	2026	\$120.5 <sup>1</sup>
2. Project G	SR-57 Northbound from Lambert Road to Orange/Los Angeles County Line	2028	\$218.6 <sup>1</sup>
3. Project J	SR-91 between SR-241 and Orange/Riverside County Line	2025	\$150.0 <sup>1,2</sup>

Exhibit 1.5.2. Environmental Clearance Schedule and Cost for Deliverable 2 Projects

<sup>&</sup>lt;sup>1</sup> These cost estimates are preliminary and will be updated once the project alternative is selected at the completion of environmental clearance.

<sup>&</sup>lt;sup>2</sup> Project schedule and cost assumptions subject to change and are contingent on the outcome of the environmental review process, availability of funding, and coordination with RCTC.

Remaining Projects		Environmentally Clear Shelf-Ready	Cost*
4. Project L	I-405 between I-5 and SR-55	2018	\$269.6
		Remaining M2 Freeway Projects Total	\$758.7 <sup>3</sup>

\*Cost in millions

#### Streets and Roads

3. Provide annual competitive funding opportunities for local jurisdictions to address bottlenecks and gaps in the street system (Project O), synchronize signals (Project P) and continue flexible funding to local jurisdictions to support pavement rehabilitation or other transportation needs as appropriate (Project Q).

**Status:** As of June 2023, OCTA has awarded approximately \$525 million in competitive funding through the Regional Capacity Program (RCP {Project O}) and Regional Traffic Signal Synchronization Program (RTSSP {Project P}) through annual competitive calls for projects (call). Additionally, \$660.19 million<sup>4</sup> in Local Fair Share (LFS {Project Q}) funds have been distributed to local jurisdictions. For more details, see program updates in Section 2.2.

#### <u>Transit</u>

4. Maintain Metrolink service and complete one rail station improvement project (Project R).

**Status:** Project R provides funding for Metrolink operations and aims to increase rail services within the County and provide additional Metrolink service north of the City of Fullerton to the Los Angeles County Line. The program also provides for track improvements, the addition of trains and parking capacity, upgraded stations, and safety enhancements to allow cities to establish quiet zones along the tracks.

Close monitoring of Metrolink operations is necessary to ensure sustainability through 2041. The three lines serving Orange County currently operate 45 weekday trains, a 17 percent reduction from the 54 weekday trains operated prior to COVID-19. Metrolink ridership recovery continues to struggle, which impacts farebox revenues and cost recovery. To exacerbate this shortfall, operating costs have also increased. Without changes in service levels, ridership growth, and operations and rehabilitation costs or availability of external funds, the current service cannot be sustained beyond FY 2031-32. Staff has identified and is proposing to program Transit and Intercity Rail Capital Program (TIRCP) formula funds to help sustain Metrolink service. If this is

<sup>&</sup>lt;sup>3</sup> The total will be revised once the three remaining projects (Project D, G, and J) have a selected project alternative and complete environmental clearance.

<sup>&</sup>lt;sup>4</sup> Only includes disbursed funds. On May 22, 2023, the Board determined the City of Cypress ineligible to receive net M2 revenues. Disbursements of net M2 revenues have been suspended until the City of Cypress achieves compliance and the Board reconsiders the matter at a future meeting.

approved in the coming months, this infusion of external funds is anticipated to extend Metrolink operations through FY 2037-38. OCTA will continue to actively engage with Metrolink and the other member agencies to monitor ridership levels and the financial impacts to M2.

Railroad track stabilization efforts in south Orange County have become a major focus area given its importance to continued operation of Metrolink in Orange County. To date, OCTA has invested \$12 million of M2 funds along with \$16 million of State and Federal funds to ensure the safety of the railroad track. While emergency work has been completed and service has resumed, long-term solutions need to be developed to ensure the ability to provide rail service in this portion of the County. In partnership with key stakeholders, a planning study is currently underway to identify and evaluate short- and medium-term solutions with the goal of protecting the rail line in place. A separate study will follow to evaluate potential long-term solutions which may include relocation of the rail line. The lead agency for the long-term study has not been identified. The Next 10 Plan is reviewed annually, which will provide OCTA the opportunity to update and adjust assumptions as needed.

A rail station improvement project identified to be completed in the Next 10 Plan time frame is the Anaheim Canyon Metrolink Station Improvements Project. The project began construction in May 2021, and was completed in January 2023. For more details, see program updates in Section 2.3. Additionally, OCTA remains committed to delivering the Placentia Metrolink Station Project and will include project scope, schedule, and budget as they become available in future Next 10 Plan updates.

#### 5. Complete construction, secure vehicles, begin operating the OC Streetcar, and work with local jurisdictions to consider recommendations from planning studies to guide development of future high-quality transit connections (Project S).

**Status:** The 4.15-mile OC Streetcar will serve the Santa Ana Regional Transportation Center (SARTC) through Downtown Santa Ana and the Civic Center to Harbor Boulevard in the City of Garden Grove. Activities underway include construction of the tracks, installation of rail and overhead poles, communication with third parties on utility relocation, continued coordination with the Federal Transit Administration (FTA), and continued construction of the maintenance and storage facility (MSF). All eight cars are in the final stages of manufacturing, with Car 1 successfully completing its final walkthrough and pre-shipment inspection for testing at the MSF. Construction is anticipated to be complete to begin revenue operations in late 2024/early 2025. For more details, see project updates in Section 2.3.

# 6. Support expanded mobility choices for seniors and persons with disabilities (Project U).

**Status:** Project U is comprised of three programs: the Senior Mobility Program (SMP), the Senior Non-Emergency Medical Transportation (SNEMT) Program, and the Fare Stabilization Program. Since inception, approximately \$120.1 million<sup>5</sup> has been provided to these three programs. The SMP provides funding to participating cities to design and implement transit service that best fits the needs of seniors (60 and above) in their communities. The SNEMT Program provides funding to the County of Orange Office on Aging for senior (60 and above) transportation to and from medical appointments, dentists, therapies, exercise programs, testing, and other health-related trips at a low cost to the rider than would otherwise be available. The Fare Stabilization Program provides stable discounted fares for seniors and persons with disabilities by lowering the cost of riding transit. For more details, see program updates in Section 2.3.

# 7. Work with local jurisdictions to maintain successful community circulator projects and potentially provide grant opportunities for expanded or new local transit services (Project V).

**Status:** Since inception, OCTA has approved 35 projects and ten planning studies totaling approximately \$52 million through four calls. OCTA receives ridership reports from local agencies on a regular basis to monitor the success of awarded services against performance measures adopted by the Board. As of June 2023, 16 projects are active, 13 have been cancelled (primarily due to low ridership), three have yet not initiated service (two projects are continuations of existing Project V grants with remaining funds and one project is anticipated to start in July 2023), and three have been completed. Staff continues to work with local jurisdictions through letters of interest requests, workshops, Comprehensive Transportation Funding Program Guidelines revisions, calls, and cooperative agreement amendments to fine-tune this program and facilitate successful project implementation. For more details, see program updates in Section 2.3.

# 8. Continue to improve the top 100 busiest transit stops to enhance the customer experience (Project W).

**Status:** Through three calls, the Board has approved \$3.1 million to improve 122 city-initiated improvement projects at the busiest OCTA transit stops. The program is designed to ease transfers between bus lines and provide passenger amenities such as installation of bus benches or seating, shelters, improved lighting, and other passenger-related amenities. As of June 2023, 56 improvements have been completed, 56 improvements are in various stages of implementation, and ten improvements have been cancelled by the awarded agency. For more details, see program updates in Section 2.3.

<sup>&</sup>lt;sup>5</sup> Only includes disbursed funds. On May 22, 2023, the Board determined the City of Cypress ineligible to receive net M2 revenues. Disbursements of net M2 revenues have been suspended until the City of Cypress achieves compliance and the Board reconsiders the matter at a future meeting.

#### **Environmental**

9. Ensure the ongoing preservation of purchased open space, which provides comprehensive mitigation of the environmental impacts of freeway improvements and higher-value environmental benefits in exchange for streamlined project approvals (Projects A-M).

**Status:** The M2 freeway EMP includes seven conservation properties (Preserves) totaling more than 1,300 acres and 12 restoration projects covering nearly 350 acres. In 2017, OCTA received biological resource permits after completing a state and federal Natural Community Conservation Plan/Habitat Conservation Plan (Conservation Plan) for the EMP, allowing streamlined project approvals for the M2 freeway improvement projects. The Conservation Plan also includes a streamlined process for coordination of streambed alteration agreements. In 2018, OCTA secured programmatic permits and assurances for federal and state clean water permitting requirements. Receipt of these permits represents the culmination of years of collaboration and support by the Board, environmental community, and regulatory agencies.

OCTA makes annual endowment deposits of approximately \$2.9 million. As of June 30, 2023, the endowment balance was \$23,688,239. While the performance of the endowment fund will affect the time frame for full funding, current projections indicate that OCTA is on track to meet the target of \$46.2 million in FY 2027-28. For more details, see program updates in Section 2.1.

10. Work with the Environmental Cleanup Allocation Committee (ECAC) to develop the next tiers of water quality programs to prevent the flow of trash, pollutants, and debris into waterways from transportation facilities. In addition, focus on improving water quality on a regional scale that encourages partnerships among the local agencies as part of the Environmental Cleanup Program (ECP) (Project X).

**Status:** In May 2010, the Board approved a two-tier approach to funding Project X. Tier 1 consists of funding equipment purchases and upgrades to existing catch basins and related best management practices, such as screens and other low-flow diversion devices. Tier 2 consists of funding regional, potentially multi-jurisdictional, and capital-intensive projects. Since inception, the Board has approved \$33.2 million in funding for 212 Tier 1 projects through 13 calls and \$27.9 million for 22 Tier 2 projects through two calls. For more details, see ECP updates in Section 2.4.

#### **1.6. Oversight and Safeguards**

The 2023 Next 10 Plan is taking place with the full oversight and regular reporting promised to the voters. Regular progress reports on implementing the Next 10 Plan are included in the M2 Quarterly Progress Reports that are prepared for the Board. These reports are included on the OCTA website to ensure accessibility and transparency of the information. Contact information for the OCTA staff member responsible for each program or project is also included.

Additionally, as specified in Ordinance No. 3 (M2 Ordinance), Section 10, there will be three performance assessments conducted during the Next 10 Plan time frame. Performance assessments are to be conducted at least once every three years to evaluate the efficiency, effectiveness, economy, and program results of OCTA in satisfying the provisions and requirements of the M2 Plan and M2 Ordinance. These assessments will take place during 2024, 2027, and 2030. The latest performance assessment covering FY 2017-18 through FY 2020-21 was completed and shared with the Board in April 2022. The consultant's report reflected a positive assessment of OCTA's efficiency and effectiveness in the delivery of M2 projects and programs.

Also included in the M2 Ordinance, Section 11, is a ten-year comprehensive review of M2 programs and projects, which will be initiated during the Next 10 Plan time frame. Due to the early initiation of project development activities prior to the start-up of revenue collection in 2011, the first review was completed in FY 2014-15. A second review is planned to take place in FY 2024-25 (or sooner if warranted). The ten-year review includes a comprehensive review of all projects and programs implemented under the M2 Plan to evaluate the performance of the overall program and may result in revisions to further improve performance.

#### **1.7. Sustainable Communities Strategy**

It is important to note that M2 also supports and enhances the ability of OCTA to support the regional Sustainable Communities Strategy in Orange County. M2 projects and programs are part of a larger suite of transportation improvements included in the 30-year M2 Plan. Over 50 percent of M2 funds are intended to fulfill transit, system optimization, enhanced environmental elements and infrastructure preservation goals. In addition, the funding eligibility criteria encourages local agencies to consider accommodations for transit and non-motorized transportation.

M2 was publicly reviewed through a Program Environmental Impact Report (EIR) prior to voters approving the ballot measure in November 2006. Since 2008, the M2 Program has been included in the Regional Transportation Plans, Sustainable Communities Strategies, and the associated Program EIR prepared by the Southern California Association of Governments.

In addition to funding freeway improvements, the M2 Program dedicates funding for many transit and local street improvement projects. These include improvements such as:

- New transit connections between major Orange County activity areas that reduce the need for short automobile trips;
- Enhanced convenience and reliability for bus services and Metrolink commuter rail to encourage transit as a dependable commute option;
- Local funding for development of multimodal corridors and roadway preservation that improves the quality of mobility for all users; and
- Signal synchronization on 750 miles of roadways throughout Orange County to reduce congestion and tailpipe emissions.

The M2 freeway EMP has preserved 1,300 acres of wild lands that will be converted to the Preserves to enhance connectivity and wildlife movement between existing conservation areas – such as the Cleveland National Forest, the Chino Hills State Park, and the Irvine Ranch Conservancy lands – and to coastal areas. Furthermore, the program also provides critical habitat for endangered or listed species. Additionally, since M2 inception, the ECP has awarded 234 projects totaling over \$61 million to treat storm water runoff and help keep waterways and beaches clean in Orange County.

The aforementioned transit, local streets, and environmental programs collectively contribute to and enhance the quality of life, as well as provide a sustainable future, and an efficient transportation system that benefits the region.

Brief summaries of the specific programs are listed below.

- Projects A through N Freeway improvements and Freeway Service Patrol (FSP) to provide emission reductions through congestion relief.
- Projects O and P Signal synchronization and street improvements that provide emission reductions through congestion relief and flexibility to accommodate bike and pedestrian project elements as appropriate.
- Project Q Local funding for city-selected transportation projects that provide for preservation of the streets and roads system and includes bicycle, pedestrian, water quality, and transit enhancements as eligible expenditures.
- Project R Expanded Metrolink train capacity including improvements to stations and parking to improve transit reliability and convenience and reduce reliance on highways while also supporting potential transit-oriented development.
- Project S Transit extensions to improve access between Metrolink stations and residential/employment centers and provide an alternative to driving.
- Project T Station improvements to connect to planned future high-speed rail services.
- Project U Sustain mobility choices for seniors and persons with disabilities and provides an alternative to driving.
- Project V Community-based circulators to complement regional transit services with local communities and provides an alternative to driving.
- Project W Transit stop improvements to support transfers between major bus lines and support the implementation of mobile ticketing to ensure ease of fare purchase and convenience for bus passengers.
- Project X Water quality improvement programs/projects to meet federal Clean Water Act standards for urban runoff, and augment required mitigations.
- Freeway Mitigation Program Natural resource protection strategy to provide for more comprehensive mitigation of environmental impacts from M2 freeway improvements.

#### **1.8. Updated Next 10 Plan Funding Assumptions**

The 2023 update of the Next 10 Plan includes funding assumptions for revenue and expenses that are merged into a high-level cash flow model. This effort was conducted to ensure the complete M2 Program could be delivered consistent with commitments provided to the voters as part of M2 approval in November 2006. Revenues are expected to fluctuate over time. The M2 expenditure plan includes programmatic items which are adjusted according to available revenues. However, the freeway portion defines specific project scopes which cannot be easily adjusted to revenue fluctuations. The revenue assumptions incorporate the latest 2023 M2 sales tax revenue forecast of \$14.8 billion and prior commitments in programmed local, state, and federal external revenues.

To support project delivery schedules in the Freeway Program, bond assumptions were included in earlier updates of the Next 10 Plan. Since the 2022 update, the increase in the M2 revenue forecast as well as refined project information eliminated additional bond issuances through 2041. Bonding capacity is available, as OCTA's debt coverage ratios are well above the allowable amount of 1.3x. The minimum forecasted debt coverage ratio during the Next 10 Plan time frame is 9x in 2024. This offers significant financial protection against unforeseen economic changes related to project delivery. For a more detailed discussion on assumed revenues, costs, and debt service, see Section 3.1 of the Appendix.

Funding for the freeway mode assumes \$9.2 billion in total revenue, with costs for the same period totaling \$9.0 billion. To date, OCTA has been very successful in capturing external funding to offset reductions in sales tax revenue and preserve M2 funds. The long-term M2 freeway plan relies on the total receipt of approximately \$1.7 billion in state and federal revenues. Additionally, the program includes \$557 million in net excess 91 Express Lanes revenue and \$495 million in bond proceeds.

As a result of the lower forecasted sales tax and interest revenue, the freeway program net sales tax revenue through 2041 decreased by approximately \$14 million. In addition, each project in the freeway program was reviewed and cost estimates updated. With the majority of the projects now either nearing completion of the design phase or in construction, project cost estimates have a higher level of engineering and are therefore better defined. While net revenues decreased slightly, no future bonding assumptions are included in 2023 Next 10 Plan update, which provides significant savings in the freeway program while maintaining project delivery schedules. Economic uncertainties were slightly reduced, with all of the funds available between FY 2032-33 and FY 2040-41. As noted earlier, there is significant bonding capacity available should the freeway program require additional revenue to support project expenses.

Funding for the streets and roads mode assumes \$5.4 billion in total revenue, with costs for the same period totaling \$5.1 billion. The projects within the Streets and Roads Program are scaled to available revenue and are reflected in the cash flow on a pay-as-you-go basis. The Streets and Roads Program relies on the total receipt of approximately \$571 million in external revenues (state, federal, and local) primarily for the

OC Bridges grade separation projects. For more details, see Section 3.1 of the Appendix and the project updates contained in their respective sections.

For the transit mode, \$4.3 billion in total revenue is assumed, with costs for the same period totaling \$4.1 billion. The majority of projects within the Transit Program are scaled to available revenue with the exception of Project U's Fare Stabilization Program. The M2 Ordinance specifically requires that the Fare Stabilization Program subsidize fares for seniors and persons with disabilities to the extent of maintaining the reduced fare rate effective on July 24, 2006, through FY 2040-41. While this program is not scalable, it remains solvent due to OCTA's proactive amendment to the M2 Ordinance. The remaining transit mode programs are assumed on a pay-as-you-go basis. The funding for the transit mode assumes the total receipt of \$589.24 million in local, state, and federal revenues. This number is inclusive of \$158.36 million in Federal New Starts and \$175.43 million in State Cap-and-Trade revenues to partially fund the OC Streetcar project. For more detailed program assumptions for the Transit Program, see Section 3.1 of the Appendix.

The ECP assumes \$296 million in total revenue, with costs for the same period totaling \$268 million. The projects within the ECP are scaled to available revenue and are reflected in the cash flow on a pay-as-you-go basis. For more detailed program assumptions for the ECP, see Section 3.1 of the Appendix.

#### 1.9. Financing

The Board's vision in developing the EAP created a great opportunity for the M2 Program. While the economy took a significant downturn due to the 2008 Great Recession, OCTA advanced projects years before revenue became available. Projects were accelerated, making them shelf-ready. This allowed OCTA to capture significant one-time external funding provided through State Proposition 1B and the American Recovery and Reinvestment Act. Using the revised forecasting methodology implemented in March 2016, the 2023 M2 sales tax revenue forecast is \$14.8 billion.

When it comes to the bidding environment, OCTA significantly benefited during the recession by capitalizing on a low-cost environment with early project development and acceleration. When the M2020 Plan was adopted in late 2012, staff reported that freeway construction bids were consistently coming in between ten to 20 percent below engineers' estimates. Since that time, construction bids have slowly risen to meet and in some cases exceed the engineers' estimates.

This year's update assumes no additional bonding is required through 2041. The update also continues to maintain prudent annual ending balances and an economic uncertainties allowance, which provides continued financial stability in the event of additional financial fluctuations.

Pay-as-you-go project funding is identified in the M2 Ordinance as the preferred method of financing, while bond financing is an option that is within the purview of the Board. It

takes many years to bring projects to fruition therefore it is prudent to maintain current project schedules to deliver M2 benefits earlier.

While the current cost of debt remains relatively low and trending upwards, there are no additional issuances planned through 2041. Current 20-year bond rates have increased 30 basis points from last year from 2.98 percent to 3.28 percent. See Exhibit 1.9.1 showing historical issuance rates of 20-year bonds.

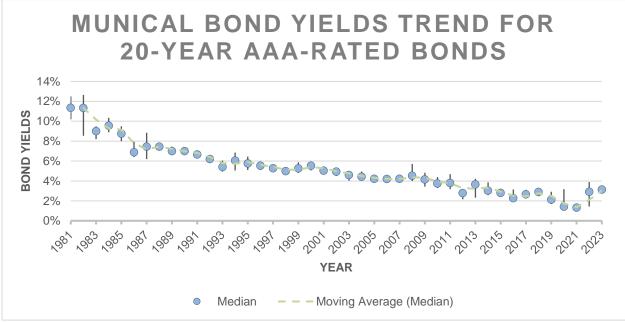


Exhibit 1.9.1. Historical Issuance Rates and Municipal Bond Yields for 20-Year Bonds

**Source**: TM3 AAA 20-year GO Bonds (inception through 2010), Bloomberg index of AAA 20-Year Municipal Bonds (2011 to date)

OCTA has a strong track record of successfully delivering projects by utilizing bond financing, as seen in M1, as well as M2, under the EAP and M2020 Plan. While the 2023 Next 10 Plan anticipates no bond financing for the Freeway Program through 2041, OCTA has significant bonding capacity available should the freeway program require additional revenue to support project expenses.

#### 1.10. Future Outlook

As noted in the Next 10 Plan Delivery Risks in Section 1.3, major capital work is underway in the Southern California region that may impact OCTA's ability to secure resources needed for future project and program delivery. Competition for available resources for capital projects has increased with the major capital work currently underway in Los Angeles, Riverside, and San Bernardino counties. For future projects going forward, engineers, right-of-way (ROW) experts, skilled labor, and materials will be in higher demand.

In September 2017, the Board was presented with a Market Conditions Forecast and Risk Analysis report conducted by economists Dr. Wallace Walrod and Dr. Marlon Boarnet through a contract with the Orange County Business Council (OCBC). The result of this analysis identified strong potential for OCTA to experience an increasing-cost environment in the near term. Recognizing the benefits of proactive monitoring and forecasting of market conditions, the Board directed staff to continue to work with OCBC and provide OCTA with cost risk factors for project delivery.

In October 2023, OCBC provided an updated forecast to the Board for 2024 through 2026. OCBC tracked relevant market data and indicators, performed analytics, and incorporated this analysis to provide OCTA with a range of potential cost fluctuations through the use of an Infrastructure Construction Cost Pressure Index (ICCPI), as reflected in Exhibit 1.10.1. The ICCPI incorporates a detailed trend analysis of building permits, unemployment rates, localized labor costs, material costs and general economic conditions.

ICCPI Range of Cost Fluctuations				
Index Score	Low	Midpoint	High	
0	-17%	-9.5%	-2%	
1	-2%	-0.5%	1%	
2	1%	1.5%	2%	
3	2%	4%	6%	
4	6%	8.5%	11%	
5	11%	25.5%	40%	

#### Exhibit 1.10.1. ICCPI Range of Cost Fluctuations

OCBC forecasts a score of three in 2024, which represents a potential cost fluctuation range of two percent to six percent. The forecast for 2025 and 2026 drops to a score of two, which anticipates a tempering of economic conditions. Exhibit 1.10.2 summarizes the forecasts. The updated forecast points to a gradual decline of inflation with the most recent data available. Major drivers include the decline of building permits, a slight increase in unemployment rates, and moderating construction wages. While Portland Cement Concrete structure prices have increased significantly, all other material prices have declined on an annualized basis.

OCBC Orange County Transportation ICCPI Score, 2024-2026				
Year	Index Score	Range of Cost Fluctuation		
2024	3	2% - 6%		
2025	2	1% - 2%		
2026	2	1% - 2%		

#### Exhibit 1.10.2. OCBC Orange County Transportation ICCPI Score

As in prior forecasts, OCBC indicates that OCTA will also need to be aware and ready to respond to cost pressures that cannot be modeled. Examples of such forces include:

- Federal Reserve increasing both the target federal funds rate and pace of increases,
- Economic uncertainty in China could impact foreign investment and supply chains, and
- General political uncertainty both domestically and internationally.

To mitigate cost pressures, OCTA's Project Controls Department monitors and adjusts project cost escalation assumptions according to market trends. Project Controls' cost estimating process uses historical information, as well as current trends in the market, and follows a consistent and defined process. Looking back at the last 20 years, OCTA's cost estimates have included a three percent escalation, which, on average during this time frame, provided the appropriate escalation to deliver projects successfully. Currently, using 3.5 to five percent for construction escalation, as well as incorporating contingency based on the project type and complexity, is staff's preferred approach to cost estimating.

This page intentionally left blank



### **Freeway Program**



This page intentionally left blank



Exhibit 2.1.1. OC Go Freeway Program Countywide Map

- C D I-5 (Avenida Pico to San Juan Creek Road)
- C D I-5 (SR-73 to El Toro Road)
  - D I-5/Ortega Highway Interchange Improvements
  - I-5/El Toro Road Interchange Improvements
  - E SR-22 Access Improvements
  - € SR-55 (I-405 to I-5)
  - SR-55 (I-5 to SR-91)
  - G SR-57 NB (Orangewood Avenue to Katella Avenue) **G** SR-57 NB (Katella Avenue to Lincoln Avenue)

  - G SR-57 NB (Orangethorpe Avenue to Lambert Road) G SR-57 NB (Lambert Road to County Line)
  - (H) SR-91 WB (I-5 to SR-57)

- SR-91 (SR-55 to SR-71)
- J SR-91 (SR-241 to I-15)\*
- K I-405 (SR-73 to I-605)
- I-405 (I-5 to SR-55)
- M I-605/Katella Avenue Interchange Improvements
- N Freeway Service Patrol (not mapped)
- A-M Environmental Mitigation Program
  - -1,300 acres of permanent open space
    - -12 restoration projects totaling nearly 350 acres (not mapped)

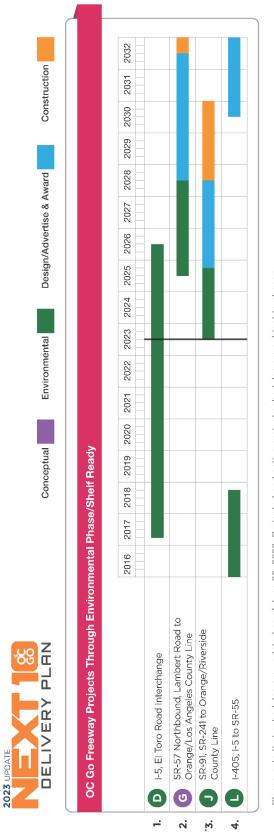
\*Project environmentally reviewed as part of the Riverside County Transportation Commission's Corridor Improvement Project.

2023 2024 2025 2026 2027 2028 2029 2030 2031 2032 Construction Design-Build Design/Advertise & Award 2016 2017 2018 2019 2020 2021 2022 Environmental **OC Go Freeway Projects Through Construction** SR-57 Northbound, Orangewood Avenue to Katella Avenue SR-91, Acacia Street to La Palma Avenue I-5, SR-73 to Oso Parkway/ Avery Parkway Interchange
 I-5, Oso Parkway to Alicia Parkway/ La Paz Road Interchange I-5, Alicia Parkway to El Toro Road I-605, Katella Avenue Interchange SR-91, SR-55 to Lakeview Avenue SR-91, La Palma Avenue to SR-55 PLAN .<mark>8</mark>8 I-5, Yale Avenue to SR-55 I-5, I-405 to Yale Avenue I-405, SR-73 to I-605 DELIVERY SR-55, I-405 to I-5 SR-55, I-5 to SR-91 2022 UPDATE Π **m** m Ξ E υ 8 U 3 ÷ d ທ່ . G 13. m 4 2 αj <u>б</u> 10. 11. 12.

# Exhibit 2.1.2. OC Go Freeway Projects Through Construction

Please note that schedules are updated as of June 30, 2022. Shown schedules are subject to change.

Exhibit 2.1.3. OC Go Freeway Projects Through Environmental Phase/Shelf Ready



The Next 10 Plan provides direction through 2032. Schedules and revenues will be reviewed annually. The Board will adopt an updated delivery plan to provide direction on further Please note that schedules are updated as of June 30, 2023. Projected and active project schedules are subject to change.

\* RCTC is the lead agency for advancing the environmental phase of the 91 Eastbound Corridor Operations Project (operational lane from SR-241 to SR-71) which began in June 2023. Future phases are contingent on the outcome of the environmental review process, availability of funding, and coordination with RCTC. advancement as appropriate.

27

This page intentionally left blank

#### 2.1. Freeway Program



#### **Overview:**

The Freeway Program accounts for 43 percent of the M2 Program. Over the life of M2, approximately \$6.2 billion is expected to be generated in sales tax revenues for freeway Projects A-N (not including the five percent of net revenues apportioned to the EMP). Improving Orange County freeways is a major investment of the M2 Program.

To ensure delivery of the Freeway Program, the Next 10 Plan includes the following framework:

- Bring congestion relief.
- Deliver projects using the guiding principles.
- Work with California Department of Transportation (Caltrans) to seek cost effective measures on freeway projects through changes in scope and design parameters where possible.
- Tightly manage project scopes and schedule to reduce cost escalation risk.

#### Next 10 Plan Deliverables:

When M2 originally passed, 13 freeway projects were highlighted in the M2 Plan. Since then, these projects have been segmented into 30 projects or project segments. For a list of completed projects, see Exhibit 3.1.1 in the Appendix. Significant progress of the freeway program is included in the Next 10 Plan deliverable goals through 2032:

- Deliver construction of 13 freeway projects or project segments: five along I-5, one along I-405, two along SR-55, three along SR-91, one along SR-57, and one at the I-605 Interchange (Projects B, C, C/D, F, G, I, K, and M).
- 2. Prepare the remaining four project segments for delivery. This includes one on I-405, SR-91, and SR-57; and one interchange project at I-5, El Toro Road (Projects D, G, J and L).

#### A. I-5 (SR-55 to SR-57)

#### **Description:**

Project A reduced freeway congestion by adding a second high-occupancy vehicle (HOV) lane (approximately three miles) in both directions on I-5 between SR-55 and SR-57. See Exhibit 2.1.4 for a map of the approximate limits. The project was generally constructed within the existing ROW.

#### Cost:

\$38.85 million.

#### Status:

All lanes opened to traffic in August 2020. Construction was completed in January 2021.

#### **Present Day:**

The current daily traffic volume on this segment of I-5 is about 380,000 vehicles and is severely congested. Traffic volumes are expected to increase nearly seven percent by 2035, bringing it up to 406,000 vehicles per

day. The HOV lanes experience more congestion in the peak period than the adjacent general purpose lanes, underscoring the need to add an HOV lane on this freeway segment.

#### **Benefits:**

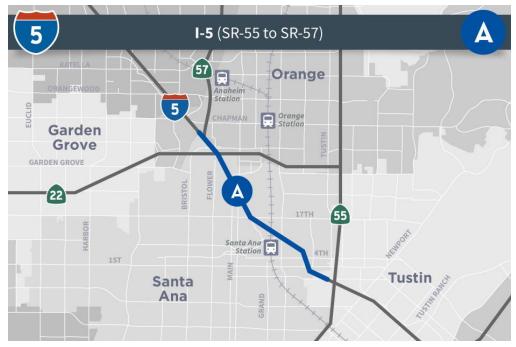
This project improved the HOV facility on I-5 in Santa Ana to meet traffic demands and eliminate bottlenecks. Improvements were needed to accommodate HOV traffic from both the SR-55/I-5 and SR-57/I-5 direct HOV connectors.

Originally considered under this project, the extension of the auxiliary lane from southbound I-5 to southbound SR-55 through the McFadden Avenue exit ramp on SR-55 to Edinger Avenue, was instead studied as part of SR-55 Project F.

#### **External Funding:**

The Board has approved \$36.19 million in federal funds to support this project.

Exhibit 2.1.4. Project A – Map of Approximate Limits



#### A. I-5 (SR-55 to SR-57)

#### **Risks:**

None – project completed.

#### **Related Projects:**

Projects B and F.

#### **Other Involved Agencies:**

CTC, Caltrans, City of Santa Ana, Federal Highways Administration (FHWA), and Metrolink.

#### **Assumptions:**

Cost based on June 2023 M2 Program cash flow.

#### **References:**

- OCTA 2022 Long-Range Transportation Plan
- June 2023 Project Status Report
- Capital Funding Program Report State Highway Project (September 2023)

#### B. I-5 (I-405 to SR-55)

#### **Description:**

Project B will reduce congestion by constructing new northbound and southbound general purpose lanes and improving key interchanges in the area between SR-55 and State Route 133 (near the El Toro "Y"). This segment of I-5 is the major route serving activity areas in the cities of Irvine, Santa Ana, and Tustin, and north Orange County. See Exhibit 2.1.5 for a map of the The project approximate limits. will generally be constructed within the existing ROW. The project is divided into two segments as described below.

Segment 1: This project will add one general purpose lane in each direction between I-405 and Yale Avenue (approximately 4.5 miles), improve interchanges, and add auxiliary lanes where needed to improve traffic operations in the Irvine area.

Segment 2: This project will add one general purpose lane in each direction

between Yale Avenue and SR-55 (approximately 4.5 miles), improve interchanges, and add auxiliary lanes where needed to improve traffic operations in Irvine and Tustin areas.

#### Cost:

Segment 1: \$230.48 million (Year of Expenditure [YOE]).

Segment 2: \$200.44 million (YOE).

#### Status:

The environmental phase for both segments was completed in January 2020.

Segment 1: Final design was initiated in October 2021 and is anticipated to be complete in summer 2024.

Segment 2: Final design was initiated in May 2021 and is anticipated to be complete in summer 2024.

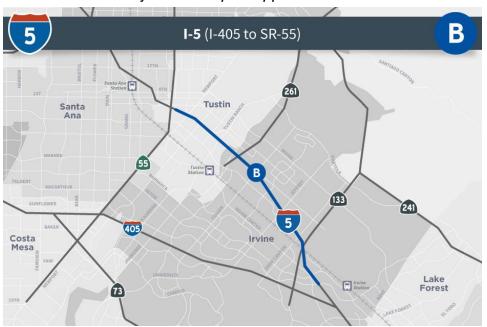


Exhibit 2.1.5. Project B – Map of Approximate Limits

#### B. I-5 (I-405 to SR-55)

#### **Present Day:**

The current traffic volume on this segment of I-5 is about 358,000 vehicles per day and is expected to increase by nearly 16 percent by 2035, bringing it up to 416,000 vehicles per day.

#### **Benefits:**

Project improvements would alleviate congestion and reduce delays.

#### **External Funding:**

The Board has approved funding that supports this project including:

Segment 1: \$52.89 million in federal funds and \$106.71 million in state funds.

Segment 2: \$32.53 million in federal funds.

#### **Risks**:

Overall time, scope, and costs risks are high with this project due to tight ROW and the need for design variations.

#### **Related Projects:**

Projects A and F.

#### **Other Involved Agencies:**

Caltrans, cities of Irvine and Tustin, and FHWA.

#### **Assumptions:**

Cost based on June 2023 M2 Program cash flow.

#### **References:**

- OCTA 2022 Long-Range Transportation Plan
- June 2023 Project Status Report
- Capital Funding Program Report State Highway Project (September 2023)

#### C,D. I-5 (SR-73 to El Toro Road includes Avery Parkway and La Paz Road Interchanges)

#### Description:

Project C will add new lanes to I-5 from El Toro Road in the City of Lake Forest to the vicinity of SR-73 in the cities of Laguna Hills, Laguna Niguel, Laguna Woods, Lake Forest, and Mission Viejo. improvements Additional include continuous HOV access completion and major improvements at the Avery Parkway and La Paz Road interchanges, as part of Project D. The project will generally be constructed within the existing ROW. See Exhibit 2.1.6 for a map of the approximate limits. This project is divided into three segments as described below.

Segment 1: This project will add one general purpose lane (approximately 2.2 miles) in both directions between SR-73 and Oso Parkway, reconstruct Avery Parkway interchange, and add auxiliary lanes where needed to reduce congestion in Laguna Niguel and Mission Viejo areas. Segment 2: This project will add one general purpose lane (approximately 2.6 miles) in both directions between Oso Parkway and Alicia Parkway, reconstruct La Paz Road interchange, and add auxiliary lanes where needed to reduce congestion in Laguna Hills and Mission Viejo areas.

Segment 3: This project will add one general purpose lane (approximately 1.7 miles) in the southbound direction between Alicia Parkway and El Toro Road, continue the additional general purpose lane in the northbound direction through Alicia Parkway, extend the second HOV lane (approximately one mile) in both directions from El Toro Road to Alicia Parkway, and add auxiliary lanes where needed to reduce congestion in Laguna Hills. Lake Forest. and Mission Viejo areas.



Exhibit 2.1.6. Project C,D – Map of Approximate Limits

# C,D. I-5 (SR-73 to El Toro Road includes Avery Parkway and La Paz Road Interchanges)

#### Cost:

Segment 1: \$229.38 million (YOE).

Segment 2: \$227.03 million (YOE).

Segment 3: \$203.54 million (YOE).

Landscaping for all three segments: \$12.37 million (YOE).

#### Status:

Segment 1: Construction began in January 2020 and is anticipated to be complete and open to traffic in 2024.

Segment 2: Construction began in April 2019 and is anticipated to be complete and open to traffic in 2024.

Segment 3: Construction began in October 2020 and is anticipated to be complete and open to traffic in 2024.

#### **Present Day:**

The current traffic volume on I-5 near the EI Toro "Y" is about 343,000 vehicles per day. This volume will increase in the future by 22 percent by 2035, bringing it up to 420,000 vehicles per day.

#### **Benefits:**

This project will help alleviate congestion and reduce traffic delays. The second HOV extension for segment 3 will enable more efficient operation of general purpose lanes for future projected traffic volumes. Adding an additional general purpose lane in Segments 1 and 2 will accommodate future projected traffic volumes. The I-5/La Paz Road and I-5/Avery Parkway interchange improvement projects called for in M2 Project D will reduce chokepoints and congestion, as well as accommodate future traffic demands on the local roads at each interchange.

#### **External Funding:**

The Board has approved funding that supports this project including:

Segment 1: \$34.60 million in federal funds and \$121.81 million in state funds.

Segment 2: \$56.60 million in federal funds.

Segment 3: \$54.63 million in federal funds and \$16.92 million in state funds.

Additionally, \$790,000 in federal funds and \$6.00 million in state funds have been approved for landscape planting across all three segments.

#### **Risks**:

Utility relocation and management of contaminated materials pose significant risk to project scope, schedule, and cost.

#### **Related Projects:**

Project C (I-5, Avenida Pico to San Juan Creek Road) and Project D (I-5, El Toro Road Interchange).

#### **Other Involved Agencies:**

Caltrans, cities of Laguna Hills, Laguna Niguel, and Mission Viejo, CTC, FHWA, and Transportation Corridor Agencies.

#### **Assumptions:**

Costs are based on June 2023 (Segment 2 and revised cost estimates for segments 1 and 3) M2 Program cash flow.

# C,D. I-5 (SR-73 to El Toro Road includes Avery Parkway and La Paz Road Interchanges)

- OCTA 2022 Long-Range Transportation Plan
- June 2023 Project Status Report (Segment 2)
- July 2023 Project Status Report (Segment 1 and 3)
- Capital Funding Program Report State Highway Project (September 2023)

# C,D. I-5 (Avenida Pico to San Juan Creek Road includes Avenida Pico Interchange)

# **Description:**

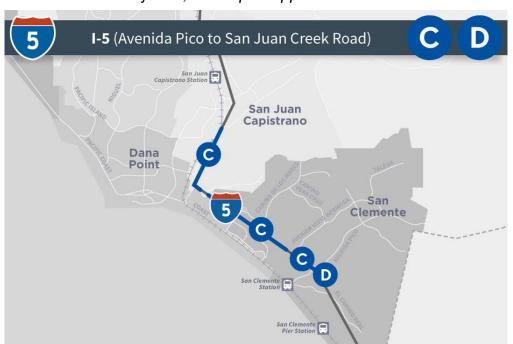
Project C extended the HOV lanes on Avenida Pico 1-5 from to San Juan Creek Road in the cities of Dana Point, San Clemente, and San Juan Capistrano. Major interchange improvements were also included at Avenida Pico, as part of Project D. See Exhibit 2.1.7 for a map of the approximate limits. This project was generally constructed within the existing ROW and was divided into three segments as described below.

Segment 1: This project added new continuous-access HOV lanes (approximately 0.7 miles) in each direction between Avenida Pico and Avenida Vista Hermosa. The Pico Avenida Interchange was reconstructed to optimize traffic movements within the interchange and

provided bicycle lanes in both directions of Avenida Pico.

Segment 2: This project added new continuous-access HOV lanes (approximately 2.5 miles) in each direction between Avenida Vista Hermosa and Pacific Coast Highway (PCH). The project also reconstructed on- and off-ramps at Avenida Vista Hermosa and Camino de Estrella. and re-established existing auxiliary lanes. Avenida Vaguero undercrossing was widened in both directions to accommodate the new HOV lanes.

Segment 3: This project added new continuous-access HOV lanes (approximately 2.5 miles) in each direction between PCH and San Juan Creek Road. The project also reconstructed on- and off-ramps at



**Exhibit 2.1.7.** Project C,D – Map of Approximate Limits

# C,D. I-5 (Avenida Pico to San Juan Creek Road includes Avenida Pico Interchange)

Camino Las Ramblas/PCH and the I-5/PCH northbound connector and I-5/Camino Las Ramblas undercrossings were widened in both directions.

# Cost:

Segment 1: \$83.60 million.

Segment 2: \$75.26 million.

Segment 3: \$74.27 million.

#### Status:

All segments of Project C opened to traffic at the same time in early 2018. Segment 1 was completed in August 2018, segment 2 in July 2017, and segment 3 in July 2018.

#### **Present Day:**

This section of I-5 has high levels of traffic during the weekdays and weekends, as well as holidays, throughout the proposed project limits. The current traffic volume on this segment of I-5 is about 250,000 vehicles per day and is expected to increase by nearly six percent by 2035, bringing it up to 266,000 vehicles per day.

## **Benefits:**

This project eliminated a southbound lane drop at PCH by extending the southbound HOV lane between Camino Capistrano and Avenida Pico, and the northbound HOV lane between Avenida Pico and PCH. Elimination of the lane drop enabled more efficient operation of general purpose lanes and serves projected traffic volumes for the year 2040.

#### **External Funding:**

The Board approved funding that supported these projects including:

Segment 1: \$28.47 in federal funds and \$43.74 million in state funds.

Segment 2: \$12.07 million in federal funds and \$46.78 million in state funds.

Segment 3: \$11.33 million in federal funds and \$20.79 million in state funds.

#### **Risks:**

No risk to project delivery as the project is complete. Final claims remain pending in segment 3, however, cost risk is low.

## **Related Projects:**

Project D.

## **Other Involved Agencies:**

Caltrans, cities of Dana Point, San Clemente, and San Juan Capistrano, CTC and FHWA.

#### **Assumptions:**

Cost based on June 2023 M2 Program cash flow.

- OCTA 2022 Long-Range Transportation Plan
- June 2023 Project Status Report
- Capital Funding Program Report State Highway Project (September 2023)

# D. I-5 (El Toro Road Interchange) Improvements

## **Description:**

Proposed Project D improvements at I-5/EI Toro Road Interchange include modifying entrance and exit ramps and modifying or replacing existing bridge structures. See Exhibit 2.1.8 for the location of improvement.

# Cost:

\$120.51 million (YOE) is currently included in the cash flow. However, once the selected project alternative is determined this will need to be updated.

# Status:

The environmental phase for this project began in April 2017. The Next 10 Plan includes funding this project through environmental. This project has faced challenges determining build а alternative that has local support and consensus with the three stakeholder cities (cities of Laguna Hills, Laguna Woods, and Lake Forest). Built into M2 is a promise that projects will be

delivered in cooperation with local agencies. A consultant was retained in September 2020 by OCTA to provide further of the build assessment alternatives to help facilitate reaching an agreement. The draft final assessment study was completed in October 2021. An agreement has been made with Caltrans and the three cities to include two new alternatives, in addition to the two alternatives from the draft document. environmental to be incorporated into the environmental phase.

# **Present Day:**

This portion of I-5 has high levels of traffic during the weekdays and weekends, as well as holidays, throughout the proposed project limits. The current traffic volume on this segment of I-5 is about 355,000 vehicles per day and is expected to increase nearly nine percent by 2035, bringing it up to 388,000 vehicles per day.

Exhibit 2.1.8. Project D – Location of Improvement



# D. I-5 (El Toro Road Interchange) Improvements

## **Benefits:**

This project would reduce the chokepoint and better accommodate forecasted traffic demands. Modification of the entrance and exit ramps would alleviate congestion at adjacent intersections.

## **External Funding:**

The Board has approved \$9.21 million in federal funds for the environmental phase. Future phases are also eligible for state and federal funds. Any additional funding is expected to be submitted for Board approval at a later time.

## **Risks:**

Overall time, scope, and cost risks are high with this project due to the challenging project area with significant ROW impacts with study alternatives under consideration. Community concerns have resulted in a lack of consensus between the three stakeholder local jurisdictions. This project will need local jurisdiction consensus, before moving forward.

## **Related Projects:**

Project C.

## **Other Involved Agencies:**

Caltrans, cities of Laguna Hills, Laguna Woods, and Lake Forest, and FHWA.

# **Assumptions:**

Cost based on conceptual estimates, which was incorporated in the June 2023 M2 Program cash flow.

- OCTA 2022 Long-Range
   Transportation Plan
- June 2023 Project Status Report
- Capital Funding Program Report State Highway Project (September 2023)

# D. I-5 (Ortega Highway Interchange) Improvements

#### **Description:**

Project D improvements included reconstructing the I-5 interchange at State Route 74 (SR-74) in south Orange County, as well as widening SR-74, modifying entrance and exit ramps and replacing the existing bridge structure. See Exhibit 2.1.9 for the location of the improvement.

## Cost:

\$79.80 million.

#### Status:

The project opened to traffic in September 2015 and was officially completed in January 2016.

## **Present Day:**

Prior to completion of the project, the existing freeway overcrossing and on- and off-ramps did not accommodate existing and projected to-and-from street/freeway traffic.

#### Benefits:

This project alleviated a major chokepoint and reduced congestion by widening the Ortega Highway bridge and improving local traffic flow through reconfigured streets and on- and off-ramps.

#### **External Funding:**

\$752,000 in federal funds, \$73.48 million in state funds, \$2.50 million in M1 funds from the regional interchange program, and \$5.01 million in other local funds were used for the project.

#### **Risks:**

None - project completed.

# **Related Projects:**

Project C.

## **Other Involved Agencies:**

Caltrans, City of San Juan Capistrano, and CTC.

Exhibit 2.1.9. Project D – Location of Improvement



# D. I-5 (Ortega Highway Interchange) Improvements

# **Assumptions:**

Cost based on January 2020 Project Status Report, which was incorporated in the June 2023 M2 Program cash flow.

- OCTA 2022 Long-Range
   Transportation Plan
- January 2020 Project Status Report
- Capital Funding Program Report State Highway Project (September 2023)

# **E. SR-22 Access Improvements**

#### **Description:**

Project E constructed interchange improvements Euclid Street. at Brookhurst Street, and Harbor Boulevard to reduce freeway and street congestion near these interchanges. See Exhibit 2.1.10 for the location of the improvements.

#### Cost:

\$25.80 million.

#### Status:

These projects were part of the State Route 22 (SR-22) Widening Project completed in 2008 using M1 funds.

#### **Present Day:**

This project widened the streets at the interchanges and was designed to improve accommodation of existing and projected traffic.

## **Benefits:**

The project reconstructed the freeway

overcrossings to allow these streets to be widened through the interchange area. These improvements reduced congestion and delay at all three interchanges.

#### **External Funding:**

\$15.9 million of M1 funds and \$9.9 million of other non-M2 (federal, state and city) funds were used for the project.

#### **Risks:**

None – project completed.

#### **Related Projects:**

West County Connector (WCC) improvements at SR-22/I-405 and I-405/I-605 interchanges.

## **Other Involved Agencies:**

Caltrans and City of Garden Grove.

#### **Assumptions:**

Completed as part of the M1 SR-22 Design/Build project.

Exhibit 2.1.10. Project E – Location of Improvements



# F. SR-55 Improvements

#### **Description:**

Project F will reduce congestion by adding lanes and operational improvements to SR-55 between I-405 and SR-91. See Exhibit 2.1.11 for a map of the approximate limits. This project is divided into two segments as described below.

Segment 1: This project will add one general purpose lane (approximately four miles) between I-405 and I-5, including auxiliary lanes between interchanges to smooth traffic flow. The general purpose lane will be funded with M2, state, and federal funds. Concurrent with these efforts, a second HOV lane will also be constructed between I-5 and I-405 with state and local funds, along with northbound auxiliary lane а MacArthur between Boulevard and Edinger Avenue with state funds.

Segment 2: This project will add new lanes (approximately 7.5 miles) between I-5 and SR-22, including merging lanes

between interchanges to smooth traffic flow. Operational improvements between SR-22 and SR-91 would also be incorporated. The environmental phase of this segment was completed in March 2020 and is ready to advance into design and construction. This segment will generally be constructed within the existing ROW.

## Cost:

Segment 1: \$505.72 million (YOE) which includes cost for potential ROW risk.

Segment 2: \$131.31 million (YOE).

## Status:

Segment 1: Construction began in August 2022 and is anticipated to be complete in February 2027.

Segment 2: The environmental phase was completed in March 2020. The final design was initiated in August 2022.

Exhibit 2.1.11. Project F – Map of Approximate Limits



# F. SR-55 Improvements

#### **Present Day:**

This freeway carries about 316,000 vehicles on a daily basis. This volume is expected to increase by nearly eight percent by 2035, bringing it up to 340,000 vehicles per day in the future.

#### **Benefits:**

This project will improve mobility and congestion reduce in central Orange County areas by adding new lanes and make operational improvements for existing and forecasted traffic volumes (especially for weaving and lane efficiency at ramp junctions).

#### **External Funding:**

Segment 1: The Board has approved providing \$160.50 million in federal funds and \$220.00 million in state funds. In addition, \$475,000 in federal earmarks and \$41.90 million in State Highway Operation and Protection Program funds were committed for this project.

Segment 2: The Board has approved providing \$11.00 million in federal funds for this project. This project is eligible for future state and federal funds.

#### **Risks:**

Schedule, scope, and cost risks remain high on Segment 1 due to complex ROW impacts which rely on design variations. This may also delay receipt of the State's share of funding.

Overall schedule, scope, cost risks are low on segment 2 at this time.

## **Related Projects:**

Projects A and B.

#### **Other Involved Agencies:**

Caltrans, cities of Anaheim, Orange, Santa Ana, and Tustin, and FHWA.

#### **Assumptions:**

Cost based on June 2023 M2 Program cash flow.

- OCTA 2022 Long-Range Transportation Plan
- June 2023 Project Status Report
- Capital Funding Program Report State Highway Project (September 2023)

# G. SR-57 Improvements

## **Description:**

Project G will reduce congestion by adding one general purpose lane in the northbound direction from Orangewood Avenue in the City of Orange to approximately Tonner Canyon Road in the City of Brea. See Exhibit 2.1.12 for a map of the approximate limits.

Select northbound undercrossings will also be widened and seismically retrofitted, as required. The project is divided into three segments as described below.

Segment 1: This project consists of three segments that added a northbound general purpose lane from Katella Avenue to Lincoln Avenue (approximately 2.8 miles), Orangethorpe to Yorba Linda Avenue (approximately 2.4 miles), and Yorba Linda Boulevard to

Lambert Road (approximately 2.5 miles) in the cities of Anaheim, Brea, Fullerton, and Placentia.

Segment 2: This project will provide an additional lane (approximately 1.3 miles) and other operational improvements in the northbound direction from Lambert Road to Tonner Canyon Road in the City of Brea (approximately one-half mile south of the Orange County/Los Angeles County Line).

Segment 3: This project will add one northbound general purpose lane (approximately mile) from one Orangewood Avenue in the City of Orange to Katella Avenue in the City of Anaheim. Segment improvements would maintain the existing auxiliary lane existing non-standard and address features between Orangewood Avenue and Katella Avenue.

**Exhibit 2.1.12.** Project G – Map of Approximate Limits



# G. SR-57 Improvements

#### Cost:

Segment 1: \$144.36 million.

Segment 2: \$218.53 million (YOE).

Segment 3: \$71.78 million (YOE).

#### Status:

Segment 1: This project was completed and opened to traffic in 2014.

Segment 2: This project is planned to be environmentally cleared during the Next 10 Plan time frame. Through the SB 1 (SB 1) (Chapter 5, Statutes of 2017) Trade Corridor Enhancement Program, initial phase an for interchange improvements at the Lambert Road is currently underway and is anticipated to be completed in late 2023. Phase two, the mainline project, was approved for STIP funding in March 2022 to begin the environmental phase. The preparation of a new project study report-project development support document began in summer 2023 and is anticipated to be complete in 2025. OCTA is proposing to include the final design phase in the 2024 STIP. The Board approved the finalization and submittal of the 2024 STIP on October 9, 2023. The CTC is anticipated to adopt the program in March 2024.

Segment 3: The environmental phase for this segment was completed in March 2019. The final design was initiated in March 2022 and is anticipated to be complete in summer 2024.

#### **Present Day:**

This freeway carries about 302,000 vehicles daily. This volume is expected to increase by nearly 13 percent by 2035,

bringing it up to 342,000 vehicles per day in the future.

#### **Benefits:**

This project will substantially improve existing and future mobility, reduce congestion, improve mainline weaving, and merge/diverge movements, which will improve both traffic operations and safety. Combined improvements from Orangethorpe Avenue to Tonner Canyon Road could achieve a 40 percent reduction in total delay through the SR-57 northbound corridor.

#### **External Funding:**

Segment 1: \$104.85 million in state funds.

Segment 2: The Board approved \$6.50 million in state funds to support the environmental phase of this project.

Segment 3: The Board approved \$14.74 million in federal funds.

## **Risks:**

No risk on segment 1 as the project is complete. For segment 2 and segment 3, overall time, scope, costs, and quality risks are low to medium with this project due to construction within the existing ROW and relatively straightforward design issues. However, risks exist due to the potential need for seismic retrofitting of existing bridges and proximity to the Southern California Regional Rail Authority and future High Speed Rail ROW.

#### **Related Projects:**

Project H.

# G. SR-57 Improvements

## **Other Involved Agencies:**

Caltrans, cities of Anaheim, Brea, Fullerton, Orange, and Placentia, CTC, and FHWA.

## **Assumptions:**

Cost based on June 2023 M2 Program cash flow.

- OCTA 2022 Long-Range
   Transportation Plan
- June 2023 Project Status Report
- Capital Funding Program Report State Highway Project (September 2023)

# H. SR-91 (I-5 to SR-57)

#### **Description:**

Project H widened westbound SR-91 by connecting existing auxiliary lanes (approximately 4.5 miles) through interchanges, thus forming a fourth continuous general purpose lane between I-5 and SR-57. The project also replaced existing auxiliary lanes on westbound SR-91 between State Boulevard College and Raymond Avenue, and between Euclid Street and Brookhurst Street, and added a new auxiliary lane between Raymond Avenue and Lemon Street. See Exhibit 2.1.13 for a map of the approximate limits.

## Cost:

\$59.23 million.

#### Status:

The project opened to traffic in March 2016 and was officially completed in June 2016.

#### Present Day:

SR-91 serves as a major commuting route connecting Orange County with Riverside and Los Angeles counties.

SR-91 is also one of the most congested freeways Southern in California. This freeway carries about 290,000 vehicles daily. This volume is expected increase to by nearly five percent by 2035, bringing it up to 304,000 vehicles per day in the future.

#### **Benefits:**

This project alleviated congestion by adding a continuous general purpose lane and replaced existing auxiliary lanes, which improved merging operations at each interchange.

# **External Funding:**

\$27.23 million in state funds were used for the project.

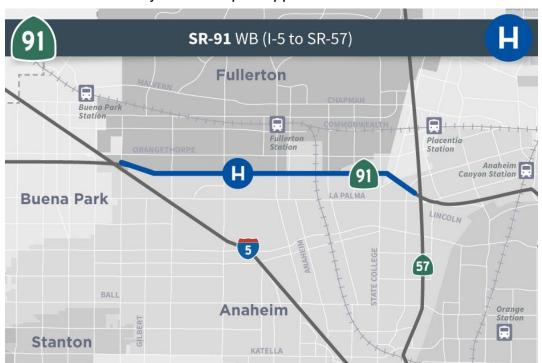


Exhibit 2.1.13. Project H – Map of Approximate Limits

# H. SR-91 (I-5 to SR-57)

## **Risks:**

None – project completed.

# **Related Projects:**

Project I.

# **Other Involved Agencies:**

Caltrans, cities of Anaheim and Fullerton, and CTC.

## **Assumptions:**

Cost based on June 2023 M2 Program cash flow.

- OCTA 2022 Long-Range Transportation Plan
- June 2023 Project Status Report
- Capital Funding Program Report State Highway Project (September 2023)

# I. SR-91 (Tustin Avenue Interchange to SR-55)

## **Description:**

Project I from Tustin Avenue Interchange to SR-55 added a westbound auxiliary lane, beginning at the northbound SR-55 to westbound SR-91 connector, through the

Tustin Avenue interchange. The overall segment length was approximately two miles. Additional features of this project included widening the westbound Santa Ana River Bridge to accommodate the auxiliary lane. See Exhibit 2.1.14 for a map of the approximate limits.

## Cost:

\$42.47 million.

## Status:

The project was completed and opened to traffic in 2016.

#### **Present Day:**

SR-91 serves as a major commuting route connecting Orange County with Riverside and Los Angeles counties.

SR-91 is also one of the most freeways Southern congested in California. This freeway carries about 290,000 vehicles daily. This volume is expected to increase by nearly five percent by 2035, bringing it up to 304,000 vehicles per day in the future.

#### **Benefits:**

This addressed project chokepoint conditions and reduced operational problems. including weaving and merging maneuvers. which were primarily caused by extensive weaving between the northbound SR-55 to westbound SR-91 connector and the westbound SR-91 off-ramp to Tustin Avenue.

# **External Funding:**

\$29.75 million in state funds were used for the project.

## **Risks:**

None – project completed.

Exhibit 2.1.14. Project I – Map of Approximate Limits



# I. SR-91 (Tustin Avenue Interchange to SR-55)

## **Related Projects:**

Projects H, I (SR-57 to SR-55) and J.

#### **Other Involved Agencies:**

Caltrans, City of Anaheim, CTC, and FHWA.

#### **Assumptions:**

Cost based on January 2019 Project Status Report, which was incorporated in the June 2023 M2 Program cash flow.

- OCTA 2022 Long-Range Transportation Plan
- January 2019 Project Status Report
- Capital Funding Program Report State Highway Project (September 2023)

# I. SR-91 (SR-57 to SR-55)

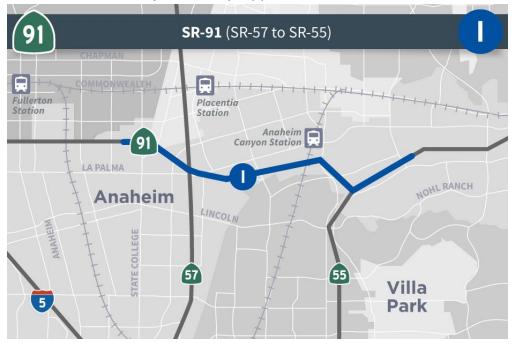
#### **Description:**

Project I from approximately SR-57 to SR-55 will add one westbound general purpose lane from northbound SR-57 connector to westbound SR-91 connector, and one eastbound general purpose lane between SR-57 and SR-55. See Exhibit 2.1.15 for a map of the approximate limits. The project is divided into three segments as described below.

Segment 1: This project from SR-55 to Lakeview Avenue (approximately 1.4 miles) will realign the westbound SR-91 on-ramp at Lakeview Avenue interchange, replace the Lakeview Avenue overcrossing bridge, and add a new on-ramp from the Lakeview Avenue bridge to connect directly to southbound SR-55 to improve traffic operations in the Anaheim area. Segment 2: This project will add an eastbound general purpose lane on SR-91 between La Palma Avenue and SR-55 (approximately 2.7 miles) and include bridge widening over the eastbound Santa Ana River on SR-91 and bridge replacements at Glassell Street/Kraemer Boulevard and Tustin Avenue to reduce congestion in the cities of Anaheim and Fullerton.

Segment 3: This from project Acacia Street to La Palma Avenue (approximately 1.7 miles) will add a general purpose fourth lane on westbound SR-91 from northbound SR-57 to westbound SR-91, make improvements to the weave from westbound SR-91 to northbound and southbound SR-57, and replace the bridge at La Palma Avenue to enhance westbound operations on SR-91, to reduce congestion in the cities of Anaheim and Fullerton.

Exhibit 2.1.15. Project I – Map Approximate Limits



# I. SR-91 (SR-57 to SR-55)

## Cost:

Segment 1: \$126.26 million (YOE).

Segment 2: \$208.45 million (YOE).

Segment 3: \$116.20 million (YOE).

## Status:

The environmental phase for all three segments was completed in June 2020.

Segment 1: Final design was initiated in March 2020 and was completed in March 2023. ROW certification is underway, and the project is anticipated to be advertised for construction in spring 2024.

Segment 2: Final design was initiated in June 2020 and is anticipated to be complete in December 2024.

Segment 3: Final design was initiated in November 2020 and is anticipated to be complete in August 2024.

## **Present Day:**

Current freeway volume on this segment of the SR-91 is about 250,000 vehicles per day. This vehicular demand is expected to increase by 12 percent by 2035, bringing it up to 280,000 vehicles per day in the future.

## Benefits:

Segment 1: This project is anticipated to alleviate congestion and reduce delay by improving the connection from Lakeview Avenue to southbound SR-55.

Segment 2: This project is anticipated to alleviate congestion in the eastbound direction and improve safety in both directions. Segment 3: This project will enhance westbound operations.

## **External Funding:**

The Board has approved funding that supports this project including:

Segment 1: \$14.11 million in federal funds, \$42.57 million in state funds, and \$58.76 million in 91 Express Lanes excess revenues.

Segment 2: \$3.46 million in federal funds and \$42.81 million in 91 Express Lanes excess revenue.

Segment 3: \$1.77 million in federal funds and \$16.37 million in 91 Express Lanes excess revenue.

# Risks:

Overall time, scope and costs risks are high due to coordination with the Caltrans multi-asset project and refined design options that require Caltrans concurrence, which remains under review.

## **Related Projects:**

Projects H, I (Tustin Avenue Interchange to SR-55), and J.

## **Other Involved Agencies:**

Caltrans, cities of Anaheim, Fullerton, Orange, and Placentia, CTC, and FHWA.

## **Assumptions:**

Cost based on June 2023 (segments 2 and 3 and revised cost estimate for segment 1) M2 Program cash flows.

# I. SR-91 (SR-57 to SR-55)

- OCTA 2022 Long-Range Transportation Plan
- June 2023 Project Status Report (Segments 2 and 3)
- July 2023 Project Status Report (Segment 1)
- Capital Funding Program Report State Highway Project (September 2023)

# J. SR-91 (SR-55 to SR-71)

#### **Description:**

Project J includes improvements on SR-91 from SR-55 to SR-71 in Riverside County and is divided into three segments. See Exhibit 2.1.16 for a map of the approximate limits.

Segment 1: This project added one eastbound lane (approximately six miles) on SR-91 from one-mile east of SR-241 to SR-71 in Riverside County. This project was led by RCTC in coordination with Caltrans District 8.

Segment 2: This project added one new lane (approximately six miles) in both directions of SR-91 between SR-55 and SR-241 and improved key interchanges. Additional improvements included the widening and seismic retrofitting of the Imperial Highway and Weir Canyon Road undercrossing bridges. This project was led by OCTA in coordination with Caltrans District 12.

Segment 3: This project requires coordination and funding agreements

with RCTC to deliver complementary improvements between SR-241 and SR-71 in Riverside County. M2 is only responsible for the Orange County portion of this project. Improvements beyond SR-71 are overseen by RCTC.

#### Cost:

Segment 1: \$57.77 million.

Segment 2: \$79.74 million.

Segment 3: \$150.00 million (YOE), which does not include RCTC's cost share.

#### Status:

Segment 1 was completed in January 2011, and segment 2 was completed in March 2013.

Segment 3: This project was environmentally reviewed as part of the RCTC's Corridor Improvement Project. RCTC and OCTA advanced the westbound direction of this segment by

Exhibit 2.1.16. Project J – Map of Approximate Limits



# J. SR-91 (SR-55 to SR-71)

adding a general purpose lane (two miles in length) from Green River Road to SR-241. RCTC was the lead agency and OCTA contributed \$15 million towards the project. Construction began in November 2020 and was completed in January 2022. A feasibility study to evaluate potential eastbound improvements from SR-241 to SR-71 was completed in April 2022. RCTC is the lead agency for advancing the environmental phase of the eastbound improvements known as the Eastbound Corridor Operations Project (ECOP), which began in June 2023.

#### Present Day:

Today, this freeway carries about 328,000 vehicles every day. This volume is expected to increase by 15 percent, bringing it up to 378,000 vehicles by 2035.

## **Benefits:**

Segment 1: This project added one general purpose lane, which improved weaving by reducing the volume of exiting vehicles in the SR-91 mainline through lanes that are exiting at Green River Road and SR-71.

Segment 2: This project helped to alleviate congestion and reduce delays.

Segment 3: This project will reduce congestion and delays and improve operational efficiency by reducing the existing chokepoints within the project limits.

## **External Funding:**

Segment 1: \$45.91 million in federal funds and \$4.92 million in local funds were used for this project.

Segment 2: \$76.30 million in state funds were used for this project and \$2.90 million in state funds were used for replacement planting.

Segment 3: \$15.00 million of 91 Express Lanes excess revenue is Board approved for the Orange County portion of this segment.

#### **Risks:**

No risks for Segments 1 and 2 as they are complete. For segment 3, time, scope, and costs risks are dependent upon required coordination with RCTC. Eastbound improvements have engineering challenges due to project area topography (Santa Ana Canyon) and natural constraints (Santa Ana River).

## Related Projects:

Project I and the Riverside County Corridor Improvement Project.

#### **Other Involved Agencies:**

Caltrans, cities of Anaheim and Yorba Linda, Corona, County of Orange, CTC, FHWA, and RCTC.

## Assumptions:

Cost based on December 2012 Project Status Report (Segment 1), June 2018 Project Status Report (segment 2), and estimates from RCTC (segment 3) which was incorporated in the June 2023 M2 Program cash flow. ECOP schedule and cost is subject to change and are contingent on the outcome of the environmental phase, availability of funding, and coordination with RCTC.

# J. SR-91 (SR-55 to SR-71)

- OCTA 2022 Long-Range Transportation Plan
- December 2012 Project Status Report (segment 1)
- June 2018 Project Status Report (segment 2)
- Capital Funding Program Report State Highway Project (September 2023)

# K. I-405 (SR-73 to I-605)

## **Description:**

Project K includes the addition of new lanes to I-405 between SR-73 and I-605. The project will make the best use of available freeway property by staying generally within the freeway ROW and updating key local interchanges to the current Master Plan of Arterial Highway (MPAH) standards. The project will add one general purpose lane (approximately 14 miles) in each direction of I-405 from Street to I-605. Additional Euclid improvements include reconstruction of local interchanges and improvements to freeway entrances and exits along the corridor from SR-73 to I-605 through the cities of Costa Mesa, Fountain Valley, Garden Grove, Huntington Beach. Seal Los Alamitos. Beach. and Westminster. See Exhibit 2.1.17 for a map of the approximate limits.

Concurrently with Project K, an additional lane (approximately 16 miles) will be added in each direction that would combine with the existing HOV lane to provide dual express lanes in each direction on I-405 from SR-73 to I-605. The general purpose lanes will be funded with M2, state, and federal funds; the express lanes will be funded solely with toll revenues.

## Cost:

M2 Portion: \$1.62 billion (YOE). Express Lanes Portion: \$540.00 million (YOE).

# Status:

Construction began in January 2017 and is currently over 95 percent complete related to the design/build contract. Design/build is a project delivery method in which one team is hired to perform both the design and construction of the project. The project's substantial completion and opening of the 405 Express Lanes milestones are currently anticipated to be met in late 2023 with full project completion anticipated in early 2024. As of June 30, 2023, 15 of the 18 bridges have been completed and

Exhibit 2.1.17. Project K – Map of Approximate Limits



# K. I-405 (SR-73 to I-605)

opened to traffic. The remaining three bridges are in various stages of construction.

#### **Present Day:**

On average, I-405 carries approximately 392,000 vehicles daily. The volume is expected to increase by 20 percent by 2035, bringing it up to 472,000 vehicles daily. The project will reduce congestion, enhance operations, increase mobility, improve trip reliability, and maximize throughput on I-405.

#### **Benefits:**

Project K includes the addition of auxiliary and general purpose lanes that will help reduce congestion and improve travel times. Additional improvements include interchange and local street improvements, and a direct Express Lanes connector at the I-405/SR-73 interchange.

The express lanes will operate congestion-free throughout the day, due to toll rates that vary based on traffic demand. The express lanes provide commuters with a reliable travel option compared to the adjacent, general purpose lanes.

M2 improvements, in combination with express lanes improvements, will provide more throughput in the corridor. These improvements will add two additional freeway lanes to I-405 in both directions between SR-73 to the I-605 interchange.

## **External Funding:**

The Board has approved funding that supports this project, including \$45.65 million in federal funds and \$89.77 million

in state funds. The project also successfully secured \$628.93 million from Transportation Infrastructure Finance and Innovation Act (TIFIA), a low-cost federal loan. The M2 cash flow will benefit from \$108.93 million in TIFIA revenues for this project. The entire TIFIA loan will be paid back solely with toll revenues.

## **Risks:**

Overall time, scope, utility relocation, archeological discoveries and cost risks are high with this project due to the extensive project scope.

#### **Related Projects:**

Project L and WCC improvements at SR-22/I-405 and I-405/I-605 interchanges (mentioned under Project E).

## **Other Involved Agencies:**

Caltrans, Build America Bureau TIFIA Office, cities of Costa Mesa, Fountain Valley, Huntington Beach, Seal Beach, and Westminster, Community of Rossmoor, CTC, and FHWA.

#### Assumptions:

Costs based on June 2023 M2 Program cash flow. M2 will only pay for the addition of the general purpose lanes. Toll revenues will pay for the 405 Express Lanes.

- OCTA 2022 Long-Range
   Transportation Plan
- June 2023 Project Status Report
- Capital Funding Program Report State Highway Project (September 2023)

# L. I-405 (I-5 to SR-55)

## **Description:**

Project L will add new lanes (approximately 8.5 miles) to I-405 from the vicinity of I-5 to SR-55 to alleviate congestion and reduce delays. See Exhibit 2.1.18 for a map of the approximate limits. The project will generally be constructed within the existing ROW.

# Cost:

\$269.60 million (YOE).

# Status:

The project completed the environmental phase in August 2018 and is shelf-ready to begin the design phase.

Project B (I-5, I-405 to SR-55) is a parallel project designated for construction. As a result, Project L will follow to avoid excessive inconvenience to the traveling public.

Additionally, a significant Caltrans safety project is scheduled to take place within the Project L project limits and will require additional coordination.

## **Present Day:**

This segment of the freeway carries 296,000 vehicles a day. This number will increase by nearly 22 percent, bringing it up to 362,000 vehicles per day by 2035.

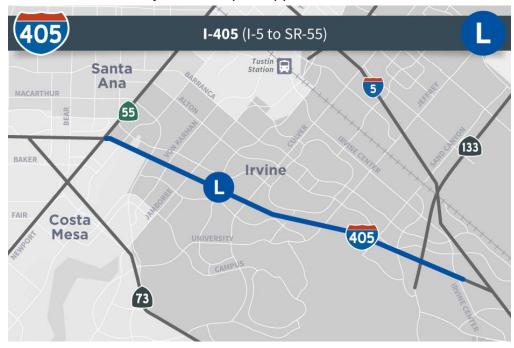
## **Benefits:**

Improvements between I-5 and SR-55 would help alleviate congestion and reduce delays.

# **External Funding:**

The Board approved providing \$8.00 million in federal funds to support the environmental phase of the project. This project is eligible for future state and federal funds.

**Exhibit 2.1.18.** Project L – Map of Approximate Limits



# L. I-405 (I-5 to SR-55)

## **Risks:**

Overall time, scope, and costs risks are low with this project due to low ROW impacts and straightforward design.

## **Related Projects:**

Projects B and K.

# **Other Involved Agencies:**

Caltrans, City of Irvine, CTC, FHWA, and Transportation Corridor Agencies.

## **Assumptions:**

Cost based on estimate developed in the environmental phase which was incorporated in the June 2023 M2 Program cash flow.

- OCTA 2022 Long-Range Transportation Plan
- February 2019 Project Status Report
- Capital Funding Program Report State Highway Project (September 2023)

# M. I-605 (Katella Avenue Interchange) Improvements

#### **Description:**

Project M includes improvements to I-605 freeway access and the arterial connection at Katella Avenue, which serves communities in the cities of Cypress and Los Alamitos. See Exhibit 2.1.19 for the location of the improvement.

## Cost:

\$29.02 million (YOE).

## Status:

The environmental phase for this project was completed in late 2018 and was done in cooperation with the City of Los Alamitos. Final design was initiated in December 2020 and was completed in January 2023. ROW Certification is underway and is anticipated to be complete in spring 2024.

#### Present Day:

The existing interchange design is outdated and results in both arterial congestion and freeway queuing in the interchange area.

## **Benefits:**

The I-605 Katella Avenue interchange project would include both freeway and arterial improvements that would improve interchange traffic operations and improve bicycle and pedestrian facilities while minimizing adjacent ROW and environmental impacts. Additionally, these improvements would reduce congestion, traffic queuing, and delays within the interchange area.

# **External Funding:**

The Board approved providing \$17.80 million in federal funds.

Exhibit 2.1.19. Project M – Location of Improvement



# M. I-605 (Katella Avenue Interchange) Improvements

## Risks:

Overall time, scope, and costs risks are low with this project due to low ROW impacts and straightforward design.

# **Related Projects:**

Project K and WCC improvements at the SR-22/I-405 and I-405/I-605 interchanges (mentioned under Project E).

# **Other Involved Agencies:**

Caltrans and City of Los Alamitos.

## **Assumptions:**

Cost based on June 2023 M2 Program cash flow.

- OCTA 2022 Long-Range Transportation Plan
- June 2023 Project Status Report
- Capital Funding Program Report State Highway Project (September 2023)

# N. Freeway Service Patrol

## **Description:**

The FSP provides competitively-bid, privately contracted tow truck services to help stranded motorists in addition to clearing disabled vehicles and large debris from freeway lanes to reduce congestion caused by blocked traffic lanes passing motorists and rubbernecking. FSP is available on all Orange County freeways during peak traffic hours, Monday through Friday, and in specific congested areas on weekends. This project assures that this basic level of service will be continued through 2041.

## **Program Funding:**

\$62.86 million in M2 revenue between 2023 and 2032.

## Status:

FSP is primarily funded by State Highway Account (SHA) and Road Repair and Accountability Act of 2017 (SB 1) funds. OCTA meets matching fund requirements by utilizing a portion of its share of Service Authority for Freeway Emergencies (SAFE) funds collected by the Department of Motor Vehicles each year. Since June 2012, the FSP has assisted more than 738,197 motorists along Orange County freeways.

As demand, congestion levels, and costs increase, this project will allow the program to maintain existing service hours and extend service throughout the day and on weekends on additional freeway segments.

M2 also helps support the California Highway Patrol (CHP) as the partner responsible for field supervision. M2 funds a full-time dispatcher and CHP Officer overtime to ensure adequate program support seven days a week.

## Present Day:

The FSP program assisted 59,129 motorists along the Orange County freeway system in FY 2022-23.

# **Benefits:**

To keep Orange County moving, FSP limited provides free roadside assistance to motorists whose vehicles have become disabled and removes congestion-causing debris on Orange County freeways. Motorist assistance is limited to taping a leaking hose, providing water for a radiator, a jump start, a gallon of gas, a tire change, or towing a disabled vehicle off the freeway to a designated drop zone where the motorist may seek additional assistance.

In FY 2021-22, Orange County received approximately \$5 of congestion relief benefit for every dollar invested in the program.

## **External Funding:**

SHA allocation provided by Caltrans – approximately \$2.2 million annually.

SB 1 allocation provided by Caltrans – approximately \$2 million annually.

SAFE (\$1 per vehicle registration fee) funds not allocated to the Freeway Call Box and 511 Motorist Assistance and Traveler Information programs are available for FSP program use, to meet local match fund requirements – approximately \$1.2 million annually.

# **N. Freeway Service Patrol**

#### Risks:

Should the State of California stop funding FSP through the SHA and SB 1, M2 will not be sufficient to maintain existing service levels.

#### **Related Projects:**

M2 Project N funds are designated to maintain existing service levels, provide mid-day and weekend service, and limited FSP support services for construction of Projects A-M.

#### **Other Involved Agencies:**

Caltrans and CHP.

#### **Assumptions:**

Project N is assumed to be funded on a pay-as-you-go basis. Funding provided through the SHA and SB 1 are allocated first, and then M2 funding is applied as needed.

#### **References:**

 M2 Project N Guidelines for FSP Project, approved on February 13, 2012



#### **Overview:**

The EMP provides for allocation of five percent of the total M2 freeway budget for comprehensive environmental mitigation related to impacts from freeway improvements (projects A-M). The EMP was approved by Orange County voters under the M2 half-cent sales tax for transportation improvements in 2006.

A master agreement between OCTA, Caltrans, and state and federal resource agencies was approved in January 2010. This offers higher-value environmental benefits such as habitat protection, connectivity, and resource preservation in exchange for streamlined project approvals for the 13 (segmented into 30) M2 freeway projects.

To adhere to the promise of M2, the Next 10 Plan includes the following framework for the Mitigation Program as it relates to Projects A-M:

- Streamline freeway projects through the biological permitting process.
- Provide comprehensive environmental mitigation.
- Partner with state and federal resource and regulatory agencies.
- Provide higher-value environmental benefits such as habitat protection, connectivity, and resource preservation.

## Next 10 Plan Deliverables:

In 2009, the Board approved a policy to allocate approximately 80 percent of the revenues to acquisitions and 20 percent to fund restoration projects. This policy will need to be revisited periodically to ensure it continues to meet program needs. The Next 10 Plan recommends four major initiatives through 2032 consistent with the above framework:

- 1. Oversee and manage the Preserves while the endowment is being established and determine potential long-term land manager(s) and endowment holder(s). This includes coordinating with local fire authorities and the Wildlife Agencies to monitor habitat recovery after wildfires impact the Preserves, such as the 2022 Coastal Fire that impacted the Pacific Horizon Preserve.
- 2. Focus EMP resources funding as a first priority toward the establishment of the endowment for the Preserves.
- 3. Review and update the resource management plans (RMP) on the Preserves as appropriate. This includes the development of FMPs for each of the Preserves.
- Complete approximately 350 acres of restoration projects funded through M2 to fulfill the Conservation Plan commitments.

# **Description:**

In 2010, OCTA began preparing a Conservation Plan, which examines habitat within broad resources identifies geographic areas and conservation and mitigation measures to protect habitat and species. This analysis was completed in 2016; in accordance with the master agreement "advance credit" provision, funds were allocated prior to completion of the Conservation Plan. In 2017, the United States Fish and Wildlife Service (USFWS) and the California Department of Fish and Wildlife (CDFW) (collectively. Wildlife Agencies) finalized the issuance of their respective biological opinion, findings, and associated permits, as well as signed the Conservation Plan Implementing Agreement. Receipt of permits represents these the culmination of years of collaboration the and support by Board. environmental community, and Wildlife Agencies.

Concurrent with efforts made toward completing the Conservation Plan and EIR/Environmental Impact Statement (EIS), OCTA collaborated with the United States Army Corps of Engineers (USACE) the and State Water Resources Control Board (SWRCB) regulatory agencies - to streamline the regulatory permitting process. In 2017, the USACE issued a programmatic permit to OCTA and Caltrans (as owner/operator of the state highway system). The SWRCB provided a letter to OCTA in 2018, which further secured assurances related to advanced mitigation and freeway project permit issuance.

RMPs for each of the seven Preserves were finalized in 2018. These RMPs of quide the management the Preserves as outlined within the Conservation Plan. The Conservation Plan also requires that each Preserve also have a Preserve-specific FMP. These FMPs were developed in coordination with local fire agencies and will require approval from the Wildlife Agencies. The FMPs will be attached to the RMPs. Staff will continue to oversee and manage the Preserves until lona-term а management strategy is determined at which time, some or all of the Preserve responsibilities could be transferred to another entity.

# Cost:

2007, Board In the approved approximately \$55 million as part of the EAP. Accordingly, \$42 million and \$10.5 million were allocated for acquisition and restoration. respectively. An additional \$2.5 million was allocated for the Conservation Plan development and program support, including appraisals and biological surveys.

# Status:

Since 2010, a total of \$10 million has been allocated for 12 projects to restore approximately 350 acres of open space lands throughout Orange County.

On September 26, 2016, the Board approved the selection of the endowment fund manager. Annually, approximately \$2.9 million is deposited in the endowment. These annual deposits are expected over a ten to 12 year period, or until the fund totals

approximately \$46.2 million. As of June 30, 2023, the balance was \$23,688,239, which includes seven deposits. Annual endowment deposits will continue to be made near the beginning of each FY.

The Wildlife Agencies finalized the issuance of their respective permits, as well as executing the Implementing Agreement in 2017. In early 2018, OCTA secured advanced streamlined state and federal clean water permitting requirements.

All seven Preserves have finalized RMPs and are being managed and protected for an interim period by OCTA staff and contractors. These RMPs will be reevaluated in 2024 and revised as necessary. Staff will continue to oversee and manage the Preserves while a long-term management strategy and manager is determined.

## **Present Day:**

In consultation with the local fire authority, staff have developed FMPs for the seven Preserves. The plans provide guidelines for decision-making at all stages including fire prevention, vegetation management. pre-fire suppression activities, and post-fire responses that are compatible with conservation and stewardship responsibilities. These plans are a requirement of the Conservation Plan and are currently being reviewed for approval by the Wildlife Agencies.

# **Benefits:**

The completed Conservation Plan and regulatory permitting process are tools

by which OCTA obtains biological and regulatory permits/assurances for the 13 (segmented into 30) M2 freeway projects. This comprehensive process enables OCTA to streamline future M2 freeway improvement projects.

# **External Funding:**

Examples of external funding available for this program include:

- USFWS contribution toward the acquisition of open space land in the Trabuco Canyon area.
- USFWS Habitat Conservation Planning Assistant Grant to help fund the completion of the Conservation Plan.
- Restoration project sponsors utilize external funds and resources to implement their projects.

# **Risks**:

To date, five restoration projects have been completed and signed off by the Wildlife Agencies. The success of the restoration projects will support OCTA's Conservation Plan and regulatory permitting processes. unforeseeable conditions However, such as the frequency of drought and wildfires have and may continue to plant reestablishment. impact Additional funding may be necessary to ensure successful implementation of the restoration projects if the Wildlife Agencies do not sign off on the project under current conditions.

OCTA will need to establish the endowment over a ten to 12-year period. OCTA currently holds the title and interim land management responsibility of the Preserves but will

potentially secure a long-term land manager(s) in the future.

# **Related Projects:**

Projects A-M.

#### **Other Involved Agencies:**

Caltrans, CDFW, the environmental community, SWRCB, USACE, and USFWS.

#### **Assumptions:**

This program is assumed to be funded primarily on a pay-as-you-go basis in the future, in addition to prior bonding issuances. More detailed assumptions are included in the appendices.

- Final Conservation Plan and EIR/EIS
- Additional resources can be found online: <u>www.octa.net/environmental</u>



# **Streets & Roads Program**



This page intentionally left blank



Exhibit 2.2.1. OC Go Streets and Roads Program Map

updated 8.10.23

### Regional Capacity Program

- Competitive funding program with annual call for projects for roadway improvements (not mapped)
- OC Bridges Grade Separation Projects

### P Regional Traffic Signal Synchronization Program

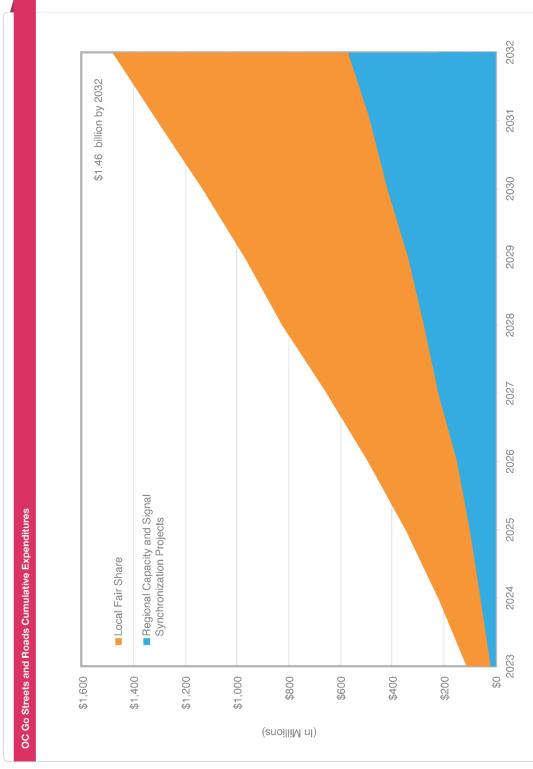
- Competitive funding program with annual call for projects for signal coordination

### **0** Local Fair Share Program

- Flexible funding to local jurisdictions for street maintenance and improvements (not mapped)

# Exhibit 2.2.2 OC Go Streets and Roads Cumulative Expenditures





### 2.2. Streets and Roads



### **Overview:**

Local streets provide the capacity for the movement of people and goods which is essential to Orange County's commerce and vitality. Streets carry approximately half of Orange County's car and truck traffic and nearly all of Orange County's bicycle and pedestrian traffic. Keeping people moving on local streets is an essential function of the M2 funding programs for local streets. To meet this broad mobility goal, the Next 10 Plan includes the following framework for the Streets and Roads Program:

- Target M2 competitive program funds for streets with the worst traffic congestion.
- Maintain the value of investments in streets by synchronizing traffic signals and keeping pavement in good condition.
- Consider all modes of travel when planning for added street capacity.

Within this program is the OC Bridges Program, which funded seven over- or underpass grade separations that eliminated car and train conflicts along the BNSF railway in northern Orange County. For more details, see Section 3.1 of the Appendix.

### Next 10 Plan Deliverables:

Continue to provide funding to improve the countywide network of streets and roads, making them safer and more efficient. The Next 10 Plan for streets and roads recommends two major initiatives through 2032, consistent with the above framework:

- Provide annual calls for competitive funding to local jurisdictions to address bottlenecks and gaps in the street system and synchronize signals (Project O and P).
- Provide flexible funding to local jurisdictions to preserve the quality of streets or for use on other transportation needs as appropriate (Project Q).

### O. Regional Capacity Program

### **Description:**

Project O provides funding through a competitive process to local jurisdictions for recommended streets and roads projects which complete the Orange County MPAH, relieve congestion, are cost effective, and can proceed to construction quickly. These projects fall into one of two categories as described below.

RCP: This portion of Project O provides a funding source to complete the Orange County MPAH, a plan for future roadway improvements throughout Orange County. This includes intersection improvements and other projects that help improve street operations and reduce congestion. The M2 goal for these projects is to complete roughly 1,000 miles of new street lanes. mostly in the form of widening existing streets to their ultimate planned width. Matching local funds are required for these projects.

OC Bridges: This portion of Project O funded seven over- or underpass grade separations that eliminate car and train conflicts along the BNSF railway (Orangethorpe Avenue corridor) in northern Orange County. These grade separations increased safetv for everyone traveling through the intersections and eliminated delays caused by trains.

### Program Funding:

RCP: \$462.67 million between 2023 and 2032.

### Status:

To date, OCTA has awarded \$387.63 million, which includes \$32.25 million in M1 and external funding, to 180 projects through 13 competitive RCP calls. Annual calls are planned for projects between 2023 and 2032.

As of November 2017, all seven grade separation projects were opened to traffic (Kraemer Boulevard, Lakeview Orangethorpe Avenue. Avenue. Placentia Avenue, Raymond Avenue, College Boulevard, State and Tustin Avenue/Rose Drive). No future calls for grade separations are anticipated.

### Present Day:

Annual RCP calls take place providing local jurisdictions the opportunity to request funding for street improvements.

### **Benefits:**

Completion of the MPAH system, including grade separations, will result in better traffic flow and a more efficient transportation system.

### O. Regional Capacity Program

### **External Funding:**

RCP: Local jurisdictions are required to provide a 50 percent local match. Matching funds may be reduced contingent on participation in pavement and signal programs, as well as use of non-M2 funds for local match. While other external state and federal funding are not typically used for RCP projects, there have been seven projects to date which qualified for and were awarded State-Local Partnership Program funds. amounting to approximately \$22.98 million.

OC Bridges: The Board approved the use of \$209.7 in federal funds and \$260.8 million in state funds for this project. Additionally, local jurisdictions provided \$44.4 million in funding. OC Bridges funding includes 75 percent in external local, state, and federal funds.

### **Risks**:

Local jurisdictions must meet and maintain eligibility requirements to receive net M2 funds. Additionally, funds received are subject to M2 timely use of funds provisions.

### **Related Projects:**

Project P and Project Q.

### **Other Involved Agencies:**

All local jurisdictions (cities and County of Orange).

### **Assumptions:**

Project O is assumed to be funded primarily on a pay-as-you-go basis with bonding for the seven OC Bridges projects. More detailed assumptions are included in the appendices.

- M2 Eligibility Guidelines
- Comprehensive Transportation Funding Program Guidelines
- Orange County MPAH Guidelines
- Capital Funding Program Report Local Road Project (August 2023)

### P. Regional Traffic Signal Synchronization Program

### **Description:**

Project P provides funds to local jurisdictions to implement new signal timing on a 750-mile regional network that covers most of Orange County. Optimizing traffic signal timing is a low-cost, high-benefit approach to reducing congestion and improving traffic flow. Better signal timing results in fewer traffic stops, delays, pollution, and saves commuters gas and money.

### **Program Funding:**

\$182.74 million between 2023 and 2032.

### Status:

As of June 2023, OCTA has funded \$162.27 approximately million. including \$30.48 million in M1 and external funding, to 131 projects. Since corridor-based 2008. 101 signal synchronization projects have been implemented, 27 are planned or underway, and three have been cancelled. Annual calls are planned for projects between 2023 and 2032. From FY 2022-23 through FY 2031-32, the entire network of signals is anticipated to have been retimed or optimized at least two times. This equates to more than 4,000 intersections retimed over a ten-year period.

### **Present Day:**

In the past, many traffic signal synchronization projects were limited to segments of roads in individual cities. M2 provides funds to expand these projects to benefit neighboring cities and regional corridors.

### **Benefits:**

signal offers Optimizing timing substantial benefits in reducing traffic delays and improving air quality. To OCTA has implemented date. optimized signal timing on 101 corridors with 3,522 intersections covering 903 miles of roadway. On the average, each project resulted in a 13 percent travel time savings for corridor end-to-end travel, saving commuters time and money for a relatively low investment. Future projects may see comparable benefits when combined with capital improvements to reduce physical bottlenecks where appropriate.

### **External Funding:**

Local jurisdictions are required to provide a 20 percent local match. Matching funds may be in-kind services. There may be future needs for more capital-intensive investments as systems age.

Projects that started prior to the 2011 call were funded with \$4.95 million in M1, \$1.77 million in federal Congestion Mitigation and Air Quality Improvement (CMAQ), and \$3.82 million in Prop 1B funds. The 2013 call was partially funded with \$1.25 million in Mobile Source Air Pollution Reduction Review Committee grant money. The 2018 call was able to leverage \$6.69 million in SB 1 Local Partnership Program competitive grant funds. OCTA was also able to leverage \$12 million in SB 1 Solutions for Congested Corridor Program competitive grant funds for three corridor projects outside the 2020 external call. In all. fundina (not including funds provided by

### P. Regional Traffic Signal Synchronization Program

local jurisdictions) contributed is approximately \$30.48 million.

### **Risks:**

Local jurisdictions must meet and maintain eligibility requirements to receive net M2 funds. Additionally, funds received are subject to M2 timely use of funds provisions.

### **Related Projects:**

Project O (RCP) and Project Q.

### **Other Involved Agencies:**

Caltrans and all local jurisdictions (cities and County of Orange).

### **Assumptions:**

Project P is assumed to be funded on a pay-as-you-go basis.

- M2 Eligibility Guidelines
- Comprehensive Transportation
   Funding Program Guidelines
- OCTA's Comprehensive
   Business Plan
- Capital Funding Program Report

   Local Road Project (August 2023)

### Q. Local Fair Share Program

### **Description:**

Project Q provides formula-based funds that local jurisdictions may use for a variety of transportation purposes and needs, including repairing aging streets, residential street projects, bicycle lanes, and pedestrian safety.

Key among these needs is pavement preservation, which involves extending the useful life of pavement and avoiding costly street reconstruction. Preserving and maintaining roads in good condition is a key goal of M2 and Project Q in particular.

### **Program Funding:**

Up to \$900.47 million will be provided between 2023 and 2032.

### Status:

As of June 2023, approximately \$660.19 million<sup>6</sup> in LFS payments have been provided to local jurisdictions and the County.

Orange County streets are in generally good condition on average (with a pavement condition index of 79 based on the 2020 statewide report, the best in state). As roadway pavement conditions deteriorate, however, the cost for repairs increases exponentially. For example, it costs as much as 14 times more to reconstruct pavement than to preserve it when it is in good condition.

### **Present Day:**

The cost of street rehabilitation has increased substantially in recent years,

and gas tax revenues have not kept pace, which has a direct impact on the ability to fund street maintenance and rehabilitation.

### **Benefits:**

Investments in streets and roads save future costs, keep traffic moving, and offer expanded travel choices.

LFS funds are also flexible and can be used as matching funds for capacity and safety projects, bicycle and pedestrian facilities, as well as local transit services.

### **External Funding:**

This program is not externally funded.

### **Risks:**

Local jurisdictions must meet and maintain eligibility requirements to receive net M2 funds. Additionally, funds received are subject to M2 timely use of funds provisions.

### **Related Projects:**

Project O (RCP) and Project P.

### **Other Involved Agencies:**

All local jurisdictions (cities and County of Orange).

### **Assumptions:**

Project Q is assumed to be funded on a pay-as-you-go basis.

<sup>&</sup>lt;sup>6</sup> Only includes disbursed funds. On May 22, 2023, the Board determined the City of Cypress ineligible to receive net M2 revenues. Disbursements of net M2 revenues have been suspended until the City of Cypress achieves compliance and the Board reconsiders the matter at a future meeting.

### Q. Local Fair Share Program

- M2 Eligibility Guidelines
- 2018 California Statewide Local Streets and Roads Needs Assessment
- OCTA's Comprehensive
   Business Plan
- Capital Funding Program Report

   Local Road Project (August 2023)

This page intentionally left blank



## **Transit Programs**



This page intentionally left blank

### **OC GO TRANSIT PROGRAMS** LA HABRA BREA YORBA LINDA FULLERTON nume ...... **BUENA PARH** LA PALMA CYPRESS ANAHEIN **VILLA PARK** STANTON 0 LOS ALAMITOS ORANGE GARDEN GROVI Queen WESTMINSTER SEAL BEACH TUSTIN SANTA ANA Θ HUNTINGTON BEACH PARSONAL STREET FOUNTAIN IRVINE COST/ MESA Quanturing LAKE FOREST RANCHO SANTA MARGARITA NEWPORT LAGUNA MISSION HILLS ALISO VIEJO LAGUNA Metrolink Rail Station IIIIII Rail Line LAGUNA SAN JUAN e DANA TRACE TRACE SAN CLEMENTE

pdated 8.10.23

### **B** High Frequency Metrolink Service

- Metrolink Grade Crossing Improvements •
- Metrolink Station Improvement Projects 🔘
- Planned Metrolink Station 🥥
- Laguna Niguel-San Juan Capistrano Passing Siding Project
- Sand Canyon Grade Separation Project 🔤

### **S** Transit Extensions to Metrolink

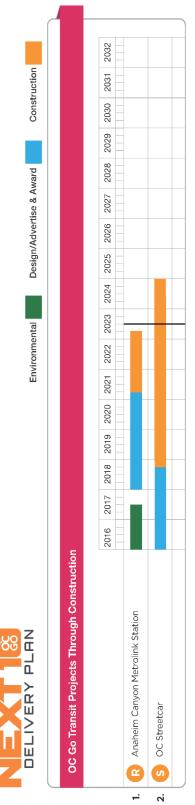
- Bus and Station Van Extension Projects (not mapped) - OC Streetcar ——

### **1** Metrolink Gateways

- Anaheim Regional Transportation Intermodal Center (ARTIC)
- Expand Mobility Choices for Seniors
   and Persons with Dischilities (count)
  - and Persons with Disabilities (countywide, not mapped)
    - Senior Mobility Program
  - Senior Non-Emergency Medical Transportation - Fare Stabilization Program
- V Community Based Transit/Circulators
- **W** Safe Transit Stops (countywide, not mapped)

Exhibit 2.3.2. OC Go Transit Projects Through Construction

2023 UPDATE



Please note that schedules are updated as of June 30, 2023. Shown schedules are subject to change.

### 2.3. Transit Program



### **Overview:**

The goal of the Transit Program is to build a visionary transit system that is safe, clean, and convenient, with a focus on Orange County's transportation future. Providing mobility choices and connectivity for Orange County residents and workers are key components of the overall M2 Plan. To meet this broad mobility goal, the Next 10 Plan includes the following framework for the Transit Program:

- Ensure efficient and integrated Metrolink service for Orange County residents.
- Assess and deliver transit options providing riders first and last mile connections and alternatives to driving.
- Provide services and programs to meet the growing transportation needs of seniors and persons with disabilities.
- Support local agency efforts to deliver Board-approved community-based transit projects.
- Advance improvements to the busiest transit stops across the County to provide passenger amenities that ease transfers between bus lines.

### Next 10 Plan Deliverables:

The Next 10 Plan for transit recommends seven major initiatives through 2032, consistent with the above framework.

- 1. Complete one rail station improvement.
- 2. Sustain Metrolink service as an attractive alternative to driving in Orange County.
- 3. Complete construction and begin operating the OC Streetcar.
- 4. Incorporate recommendations from planning studies to guide development of future transit connections.
- 5. Support expanded mobility choices for seniors and persons with disabilities.
- Work with local jurisdictions to maintain successful community circulator projects and potentially provide grant opportunities for expanded or new local transit services.
- 7. Continue to improve the top 100 busiest bus stops in Orange County.

### **R. High Frequency Metrolink Service**

### **Description:**

Project R provides for sustained and expanded rail service into Los Angeles and Orange counties along the three Metrolink lines serving Orange County (Orange County, Inland Empire-Orange County, and 91/Perris Valley Lines). Project R also provides for safety and operational improvements to the railroad infrastructure necessary to support existing and expanded train service, including grade crossing improvements, improvements, signal track and communications system improvements, as well as other projects as necessary to rail support the svstem. Grade separation projects will be considered as available funding permits.

### **Program Funding:**

Approximately \$445.77 million between 2023 and 2032.

### Status:

To date, rail safety enhancements at 50 at-grade rail-highway crossings have been completed. As a result, quiet zones have been established in the cities of Anaheim, Dana Point, Irvine, Orange, San Clemente, San Juan Capistrano, Santa Ana, and Tustin.

Station improvements completed during the EAP include parking expansion projects at the Fullerton Transportation Center, Tustin Station and Laguna Niguel/Mission Viejo Station, as well as safety repairs to the San Clemente Pier Station platform.

Since then, several station improvement projects have been completed: the San Clemente Pier Metrolink/ Amtrak Station lighting, the Laguna Niguel/Mission Viejo Metrolink Station Americans with Disabilities Act (ADA) ramps, the Orange Transportation Center Parking Structure, the Fullerton Transportation Center elevator upgrades project and stair replacement project, and detectable tile replacements at various stations.

One rail improvement project was completed during the Next 10 Plan time frame: The Anaheim Canyon Metrolink Station improvement project, which began construction in May 2021 and was completed in January 2023. The new Placentia Metrolink Station project is on hold pending a shared-use agreement between Metrolink and BNSF prior to advertisement and construction. There is no projected date for when this agreement will be completed at this time.

Completed rail corridor improvements include Control Point at 4th Street. Control Point Stadium, the San Clemente Beach Trail Audible Warning System, Laguna Niguel to San Juan Capistrano Passing Siding, Railroad ROW Slope Stabilization, and six Project Study Reports for potential separations grade along the Angeles-San Diego-San Los Luis (LOSSAN) Obispo Rail corridor. Street. Ball including: 17th Road. Grand Main Avenue, Street. Orangethorpe Avenue, and Santa Ana Boulevard.

Rail corridor improvements underway include: San Juan Creek Railroad Bridge Replacement, track stabilization and protection in San Clemente, Metrolink Preventive Maintenance Capitalized Operation, Metrolink

### **R. High Frequency Metrolink Service**

Rehabilitation/Renovation, and ongoing operation of Positive Train Control.

### Present Day:

Metrolink currently operating is 45 weekday trains. In October 2019, intracounty four trips operating between Laguna Niguel/ Mission Viejo and Fullerton were extended to Los Angeles, however the extended trips were temporarily suspended due to COVID-19. OCTA will continue to actively engage with Metrolink and other member agencies and monitor ridership levels and the corresponding financial impacts to M2.

### **Benefits:**

Project R allows for sustained operation and enhanced capacity of Metrolink trains serving Orange County, providing a viable alternative to singleoccupant vehicle travel, thereby reducing congestion on crowded roadways and freeways.

### **External Funding:**

State: STIP, Propositions 1A, 1B, and 116, and TIRCP totaling \$291.80 million.

Federal: CMAQ, the Surface Transportation Block Grant Program, and FTA Sections 5307, 5309, and 5337, totaling \$467.99 million.

Other Local: Local funding from the cities as well as other entities is programmed for \$86.96 million.

M1 also provided \$136.58 million.

### Risks:

Close monitoring of Metrolink operations is necessary to ensure sustainability through 2041. Metrolink ridership recovery has struggled to meet projections, thereby reducing farebox revenues. To exacerbate this shortfall. operating costs have increased. Metrolink is currently operating Orange County rail services approximately 85 percent at of pre-pandemic levels. Despite ridership continuing to improve quarter-overquarter. ridership is still below pre-pandemic levels. Without changes in service levels, ridership growth, and operations and rehabilitation costs or availability of external funds, the current service cannot be sustained beyond FY 2031-32. Staff has identified and is proposing to program TIRCP formula funds to help sustain Metrolink service. If this is approved in the coming months, this infusion of external funds is anticipated to extend Metrolink operations through FY 2037-38. OCTA will continue to actively engage with Metrolink and the other member agencies to monitor ridership levels and the financial impacts to M2.

Another impact to Metrolink in Orange County is the railroad track stabilization effort in the City of San Clemente; OCTA owns the railroad ROW in the affected area. In September 2021, a failing slope severely degraded the railroad track structure [Mile Post (MP) 206.8]. Emergency repair efforts were taken between late 2021 and early 2022. However, higher tidal events have continued to impact the stability of the track, leading to a suspension of rail service. On October 3, 2022, the Board adopted a resolution to authorize

### **R. High Frequency Metrolink Service**

OCTA to take all necessary actions to address the emergency need for railroad track stabilization. On April 17, 2023, track stabilization efforts were sufficiently completed to allow the passenger rail service to resume.

However, a hillside owned by the City of San Clemente at the Casa Romantica Cultural Center and Gardens (MP 204.6) failed and to incrementally move. continues Landslide debris continued to crumble down the slope and foul the tracks owned by OCTA, which again led to the suspension of all passenger rail services in the City of San Clemente south Orange County and on April 27, 2023. On June 26, 2023, the Board adopted a resolution to authorize OCTA to take all necessary actions to address the emergency need for railroad track protection. Construction on a temporary barrier wall at the bottom of the slope to protect the railroad track was completed on July 16, 2023. As a result, service through San Clemente resumed on July 17, 2023.

То OCTA date. has invested \$12 million of M2 funds along with \$16 million of State and Federal funds to ensure the safety of the railroad track. While emergency work has been completed and service has resumed, long-term solutions need to be developed to ensure the ability to provide rail service in this portion of the In partnership with County. kev stakeholders, a planning study is currently underway to identify and short- and medium-term evaluate solutions with the goal of protecting the rail line in place. A separate study will

follow to evaluate potential long-term solutions which may include relocation of the rail line. The lead agency for the long-term study has not been identified.

The Next 10 Plan is reviewed annually, which will provide OCTA the opportunity to update and adjust assumptions as needed.

### **Related Projects:**

Project S, Project T, and Project V.

### **Other Involved Agencies:**

BNSF, Caltrans, California Office of **Emergency Services, California Public** Utilities Commission (CPUC). California State Transportation Agency (CalSTA), Corridor Agencies, CTC, FTA, Los Angeles County Metropolitan Authority. Transportation Metrolink. RCTC. San Bernardino County Transportation Authority, and Ventura County Transportation Commission.

### **Assumptions:**

Funding and operating agreements with partner agencies will be successfully implemented.

- OCTA's Comprehensive Business Plan
- Capital Funding Program Report -Rail Project (August 2023)

### S. Transit Extensions to Metrolink

### **Description:**

Project S establishes a competitive program for local jurisdictions to broaden the reach of Metrolink to other Orange County cities, communities, and activity centers via transit, to connect passengers to their final destinations. With approximately 60 percent of Orange County's population and employment centers located within a four-mile radius of Metrolink stations, the emphasis of Project S is on expanding access to the core rail system and establishing connections to destinations that are not immediately adjacent to the Metrolink corridor, within the central core, north and south of Orange County. These connections may include a variety technologies of transit such as conventional bus or vanpool (Rubber Tire), bus rapid transit or high capacity rail transit systems (Fixed Guideways), as long as they can be fully integrated and provide seamless transition for the users.

### **Program Funding:**

Approximately \$444.79 million between 2023 and 2032 for fixed guideways in sales tax revenue.

### Status:

Fixed Guideway: Through a competitive process, one project (OC Streetcar) advanced beyond initial study. The OC Streetcar is under construction and will operate in the cities of Garden Grove and Santa Ana.

Rubber Tire: One call has been issued since 2012, providing approximately \$732,000 for four projects in the cities of Anaheim and Lake Forest. The City of Lake Forest has cancelled all three projects. The City of Anaheim project successfully completed its grant on June 30, 2020, and is being funded on a go-forward basis through a subsequent Project V grant. No future calls for rubber tire projects are anticipated.

### **Present Day:**

Maintaining and growing Metrolink ridership relies on convenient and seamless bus and rail connections. Currently, OCTA fixed bus service and company shuttles are the prime providers of transit connections. However, Uber/Lyft paid-ridesharing services have been a growing presence.

### **Benefits:**

Project S will provide expanded transit access to the centralized Metrolink system, thereby allowing Metrolink commuters to connect to other parts of the County without using an automobile.

### **External Funding:**

Fixed Guideways: External funds for two preliminary studies for the cities of Anaheim and Santa Ana were funded with \$3.12 million in federal FTA Section 5307 and city local funds. M1 also provided \$20.63 million for preliminary studies.

The Board has approved funding supporting the OC Streetcar project, including \$280.09 million in federal funds from federal American Rescue Plan, CMAQ, FTA Section 5307 and 5309, and New Starts funding, and \$175.43 million in state funds, totaling \$455.52 million.

### **S.** Transit Extensions to Metrolink

Rubber Tire: None. These projects are funded by M2 and local city matching funds.

### **Risks:**

Overall schedule, scope, and cost risks are high with this project due to the extensive project scope.

### **Related Projects:**

Project R (High Frequency Metrolink Service), Project T, and Project V.

### **Other Involved Agencies:**

CalSTA, Caltrans, CPUC, CTC, FTA, and local jurisdictions.

### **Assumptions:**

OC Streetcar: Cities of Garden Grove and Santa Ana will provide their required match for operations. Funding for a future call will be at the Board's discretion.

Rubber Tire: Future calls will be at the Board's discretion based on the level of interest from local jurisdictions but will likely be transitioned to Project V which provides for greater flexibility.

- M2 Eligibility Guidelines
- Project S Guidelines
- Federal 5307 and 5309 Funding Guidelines
- OCTA's Comprehensive Business
   Plan
- OC Streetcar Project Revised Funding Plan (April 2023)
- Capital Funding Program Report -Rail Project (August 2023)

### T. Convert Metrolink Stations to Regional Gateways that Connect Orange County with High-Speed Rail Systems

### **Description:**

Provide funding for local improvements to stations along the LOSSAN corridor in Orange County to facilitate connections to future high-speed rail systems, thereby ensuring Orange County's presence in the development and implementation of high-speed rail systems that will serve Orange County. One project, the Anaheim Regional Transportation Intermodal Center (ARTIC), moved forward to completion.

### Cost:

M2 contributed \$35.29 million of the \$225.53 million cost of the ARTIC project.

### Status:

As part of EAP efforts, OCTA held a competitive call in 2009 for eligible station cities for the development and implementation of station projects in preparation of future high-speed rail systems. The cities of Anaheim, Fullerton, Irvine, and Santa Ana were awarded funding for planning of major expansions of their Metrolink Stations. The Citv of Anaheim received environmental clearance for the ARTIC project in early 2012. The completed facility opened to rail and bus service on December 6, 2014.

On December 14, 2015, the Board amended the M2 Ordinance and Plan to officially close out Project T by considering the completion of ARTIC as fulfilling the intent of Project T, as the only Orange County station on the planned high-speed rail route. The remaining balance of M2 funds were then transferred to two projects in need: the Metrolink Service Expansion Program (part of Project R), and the Fare Stabilization Program for Seniors and Persons with Disabilities (part of Project U).

### Present Day:

In partnership with transportation agencies. corridor cities. and stakeholders. the California High-Speed Rail Authority in 2008 planned a high-speed rail system that was envisioned to extend as far north as Sacramento and as far south as San Diego with a connection in Anaheim. Work on the Central Valley segment from Bakersfield to Merced continues, however other areas of the system have been postponed.

### **Benefits:**

Early completion of Project T allowed for investment in Orange County's rail system to facilitate the planned ultimate integration of various high-speed rail systems within the County. The project relocated the prior rail station from leased land in the Los Angeles Angels of Anaheim parking lot, to its new permanent location as a multimodal station for all transit riders.

### **External Funding:**

Federal: CMAQ, Regional Surface Transportation Program, FTA Sections 5309 and 5337, FTA Bus Livability, and Highway Safety Improvement Program, totaling \$76.07 million.

State: STIP totaling \$29.22 million.

M1 also provided \$87.02 million of which \$32.50 million for ROW will be

### T. Convert Metrolink Stations to Regional Gateways that Connect Orange County with High-Speed Rail Systems

repaid plus interest by the City of Anaheim by 2025.

### **Risks**:

None – project completed.

### **Related Projects:**

California High-Speed Rail System.

### **Other Involved Agencies:**

California High-Speed Rail Authority, Caltrans, cities of Anaheim, Fullerton, Irvine, and Santa Ana, CTC, FTA, and Metrolink.

### **Assumptions:**

The California High-Speed Rail System will extend to the City of Anaheim as identified in their 2016 Business Plan.

- M2 Eligibility Guidelines
- Section 5309 and 5337 Funding Guidelines
- California High-Speed Rail 2016
   Business Plan
- December 2017 Project Status Report
- Capital Funding Program Report Rail Project (August 2023)

### U. Expand Mobility Choices for Seniors and Persons with Disabilities

### **Description:**

Project U provides funding for three programs to expand mobility choices for seniors and persons with disabilities.

The SMP, administered by OCTA, was first established in 2001. For the first ten years, this program was supported with Transit Development Act funds. The allocation of Project U funding ensures the continuation of dedicated resources to sustain this program.

The SNEMT Program was established by the County of Orange in 2003, utilizing Tobacco Settlement Revenue (TSR) to fund the program. Project U funding supplements existing TSR resources to expand the capacity of the program and increase the number of available SNEMT trips.

The Fare Stabilization Program ensures that fares for seniors and persons with disabilities continue to be discounted at the same percentage as 2006 levels.

### **Program Funding:**

Up to \$173.45 million will be provided between 2023 through 2032.

### Status:

SMP: This program offers a variety of senior transportation resources. Participating cities determine the services that best meet the needs of the seniors in their community. Examples of services include transportation for medical, nutrition, shopping, and social trips. As of June 2023, there are 32 cities participating in the program.

SNEMT: This program is administered by the County of Orange Office on Aging and is carried out by two transportation contractors. This program provides approximately 140,000 annual trips under Project U for non-emergency services such as trips to doctor and dental appointments, therapy, dialysis, and pharmacy visits.

As of June 2023. approximately \$48.70 million has supported 142.23 approximately million trips through the Fare Stabilization Program, \$34.50 million<sup>7</sup> provided nearly \$2.75 million trips through SMP, and \$36.90 million provided \$1.45 million trips through the SNEMT Program since the inception of M2.

Fare Stabilization: In December 2015, the Board approved an amendment to the M2 Ordinance and M2 Plan that backfilled a funding shortfall identified in this program with remaining Project T funds. Effective January 2016, an amendment to the M2 Ordinance this adjusted amount to 1.47 percent of net M2 revenues. With amendment, projected Fare the Stabilization revenues are expected to be solvent through the life of the M2 Program.

### Present Day:

Studies of senior mobility needs have identified seniors' preference for utilizing

<sup>&</sup>lt;sup>7</sup> Only includes disbursed funds. Only includes disbursed funds. On May 22, 2023, the Board determined the City of Cypress ineligible to receive net M2 revenues. Disbursements of net M2 revenues have been suspended until the City of Cypress achieves compliance and the Board reconsiders the matter at a future meeting.

# U. Expand Mobility Choices for Seniors and Persons with Disabilities

local, community-based transportation services rather than countywide or regional services.

The SMP allows participating cities to identify the specific mobility needs of the seniors in their communities and develop transportation programs to best meet those needs with available funding.

The SNEMT Program fills a gap in senior transportation services, as trips are often provided to seniors who do not qualify for OC ACCESS service, or to seniors whose advanced age or disposition make it difficult to use OC ACCESS service. Contracting with social service agencies to provide SNEMT services allows this program to provide enhanced service elements bevond the requirements of OC ACCESS. а paratransit service that complements OCTA's fixed-route bus service and is provided to comply with ADA.

### **Benefits:**

M2 funding of these programs, combined with OC ACCESS service and other senior transportation services funded with public and private resources, provide a menu of mobility options for Orange County seniors, allowing them to select the service that most appropriately meets their transportation need.

### **External Funding:**

Local jurisdictions contribute a 20 percent match to their SMP services. A variety of funding sources are used by cities for their SMP match requirement, including general fund, Community Development Block Grants, sponsorships, advertising revenue, and administrative in-kind resources. The County of Orange utilizes primarily TSR funds to meet their maintenance of effort requirement.

### **Risks**:

Local jurisdictions must meet eligibility requirements and provide matching funds for SMP.

### **Related Projects:**

Not Applicable.

### **Other Involved Agencies:**

Nearly all local jurisdictions. Participating SMP cities include: Aliso Viejo, Anaheim, Costa Mesa, Brea. Buena Park. Cypress, Dana Point, Fountain Valley, Fullerton, Garden Grove, Huntington Beach, Irvine, La Habra, Laguna Beach, Laguna Hills. Laguna Niguel, Laguna Woods, Lake Forest, Mission Viejo, Newport Beach, Orange, Placentia, Rancho Santa Margarita, San Clemente, San Juan Capistrano, Santa Ana, Seal Beach, Stanton, Tustin, Villa Park, Westminster, and Yorba Linda. The County Office Orange on Aging administers the SNEMT Program.

### **Assumptions:**

Project U is assumed to be funded on a pay-as-you-go basis.

- M2 Eligibility Guidelines
- Project U Funding and Policy Guidelines
- OCTA's Comprehensive Business
   Plan

### V. Community-Based Circulators

### **Description:**

Project V provides funding to local jurisdictions through a competitive process to develop local bus transit services, such as community-based circulators, shuttles, and bus trolleys that complement regional bus and rail services and meet local needs in areas not adequately served by regional transit. Projects need to meet performance criteria, connect to bus and rail services, and document financial viability to be considered for funding.

### **Program Funding:**

\$118.44 million between 2023 through 2032.

### Status:

Since M2 inception, the Board has approved \$52 million for 35 projects (Note: service expansions and/or extensions from the 2018 & 2020 calls are counted as separate projects) and ten planning studies through four calls.

Of the 35 projects awarded by OCTA, 16 are currently active, three have not yet initiated service (two projects are continuations of existing Project V grants with remaining funds and one project is anticipated to start in July 2023), 13 have been cancelled (primarily due to low ridership), and three have been completed.

Letters of interest in a future call were received by 18 local jurisdictions. Pending Board approval, a 2024 call is anticipated to be released in late 2023 or early 2024.

### **Present Day:**

Project V helps address the regularly expressed need for local

community-based transit service by Orange County communities.

### **Benefits:**

Community-based circulators can provide relief to arterials in high traffic areas, provide non-auto based mobility options that meet specific local needs, and convenient alternative that improves access to regular special events that attract large numbers of visitors (i.e., OC Fair).

### **External Funding:**

The local match requirement for both capital and any operating funds authorized by the Board is a minimum of ten percent.

### **Risks:**

Local jurisdictions must meet eligibility requirements to receive funding. Ability to performance maintain service and ridership by adapting to volatile changes in travel behavior and remote work trends will be key. Regional transit operator shortages and demand for capital investments in electric vehicle infrastructures may impact long-term financial viability of existing services and ability to fund additional new services.

### **Related Projects:**

Project S (some Project S and V routes could serve dual purposes).

### **Other Involved Agencies:**

Participating local jurisdictions.

### **Assumptions:**

Project V is assumed to be funded on a pay-as-you-go basis.

### V. Community-Based Circulators

- M2 Eligibility Guidelines
- Comprehensive Transportation Funding Program Guidelines
- OCTA's Comprehensive Business
   Plan

### W. Safe Transit Stops

### **Description:**

Project W provides funding for passenger amenities at the 100 busiest transit stops across Orange County. The intent is to assist bus riders in the ease of transfer between bus lines and provide passenger amenities.

### **Program Funding:**

\$9.42 million between 2023 through 2032.

### Status:

Since inception, the Board has approved over \$3.1 million for 122 stop improvements through three calls. To date, 56 stops have been completed, 56 stop improvements are either planned or underway, and ten improvements have been cancelled by the awarded agency. A future call will be evaluated based on local jurisdiction interest and cash flow analysis.

### **Present Day:**

High volume stops are eligible for funding, which provides needed passenger amenities commensurate with the volume of riders.

### **Benefits:**

Eligible improvements in locations where such amenities do not exist to enhance the customer experience. Improvements include enhancements such as sun/rain protection, passenger seating, improved lighting, etc.

### **External Funding:**

Minimal local match provided for design requests; the rest is 100 percent M2 funded up to the Project W funding caps. If over the cap, then additional local agency funds are required.

### **Risks**:

Local jurisdictions are responsible for amenities at bus stops. Depending on the amenities selected, long-term maintenance and costs could be required. Local jurisdictions must meet eligibility requirements and timely use of funds provisions to receive M2 funding.

### **Related Projects:**

Not Applicable.

### **Other Involved Agencies:**

Local jurisdictions with a top 100 busiest stop are eligible to receive these funds.

### **Assumptions:**

Project W is assumed to be funded on a pay-as-you-go basis.

- M2 Eligibility Guidelines
- Project W Guidelines
- OCTA's Comprehensive Business
   Plan

This page intentionally left blank

# 2023 UPDATE NELIVERY PLAN

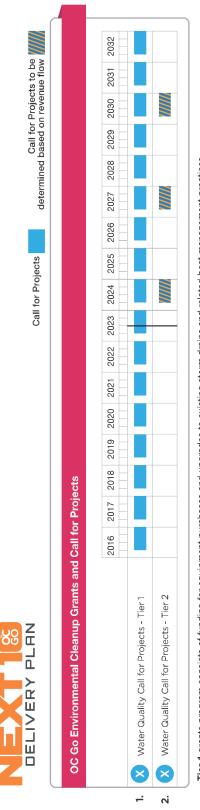
# **Environmental Cleanup Program**



This page intentionally left blank

Exhibit 2.4. OC Go Environmental Cleanup Grants and Calls

2023 UPDATE



Tier 1 grants program consists of funding for equipment purchases and upgrades to existing storm drains and related best management practices. Tier 2 grants program consists of funding for regional, potentially multi-jurisdictional, capital-intensive projects. This page intentionally left blank

### 2.4. Environmental Cleanup Program



### Overview:

The ECP (Project X) allocates approximately \$296 million toward improving overall water quality in Orange from transportation-related Countv pollution. Project X was approved by Orange County voters under the M2 half-cent sales tax for transportation improvements in 2006.

To adhere to the promise of M2, the Next 10 Plan includes the following framework for Project X:

- Provide supplemental funds (not supplant) for existing transportation-related water quality programs.
- Allocate funds on a competitive basis to improve water quality standards in Orange County.
- Reduce transportation-generated pollutants along Orange County's streets, roads, and freeways.
- Implement best management practices to improve runoff from streets, roads, and freeways.

Additionally, as part of the overall M2 Plan, all M2 capital projects (freeway, street, and transit) must include water quality mitigation as part of their respective project scope and cost. Therefore, this source of funding is not eligible for environmental mitigation efforts.

### Next 10 Plan Deliverables:

The Next 10 Plan for Project X recommends two major initiatives through 2032 consistent with the above framework:

- 1. Protect Orange County beaches by removing trash from entering waterways and inlets that ultimately lead to the ocean.
- 2. Work with the ECAC to develop the next tiers of water quality funding programs to prevent the flow of trash, pollutants, and waterways debris into from transportation facilities. In addition, focus on improving water quality on a regional scale that encourages partnerships among the local agencies as part of Project X.

### X. Environmental Cleanup Program

### **Description:**

Project X implements streetand highway-related water quality improvement programs and projects that assist Orange County cities. the County of Orange and special districts in meeting federal Clean Water Act standards for urban runoff. Project X is intended to augment, not replace existing transportation-related water quality expenditures and to emphasize high-impact capital improvements over local operations and maintenance costs.

In May 2010, the Board approved a two--tiered approach to fund Project X. The Tier 1 grant program is designed to mitigate the more visible forms of pollutants, such as litter and debris that collect on roadways and in storm drains. Tier 1 consists of funding equipment purchases and upgrades to existing catch basins and related best management practices, such as screens and other low-flow diversion devices.

The Tier 2 grant program consists of funding regional, potentially multi-jurisdictional, and capital-intensive projects. Examples include constructed wetlands, detention/infiltration basins, and bioswales which mitigate pollutants such as heavy metals, organic chemicals, and sediment and nutrients.

### **Program Funding:**

\$87.44 million between 2023 and 2032.

### Status:

To date, the Board has awarded over \$33.18 million to fund 212 Tier 1 projects across the County through 12 rounds of funding since M2 inception. The 13th call early 2023 was released in for approximately \$3 million and recommendations programming are

anticipated in August 2023. The Board has also awarded approximately \$27.89 million for 22 Tier 2 projects in 12 cities and the County of Orange.

The 2023 Next 10 Plan will continue to commit to annual Tier 1 calls. A Tier 2 Call is anticipated to be released in early 2024, pending Board approval. The timing for future Tier 2 calls beyond 2024 will be evaluated based on local jurisdiction interest and cash flow analysis.

### **Present Day:**

Staff estimates that nearly 60 million gallons (approximately 138 football fields at one-foot deep) of trash have been captured as a result of the installation of Tier 1 devices since the inception of the Tier 1 Program in 2011. As the equipment is in service over time, the volume of trash captured is expected to increase. The funded Tier 2 projects, once fully operational, have the potential to recharge 157 million gallons of groundwater annually.

### **Benefits:**

Improvements funded through this program will improve overall water quality in Orange County. Funds allocated on a countywide competitive basis will assist agencies in meeting federal Clean Water Act requirements for controlling transportation-generated pollution.

### **External Funding:**

Local jurisdictions are required to provide a 20 percent (Tier 1) and 50 percent (Tier 2) minimum local cash match. Tier 2 matching funds may be reduced, depending on project readiness and operations and maintenance, above the ten-year minimum requirement.

### X. Environmental Cleanup Program

### **Risks:**

Local jurisdictions must meet eligibility requirements and timely-use-of-funds provisions to M2 receive funding.

### **Related Projects:**

Not Applicable.

### **Other Involved Agencies:**

All local jurisdictions (cities and County of Orange). Third parties such as environmental organizations, homeowner's associations, non-profit groups, and water and wastewater public entities cannot be a lead agency applicant; however, they could jointly apply with an eligible applicant.

### **Assumptions:**

Funds will be allocated on a countywide competitive basis to assist agencies with improving water quality related to transportation pollution.

- M2 Eligibility Guidelines
- Comprehensive Transportation Funding Program Guidelines
- Tier 2 Grant Program Planning Study
- OCTA's Comprehensive Business
   Plan

This page intentionally left blank



# Appendix



This page intentionally left blank

### 3.1. Next 10 Plan Funding Assumptions



To determine the status of the M2 Program, staff reviewed and updated cash flows for the Next 10 Plan for each of the program elements to test whether commitments provided to the voters as part of the M2 approval in November 2006 remain achievable. The revenue assumptions are based on the 2023 M2 revenue forecast of \$14.8 billion using the latest M2 revenue forecast methodology approved by the Board. The Next 10 Plan also assumes approved TIFIA proceeds, Full Funding Grant Agreement, and net excess 91 Express Lanes revenues for eligible projects. Revenues and expenses were merged into a high-level cash flow model. Bonding assumptions were reviewed to determine the need to address projected negative ending balances by year (compared to a pay-as-you-go scenario) and are constrained to minimum debt coverage ratios.

#### **Freeway Program**

Revenues for the M2 Freeway Program assumed a proportional share (43 percent) of net M2 revenue. From inception to 2032, the Freeway Program would receive approximately \$3.58 billion in M2 revenue, \$495.44 million in prior bond proceeds, and \$1.71 billion in state/federal grants, \$89 million in committed TIFIA proceeds, \$486.54 million in net excess 91 Express Lanes revenue for eligible projects, \$33.69 million in interest, and \$20 million transferred in from M1 for a total of \$6.43 billion in total revenue. Costs for the same period total \$5.56 billion (including debt service payments against prior bonding).

For the 2023 Next 10 Plan update, forecasted revenues and costs through 2041 were also tested for the complete M2 Freeway Program to ensure it could be delivered consistent with commitments. For projects currently in environmental or final design, project schedules and costs were based on data provided by OCTA's Project Controls Department. For projects that have not yet entered the environmental phase, conceptual estimates were prepared based on a scoring of congestion relief, project readiness, and cost escalation risks (associated with project delays). There are no anticipated bond issuances looking out to 2041. As always, bonding is constrained to legal debt coverage ratios, and a Plan of Finance is brought separately to the Board for approval as needed with refined bond assumptions.

Prior to FY 2022-23, 13 of the 30 freeway projects have been completed, as listed in Exhibit 3.1.1.

Completed M2 Freeway Projects		Construction Complete	Cost*
1. Project A	I-5 between SR-55 and SR-57	2021	\$38.9
2. Project C, D	I-5 between Avenida Pico and Avenida Vista Hermosa/Avenida Pico Interchange	2018	\$83.6
3. Project C	I-5 between Avenida Vista Hermosa and PCH	2017	\$75.3

Exhibit 3.1.1. Completed M2 Freeway Projects

### 3.1. Next 10 Plan Funding Assumptions



Completed M2 F	Freeway Projects	Construction Complete	Cost*
4. Project C	I-5 between PCH and San Juan Creek Road	2018	\$74.3
5. Project D	I-5, Ortega Highway Interchange	2016	\$79.8
6. Project E	SR-22 Access Improvements at Euclid Street, Brookhurst Street, and Harbor Boulevard	2008	M1\$'s
7. Project G	SR-57 Northbound from Katella Avenue to Lincoln Avenue	2015	\$38.0
8. Project G	SR-57 Northbound from Orangethorpe Avenue to Yorba Linda Boulevard	2014	\$52.3
9. Project G	SR-57 Northbound from Yorba Linda Boulevard to Lambert Road	2014	\$54.1
10. Project H	SR-91 Westbound from I-5 to SR-57	2016	\$59.2
11. Project I	SR-91 Westbound from Tustin Avenue Interchange to SR-55	2016	\$42.5
12. Project J	SR-91 between SR-55 to SR-241	2013	\$79.7
13. Project J	SR-91 Eastbound from SR-241 to SR-71	2011	\$57.8
* 0 ( in millions	Completed M2 F	reeway Projects To	otal \$735.5

\* Cost in millions

#### Streets and Roads

The M2 Streets and Roads Program consists of Project O (RCP), Project P (RTSSP), and Project Q (LFS). Combined M2 revenues for these programs assume a proportional share (32 percent) of net M2 revenue. From inception to 2032, the Streets and Roads Program would receive approximately \$2.67 billion in M2 revenue, \$42.93 million in interest, \$121.62 million in prior bond proceeds, and \$625.78 million in M1 and state/federal grants (primarily for the OC Bridges Program), for a total of \$3.46 billion in total revenue. This includes \$6.69 million in SB 1 and \$10.20 million in Solutions for Congested Corridors Program funding leveraged for Project P. Costs for the same period would total approximately \$3.31 billion (including debt service payments against prior bonding).

Part of Project O includes the OC Bridges Program, which funded seven over- or underpass grade separations that eliminated car and train conflicts along the BNSF railway in northern Orange County. These grade separations, listed in Exhibit 3.1.2, increased safety for everyone traveling through the intersections and eliminated delays caused by trains.

	Bridges – Grade Separation Projects	Construction Complete	Cost*
1. Project O	Kraemer Boulevard (Anaheim/Placentia)	2014	\$63.8

Exhibit 3.1.2. Completed OC Bridges – Grade Separation Projects

### 3.1. Next 10 Plan Funding Assumptions



Completed OC	Construction Complete	Cost*	
2. Project O	Placentia Avenue (Fullerton/Placentia)	2014	\$64.5
3. Project O	Orangethorpe Avenue (Anaheim/Placentia)	2016	\$105.9
4. Project O	Tustin Avenue/Rose Drive (Anaheim/Placentia)	2016	\$96.7
5. Project O	Lakeview Avenue (Anaheim/Placentia)	2017	\$110.7
6. Project O	Raymond Avenue (Fullerton)	2018	\$126.2
7. Project O	State College Boulevard (Fullerton)	2018	\$99.6
Completed OC Bridges – Grade Separation Projects Total \$667.4			

#### **Transit Program**

The M2 Transit Program consists of Project R (High Frequency Metrolink Service), Project S (Transit Extensions to Metrolink), Project T (Metrolink Gateways), Project U (Seniors/Disabled Persons Mobility Programs), Project V (Community-Based Transit/Circulators), and Project W (Safe Transit Stops). Revenues for the M2 Transit Program assume a proportional share (approximately 25 percent) of net M2 revenue. From inception to 2032, the Transit Program would receive approximately \$2.08 billion in M2 revenue, \$51.68 million in prior bond proceeds, \$589.24 million in external revenue, \$45.65 million transferred from M1, and \$18.24 million in interest for a total of \$2.79 billion. The cash flow includes \$158.36 million in Federal New Starts funding, \$164.36 million in federal CMAQ, \$13.60 million in federal FTA 5307, and \$175.43 million in State Cap-and-Trade for the OC Streetcar project. Expenses for this same time period total \$2.15 billion (including debt service payments against prior bonding). The unprogrammed balance for Project S allows for the option of an additional future transit connection project.

#### **Environmental Cleanup Program**

The M2 ECP consists of Project X (Cleanup Highway and Street Runoff that Pollutes Beaches). Revenues for the M2 ECP assume two percent of gross annual M2 sales tax revenue. From inception to 2032, the ECP would receive approximately \$172.76 million in M2 revenue. Expenses for this same time period total \$133.88 million.

## 3.2. Common Abbreviations



Americans with Disabilities Act	ADA
Anaheim Regional Transportation Intermodal Center	ARTIC
BNSF Railway Company	BNSF
Board of Directors	Board
California Department of Fish and Wildlife	CDFW
California Department of Transportation	Caltrans
California Highway Patrol	CHP
California Public Utilities Commission	CPUC
	CalSTA
California State Transportation Agency	CTC
California Transportation Commission	Call
Call for Projects	CMAQ
Congestion Mitigation and Air Quality	
Conservation Properties	Preserves
Coronavirus	COVID-19
Early Action Plan	EAP
Eastbound Corridor Operations Project	ECOP
Environmental Cleanup Allocation Committee	ECAC
Environmental Cleanup Program	ECP
Environmental Impact Report	EIR
Environmental Impact Statement	EIS
Environmental Mitigation Program	EMP
Federal Highways Administration	FHWA
Federal Transit Administration	FTA
Fire Management Plan	FMP
Fiscal Year	FY
Freeway Service Patrol	FSP
High-Occupancy Vehicle	HOV
Infrastructure Construction Cost Pressure Index	ICCPI
Interstate 405	I-405
Interstate 5	I-5
Interstate 605	I-605
Local Fair Share	LFS
Los Angeles-San Diego-San Luis Obispo	LOSSAN
Master Plan of Arterial Highways	MPAH
Measure M	M1
Measure M2 or Renewed Measure M	M2
Natural Community Conservation Plan/Habitat Conservation Plan	Conservation Plan
Next 10 Delivery Plan	Next 10 Plan
Orange County Business Council	OCBC
Orange County Transportation Authority	OCTA
Ordinance No. 3	M2 Ordinance
Pacific Coast Highway	PCH
Regional Capacity Program	RCP
Regional Traffic Signal Synchronization Program	RTSSP

## 3.2. Common Abbreviations



Resource Management Plan	RMP
Right-of-Way	ROW
Riverside County Transportation Commission	RCTC
Senate Bill 1	SB 1
Senior Mobility Program	SMP
Senior Non-Emergency Medical Transportation	SNEMT
Service Authority for Freeway Emergencies	SAFE
State Highway Account	SHA
State Route 22	SR-22
State Route 241	SR-241
State Route 55	SR-55
State Route 57	SR-57
State Route 71	SR-71
State Route 73	SR-73
State Route 74	SR-74
State Route 91	SR-91
State Transportation Improvement Program	STIP
State Water Resources Control Board	SWRCB
Tobacco Settlement Revenue	TSR
Transportation Infrastructure Finance and Innovation Act	TIFIA
Transportation Investment Plan	Plan
United States Army Corps of Engineers	USACE
United States Fish and Wildlife Service	USFWS
Year of Expenditure	YOE



Significant progress and accomplishments have been made to Measure M2 (M2) since 2007. The 2023 update of the Next 10 Delivery Plan (Next 10 Plan) confirms that M2 can be delivered consistent with the commitment to voters. To outline a near-term work plan to promote effectiveness and efficiency, ten deliverables on program and project delivery have been defined during the ten-year period from fiscal year (FY) 2022-23 through FY 2031-32, equating to approximately \$5.6 billion invested to improve the local transportation system.

#### **Freeways**

#### 1. Deliver 13 freeway improvement projects through construction (Projects A-M).

#### Status:

The M2 Freeway Program is currently made up of 30 projects/project segments of which 13 have been completed to date. Deliverable 1 includes 13 projects to be delivered through construction as reflected in the table below.

In Co	onstruction		Construction Complete	Cost*
1. P	Project C, D	Interstate 5 (I-5) between State Route 73 (SR-73) and Oso Parkway/Avery Parkway Interchange	2024	\$229.4
2. P	Project C, D	I-5 between Oso Parkway and Alicia Parkway/ La Paz Road Interchange	2024	\$227.0
3. P	Project C	I-5 between Alicia Parkway and El Toro Road	2024	\$203.5
P	Project C, D	I-5 between SR-73 and El Toro Road Landscaping	2027	\$12.4
4. P	Project F	State Route 55 (SR-55) between Interstate 405 (I-405) and I-5	2027	\$505.7
5. P	Project K	I-405 between SR-73 and Interstate 605 (I-605)	2024	\$1,620.0
			Subtotal	\$2,798.0
In De	esign		Construction Complete	Cost*
6. P	Project B	I-5 between I-405 and Yale Avenue	2029	\$230.5
7. P	Project B	I-5 between Yale Avenue and SR-55	2029	\$200.4
8. P	Project F	SR-55 between I-5 and State Route 91 (SR- 91)	2029	\$131.3
9. P	Project G	State Route 57 (SR-57) Northbound from Orangewood Avenue to Katella Avenue	2028	\$71.8

In Design		Construction Complete	Cost*
10. Project I	SR-91 between La Palma Avenue and SR-55	5 2030	\$208.4
11.Project I	SR-91 between Acacia Street and La Palma Avenue	2029	\$116.2
12. Project M	I-605 Katella Avenue Interchange	2026	\$29.0
		Subtotal	\$1,113.9
	De	eliverable 1 Total	\$3,911.9

\*Cost in millions

#### 2. Prepare remaining freeway improvement projects for delivery (Projects A-M).

**Status:** The four remaining projects (of the 30 total) are environmentally cleared or on track to be cleared by 2032, making them shelf-ready for future advancement; The table below reflects the projects along with environmental clearance schedule and estimated cost. The 2023 update captures additional phases for two projects.

- Orange County Transportation Authority (OCTA) is proposing to include the final design phase of the SR-57 Northbound from Lambert Road to Orange/Los Angeles County Line project in the 2024 State Transportation Improvement Program (STIP). The Board approved the finalization and submittal of the 2024 STIP on October 9, 2023. The California Transportation Commission is anticipated to adopt the program in March 2024.
- OCTA is coordinating with the Riverside County Transportation Commission (RCTC) to advance the SR-91 between State Route 241 (SR-241) and State Route 71 (SR-71) project through construction within the Next 10 Plan time frame. M2 is only responsible for the Orange County portion of this project.

The completion of the SR-91 between SR-241 and SR-71 project in addition to the 13 projects in Deliverable 1 would bring the total number of completed projects to 27 by 2030, which equates to approximately 90 percent of the M2 Freeway Program.

Remaining Projects		Environmentally Clear/ Shelf-Ready	Cost	
1.	Project D	I-5 El Toro Road Interchange	2026	\$120.5 <sup>1</sup>
2.	Project G	SR-57 Northbound from Lambert Road to Orange/Los Angeles County Line	2028	\$218.6 <sup>1</sup>

<sup>&</sup>lt;sup>1</sup> These cost estimates are preliminary and will be updated once the project alternative is selected at the completion of environmental clearance.

Re	maining Pro	pjects	Environmentally Clear/ Shelf-Ready	Cost
3.	Project J	SR-91 between State Route 241 and Orange/Riverside County Line	2025	\$150.0 <sup>1,2</sup>
4.	Project L	I-405 between I-5 and SR-55	2018	\$269.6
	Remaining M2 Freeway Projects Total \$758.7 <sup>3</sup>			\$758.7 <sup>3</sup>

\*Cost in millions

#### Streets and Roads

3. Provide annual competitive funding opportunities for local jurisdictions to address bottlenecks and gaps in the street system (Project O), synchronize signals (Project P) and continue flexible funding to local jurisdictions to support pavement rehabilitation or other transportation needs as appropriate (Project Q).

**Status:** As of June 2023, OCTA has awarded approximately \$525 million in competitive funding through the Regional Capacity Program (Project O) and Regional Traffic Signal Synchronization Program (Project P) through annual competitive calls for projects (call). Additionally, \$660.19 million<sup>4</sup> in Local Fair Share (Project Q) funds have been distributed to local jurisdictions.

#### <u>Transit</u>

## 4. Maintain Metrolink service and complete one rail station improvement (Project R).

**Status:** Project R provides funding for Metrolink operations and aims to increase rail services within the County and provide additional Metrolink service north of the City of Fullerton to the Los Angeles County Line. The program also provides for track improvements, the addition of trains and parking capacity, upgraded stations, and safety enhancements to allow cities to establish quiet zones along the tracks.

Close monitoring of Metrolink operations is necessary to ensure sustainability through 2041. The three lines serving Orange County currently operate 45 weekday trains,

<sup>&</sup>lt;sup>2</sup> Project schedule and cost assumptions subject to change and are contingent on the outcome of the environmental review process, available of funding, and coordination with RCTC.

<sup>&</sup>lt;sup>3</sup> The total will be revised once the three remaining projects (projects D, G, and J) have a selected project alternative and complete environmental clearance.

<sup>&</sup>lt;sup>4</sup> Only includes disbursed funds. On May 22, 2023, the Board determined the City of Cypress ineligible to receive net M2 revenues. Disbursements of net M2 revenues have been suspended until the City of Cypress achieves compliance and the Board reconsiders the matter in a future meeting.

a 17 percent reduction from the 54 weekday trains operated prior to the coronavirus. Metrolink ridership recovery continues to struggle, which impacts farebox revenues and cost recovery. To exacerbate this shortfall, operating costs have also increased. Without changes in service levels, ridership growth, and operations and rehabilitation costs or availability of external funds, the current service cannot be sustained beyond FY 2031-32. Staff has identified and is proposing to program Transit and Intercity Rail Capital Program formula funds to help sustain Metrolink service. If this is approved in the coming months, this infusion of external funds is anticipated to extend Metrolink operations through FY 2037-38. OCTA will continue to actively engage with Metrolink and the other member agencies to monitor ridership levels and the financial impacts to M2.

Railroad track stabilization efforts in south Orange County have become a major focus area given its importance to continued operation of Metrolink in Orange County. To date, OCTA has invested \$12 million of M2 funds along with \$16 million of State and Federal funds to ensure the safety of the railroad track. While emergency work has been completed and service has resumed, long-term solutions need to be developed to ensure the ability to provide rail service in this portion of the County. In partnership with key stakeholders, a planning study is currently underway to identify and evaluate short- and medium-term solutions with the goal of protecting the rail line in place. A separate study will follow to evaluate potential long-term solutions which may include relocation of the rail line. The lead agency for the long-term study has not been identified. The Next 10 Plan is reviewed annually, which will provide OCTA the opportunity to update and adjust assumptions as needed.

A rail station improvement project identified to be completed in the Next 10 Plan time frame is the Anaheim Canyon Metrolink Station Improvements Project. The project began construction in May 2021, and was completed in January 2023. Additionally, OCTA remains committed to delivering the Placentia Metrolink Station Project and will include project scope, schedule, and budget as they become available in future Next 10 Plan updates.

5. Complete construction, secure vehicles, begin operating the OC Streetcar, and work with local jurisdictions to consider recommendations from planning studies to guide development of future high-quality transit connections (Project S).

**Status:** The 4.15-mile OC Streetcar will serve the Santa Ana Regional Transportation Center through Downtown Santa Ana and the Civic Center to Harbor Boulevard in the City of Garden Grove. Activities underway include construction of the tracks, installation of rail and overhead poles, communication with third parties on utility relocation, continued coordination with the Federal Transit Administration, and continued construction of the maintenance and storage facility (MSF). All eight cars are in the final stages of manufacturing, with Car 1 successfully completing its final walkthrough and

pre-shipment inspection for testing at the MSF. Construction is anticipated to be complete to begin revenue operations in late 2024/early 2025.

# 6. Support expanded mobility choices for seniors and persons with disabilities (Project U).

**Status:** Project U is comprised of three programs: the Senior Mobility Program (SMP), the Senior Non-Emergency Medical Transportation (SNEMT) Program, and the Fare Stabilization Program. Since inception, approximately \$120.1 million<sup>5</sup> has been provided to these three programs. The SMP provides funding to participating cities to design and implement transit service that best fits the needs of seniors (60 and above) in their communities. The SNEMT Program provides funding to the County of Orange Office on Aging for senior (60 and above) transportation to and from medical appointments, dentists, therapies, exercise programs, testing, and other health-related trips at a low cost to the rider than would otherwise be available. The Fare Stabilization Program provides stable discounted fares for seniors and persons with disabilities by lowering the cost of riding transit.

# 7. Work with local jurisdictions to maintain successful community circulator projects and potentially provide grant opportunities for expanded or new local transit services (Project V).

**Status:** Since inception, OCTA has approved 35 projects and ten planning studies totaling approximately \$52 million through four calls. OCTA receives ridership reports from local agencies on a regular basis to monitor the success of awarded services against performance measures adopted by the Board of Directors (Board). As of June 2023, 16 projects are active, 13 have been cancelled (primarily due to low ridership), three have yet not initiated service (two projects are continuations of existing Project V grants with remaining funds and one project is anticipated to start in July 2023), and three have been completed. Staff continues to work with local jurisdictions through letters of interest requests, workshops, Comprehensive Transportation Funding Program Guidelines revisions, calls, and cooperative agreement amendments to fine-tune this program and facilitate successful project implementation.

## 8. Continue to improve the top 100 busiest transit stops to enhance the customer experience (Project W).

**Status:** Through three calls, the Board has approved \$3.1 million to improve 122 city-initiated improvement projects at the busiest OCTA transit stops. The program is designed to ease transfers between bus lines and provide passenger amenities such as

<sup>&</sup>lt;sup>5</sup> Only includes disbursed funds. On May 22, 2023, the Board determined the City of Cypress ineligible to receive net M2 revenues. Disbursements of net M2 revenues have been suspended until the City of Cypress achieves compliance and the Board reconsiders the matter in a future meeting.

installation of bus benches or seating, shelters, improved lighting, and other passenger-related amenities. As of June 2023, 56 improvements have been completed, 56 improvements are in various stages of implementation, and ten improvements have been cancelled by the awarded agency.

#### **Environmental**

9. Ensure the ongoing preservation of purchased open space, which provides comprehensive mitigation of the environmental impacts of freeway improvements and higher-value environmental benefits in exchange for streamlined project approvals (projects A-M).

**Status:** The M2 freeway Environmental Mitigation Program (EMP) includes seven conservation properties totaling more than 1,300 acres and 12 restoration projects covering nearly 350 acres. In 2017, OCTA received biological resource permits after completing a state and federal Natural Community Conservation Plan/Habitat Conservation Plan (Conservation Plan) for the EMP, allowing streamlined project approvals for the M2 freeway improvement projects. The Conservation Plan also includes a streamlined process for coordination of streambed alteration agreements. In 2018, OCTA secured programmatic permits and assurances for federal and state clean water permitting requirements. Receipt of these permits represents the culmination of years of collaboration and support by the Board, environmental community, and regulatory agencies.

OCTA makes annual endowment deposits of approximately \$2.9 million. As of June 30, 2023, the endowment balance was \$23,688,239. While the performance of the endowment fund will affect the time frame for full funding, current projections indicate that OCTA is on track to meet the target of \$46.2 million in FY 2027-28.

10. Work with the Environmental Cleanup Allocation Committee to develop the next tiers of water quality programs to prevent the flow of trash, pollutants, and debris into waterways from transportation facilities. In addition, focus on improving water quality on a regional scale that encourages partnerships among the local agencies as part of the Environmental Cleanup Program (Project X).

**Status:** In May 2010, the Board approved a two-tier approach to funding Project X. Tier 1 consists of funding equipment purchases and upgrades to existing catch basins and related best management practices, such as screens and other low-flow diversion devices. Tier 2 consists of funding regional, potentially multi-jurisdictional, and capital-intensive projects. Since inception, the Board has approved \$33.2 million in funding for 212 Tier 1 projects through 13 calls and \$27.9 million for 22 Tier 2 projects through two calls.





# Overview



- Purpose
- Accomplishments
- Financial Outlook
- Deliverables
- Risks
- Next Steps



# **M2 Delivery Plans**



## • Purpose:

- Validate OCTA's ability to deliver M2
- Outline near-term workplan
- Establish common understanding among stakeholders
- Set baseline upon which future changes are measured
- Provide basis for preparation of OCTA's annual budgets for capital projects
- Principles:
  - Confirm promised plan can be delivered
  - Ensure financial sustainability
  - Implement projects and programs expeditiously




# M2 Accomplishments to Date



- Freeways
  - ✓ 13 projects completed
  - 738,000 motorist assists/lane clearances
  - Endowment to protect mitigation properties
- Streets and Roads
  - ✓ 161 street capacity improvement projects
  - ✓ 128 signal synchronization projects
  - \$660 million in flexible funding distributed

## • Transit

- Station, track, and grade crossing improvements
- Expanded Metrolink service
- ✓ OC Streetcar underway
- \$120 million for expanded mobility choices for of seniors and persons with disabilities
- 22 community-based circulators
- ✓ 112 bus stop enhancements
- Environmental Cleanup
  - ✓ 217 water quality projects
  - $\checkmark\,$  60 million gallons of trash collected



# **Updated Financial Framework**



- Revenue:
  - \$14.8 billion of M2 funds
  - \$3.7 billion of external funds
- Investment of \$5.6 billion into local transportation system over ten years
- Conservative debt service coverage ratios
- No additional bond issuances



## ENVIRONMENTAL

A total of 5% of OC Go Freeway Program funds is allocated to the Freeway Environmental Mitigation Program

A total of 2% of the overall OC Go Program funds is allocated to the Environmental Cleanup Program

# Next 10 Delivery Plan Investments



2023 Updated Next 10 Delivery Plan Measure M2 Investments



# Next 10 Delivery Plan Deliverables Summary

## Freeways

- Deliver 14 freeway projects
- Continue annual endowment deposits
- Streets and Roads
  - Return 18 percent to local agencies for transportation needs
  - Provide annual grants to address street bottlenecks and gaps
  - Fund ongoing coordination of 2,200 traffic signals

Transit

- Continue operation of Metrolink and fund station improvements
- Complete OC Streetcar construction and begin operations
- Offer enhanced mobility options for seniors and persons with disabilities
- Continue to support local transit circulators
- Continue to improve the top 100 busiest transit stops

Environmental Cleanup


• Provide ongoing grants for water cleanup





# **Potential Risks**

- Funding
  - Economic fluctuations
  - Changing external funding policy priorities
  - Metrolink operations
- Regulatory
  - New environmental requirements
  - Project approvals
- Climate
  - Rail infrastructure





# 2023 Update – Key Takeaways

- M2 plan deliverable as promised
- Continued investments to all modes
- M2 revenue forecast still exceeds pre-pandemic level
- Anticipated tempering of inflationary environment in the near term
- Need a sustainable Metrolink plan









- Distribute the updated Next 10 Delivery Plan to local jurisdictions and stakeholders
- Work with transportation partners on delivery of the Next 10 Delivery Plan
- Monitor the risks and return to the Board of Directors with updates as appropriate

