


Natural Community Conservation Plan/Habitat Conservation Plan and Draft Environmental Impact Report/Environmental Statement






Measure M2 Environmental Mitigation Program

- Measure M2 is a half-cent sales tax measure passed by Orange County voters in November 2006 for transportation improvement projects
- Allocates funds to acquire open space properties and contributes to habitat restoration projects
- Helps streamline approval process for 13 M2 freeway improvement projects



45URE





- Conservation Plan* and DraftEnvironmental ImpactReport/Statement:
 - Assess potential environmental impacts
 - Protect natural habitat and valuable animal and plant species in Orange County
- 90-day public comment period (Nov 7 – Feb 6)

*NCCP/HCP or Conservation Plan: Natural Community Conservation Plan/Habitat Conservation Plan

Conservation Plan Advantages

- Certainty in Endangered Species Act permitting
- Upfront agreements on impacts and mitigation
- Regional perspective on habitat conservation
- Long-term management and monitoring of habitat quality
- Biological permits for all M2 freeway projects





What's in the Conservation Plan

- 13 projects, 13 species, and Preserve activities (e.g., road maintenance, restoration, etc.)
- Conservation targets, biological goals, and objectives based on freeway project impacts
- Conservation strategy designed to complement other conservation lands within the County



What's in the Conservation Plan

- Acquired Preserves/funded restoration projects
- Preserve management and monitoring
- Plan implementation, permit assurances, and funding



Conservation Strategy



Primary components include:

- Preserve acquisitions
- Restoration projects
- Avoiding and minimizing environmental impacts
- Addressing streambed impacts




Hayashi

Brea

296 acres

Carbon Canyon Rd. north of Olinda Dr.





Ferber Ranch

Trabuco 399 Canyon acres

Trabuco Oaks Dr./Rose Canyon Rd.







O'Neill Oaks Trabuco 119 Canyon acres

Trabuco Canyon Rd., west of Live Oak Canyon Rd.





Saddle Creek South

Trabuco Canyon acres

84

Live Oak Canyon Road, east of Santiago Canyon Road







Hafen

Trabuco 48 Canyon acres

Easterly of Live Oak Canyon Road





MacPherson

Silverado-204Silverado Canyon Rd./LaddModjeskaacresCanyon Rd.





Chino Hills State Park 19.5 acres

North Coal Canyon 5.5 acres







Harriet Weider Regional Park 8.2 acres

Fairview Park 23 acres





UCI Ecological Preserve

8.5 acres



Aliso Creek

55 acres



Big Bend 3.7 acres

City Parcel 53 acres







West Loma 76.7 acres

Lower Silverado Canyon 44.8 acres







Agua Chinon/Bee Flat Canyon 91 acres



Photo Credit: Stephen Francis Photography courtesy of Irvine Ranch Conservancy



NCCP/HCP and EIR/EIS Schedule

Action Item	Review Period
Draft NCCP/HCP ¹ and DEIR/EIS ² public review	Nov 7, 2014 – Feb 6, 2015
Open house/public meetings	Nov 20, 2014 (OCTA) Dec 3, 2014 (RSM City Hall)
Release Draft RMPs ³	2 nd Quarter 2015
Revise draft NCCP/HCP and DEIR/EIS	2 nd Quarter – 3 rd Quarter 2015
Present final NCCP/HCP, EIR/EIS, and RMPs to EOC	4 th Quarter 2015
Seek Executive Committee/Board approval of final NCCP/HCP, EIR/EIS, and RMPs	4 th Quarter 2015
 ¹ NCCP/HCP: Natural Community Conservation Plan/Habitat Conservation Plan ² DEIR/EIS: Draft Environmental Impact Report/Environmental Impact Statement ³ RMP: Resource Management Plan 	

³ RMP: Resource Management Plan



- Obtain public comments and finalize NCCP/HCP
 and EIR/EIS
- Outline future property management plan
- Complete regulatory permitting processes
- Review program expenditures/revenues to determine potential future funding needs





- Complete acquisition and restoration expenditures
- Draft NCCP/HCP, EIR/EIS, and RMPs
 - Obtain public comments and finalize NCCP/HCP and EIR/EIS
 - Execute implementing agreement
 - Record property protection instruments for Preserves
 - Outline management plan
- Complete regulatory permitting processes
- Review program expenditures/revenues to determine potential future funding needs



- Measure M2 Environmental Mitigation Program meets NCCP and HCP requirements for mitigation
- Additional targeted restoration will be needed
- Endowment and long-term property management agreements must be established
- Future policy decisions on remaining M2 Mitigation Program revenues