

highlights

Service Change Highlights
(Effective February 12, 2012)

Cambios Principales al Servicio
(Efectivo 12 de Febrero, 2012)

Schedule adjustments will be made on the following routes:

26, 29, 47, 50, 53, 56, 57, 59, 60, 70, 76, 83, 89, 90, 145, 177, 187, 188, 213, 462, 472, 473, 758

To provide additional customer service and relieve bus overloads, the following route and schedule changes have been made:

Route 38:

Weekdays: The current detour will be made permanent.

Route 57:

Weekdays Northbound: To help relieve early morning bus overloads, selected trips were extended:

- The 6:00 am, 6:30 am, 7:19 am and 4:06 pm northbound trips were extended from State College and Via Burton to the Brea Mall.
- The 8:43 am northbound trip was extended to begin at the Newport Transportation Center at 8:22 am and end at the Brea Mall.

Route 89:

Weekdays: Buses will now operate every 35 minutes instead of every 40 minutes.

Route 90:

Sundays: Buses will now operate every 80 minutes instead of every 90 minutes.

Route 145:

Sundays: Buses will now operate every 50 minutes instead of every 60 minutes.

Route 177:

Sundays: Buses will now operate every 80 minutes instead of every 100 minutes.

The following routes will have time point name changes, to more clearly identify their locations:

Routes 191, 212 and 216:

All Days: The San Juan Capistrano Park-and-Ride time point will be now called Rancho Viejo and Junipero Serra.

To improve on-time performance, and connection with Metrolink trains, the following time saving route change is being implemented on Route 463:

Route 463:

Weekdays: The current detour will be made permanent. The 463 Northbound trip will retain its current routing to Grand & McFadden, then will travel along McFadden to Standard, then to 3rd, along Garfield to 4th, then to Poinsettia, and then 6th/Santiago to the Depot at Santa Ana.

To improve on-time performance, the following time saving route change is being implemented on Route 758:

Route 758:

Southbound: The Southbound route will no longer serve the Diamond Bar Park-and-Ride, Pathfinder Park-and-Ride or stop number 1482 on Brea Canyon Rd. The Southbound route will begin at the Chino Transit Center, travel along Grand Ave., enter the 60 freeway, continue on the 57 freeway, exiting at Lambert and then resume normal routing.

Passengers currently boarding at stop 1475 on Brea Canyon Rd. should board Route 757 at this location and then transfer to Route 758 at the Brea Mall. Routes 757 and 758 are scheduled to wait for transferring passengers.

Northbound: The Northbound route will retain its current routing to State College and Lambert, then it will enter the 57 freeway, continue on the 60 freeway, exit on Grand Ave., and resume current routing to the Chino Transit Center.

Las siguientes rutas tendrán ajustes de horario:

26, 29, 47, 50, 53, 56, 57, 59, 60, 70, 76, 83, 89, 90, 145, 177, 187, 188, 213, 462, 472, 473, 758

Para brindar servicio adicional al cliente y aliviar las sobrecargas de autobuses, se han hecho cambios a las siguientes rutas horarios:

Ruta 38:

Entre semana: El desvío actual será permanente.

Ruta 57:

Entre semana hacia el norte: Para aliviar las sobrecargas de autobuses por la mañana, se extendieron selectos viajes:

- Los viajes hacia el norte de las 6:00 am, 6:30 am, 7:19 am y 4:06 pm se extendieron desde State College y Via Burton hasta Brea Mall.
- El viaje hacia el norte de las 8:43 am se extendió y comienza en el Centro de Transporte de Newport a las 8:22 am y termina en Brea Mall.

Ruta 89:

Entre semana: Los autobuses pasarán cada 35 minutos en lugar de cada 40 minutos.

Ruta 90:

Domingos: Los autobuses pasarán cada 80 minutos en lugar de cada 90 minutos.

Ruta 145:

Domingos: Los autobuses pasarán cada 50 minutos en lugar de cada 60 minutos.

Ruta 177:

Domingos: Los autobuses pasarán cada 80 minutos en lugar de cada 100 minutos.

Las siguientes rutas tendrán cambios de nombre en puntos de horario, para identificar sus ubicaciones fácilmente:

Ruta 191, 212 y 216:

Todos los días: El punto San Juan Capistrano Park-and-Ride ahora se llamará Rancho Viejo y Junipero Serra.

Para mejorar la puntualidad, la conexión con los trenes de Metrolink, y para ahorrar tiempo, se harán los siguientes cambios a la ruta 463:

Ruta 463:

Entre semana: El desvío actual será permanente. Los viajes hacia el norte de la ruta 463 mantendrán su recorrido actual hacia Grand y McFadden, luego viajarán por McFadden hacia Standard, luego hacia 3rd, por Garfield hacia 4th, luego hacia Poinsettia y luego a 6th/Santiago hacia el Depot en Santa Ana.

Para mejorar la puntualidad y ahorrar tiempo, se harán los siguientes cambios a la ruta 758:

Ruta 758:

Hacia el sur: La ruta hacia el sur ya no prestará servicio al Diamond Bar Park-and-Ride, Pathfinder Park-and-Ride, o los números de parada 1482 en Brea Canyon Rd. La ruta hacia el sur comenzará en el Centro de Transporte de Chino, viajará por Grand Ave., ingresará en la autopista 60, continuará en la autopista 57, saldrá en Lambert y luego reasumirá el camino normal.

Los pasajeros que actualmente suben en las paradas 1475 en Brea Canyon Rd. deben abordar la ruta 757 en estas ubicaciones y luego transbordar a la ruta 758 en Brea Mall. Las rutas 757 y 758 están programadas a esperar a los pasajeros que transbordan.

Hacia el norte: La ruta hacia el norte mantendrá su camino actual a State College y Lambert, luego ingresará en la autopista 57, continuará en la autopista 60, saldrá en Grand Ave., y reasumirá el camino actual hacia el Centro de Transporte de Chino.



index



Section / Sección	Page / Página
Free Tools	2
Reduced Fare / Tarifas Reducidas	3
Fare Information / Información Sobre Tarifas	4
Reading a Timetable / Como Leer un Horario	6
Tips for Riding the Bus / Como Usar el Autobús	8
Customer Information / Información Para Clientes	10
Other Transit Systems / Otros Sistemas	12, 172-187
Route / Ruta	Page / Página
1 Long Beach – San Clemente	14
via Pacific Coast Hwy	
20 La Habra – Yorba Linda	17
via Imperial Hwy	
21 Fullerton – Huntington Beach	18
via Valley View St / Bolsa Chica Rd	
24 Fullerton – Orange	19
via Malvern Ave / Chapman Ave / Tustin Ave	
25 Fullerton – Huntington Beach	20
via Knott Ave / Goldenwest St	
26 Fullerton – Yorba Linda	22
via Commonwealth Ave / Yorba Linda Blvd	
29 La Habra – Huntington Beach	24
via Beach Blvd	
30 Cerritos – Anaheim	28
via Orangethorpe Ave	
33 Fullerton – Huntington Beach	31
via Magnolia St	
35 Fullerton – Huntington Beach	33
via Brookhurst St	
37/A La Habra – Fountain Valley	36
via Euclid St	
38 Lakewood – Anaheim Hills	39
via Del Amo Blvd / La Palma Ave	
42/A Seal Beach – Orange	41
via Seal Beach Blvd / Los Alamitos Blvd / Lincoln Ave	
43 Fullerton – Costa Mesa	46
via Harbor Blvd	
46 Los Alamitos – Orange	51
via Ball Road / Taft Ave	
47/A Fullerton – Newport Beach	53
via Anaheim Blvd / Fairview St	
50 Long Beach – Orange	56
via Katella Ave	
51 Santa Ana – Costa Mesa	59
via Flower St	
53 Orange – Irvine	61
via Main St	
54 Garden Grove – Orange	67
via Chapman Ave	
55 Santa Ana – Newport Beach	70
via Standard Ave / Bristol St / Fairview St / 17th St	
56 Garden Grove – Orange	74
via Garden Grove Blvd	
57 Brea – Newport Beach	76
via State College Blvd / Bristol St	
59 Anaheim – Irvine	83
via Kraemer Blvd / Glassell St / Grand Ave / Von Karman Ave	
60 Long Beach – Tustin	86
via Westminster Ave / 17th St	
64 Huntington Beach – Tustin	91
via Bolsa Ave / 1st St	
66 Huntington Beach – Irvine	96
via McFadden Ave / Walnut Ave	

70 Sunset Beach – Tustin	101
via Edinger Ave	
71 Yorba Linda – Balboa	105
via Tustin Ave / Red Hill Ave / Newport Blvd	
72 Sunset Beach – Tustin	107
via Warner Ave	
76 Huntington Beach – Newport Beach	109
via Talbert Ave / MacArthur Blvd	
79 Tustin – Newport Beach	110
via Irvine Blvd / Culver Dr / University Ave	
82 Foothill Ranch – Laguna Niguel	112
via Portola Pkwy / Santa Margarita Pkwy / Antonio Pkwy / Crown Valley Pkwy	
83 Anaheim – Laguna Hills	114
via 5 Fwy / Main St	
85 Mission Viejo – Dana Point	116
via Marguerite Pkwy / Crown Valley Pkwy	
86 Costa Mesa – Mission Viejo	118
via Alton Pkwy / Jeronimo Rd	
87 Rancho Santa Margarita – Laguna Niguel	119
via Alicia Pkwy	
89 Mission Viejo – Laguna Beach	120
via El Toro Rd / Laguna Canyon Rd	
90 Tustin – Dana Point	122
via Irvine Center Dr / Moulton Pkwy / Golden Lantern St	
91 Laguna Hills – San Clemente	124
via Paseo de Valencia / Camino Capistrano / Del Obispo St	
129 La Habra – Anaheim	126
via La Habra Blvd / Brea Blvd / Birch St / Kraemer Blvd	
143 La Habra – Brea	128
via Whittier Blvd / Harbor Blvd / Brea Blvd / Birch St	
145 Santa Ana – Costa Mesa	130
via Raitt St / Greenville St / Fairview St	
153 Brea – Orange	132
via Placentia Ave	
167 Anaheim – Irvine	134
via Tustin Ave / Hewes St / Bryan Ave	
172 Huntington Beach – Costa Mesa	135
via Main St / Garfield Ave / Ellis Ave / MacArthur Blvd / Sunflower St	
173 Huntington Beach – Costa Mesa	136
via Atlanta Ave / Hamilton Ave / Victoria St / Orange Ave / Fair Dr / Bear St	
175 Irvine	137
via Yale Ave / Campus Dr	
177 Foothill Ranch – Laguna Hills	138
via Lake Forest Dr / Muirlands Blvd / Los Alisos Blvd	
178 Huntington Beach – Irvine	140
via Adams Ave / Birch St / Campus Dr	
187 Laguna Hills – Dana Point	142
via El Toro Rd / Aliso Creek Rd / Niguel Rd	
188/A Laguna Hills – Irvine	143
via Moulton Pkwy / Irvine Center Dr / Alton Pkwy / Ridge Route	
191/A Mission Viejo – San Clemente	144
via Rancho Viejo Rd / Camino Capistrano / El Camino Real	
193 Dana Point – San Clemente	146
via Camino de los Mares / Camino Vera Cruz / Avenida Pico	
206 Santa Ana – Lake Forest Express	147
via 5 Fwy	

211 Seal Beach – Irvine Express	148
via 405 Fwy	
212 Irvine – San Juan Capistrano Express ..	149
via 405 Fwy	
213/A Brea – Irvine Express	150
via 55 Fwy	
216 San Juan Capistrano – Costa Mesa Express	151
via 405 Fwy	
410 Anaheim Canyon Metrolink Station – Anaheim	152
via Tustin Ave / La Palma Ave	
411 Anaheim Canyon Metrolink Station – Canyon Corporate Center	153
via Coronado St / La Palma Ave	
430 Anaheim Metrolink / Amtrak Station – Anaheim Resort Area	154
via Katella Ave / Harbor Blvd / Ball Rd	
453 Orange Transportation Center – St. Joseph's Hospital	155
via Chapman Ave / Main St / La Veta Ave	
454 Orange Transportation Center – Garden Grove	156
via Chapman Ave / Metropolitan Dr	
462 The Depot at Santa Ana – Civic Center	157
via Santa Ana Blvd / Civic Center Dr	
463 The Depot at Santa Ana – Hutton Centre	158
via Grand Ave	
464 The Depot at Santa Ana – Costa Mesa ..	159
via 5 Fwy / 55 Fwy / Sunflower Ave	
472 Tustin Station – I.B.C.	160
via Edinger Ave / Red Hill Ave / Campus Dr / Jamboree Rd	
473 Tustin Station – U.C.I.	160
via Edinger Ave / Harvard Ave	
480 Irvine Station – Lake Forest	161
via Alton Pkwy / Bake Pkwy / Lake Forest Dr	
490 Laguna Niguel/Mission Viejo Metrolink Station – Aliso Viejo	162
via Crown Valley Pkwy / Moulton Pkwy / Aliso Creek Rd.	
701 Huntington Beach – Los Angeles Express ..	163
via 405 Fwy / 605 Fwy / 105 Fwy / 110 Fwy	
721 Fullerton – Los Angeles Express	164
via 110 Fwy / 91 Fwy	
757 Pomona – Santa Ana Express	165
via 57 Fwy	
758 Chino – Irvine Spectrum Express	166
via 57 Fwy / 5 Fwy	
794/A Riverside/Corona – South Coast Metro Express	167
via 91 Fwy / 55 Fwy	
Facilities & Boarding Diagrams	168-171
Anaheim Resort Transit Map	172
Foothill Transit Schedule	173-174
Irvine Shuttle	175-176
Laguna Beach Transit Map	177
Metro Schedules	178-181
RTA Schedules	182
Amtrak Schedules	183-184
Metrolink Schedules	185-187

OCTA provides many free tools to help you plan your bus trip,
or simply stay up to date with the latest bus news.

OCTA proporciona muchas herramientas gratuitas para ayudarle a planificar su viaje en autobús, o simplemente estar al día con las últimas noticias del autobús.



Get up to the minute route and schedule info toll free, just dial 511, plus we'll provide you quick answers to your travel questions in Orange County, and beyond!

Obtenga información de última hora sobre rutas y horarios gratuitamente, sólo marque 511 y además le daremos respuestas rápidas a sus preguntas sobre el viaje en el Condado de Orange y mas allá.



Send a text message to 628246, and receive the next 3 scheduled arrival times from any OCTA bus stop in Orange County. For more details, log on at www.octa.net/octago.

Envíe un mensaje de texto al 628246, y reciba los próximos 3 horarios del autobús desde cualquier parada de autobús de OCTA en el Condado de Orange. Para más información visite www.octa.net/octago.



Just want the routes you use most? Customize your bus book at www.octa.net/ebusbook, then save it to your computer, or print it to take with you. It's that simple!

¿Sólo quiere las rutas que usted más utiliza? Personalice su libro de autobús en www.octa.net/ebusbook, después guardarlo en su computadora, o imprímalo para llevárselo con usted. ¡Es así de fácil!



Go to www.octa.net/justclick, enter your starting and ending points and let OCTA provide your detailed itinerary. JustClick can get you anywhere an OCTA bus travels, try it today!

Visite www.octa.net/justclick, introduzca su punto inicial y final y deje que OCTA proporcione su itinerario detallado. ¡JustClick puede llevarlo a cualquier lugar que un autobús de OCTA viaja, pruébelo hoy!



Receive emails about riders' alerts, upcoming bus information or events in your area. Just sign up at www.octa.net/connections, and we'll keep you informed.

Reciba mensajes de correo electrónico sobre las alertas para pasajeros, la última información sobre el autobús o eventos en su área. Solo tiene que registrarte en www.octa.net/connections, y nosotros lo mantendremos informado.



facebook.com/octabus



[@OCTABusUpdates](https://twitter.com/OCTABusUpdates)

reduced fares

The following reduced Fare ID cards are **ACCEPTED** by Coach Operators when boarding the bus:



OCTA Coach Operators will also accept other transit agencies' persons with disabilities cards or DMV Disabled Person Placard customer receipt copy.


*** ACCESS Eligible Fixed-Route Reduced Fares**

The local fare for OCTA ACCESS eligible riders and Personal Care Assistants (PCAs) assisting ACCESS eligible customers riding the fixed-route service is \$0.25 per boarding. This does not apply to the purchase of a day pass. The price of a Senior/Disabled Day Pass is \$1.25 (see page 4). For more information, please call the ACCESS Eligibility Department at 714-560-5956. All buses are accessible to persons with disabilities.

The following ID cards and documentation are **NOT** accepted by Coach Operators for reduced fare:



Medi-Cal State of California Benefits ID Card



Cal Optima Health Care Card

OCTA Coach Operators also WILL NOT ACCEPT:

- OCTA Reduced Fare Identification Eligibility Approval Form
- Social Security Benefits Documentation Paperwork
- Social Security Card
- Note from Doctor
- Any other form of identification or documentation that is not indicated above.

ID Verification

Customers paying a Senior/Disabled bus fare, and customers using a Senior/Disabled bus pass, must show identification each time they board a bus. Please be prepared to show one of the accepted forms of identification listed on this page or the bottom of pages 4 and 5. For more information, call the Reduced Fare ID section at 714-560-5596.

tarifas reducidas

Las siguientes tarjetas de identificación para tarifas reducidas que son **ACEPTADAS** por el conductor al abordar el autobús:



Los conductores de la OCTA también aceptarán las tarjetas de otras entidades de tránsito de personas discapacitadas o el recibo de la placa de DMV para personas discapacitadas.

*** Tarifas reducidas para el servicio de ruta fija para pasajeros OCTA elegibles de ACCESS**

La tarifa local del servicio de ruta fija para los pasajeros elegibles de ACCESS y asistente personal (PCA) ayudando a los clientes elegibles de ACCESS es \$0.25 por cada trayecto. Esto no aplica a la compra de un Pase Diario. El precio de un Pase Diario para personas de edad avanzada y personas discapacitadas es \$1.25 (vea la página 5). Para obtener más información, llame al Departamento de Elegibilidad al número 714-560-5956. Todos los autobuses son accesibles para personas discapacitadas.

Las siguientes tarjetas de identificación y documentación que son **NO** aceptadas por los conductores para tarifa reducida:



Medi-Cal State of California Benefits ID Card



Cal Optima Health Care Card

Los conductores de la OCTA además NO ACEPTARÁN:

- La planilla de aprobación de elegibilidad de tarifa reducida de OCTA
- Documentación de beneficios de seguro social
- La tarjeta de seguro social
- Carta de un doctor
- Cualquier otra forma de identificación o documentación que no se indicada arriba.

Verificación de Identificación

Aquellos clientes que deseen pagar el pasaje de autobús para personas de edad avanzada o discapacitadas, así como aquellos que tengan un pase para personas de edad avanzada o discapacitadas, deberán mostrar identificación cada vez que aborden el autobús. Favor de estar preparado a mostrar uno de los medios aceptados para la identificación que se detallan en esta página o al pie de las páginas 4 y 5. Para obtener más información, llame a la sección de ID de Tarifa Reducida al número 714-560-5596.

fares

Fare facts

1

Cash Fares

OCTA fareboxes accept coins and dollar bills, but do not make change. Have exact fare ready. If paying a senior or disabled reduced fare, **you must show identification each time you board a bus.** One-day passes are sold on the bus by the coach operator. Up to three children, **five** years old and under, may ride FREE with a fare-paying customer.¹

NOTE: Pennies are no longer accepted.

2

Pass Sales Office Locations

For the location of a pass sales outlet, Ralph's, Vons or Pavilions near you, visit www.octa.net, or call 714-560-5932.

OCTA's Pass Sales Office accepts checks, money orders, VISA, MasterCard, and American Express. You can make purchases online at www.octa.net, by phone from 8:00 a.m. - 2:00 p.m. at 714-560-5932, and by mail at OCTA Pass Sales Office, P.O. Box 14184, Orange, CA 92863-1584.

You can also purchase bus passes at the OCTA Store, located at 550 South Main Street, Orange. The OCTA Store is open Monday - Friday 9:00 a.m. - 5:00 p.m. The OCTA Store is closed on major holidays.

Cash Fares

(cost per boarding, OCTA does not issue transfers)

Local Routes

Regular fare	\$1.50
Seniors (60 & older), persons with disabilities and Medicare cardholders ²	\$0.60
ACCESS Eligible Fixed-Route Local Fare (OCTA ACCESS ID Card is required)	\$0.25

Express Routes

Service on Routes 701, 721 & 794	\$4.50
• Additional fare when combined with day, college or multi-day pass	\$3.00
Seniors (60 & older), persons with disabilities and Medicare cardholders ²	\$4.00
• Additional fare when combined with day or multi-day pass	\$3.40

OC Express

Service on Routes 757 & 758	\$3.00
• Additional fare when combined with day, college or multi-day pass	\$1.50
Seniors (60 & older), persons with disabilities and Medicare cardholders ²	\$2.70
• Additional fare when combined with day or multi-day pass	\$2.10

Multi-Day Passes¹

(Unlimited use on all local routes)

Multi-day passes are based on the number of consecutive days beginning on the first day of use. When using a prepaid fare pass to board an express route, an additional cash fare, per boarding, is required. The value of these passes toward the boarding fare of an express route is \$1.50 or \$.60 for seniors (60 & older), persons with disabilities and Medicare cardholders.

One-Day Pass (Only sold on OCTA buses by coach operators; valid until 11:59 pm of the purchase date)	\$4.00
• Seniors (60 & older), persons with disabilities and Medicare cardholders ²	\$1.25
7-Day Pass	\$20.00
• Seniors (60 & older), persons with disabilities and Medicare cardholders ²	\$6.50
30-Day Pass	\$55.00
• Youth (ages 6-18 only)	\$33.00
• Seniors (60 & older), persons with disabilities and Medicare cardholders ²	\$18.00
10-Pack (Bundle of 10 Prepaid One-Day Passes)	\$36.00
• Seniors (60 & older), persons with disabilities and Medicare cardholders ²	\$11.50

Express and OC Express Passes¹

Express Passes (Service on Routes 701, 721 and 794)

30-Day Pass (Unlimited use on all local and Express routes)	\$150.00
Day Pass (Only sold on OCTA Express buses by coach operators; valid until 11:59 pm of the purchase date)	\$9.00
• Seniors (60 & older), persons with disabilities and Medicare cardholders ²	\$8.00

OC Express Passes (Service on Routes 757 and 758)

30-Day Pass (Unlimited use on all local and OC Express routes)	\$100.00
Day Pass (Only sold on OCTA Express buses by coach operators; valid until 11:59 pm of the purchase date)	\$6.00
• Seniors (60 & older), persons with disabilities and Medicare cardholders ²	\$5.40

Specialty Passes¹

(Unlimited use on all local routes)

College Pass

• Quarter Pass (75-Day)	\$95.00
• Semester Pass (120-Day)	\$150.00

OCLink Pass

New all day bus/rail pass allows passengers to ride both Metrolink trains (within Orange County) and OCTA local buses on weekdays. Passes are sold onboard OCTA buses. Visit octa.net for more information about OCLink and where to purchase

• Seniors (60 & older), persons with disabilities and Medicare cardholders ²	\$6.00
---	--------

Youth Summer Bus Pass (Ages 6-18 only. Passes go on sale May 1 at the OCTA store, www.octa.net or through pass sales (714) 560-5932.)

• Special 3-month pass, valid June 1 – August 31	\$50.00
--	---------

¹ Fares and fare policies are subject to change. Some restrictions apply. Passes are non-refundable, non-transferable and subject to OCTA's Schedule of Tariffs.

² MUST SHOW PROOF OF AGE, DISABILITY OR MEDICARE CARD TO OPERATOR. Senior citizens (age 60 & older) must show a valid driver's license, California DMV ID card, Medicare card or OCTA Senior Reduced Fare ID card as proof of age. Persons with disabilities must show an OCTA Disabled Reduced Fare ID card, Medicare card, Braille Institute ID card, Service Connected Veteran ID card, other transit agencies' "persons with disabilities" including ACCESS ID cards, or DMV Disabled Person Placard ID.

tarifas

Información sobre las tarifas

1

Tarifas en Efectivo

Las cajas de pago de la OCTA aceptan monedas y billetes de un dólar, pero no dan cambio. Si desea pagar las tarifas reducidas para personas de edad avanzada o discapacitadas, deberá mostrarle al conductor del autobús su identificación cada vez que aborde. Los pases diarios los venderá el conductor en el autobús. Pueden viajar GRATIS hasta tres (3) niños de cinco (5) años o menores, acompañados por un adulto que esté pagando su tarifa.¹

NOTA: Ya no se aceptan monedas de un centavo.

2

Ubicación de los Puestos de Ventas de Pases

Para los puestos de ventas de pases, Ralph's, Vons o Pavilions más cercanos a usted, visite www.octa.net, o llame 714-560-5932.

La Oficina de Ventas de Pases de la OCTA acepta cheques y giros postales, así como las tarjetas VISA, Mastercard, y American Express. Puede comprar su pase en línea en www.octa.net, por teléfono al 714-560-5932 desde 8:00 a.m. - 2:00 p.m., y por correo a la Oficina de Ventas de Pases de la OCTA, P.O. Box 14184, Orange, CA 92863-1584.

También puede comprar los pases de autobús en la tienda de OCTA (OCTA Store) localizada en 550 South Main Street en la ciudad de Orange. La tienda está abierta de Lunes a Viernes de 9:00 a.m. - 5:00 p.m. La tienda de OCTA está cerrado en días festivos.

Tarifas en Efectivo

(costo por trayecto, OCTA no emite transbordos)

Rutas Locales

Tarifa regular	\$1.50
Personas de edad avanzada (60 años o más), personas discapacitadas y personas con tarjetas de Medicare ²	\$0.60
Tarifa local para el servicio de ruta fija para pasajeros elegibles de ACCESS (necesaria tarjeta de ID de OCTA ACCESS)	\$0.25

Rutas Expresas

Servicio en las rutas 701, 721 y 794	\$4.50
• Tarifa adicional al combinarse con pases de uno o varios días	\$3.00
Personas de edad avanzada (60 años o más), personas discapacitadas y personas con tarjetas de Medicare ²	\$4.00
• Tarifa adicional al combinarse con pases de uno o varios días	\$3.40

Expreso del condado de Orange

Servicio en las rutas 757 y 758	\$3.00
• Tarifa adicional al combinarse con pases de uno o varios días	\$1.50
Personas de edad avanzada (60 años o más), personas discapacitadas y personas con tarjetas de Medicare ²	\$2.70
• Tarifa adicional al combinarse con pases de uno o varios días	\$2.10

Pases de múltiples días¹

(uso ilimitado en todas las rutas locales)

Los pases de múltiples días sirven para un número de días consecutivos a partir del primer día de uso. Para utilizar un pase de tarifa prepago en una ruta de autobuses expresas, es necesario pagar una tarifa adicional por trayecto. El valor de estos pases en la tarifa de un viaje de una ruta de autobuses expresas es de \$1.50, o de \$0.60 para personas de edad avanzada (60 años o más), personas discapacitadas y personas con tarjetas de Medicare.

Pase diario (a la venta sólo en los autobuses de OCTA; válidos hasta las 11:59 p.m. del día de compra)	\$4.00
• Personas de edad avanzada (60 años o más), personas discapacitadas y personas con tarjetas de Medicare ²	\$1.25
Pase de 7 días	\$20.00
• Personas de edad avanzada (60 años o más), personas discapacitadas y personas con tarjetas de Medicare ²	\$6.50
Pase de 30 días	\$55.00
• Jóvenes (sólo entre 6 y 18 años de edad)	\$33.00
• Personas de edad avanzada (60 años o más), personas discapacitadas y personas con tarjetas de Medicare ²	\$18.00
Bono de pases de un día (talónario de 10 pases prepago de un día)	\$36.00
• Personas de edad avanzada (60 años o más), personas discapacitadas y personas con tarjetas de Medicare ²	\$11.50

Pases para Rutas Expresas y OC Expresas¹

Pases para Rutas Expresas (Servicio en las rutas 701, 721 y 794)

Pase de 30 días (uso ilimitado en todas las rutas locales y Express)	\$150.00
Pase diario (a la venta sólo en los autobuses de OCTA; válidos hasta las 11:59 p.m. del día de compra)	\$9.00
• Personas de edad avanzada (60 años o más), personas discapacitadas y personas con tarjetas de Medicare ²	\$8.00

Pases para OC Express (Servicio en las rutas 757 y 758)

Pase de 30 días OC Express (uso ilimitado en todas las rutas locales y OC Express)	\$100.00
Pase diario (a la venta sólo en los autobuses de OCTA; válidos hasta las 11:59 p.m. del día de compra)	\$6.00
• Personas de edad avanzada (60 años o más), personas discapacitadas y personas con tarjetas de Medicare ²	\$5.40

Pases Especiales¹

(uso ilimitado en todas las rutas locales)

Pase Universitario

• Pase trimestral (75 días)	\$95.00
• Pase semestral (120 días)	\$150.00

A la venta en las escuelas participantes sólo durante el periodo de matrícula. Consulte la disponibilidad en su escuela.

Pase OCLink

Pase nuevo para todo el día de autobús y tren permite que los pasajeros viajen en trenes de Metrolink (dentro del Condado de Orange) y autobuses locales de OCTA entre semana. Los pases se venden a bordo los autobuses de OCTA. Para más información sobre el pase OCLink y dónde comprar los pases, vea la contraportada, o visite www.octa.net.

• Personas de edad avanzada (60 años o más), personas discapacitadas y personas con tarjetas de Medicare ²	\$6.00
---	--------

Pase de Verano para Jóvenes (Sólo entre 6 y 18 años. Los pases estarán a la venta desde el 1 de mayo en la tienda de OCTA y en el teléfono de venta de pases (714) 560-5932.)

• Pase especial de 3 meses, válido desde el 1 de junio hasta el 31 de agosto.	\$50.00
---	---------

¹ Las tarifas y normas para las tarifas son sujetas a cambios. Ciertas restricciones se aplican. Los pases no son reembolsables, transferibles y están sujetos a la lista de Tarifas de OCTA.

² SE DEBE MOSTRAR COMPROBANTE DE EDAD, DISCAPACIDAD O TARJETA DE MEDICARE AL CONDUCTOR. Las personas de edad avanzada (60 años o más) deben mostrar una licencia de conducir vigente, la tarjeta DMV de California, la tarjeta de Medicare o la tarjeta de identificación de tarifa reducida de OCTA como comprobante de edad (OCTA Senior Reduced Fare ID). Las personas discapacitadas deben mostrar la tarjeta de identificación de tarifa reducida de OCTA, la tarjeta de Medicare, la tarjeta de identificación del Instituto Braille, la tarjeta de identificación de veteranos relacionada con el servicio militar, la tarjeta de "personas discapacitadas" de otras entidades de transporte incluyendo tarjetas de ACCESS, o la placa de Identificación del DMV para personas discapacitadas.

schedules

Reading a schedule

- A** Bus route numbers: 1-99 are local bus routes, 100-199 are community routes, 200-299 are intracounty express routes, 400-499 are StationLink routes, and 700-799 are intercounty express routes.

Route 57 Brea to Newport Beach via State College Blvd / Bristol St											B				
A C MONDAY - FRIDAY: Northbound											D				
TO: Anaheim or Brea Mall											E				
Newport Transportation Center	Jamboree & University	Anton & Sakioka	Bristol & Sunflower	Bristol & Edinger	Bristol & 17th	The Block at Orange	State College & Katella	Howell & State College	State College & Lincoln	State College & Via Burton	State College & Nutwood	Brea Mall	Newport Transportation Center	Jamboree & University	Anton & Sakioka
4:22	4:30	4:52	5:05	5:11	5:17	5:27	5:32	5:39	5:50			
4:47	4:55	5:17	5:30	5:36	5:42	5:52	5:57	6:04	6:15	10:34	10:44	10:41
5:12	5:20	5:32	5:42	5:55	6:01	6:07	6:17	6:22	6:29	6:40			11:05
5:32	5:40	5:52	6:02	6:15	6:21	6:27	6:37	6:42	6:49	7:00	10:58	11:08	11:29
5:46	5:54	6:06	6:16	6:29	6:35	6:41	6:51	6:56	7:03	7:14			11:29
		6:17	6:20	6:30	6:43	6:49	6:55	6:57					11:22	11:32	11:53
		6:25	6:28	6:38	6:51	6:57	7:03	7:05							11:53
6:12	6:23	6:35	6:46	6:59	7:05	7:13	7:26	7:31	7:38	7:51	11:46	11:56	12:17
		6:40	6:43	6:54	7:07	7:13	7:21	7:23							12:17
		6:48	6:51	7:02	7:15	7:21	7:29	7:31					12:10	12:20	12:41
6:36	6:47	7:03	7:10	7:23	7:29	7:37	7:50	7:55	8:03	8:15			12:41

- B** City destinations and major streets along the route.
- C** Days the schedule is in effect. Holiday schedules only apply to the following holidays: New Year's Day / Labor Day / Memorial Day / Thanksgiving Day / Fourth of July / Christmas Day
- D** Direction of travel.
- E** City or landmark where this route ends its trip. If two cities or landmarks are listed, this indicates the route operates short turn trips. See part H for description of short turn trips.
- F** Scheduled departures are from major bus stops listed. The bus departs at the time specified in the schedule. Riders are encouraged to arrive at bus stops 10 minutes prior to scheduled departure time(s). Between major bus stops, there are additional designated bus stops where you may board the bus, usually located one to three blocks apart. OCTA bus stops are identified by a bus stop sign indicating which route(s) stops there. Riders will need to estimate arrival times for these bus stops. Riders are advised to arrive at least at the scheduled time of the previous major bus stop for all non-scheduled bus stops. Departures from the non-scheduled bus stops may vary. Schedules may change due to unforeseen circumstances (traffic conditions, detours, weather, emergencies or labor issues), but we will do our best to provide bus service as planned.
- Below each scheduled departure you will see a listing of the times that the bus will be at that location. By reading the schedule from left to right, you can follow the movement of the bus as it travels along its route. In the example schedule shown, if you board Route 57 at Newport Transportation Center at 4:22 a.m., you would arrive at the Brea Mall at 5:50 a.m. Note: p.m. times are in bold print.
- Some routes, such as the 213, have flexible schedules due to traffic conditions. Buses may arrive or depart at certain scheduled departure points earlier than the published time. These schedules are denoted by an "(F)", and are referenced above the column in the schedules.
- G** When you see ellipses (.....), please note that NO SERVICE IS PROVIDED to that stop on that particular trip. In the example shown, Route 57 does not serve Anton & Sakioka until 6:17 a.m., even though there are earlier trips at other scheduled departure points.
- H** When you see **H**, please note that this particular trip is operating as a short turn trip and does not offer service along the entire length of the route. Short turn trips either do not start at the beginning of the route or do not go to the end of the route.

horario



Leyendo el horario

A Números de ruta de autobús: 1-99 son rutas locales, 100-199 son rutas comunitarias, 200-299 son rutas expresas dentro del condado, 400-499 son rutas, del StationLink, y 700-799 son rutas expresas entre condados.

Route 57

Brea to Newport Beach
via State College Blvd / Bristol St

B

A C MONDAY - FRIDAY: Northbound **D**
TO: Anaheim or Brea Mall **E**

Newport Transportation Center	Jamboree & University	Anton & Sakioka	Bristol & Sunflower	Bristol & Edinger	Bristol & 17th	The Block at Orange	State College & Katella	Howell & State College	State College & Lincoln	State College & Via Burton	State College & Nutwood	Brea Mall	Newport Transportation Center	Jamboree & University	Anton & Sakioka
4:22	4:30	4:52	5:05	5:11	5:17	5:27	5:32	5:39	5:50				
4:47	4:55	5:17	5:30	5:36	5:42	5:52	5:57	6:04	6:15		10:34	10:44
5:12	5:20	5:32	5:42	5:55	6:01	6:07	6:17	6:22	6:29	6:40				11:05
5:32	5:40	5:52	6:02	6:15	6:21	6:27	6:37	6:42	6:49	7:00		10:58	11:08
5:46	5:54	6:06	6:16	6:29	6:35	6:41	6:51	6:56	7:03	7:14				11:29
		6:17	6:30	6:43	6:49	6:55	6:57						
		6:25	6:38	6:51	6:57	7:03	7:05							11:53
6:12	6:23	6:35	6:46	6:59	7:05	7:13	7:26	7:31	7:38	7:51	11:46	11:56
		6:43	6:54	7:07	7:13	7:21	7:23							12:17
		6:48	6:51	7:02	7:15	7:21	7:29	7:31					12:10	12:20
6:26	6:47	7:07	7:10	7:22	7:29	7:37	7:50	7:55	8:02	8:15			12:41

B Destinos urbanos y calles principales a lo largo de la ruta.

C Días en que el horario aplica. Los horarios de días feriados sólo son validos en los siguientes días feriados: Año Nuevo / Día del Trabajo / Memorial Day / Día de Acción de Gracias / Cuatro de Julio / Día de Navidad

D Dirección del recorrido.

E Ciudad o punto de referencia en que esta ruta termina su recorrido. Si aparecen en el listado dos ciudades o puntos de referencia, esto indica que la ruta opera viajes de recorrido corto (short turn trips). Vea la sección H para una descripción de viajes de recorrido corto.

F Las salidas programadas son paradas principales de autobús. El autobús sale a la hora especificada en el horario. Se aconseja a los pasajeros que lleguen a la parada de autobús 10 minutos antes de las horas de salida programadas. Entre cada parada principal de autobús hay paradas adicionales designadas donde puede abordar el autobús, generalmente ubicadas de cada una a tres cuadras. Las paradas de autobuses de la OCTA se identifican por una señal de parada de autobús indicando qué rutas se paran ahí. Los pasajeros tendrán que calcular las horas de llegada estimadas para estas paradas de autobús. También se recomienda a los usuarios que lleguen a todas las paradas de autobús no programadas, como mínimo, a la hora programada de la anterior parada principal. Las salidas de las paradas de autobús no programadas pueden variar. Los horarios pueden variar debido a circunstancias imprevistas (condiciones del tráfico, desvíos, meteorología, emergencias o trabajos en curso), pero haremos todo lo que esté en nuestra mano para proporcionar los servicios de autobús programados.

Debajo de cada salida programada en el horario verá un listado de las horas a las que el autobús estará en esa ubicación. Leyendo el horario de izquierda a derecha, puede seguir el movimiento del autobús a medida que recorre la ruta. Por ejemplo, si usted abordó la Ruta 57 en el centro de transporte Newport a las 4:22 a.m., debería llegar al Brea Mall a las 5:50 a.m. Nota: El horario de las tardes aparece en negrilla.

Algunas rutas, como la 213, tienen horarios flexibles debido a las condiciones del tráfico. Los autobuses pueden llegar o salir más temprano de lo que está publicado en algunos puntos. Estos horarios se indican con una "(F)," y se les hace referencia en la parte superior derecha de las tablas de horarios.

G Cuando vea puntos suspensivos (.....), quiere decir que NO SE DARÁ SERVICIO en esa parada de autobús en ese viaje en específico. En el ejemplo anterior, la Ruta 57 no cubre Anton & Sakioka sino hasta las 6:17 a.m., aún cuando haya viajes más temprano en otros puntos de salida programados.

H Cuando vea **H**, quiere decir que este viaje específico opera como un viaje de recorrido corto, y que no cubre la trayectoria completa de la ruta. Los viajes de recorrido corto pueden no empezar al inicio de la ruta o no llegar al final de la misma.

tips

Five tips to remember

Plan Your Trip Online

You can plan your trips and receive specific trip itineraries 24 hours a day using OCTA's Just Click online Trip Planner. Just visit www.octa.net and click on the Just Click link. Once on the Trip Planner page, simply type in the cross streets, addresses or landmark of your starting and ending points, and the time you are leaving or when you need to arrive. The Trip Planner will generate a complete itinerary to view online or print. For regional trips outside Orange County, use the new 511 service at: www.go511.com. In addition, you can get a complete listing of current routes, timetables, frequency charts, individual and system maps, and Riders' Alerts to view, download or print.



1

Times are estimated. Please arrive at the bus stop at least 10 minutes early.

2

Have exact fare ready. Fareboxes accept coins and dollar bills but do not make change. Use quarters instead of smaller coins to avoid delays. **Fareboxes do not accept pennies.** Flatten out dollar bills, including corners. You may instead swipe your 7-, 15- or 30-Day Pass or Day Pass. Passes are easier to use and save you money, too. Also show proper ID if using a Senior/Disabled Pass each time you board a bus.

3

When the bus stops, board through the front doors. All buses are accessible to persons with disabilities.

4

Sit down and enjoy the ride. Help make bus travel pleasant for everyone by riding smart.

- No smoking, eating, or drinking on the bus.
- No gas powered scooters allowed on the bus.
- Strollers must be folded prior to boarding the bus.
- Surfboards are permitted as long as they do not exceed 6 feet, 6 inches in length.
- Service animals are allowed to accompany persons with disabilities. That person is responsible for the actions of the animal while aboard the bus.
- All radios, cassette, compact disc players, and cell phones must be used with headphones.
- Distributing any written material, solicitation or advertisement is not allowed.
- Please keep front seats available for disabled persons and senior citizens.
- **Bus schedules can change. Watch for brightly colored Riders' Alerts in schedule racks on buses.**

5

As your bus stop approaches, signal the driver to stop by ringing the chime or pulling the signal cord. When exiting the bus, go to the rear and press and release the yellow strips on the doors. Once the doors open, exit quickly, allowing children to go first.

Bike Racks

All OCTA buses are equipped with bike racks. Each bike rack holds two bikes. Racks are available on a first-come, first-served basis. If the rack is full, bikes are not permitted inside buses, except for the last trip of the day. Acceptable bicycle specifications:

Wheel Size: 20 – 29 inches in diameter

Wheelbase: 44 inches maximum axle to axle

Tire Width: No more than 2.35 inches maximum

ACCESS Service

ACCESS service is OCTA's paratransit service for persons with a disability resulting in functional limitations that prevent them from using the regular bus system. **In order to use the service, you must schedule an ACCESS in-person assessment, please call ACCESS Eligibility at 714-560-5956 Ext. 2, and meet the Americans with Disabilities Act (ADA) criteria.**

To reserve or cancel an ACCESS trip, check on the status of a ride, or for general ACCESS information, call ACCESS at:

714 560-5888
949-857-7188
877-OCTA-ADA (628-2232)

TDD phone for the hearing impaired

800-564-4ADA (4232)

ACCESS Information is also available at www.octa.net.

Information and Reservation Hours

Monday through Friday
Saturday, Sunday and Holidays

7:00 a.m. – 5:00 p.m.
8:00 a.m. – 5:00 p.m.



* For information about older adult programs and services, contact the Office on Aging Information and Assistance Call Center at 800-510-2020 or 714-567-7500. You may also visit their website at www.officeonaging.ocgov.com

Planifique su Viaje en Línea

Puede planificar sus viajes y obtener itinerarios de recorridos específicos 24 horas al día, utilizando el planificador de viajes de la OCTA. Simplemente visite www.octa.net y haga clic en el vínculo Planificador de Viajes. Una vez en el Planeador de viajes, sólo es necesario escribir la dirección, el cruce de calles o el punto de referencia del lugar de inicio y de fin del viaje, así como la hora de salida o de llegada. El Planeador de viajes generará un itinerario completo para ver en línea o imprimirlo. Para los viajes regionales fuera del Condado de Orange, utilice el nuevo servicio 511 en: www.go511.com. Adicionalmente, puede obtener un listado completo de rutas, horarios, información sobre la frecuencia de los viajes, mapas individuales o del sistema, y Alertas al Pasajero que podrá ver, cargar o imprimir.



1 Los tiempos de llegada son estimados. Por favor llegue a la parada con 10 minutos de anticipación por lo menos.

2 Tenga a la mano el cambio exacto. Las cajas de pago aceptan monedas y billetes de un dólar, pero no regresan cambio. Utilice monedas de 25 centavos en lugar de monedas de menor denominación para evitar demoras. **Los dispensadores automáticos de billetes de OCTA no aceptarán monedas de un centavo.** Alise los billetes de dólar, incluyendo las esquinas. También puede deslizar su Pase de 30-Días o Pase Diario. Los pases son más fáciles de usar, y le ahorran dinero. Si utiliza un Pase para Personas de Edad Avanzada o Incapacitadas, deberá mostrar identificación adecuada cada vez que suba al autobús.

3 Cuando el autobús se detenga, súbase por las puertas delanteras. Todos los autobuses son accesibles a personas con incapacidad.

4 Siéntese y disfrute el viaje. Sea cortés. Ayude a hacer el viaje en autobús placentero para todos.

- No fumar, comer ni beber en el autobús.
- No se permiten motonetas de gasolina (scooters) en el autobús.
- Los carritos de bebé se deben plegar antes de abordar.
- Se permiten las tablas de surf solo siempre y cuando no excedan 6 pies, y 6 pulgadas de largo.
- Se les permite a personas con incapacidad ser acompañadas por animales que les prestan servicio. Dicha persona se responsabiliza por las acciones del animal mientras esté a bordo del autobús.
- Todos los radios, reproductores de cassettes y discos compactos deberán utilizarse con audífonos.
- No está permitida la distribución de material escrito, solicitud, o propaganda comercial.
- Favor de dejar los asientos delanteros disponibles para personas incapacitadas o de edad avanzada.
- **Los horarios de autobuses pueden cambiar. Esté atento a las Alertas al Pasajero (Riders' Alerts) de colores vivos en los porta-horarios de los autobuses.**

5 Al acercarse a su parada, indíquelo al conductor que se detenga, tocando el timbre o jalando la señal. Para salir del autobús, diríjase a la puerta trasera, y presione y suelte las tiras amarillas sobre las puertas. Al abrirse las puertas, salga rápidamente, permitiendo que los niños salgan primero.

Rejillas para Bicicleta

Todos los autobuses de la OCTA están equipados con rejillas para bicicletas. Cada rejilla puede alojar dos bicicletas. Si las rejillas están ocupadas, las bicicletas no están permitidas en los autobuses, excepto en el último viaje del día. Especificaciones aceptables de bicicletas:

- Tamaño de la rueda: 20 a 29 pulgadas de diámetro
- Distancia entre ejes: 44 pulgadas máxima por eje a eje
- Ancho de neumáticos: no más de 2.35 pulgadas máximo

Servicio ACCESS

El servicio ACCESS es el servicio de paratransito de OCTA para personas con una incapacidad (debido a limitaciones funcionales) que no pueden usar el sistema regular del autobús. **Para poder utilizar este servicio, deberá hacer una cita de evaluación en persona con ACCESS, favor de llamar a la línea de elegibilidad de ACCESS al 714-560-5956 Ext. 2, y cumplir los criterios del Acta de Americanos Discapacitados (ADA, Americans with Disabilities Act).**

Para reservar o cancelar un viaje ACCESS, comprobar el estado del viaje;
para obtener información general sobre ACCESS, llame a ACCESS al número:

714-560-5888
949-857-7188
877-OCTA-ADA (628-2232)

Teléfono TDD para los discapacitados auditivos:

800-564-4ADA (4232)

Solicitudes también disponibles en www.octa.net

Información y Horas de Reservación

Lunes a Viernes
Sábados, Domingos y Días Feriados

7:00 a.m. - 5:00 p.m.
8:00 a.m. - 5:00 p.m.

* Para consultar la información sobre servicios y programas para adultos mayores, póngase en contacto con la Oficina de Información y Asistencia para Adultos Mayores (Office on Aging Information and Assistance) al 800 510-2020 ó 714 567-7500. Puede también visitar su sitio web en www.officeonaging.ocgov.com

info/información

Customer Information Center
Centro de Información al Cliente

Questions?/Preguntas?

If you have questions about OCTA bus service, pass sales locations, and/or trip planning, visit www.octa.net. For further information call OCTA's Customer Information Center (CIC). Bilingual operators are available to answer your questions.

Si tiene preguntas acerca del servicio de autobuses de OCTA, información sobre pases, y/o información sobre rutas visite www.octa.net. Para mas información, por favor llame al Centro de Información al Cliente de OCTA. Contamos con operadores bilingües para responder sus preguntas.

From Central and North Orange County / <i>De Centro y Norte de Orange County</i>	714-636-RIDE (7433)
From South Orange County / <i>De Sur de Orange County</i>	949-636-RIDE (7433)
From Riverside and Corona / <i>Riverside y Corona</i>	800-636-RIDE (7433)
TDD phones for the hearing impaired / <i>TDD para personas con discapacidades auditivas</i>	714-636-HEAR (4327)

Hours of Operation/Horario de Funcionamiento

Monday through Friday / <i>Lunes a Viernes</i>	7:00 a.m. – 8:00 p.m.
Saturday and Sunday / <i>Sábados y Domingos</i>	7:00 a.m. – 7:00 p.m.
Holidays / <i>Días Festivos</i>	8:00 a.m. – 5:00 p.m.

What to Expect When You Call/Qué le Espera al Llamar

When calling OCTA's Customer Information Center, a voice recording will give you the following touch-tone options:

Al llamar al Centro de Información al Cliente, una grabación le ofrecerá las siguientes opciones:

Information in Spanish / <i>Información en Español</i>	714 or 949-636-7433, press "8"
Bus Route Information, Schedules and Fares / <i>Información sobre Autobuses, Horarios y Tarifas</i>	714 or 949-636-7433, press "1"
Riders' Alert Hotline / <i>Línea de Alerta al Pasajero</i>	714 or 949-636-7433, press "1"
Customer Comments, Complaints & Compliments / <i>Comentarios, quejas & elogios</i>	714 or 949-636-7433, press "2"
Lost and Found / <i>Objetos Perdidos</i>	714 or 949-636-7433, press "3"
Commuter Solutions Rideshare Information / <i>Información sobre Commuter Solutions Rideshare para viaje compartido</i>	714 or 949-636-7433, press "4"
Hearing Impaired TDD Bus Information / <i>Información TDD para Personas con Deficiencias Auditivas</i>	714-636-4327 Hearing Impaired Only <i>Sólo para personas con Deficiencias Auditivas</i>

If you do not have a touch-tone phone, please hold and the first available operator will help you. Be prepared when you call and have a pencil and paper ready. If you are requesting bus route information, be prepared to give the operator your starting and ending points (nearest intersection is more helpful than a street address), and the time you need to arrive at your destination. Some trips may require taking more than one bus, so be sure to write down all schedule details and confirm them with the operator before completing your call. If you need return trip information, ask for it when you plan your original trip.

Si no tiene un teléfono de tono, por favor espere y el próximo operador disponible le atenderá. Prepárese antes de llamar. Tenga a la mano lápiz y papel. Si está solicitando información acerca de rutas de autobús, indique al operador el punto de partida y el destino final de su viaje (la intersección más cercana es más útil que la dirección misma), y el tiempo de que dispone para llegar a su destino. Algunos recorridos requieren tomar más de un autobús, así que asegúrese de apuntar bien todos los detalles de su itinerario de viaje, y confirmarlos con el operador antes de completar su llamada. Si necesita información del viaje de vuelta, pregunte cuando planea el viaje original.



Customer Relations/Atención al Cliente

If you have comments, concerns, or suggestions about our service, you can call, write or e-mail OCTA's Customer Relations department. Customer Relations is open Monday through Friday, 8:00 a.m. to 5:00 p.m. Bilingual representatives are available. When calling about a bus service issue, please provide the following information: route number, time, date, specific trip schedule, location and/or bus stop number.

Si tiene comentarios, algún problema o sugerencia acerca de nuestro servicio, puede llamar, escribir o enviarnos un correo electrónico al departamento de Atención al Cliente de la OCTA. El Departamento de relaciones con los clientes está abierto de lunes a viernes de 8:00 a.m. a 5:00 p.m. Tenemos representantes bilingües disponibles. Al llamar sobre una cuestión del servicio de autobús, por favor proporcione la siguiente información: número de ruta, hora, fecha, lugar específico horario programado del viaje, y/ o número de la parada de autobús.

Phone / Teléfono: 714-636-RIDE (7433), extension 2, or 800-636-RIDE (7433), extension 2
From South Orange County 949-636-RIDE (7433)
From Riverside and Corona 800-636-RIDE (7433)

Mailing Address / Dirección: Orange County Transportation Authority
550 South Main Street
P.O. Box 14184
Orange, CA 92863-1584

E-mail / Correo electrónico: customers@octa.net

Notification of Title VI Protection / Notificación de Protección bajo el Título VI

Title VI of the Civil Rights Act of 1964 provides that "no person in the United States shall, on the grounds of race, color or nation of origin, be excluded from participation in, be denied the benefits of or be subjected to discrimination under any program or activity receiving federal financial assistance."

Any person who believes that he or she, individually, or as a member of any specific class of persons, has been subjected to discrimination on the basis of race, color, national origin or other protected-class interests may file a written complaint with the Orange County Transportation Authority (OCTA), the Federal Transit Administration (FTA) or the Secretary of Transportation. Further, OCTA prohibits intimidation, coercion, or engagement in other discriminatory conduct against anyone because he or she has filed a complaint to secure rights protected by Title VI.

El Título VI del Acta de Derechos Civiles de 1964 estipula que "ninguna persona en los Estados Unidos debe, por motivo de su raza, color, origen o nacionalidad, ser excluida de participar, recibir beneficios, o estar sujeta a la discriminación de cualquier programa o actividad que reciba asistencia financiera federal."

Cualquier persona que cree que él o ella, individualmente o como miembro de una clase específica de personas, ha sido objeto de discriminación por motivos de raza, color, origen nacional u otros intereses protegidos puede presentar una queja por escrito al Orange County Transportation Authority (OCTA), la Administración Federal del Tránsito (FTA) o la Secretaría de Transporte. Además, OCTA prohíbe la intimidación, la coerción o la participación en una conducta discriminatoria en contra de cualquiera persona porque él o ella ha presentado una denuncia para garantizar los derechos protegidos por el Título VI.

To file a complaint in writing or to request more information contact / Para presentar una denuncia por escrito o solicitar más información, contactar a:

- E-mail/ Correo Electrónico: TitleVI-Inquiries@octa.net
- www.octa.net
- Customer Relations/ Atención al Cliente: 714-636-RIDE (7433)
- Hearing Impaired/Personas con problemas auditivos: 714-636-HEAR (4327) TDD

Transferring between transit systems

OCTA's bus passes are accepted by most connecting transit systems. An additional fare may be required. For information on what is accepted by connecting transit systems, please contact that transit system directly. For an automated phone system that allows you to connect to over 40 local bus, rail, rideshare, highway and other transportation agencies, including OCTA, you can also call 511.

Transferring to Long Beach Transit

- OCTA accepts Long Beach Transit day passes only. Monthly passes are not accepted.
- Long Beach Transit honors an OCTA Day pass for one transfer only on connecting routes.
- OCTA Day Passes will not be honored on return trips originating on Long Beach Transit.
- OCTA 30-Day Pass is not accepted by Long Beach Transit.

Transferring to Los Angeles Metro

- Metro honors OCTA 30-Day passes on Metro bus routes 62 and 460 that travel into Orange County or connect with OCTA buses. An additional fare may be required to travel on some Metro bus routes.
- Metro Rail lines will not honor OCTA passes as a transfer. The customer must pay a full fare.

Transferring to OCTA buses from connecting transit systems

OCTA will accept valid transfers from connecting transit systems at all transfer points. These transfers will be valid for one boarding only and have no value towards the purchase of a day pass. The driver will keep your transfer upon boarding an OCTA bus.

Additional fare for OCTA express buses

- Passengers transferring to Routes 701, 721 and 794 will need to pay an additional \$3.00, or \$3.40 for seniors and persons with disabilities with proper identification.
- Passengers transferring to Routes 757 and 758 will need to pay an additional \$1.50, or \$2.10 for seniors and persons with disabilities with proper identification.

Transferring from Los Angeles Metro

- Metro day passes cannot be used on OCTA buses, only monthly passes will be accepted.
- Metro bus customers wishing to transfer to OCTA express routes 701 and 721 will be charged an additional \$3.00; and customers wishing to transfer to OCTA express routes 757 and 758 will be charged an additional \$1.50.
- OCTA will honor Metro monthly bus passes and MTA TAP cards at all bus stops along the line on the eleven OCTA routes that serve Los Angeles (1, 30, 38, 42, 46, 50, 60, 701, 721, 757 and 758) or at bus stops where OCTA buses directly connect with Metro buses.
- For MTA 460 transferring customers, OCTA will honor Metro monthly bus passes, MTA TAP cards, or Interagency Transfers for one boarding at the following locations:
 - Fullerton Park-N-Ride: Routes 21, 24, 25, 26, 33 and 35
 - Disneyland East Shuttle Area (on Harbor Blvd.): Routes 43 and 83
 - Magnolia Ave. stops between Orangethorpe Ave. and La Palma Ave. only
 - La Palma Ave. stops between Magnolia Ave. and Beach Blvd. only
 - Beach Blvd. stops between La Palma Ave. and La Mirada Ave. only
- The Los Angeles County Regional EZ Pass is NOT part of this program.

Transferring from Riverside Transit Agency

- OCTA will honor RTA one-day and 31-day passes on OCTA buses directly connecting with RTA route 216.

Metrolink and Amtrak Trains

Only OCTA buses that **directly connect** with Metrolink trains at or near rail stations will honor Metrolink tickets and passes.

Only OCTA routes 1, 21, 24, 25, 26, 29, 38, 43, 47/A, 50, 54, 56, 57, 59, 70, 71, 82, 83, 85, 86, 90, 91, 143, 167, 188/A, 191/A, 193, 206, 211, 213/A, 410, 411, 430, 431*, 453, 454, 462, 463, 464, 472, 473, 480, 490, accept valid Metrolink tickets as full fare for travel to and from stations. A valid Metrolink ticket must be shown each time you board the bus; passengers must show a valid Metrolink pass or ticket, swipe a valid OCTA pass, or pay the cash fare to board. Amtrak tickets **cannot** be used as transfers.

* Seasonal only. Operates when Anaheim Ducks have home games.
Temporadas. Funciona cuando Anaheim Ducks tienen partidos en casa.

sistemas

Transbordos y otros sistemas de tránsito

Trasbordo a otros sistemas de tránsito

Los pases de OCTA son aceptados por la mayoría de sistemas de conexiones de tránsito. Es posible que deba pagar una tarifa adicional. Para información sobre que es aceptado por los sistemas de conexiones de tránsito, favor contactar al sistema de tránsito directamente. Para el sistema telefónico automatizado que le permite conectarse a 40 autobuses locales, trenes, viajes compartidos, carreteras y otras agencias de transportación, incluyendo la OCTA, también puede llamar a 511.

Trasferencia a Long Beach Transit

- OCTA acepta pases de un día de Long Beach Transit solamente. Los pases mensuales no son aceptados.
- Long Beach Transit honora un pase de un día de OCTA para una transferencia solamente en rutas de conexión.
- Pases de un día de OCTA no será honrado en los viajes de vuelta que se origina en Long Beach Transit.
- El pase de 30 días de OCTA no es aceptado por Long Beach Transit.

Trasbordo a Los Angeles Metro

- METRO acepta pases de OCTA de 30 días en las rutas de autobús METRO 62 y 460 que viajan al condado de Orange o conectan con autobuses de la OCTA. Una tarifa adicional puede ser necesaria para viajar en algunas rutas de autobús de METRO.
- Las líneas de tren de METRO no aceptan pases de la OCTA como trasbordo. El pasajero deberá pagar la tarifa completa.

Trasbordo a autobuses de la OCTA desde otros sistemas de tránsito de conexión

La OCTA aceptará trasbordos válidos de otros sistemas de tránsito de conexión en todos los puntos de trasbordo. Estos trasbordos serán válidos para abordar una sola vez y no se pueden aplicar a la compra de un Pase Diario. El conductor se quedará con su boleto de trasbordo al subirse usted a un autobús de la OCTA.

Tarifa adicional para autobuses expresos de la OCTA

- Los pasajeros que realicen trasbordos a las rutas 701, 721 y 794 tendrán que pagar \$3.00 adicionales, o \$3.40 para personas de avanzada edad o personas discapacitadas que muestren la apropiada identificación.
- Los pasajeros que realicen trasbordos a las rutas 757 y 758 deberán pagar \$1.50 adicionales, o \$2.10 para personas de avanzada edad o personas discapacitadas que muestren la apropiada identificación.

Trasbordo desde Los Angeles Metro

- Los pases diarios de Metro no son válidos en los autobuses de la OCTA, sólo pases mensuales serán aceptados.
- Favor tenga presente que se cobrará un cargo adicional de \$3.00 a los clientes del autobús Metro que abordan las rutas expresas de OCTA 701 y 721, y \$1.50 adicional en las rutas 757 y 758.
- La OCTA aceptará los pases mensuales de Metro y las tarjetas MTA TAP en las once rutas que prestan servicio al condado de Los Angeles (1, 30, 38, 42, 46, 50, 60, 701, 721, 757 and 758), o en paradas del autobús donde autobuses de OCTA se conectan directamente con autobuses de Metro.
- Los clientes que se trasladan de la Ruta 460 MTA pueden presentar un pase mensual de MTA, la Tarjeta TAP, o una transferencia interinstitucional, para un embarque en las siguientes ubicaciones:
 - Fullerton Park-N-Ride: Rutas 21, 24, 25, 26, 33 y 35
 - Disneyland East Shuttle Area (on Harbor Blvd.): Rutas 43 y 83
 - Magnolia Ave. paradas entre Orangethorpe Ave. y La Palma Ave. solamente
 - La Palma Ave. paradas entre Magnolia Ave. and Beach Blvd. solamente
 - Beach Blvd. paradas entre La Palma Ave. and La Mirada Ave. solamente
- Los Angeles County Regional EZ Pass no es parte de este programa.

Trasbordo desde Riverside Transit Agency

- OCTA honorará RTA pases de un día y de 31 días en los autobuses de OCTA que conectan directamente con la ruta 216 de RTA.

Metrolink y Amtrak

Sólo las autobuses de OCTA que se conecten directamente con la estación en o cerca de Metrolink aceptaran los tickets y pases de Metrolink. Sólo las rutas 1, 21, 24, 25, 26, 29, 38, 43, 47/A, 50, 54, 56, 57, 59, 70, 71, 82, 83, 85, 86, 90, 91, 143, 167, 188/A, 191/A, 193, 206, 211, 213/A, 410, 411, 430, 431*, 453, 454, 462, 463, 464, 472, 473, 480, 490 de OCTA, aceptaran boletos válidos de Metrolink para viajar desde o a las estaciones. Debe mostrar el boleto de Metrolink válido cada vez que suba el autobús, los pasajeros deben mostrar un pase de Metrolink válido o boleto, deslizar un pase válido de OCTA, o pagar la tarifa en efectivo a boardar. Los boletos de Amtrak **no pueden** ser utilizados como boletos de trasbordo en OCTA.

Amtrak

Serves local, regional and national regions
(800) USA-RAIL (872-7245) • www.amtrak.com

Foothill Transit (FT)

Serves La Habra, Brea, San Gabriel and Pomona Valleys in LA County
(800) 743-3463 • www.foothilltransit.org

LA County Metropolitan Transportation Authority (Metro)

Serves greater Los Angeles County area
(323) GO-METRO (466-3876) • www.metro.net

Long Beach Transit (LBT)

Serves Long Beach, Signal Hill, Cerritos and Lakewood
(562) 591-2301 • www.lbtransit.com

North County Transit District (NCTD)

Serves Oceanside, Escondido and San Clemente
(619) 233-3004 • www.gonctd.com

Omnitrans (OT)

Serves the San Bernardino Valley
(800) 966-6428 • www.omnitrans.org

Anaheim Resort Transit

Serves the Anaheim and Anaheim Resort area
(714) 563-5287 • www.rideart.org

Irvine Shuttle

Serves the Irvine Business Complex area
(949) 72GOBUS (724-6287) • www.irvineshuttle.net

Laguna Beach Municipal Transit Lines (LBMTL)

Serves Laguna Beach and Dana Point
(949) 497-0746 • www.lagunabeachcity.net

Metrolink Commuter Rail

Serves Orange, Los Angeles, Ventura, San Bernardino and Riverside Counties
(800) 371-LINK (5465) • www.metrolinktrains.com

Norwalk Transit (NT)

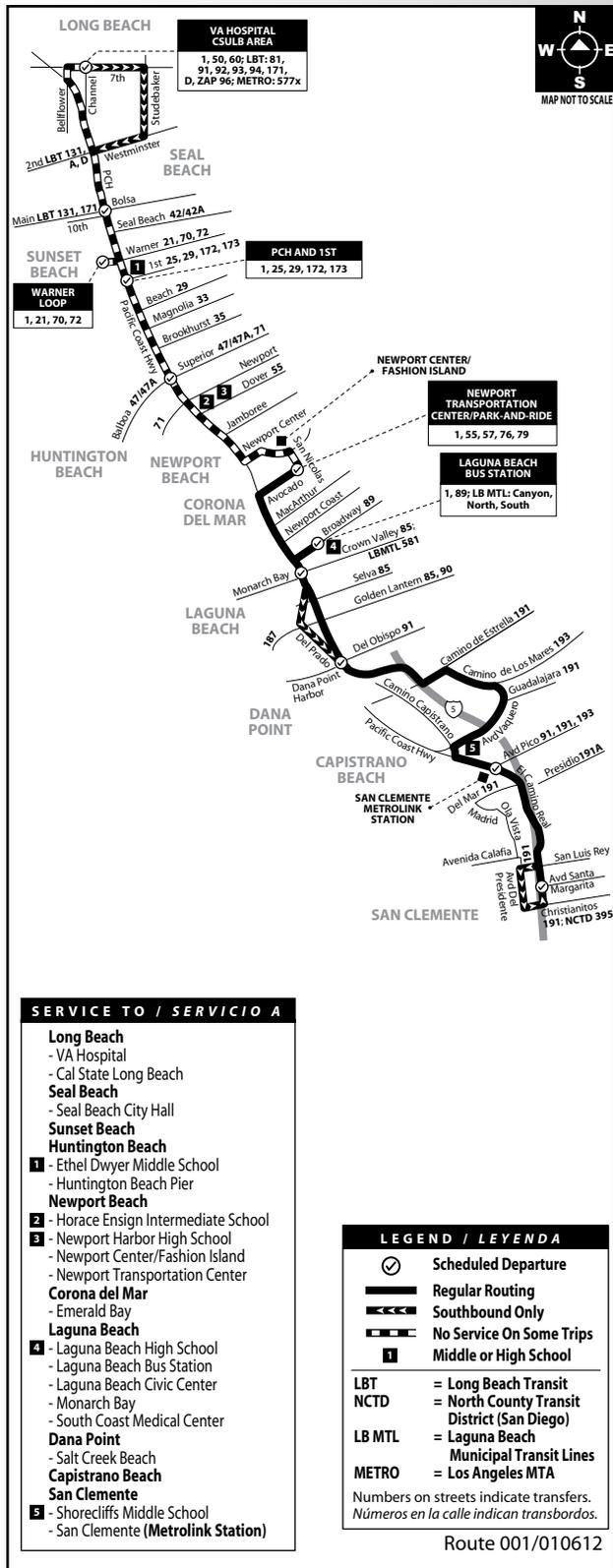
Serves Norwalk, Cerritos, Bellflower, Santa Fe Springs and Whittier
(562) 929-5550 • www.ci-norwalk.ca.us/transportation.asp

Riverside Transit Agency (RTA)

Serves Riverside County and the Village at Orange
(800) 800-7821 • www.riversidetransit.com

Route 1

Long Beach to San Clemente via Pacific Coast Hwy



MONDAY - FRIDAY: Northbound TO: Newport Transportation Center or Long Beach

El Camino Real & Avd Santa Margarita	El Camino Real & Avd Pico	Pacific Coast Hwy & Del Obispo	Pacific Coast Hwy & Crown Valley	Laguna Beach Bus Station	Newport Transportation Center	Pacific Coast Hwy & Superior	Pacific Coast Hwy & 1st	Warner & Pacific Coast Hwy	Pacific Coast Hwy & Bolsa	7th & Channel
4:32	4:43	4:56	5:05	5:19	5:35	5:46	5:55	6:07	6:14	6:24
5:13	5:26	5:40	5:50	6:05	6:26	6:38	6:48	7:01	7:09	7:19
5:58	6:11	6:25	6:35	6:50	7:13					
6:27	6:42	6:55	7:05	7:23	7:47	7:59	8:10	8:22	8:30	8:41
6:57	7:13	7:28	7:39	7:58	8:22					
7:29	7:45	8:00	8:11	8:30	8:53	9:07	9:17	9:29	9:38	9:49
8:01	8:17	8:32	8:43	9:02	9:26					
8:30	8:46	9:01	9:12	9:31	9:54	10:08	10:18	10:30	10:39	10:50
9:01	9:17	9:32	9:43	10:02	10:26					
9:29	9:45	10:00	10:11	10:30	10:53	11:07	11:17	11:29	11:38	11:49
9:59	10:14	10:29	10:39	10:59	11:27					
10:26	10:41	10:56	11:06	11:26	11:53	12:09	12:21	12:34	12:43	12:54
10:56	11:11	11:26	11:36	11:56	12:24					
11:25	11:40	11:55	12:05	12:25	12:52	1:08	1:20	1:33	1:42	1:53
11:57	12:12	12:27	12:37	12:57	1:25					
12:25	12:40	12:56	1:06	1:27	1:53	2:08	2:21	2:36	2:47	2:59
12:58	1:13	1:29	1:39	2:00	2:27					
1:28	1:43	1:58	2:08	2:30	2:59	3:16	3:30	3:45	3:56	4:08
2:01	2:16	2:31	2:41	3:03	3:33					
2:31	2:46	3:01	3:11	3:33	4:02	4:20	4:34	4:49	5:00	5:12
3:00	3:16	3:31	3:43	4:06	4:36					
3:31	3:47	4:02	4:14	4:37	5:06	5:25	5:40	5:56	6:07	6:20
4:04	4:20	4:35	4:47	5:10	5:40					
4:40	4:55	5:09	5:21	5:41	6:07	6:23	6:36	6:50	6:59	7:11
5:12	5:27	5:42	5:53	6:13	6:38					
5:42	5:57	6:12	6:23	6:43	7:07	7:20	7:30	7:43	7:51	8:01
6:14	6:29	6:44	6:55	7:15	7:40					
6:51	7:06	7:19	7:28	7:45	8:05	8:18	8:27	8:38	8:46	8:55
7:50	8:05	8:18	8:27	8:44	9:04	9:17	9:26	9:37	9:45	9:54
8:54	9:07	9:19	9:28	9:44	10:04					
10:01	10:11	10:23	10:30	10:46	11:06					

Long Beach to San Clemente via Pacific Coast Hwy

Route 1

MONDAY - FRIDAY: Southbound TO: San Clemente or Dana Point

7th & Channel	Pacific Coast Hwy & 10th	Warner & Pacific Coast Hwy	Pacific Coast Hwy & 1st	Pacific Coast Hwy & Balboa	Newport Transportation Center	Laguna Beach Bus Station	Pacific Coast Hwy & Monarch Bay	Pacific Coast Hwy & Dana Point Harbor	El Camino Real & Avd Pico	El Camino Real & Avd Santa Margarita
					5:41	5:56	6:10	6:19	6:33	6:48
5:29	5:37	5:45	5:53	6:03	6:17	6:34	6:50	6:59	7:14	7:30
5:57	6:05	6:14	6:24	6:34	6:48	7:10	7:28	7:37	7:51	8:09
				6:53	7:08	7:31	7:49	8:01		
6:28	6:36	6:46	6:57	7:08	7:23	7:46	8:04	8:14	8:28	8:45
				7:23	7:38	8:01	8:19	8:31		
					7:50	8:13	8:31	8:41	8:55	9:12
7:11	7:20	7:31	7:44	7:54	8:14	8:38	8:56	9:06	9:20	9:37
					8:44	9:07	9:24	9:33	9:47	10:04
8:15	8:24	8:34	8:47	8:57	9:13	9:36	9:53	10:02	10:16	10:33
					9:44	10:07	10:24	10:33	10:47	11:04
9:15	9:24	9:34	9:47	9:57	10:13	10:36	10:53	11:02	11:16	11:33
					10:44	11:07	11:24	11:33	11:47	12:04
10:16	10:25	10:35	10:48	10:58	11:14	11:37	11:54	12:03	12:17	12:34
					11:46	12:09	12:26	12:35	12:49	1:06
11:14	11:25	11:36	11:49	12:01	12:16	12:40	12:59	1:09	1:23	1:40
					12:48	1:12	1:31	1:41	1:55	2:12
12:16	12:27	12:38	12:51	1:03	1:18	1:42	2:01	2:11	2:25	2:42
					1:50	2:14	2:33	2:43	2:57	3:14
1:17	1:28	1:39	1:53	2:04	2:20	2:45	3:05	3:15	3:30	3:48
					2:52	3:17	3:37	3:47	4:02	4:20
2:19	2:30	2:41	2:55	3:06	3:22	3:47	4:07	4:17	4:32	4:50
					3:54	4:19	4:39	4:49	5:04	5:22
3:21	3:32	3:43	3:57	4:08	4:24	4:49	5:09	5:19	5:34	5:52
					4:56	5:21	5:41	5:51	6:06	6:24
4:23	4:34	4:45	4:59	5:10	5:26	5:51	6:11	6:21	6:36	6:54
					5:59	6:21	6:39	6:48	7:01	7:18
5:28	5:42	5:52	6:05	6:15	6:30	6:52	7:10	7:19	7:32	7:49
					7:10	7:29	7:46	7:54	8:06	8:21
6:52	7:04	7:14	7:25	7:35	7:50	8:09	8:26	8:34	8:46	9:01
7:37	7:47	7:55	8:07	8:16	8:30	8:47	9:04	9:12	9:25	9:40
8:37	8:47	8:55	9:07	9:16	9:30	9:47	10:04	10:12	10:25	10:40

SATURDAY: Northbound TO: Newport Transportation Center or Long Beach

El Camino Real & Avd Santa Margarita	El Camino Real & Avd Pico	Pacific Coast Hwy & Del Obispo	Pacific Coast Hwy & Crown Valley	Laguna Beach Bus Station	Newport Transportation Center	Pacific Coast Hwy & Superior	Pacific Coast Hwy & 1st	Warner & Pacific Coast Hwy	Pacific Coast Hwy & Bolsa	7th & Channel
5:30	5:44	5:58	6:09	6:24	6:43	6:55	7:06	7:18	7:25	7:36
6:28	6:42	6:56	7:07	7:23	7:43	7:56	8:07	8:20	8:31	8:42
7:23	7:37	7:51	8:02	8:21	8:43	8:57	9:08	9:21	9:32	9:43
8:21	8:35	8:50	9:02	9:21	9:43	9:57	10:08	10:21	10:32	10:44
9:21	9:35	9:50	10:02	10:21	10:43	10:57	11:08	11:21	11:32	11:44
10:17	10:32	10:48	10:59	11:19	11:43	11:57	12:08	12:22	12:33	12:45
11:13	11:28	11:43	11:54	12:16	12:43	12:59	1:11	1:26	1:36	1:48
12:13	12:28	12:43	12:54	1:16	1:43	1:59	2:11	2:26	2:36	2:48
1:06	1:21	1:36	1:48	2:15	2:43	2:59	3:12	3:27	3:39	3:51
2:06	2:21	2:36	2:48	3:15	3:43	3:59	4:12	4:27	4:39	4:51
3:07	3:21	3:36	3:48	4:15	4:43	4:58	5:10	5:25	5:35	5:47
4:07	4:21	4:36	4:48	5:15	5:43	5:58	6:10	6:25	6:35	6:47
5:09	5:23	5:38	5:49	6:15	6:43	6:58	7:10	7:25	7:35	7:46
6:18	6:32	6:47	6:57	7:20	7:43	7:57	8:08	8:21	8:30	8:41
7:22	7:35	7:50	7:59	8:21	8:45					

SATURDAY: Southbound TO: San Clemente

7th & Channel	Pacific Coast Hwy & 10th	Warner & Pacific Coast Hwy	Pacific Coast Hwy & 1st	Pacific Coast Hwy & Balboa	Newport Transportation Center	Laguna Beach Bus Station	Pacific Coast Hwy & Monarch Bay	Pacific Coast Hwy & Dana Point Harbor	El Camino Real & Avd Pico	El Camino Real & Avd Santa Margarita
5:25	5:33	5:42	5:53	6:02	6:15	6:34	6:50	6:59	7:10	7:27
6:20	6:28	6:37	6:50	7:00	7:15	7:36	7:53	8:03	8:16	8:33
7:20	7:28	7:37	7:50	8:00	8:15	8:36	8:53	9:03	9:16	9:33
8:19	8:28	8:37	8:50	9:00	9:15	9:37	9:55	10:05	10:19	10:37
9:17	9:26	9:36	9:49	10:00	10:15	10:38	10:56	11:07	11:21	11:40
10:14	10:23	10:33	10:48	11:00	11:15	11:41	12:02	12:13	12:27	12:46
11:09	11:19	11:31	11:47	11:59	12:15	12:44	1:05	1:15	1:30	1:48
12:09	12:19	12:31	12:47	12:59	1:15	1:44	2:05	2:15	2:30	2:48
1:09	1:19	1:31	1:47	1:59	2:15	2:44	3:05	3:15	3:30	3:48
2:10	2:21	2:32	2:47	2:59	3:15	3:47	4:10	4:20	4:34	4:52
3:10	3:21	3:32	3:47	3:59	4:15	4:47	5:10	5:20	5:34	5:52
4:10	4:21	4:32	4:47	4:59	5:15	5:43	6:06	6:16	6:30	6:48
5:09	5:20	5:32	5:47	5:59	6:15	6:40	7:00	7:09	7:23	7:41
6:15	6:24	6:36	6:50	7:00	7:15	7:37	7:54	8:03	8:17	8:34
7:17	7:26	7:36	7:50	8:00	8:15	8:36	8:52	9:01	9:14	9:31

Route 1

Long Beach to San Clemente via Pacific Coast Hwy

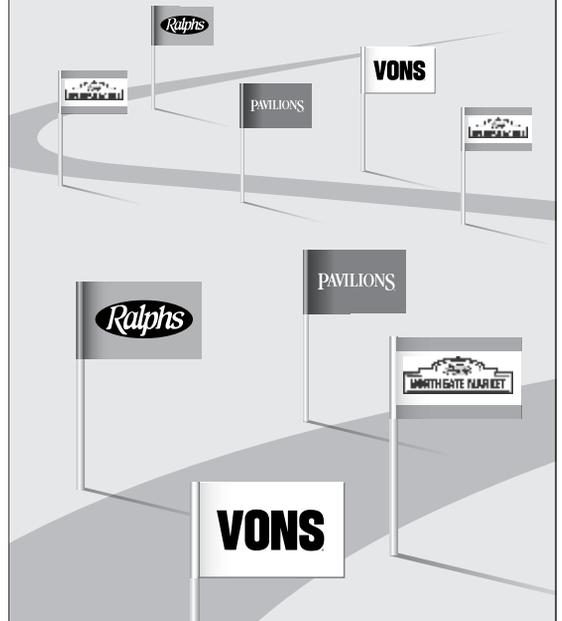
SUNDAY AND HOLIDAY: Northbound TO: Newport Transportation Center or Long Beach

El Camino Real & Avd Santa Margarita	El Camino Real & Avd Pico	Pacific Coast Hwy & Del Obispo	Pacific Coast Hwy & Crown Valley	Laguna Beach Bus Station	Newport Transportation Center	Pacific Coast Hwy & Superior	Pacific Coast Hwy & 1st	Warner & Pacific Coast Hwy	Pacific Coast Hwy & Bolsa	7th & Channel
5:34	5:47	6:01	6:11	6:27	6:48	7:00	7:10	7:24	7:34	7:45
6:34	6:47	7:01	7:11	7:27	7:48	8:00	8:10	8:24	8:33	8:44
7:34	7:47	8:01	8:11	8:27	8:48	9:01	9:11	9:25	9:34	9:45
8:33	8:46	9:00	9:10	9:27	9:48	10:01	10:11	10:26	10:37	10:47
9:26	9:39	9:53	10:03	10:20	10:44	11:00	11:11	11:27	11:38	11:49
10:25	10:38	10:52	11:02	11:19	11:43	11:57	12:09	12:25	12:35	12:47
11:18	11:32	11:48	11:59	12:18	12:42	12:57	1:10	1:27	1:39	1:50
12:12	12:26	12:42	12:53	1:14	1:41	1:57	2:11	2:28	2:40	2:51
1:10	1:24	1:40	1:51	2:15	2:41	2:57	3:11	3:28	3:39	3:52
2:11	2:25	2:41	2:52	3:16	3:42	3:59	4:13	4:29	4:40	4:52
3:10	3:24	3:40	3:52	4:17	4:43	4:58	5:11	5:28	5:38	5:48
4:13	4:28	4:42	4:54	5:17	5:43	5:57	6:10	6:27	6:37	6:47
5:15	5:30	5:44	5:55	6:17	6:43	6:57	7:10	7:26	7:36	7:46
6:19	6:34	6:48	6:59	7:21	7:43	7:56	8:07	8:21	8:31	8:41
7:21	7:36	7:51	8:02	8:22	8:45					

SUNDAY AND HOLIDAY: Southbound TO: San Clemente

7th & Channel	Pacific Coast Hwy & 10th	Warner & Pacific Coast Hwy	Pacific Coast Hwy & 1st	Pacific Coast Hwy & Balboa	Newport Transportation Center	Laguna Beach Bus Station	Pacific Coast Hwy & Monarch Bay	Pacific Coast Hwy & Dana Point Harbor	El Camino Real & Avd Pico	El Camino Real & Avd Santa Margarita
5:23	5:31	5:39	5:49	5:59	6:11	6:28	6:41	6:49	7:02	7:16
6:16	6:24	6:32	6:42	6:52	7:05	7:22	7:38	7:47	8:00	8:17
7:14	7:22	7:30	7:41	7:51	8:06	8:25	8:42	8:51	9:04	9:22
8:16	8:24	8:32	8:43	8:53	9:07	9:27	9:46	9:55	10:08	10:26
9:14	9:23	9:32	9:44	9:55	10:09	10:29	10:48	10:57	11:10	11:28
10:16	10:25	10:34	10:46	10:57	11:11	11:31	11:50	11:59	12:13	12:31
11:17	11:26	11:35	11:47	11:58	12:12	12:33	12:53	1:02	1:16	1:35
12:13	12:23	12:33	12:46	12:58	1:13	1:44	2:08	2:18	2:29	2:52
1:08	1:18	1:30	1:44	1:57	2:14	2:45	3:09	3:19	3:34	3:53
2:06	2:16	2:29	2:46	2:59	3:15	3:46	4:11	4:21	4:35	4:54
3:08	3:18	3:30	3:46	3:59	4:15	4:46	5:11	5:20	5:32	5:49
4:08	4:18	4:30	4:46	4:59	5:15	5:41	6:02	6:11	6:23	6:39
5:12	5:22	5:34	5:48	6:00	6:15	6:38	6:57	7:05	7:17	7:32
6:15	6:25	6:36	6:50	7:02	7:15	7:36	7:54	8:02	8:13	8:28
7:19	7:29	7:39	7:51	8:02	8:15	8:31	8:47	8:54	9:05	9:20

Wherever you get groceries you can buy your bus pass!



The math is quite simple. When you use a bus pass instead of paying cash you save money. And now you can pick one up wherever you buy groceries. Ralphs. Vons. Pavilions. Northgate Market. There are over 200+ locations. Surely there's one just around the corner from you!

For a list of locations, visit octa.net/buyapass

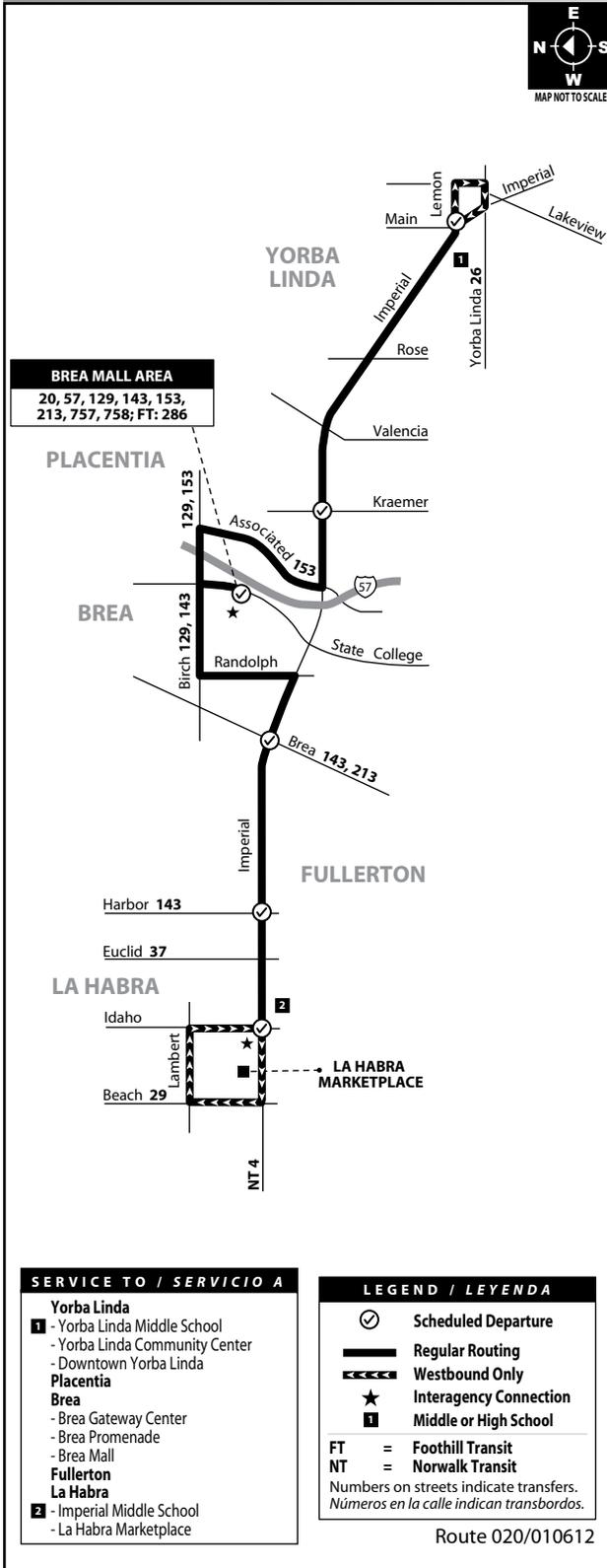


NOTE: No weekend service.

NOTA: No hay servicio los fines de semana.

La Habra to Yorba Linda via Imperial Hwy

Route 20



MONDAY - FRIDAY: Eastbound TO: Yorba Linda

Imperial & Idaho	Imperial & Harbor	Imperial & Brea	Brea Mall	Imperial & Kraemer	Lemon & Main
6:18	6:21	6:29	6:34	6:45	6:56
7:58	8:05	8:11	8:18	8:27	8:36
9:38	9:45	9:51	9:58	10:07	10:16
11:18	11:25	11:31	11:38	11:47	11:56
12:58	1:02	1:09	1:15	1:23	1:33
2:38	2:42	2:49	2:55	3:03	3:13
4:18	4:22	4:29	4:35	4:43	4:53
5:58	6:02	6:09	6:15	6:23	6:33

EASTBOUND NOTE/NOTA HACIA EL ESTE:

Eastbound passengers arriving on Norwalk Transit System buses should transfer to Eastbound Route 20 bus at Beach and Imperial (adjacent to Denny's Restaurant).

Pasajeros viajando hacia el este llegando en autobuses del Sistema de Tránsito de Norwalk deben transferir al autobús de la Ruta 20 hacia el este en Beach e Imperial (adjunto al restaurante Denny's).

MONDAY - FRIDAY: Westbound TO: La Habra

Lemon & Main	Imperial & Kraemer	Brea Mall	Imperial & Brea	Imperial & Harbor	Imperial & Idaho
5:35	5:46	5:52	6:00	6:05	6:17
7:09	7:22	7:29	7:37	7:43	7:57
8:49	9:02	9:09	9:17	9:23	9:37
10:29	10:42	10:49	10:57	11:03	11:17
12:03	12:18	12:26	12:33	12:39	12:57
1:43	1:58	2:06	2:13	2:19	2:37
3:23	3:38	3:46	3:53	3:59	4:17
5:02	5:19	5:27	5:34	5:40	5:57
6:42	6:59	7:07	7:14	7:20	7:37

WESTBOUND NOTE/NOTA HACIA EL OESTE:

Westbound Route 20 buses arrive at Imperial and Idaho (adjacent to Banco Popular) five minutes after times shown at Imperial and Harbor. Passengers transferring to Norwalk Transit System buses should transfer at this location.

Los autobuses de la Ruta 20 hacia el oeste llegan a Imperial e Idaho (adjunto al Banco Popular) cinco minutos después de las horas mostrado en Imperial y Harbor. Los pasajeros en tránsito a los autobuses del Sistema de Tránsito de Norwalk deben transferir en esta ubicación.

TRANSFER NOTE/LA TRANSFERENCIA DE LA NOTA:

Passengers transferring between OCTA Routes 20 and 29 should transfer at Beach and Imperial (adjacent to Denny's Restaurant). At this location, Route 20 will be completing the turn around loop of its westbound trip, but passengers will be able to board the bus, ride around the loop and then continue eastward.

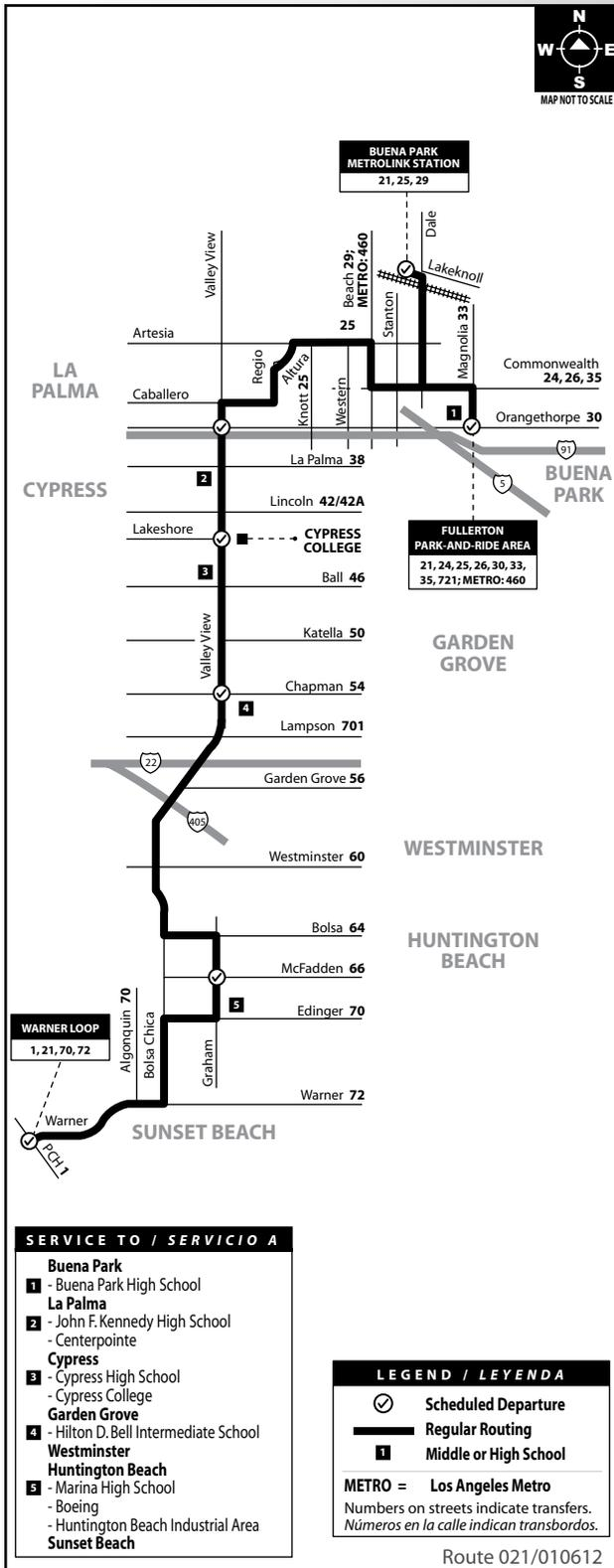
Los pasajeros en tránsito entre las Rutas 20 y 29 de OCTA deben transferir en Beach e Imperial (al lado del restaurant Denny's). En este destino, la Ruta 20 estará completando la vuelta de bucle de su viaje hacia el oeste, pero los pasajeros podrán subir al autobús, viajar alrededor del bucle y luego continuar hacia el este.

Route 21

Fullerton to Huntington Beach via Valley View St / Bolsa Chica Rd

NOTE: No weekend or midday service.

NOTA: No hay servicio los fines de semana o el servicio del mediodía.



MONDAY - FRIDAY: Northbound TO: Fullerton

Warner & Pacific Coast Hwy	Graham & McFadden	Valley View & Chapman	Cypress College	Valley View & Orangethorpe	Buena Park Metrolink Station	Fullerton Park-and-Ride
5:39	5:48	6:00	6:08	6:17	6:34	6:43
6:28	6:38	6:52	7:00	7:08	7:27	7:38
7:31	7:41	7:55	8:03	8:11	8:30	8:41
8:35	8:46	8:59	9:08	9:15	9:34	9:43
2:34	2:46	3:02	3:12	3:20	3:36	3:45
3:34	3:46	4:02	4:12	4:20	4:36	4:45
4:34	4:46	5:02	5:12	5:20	5:36	5:45
5:46	5:57	6:10	6:18	6:26	6:42	6:51
6:38	6:49	7:02	7:10	7:18	7:34	7:43
7:38	7:48	7:59	8:05	8:11	8:25	8:33

MONDAY - FRIDAY: Southbound TO: Huntington Beach

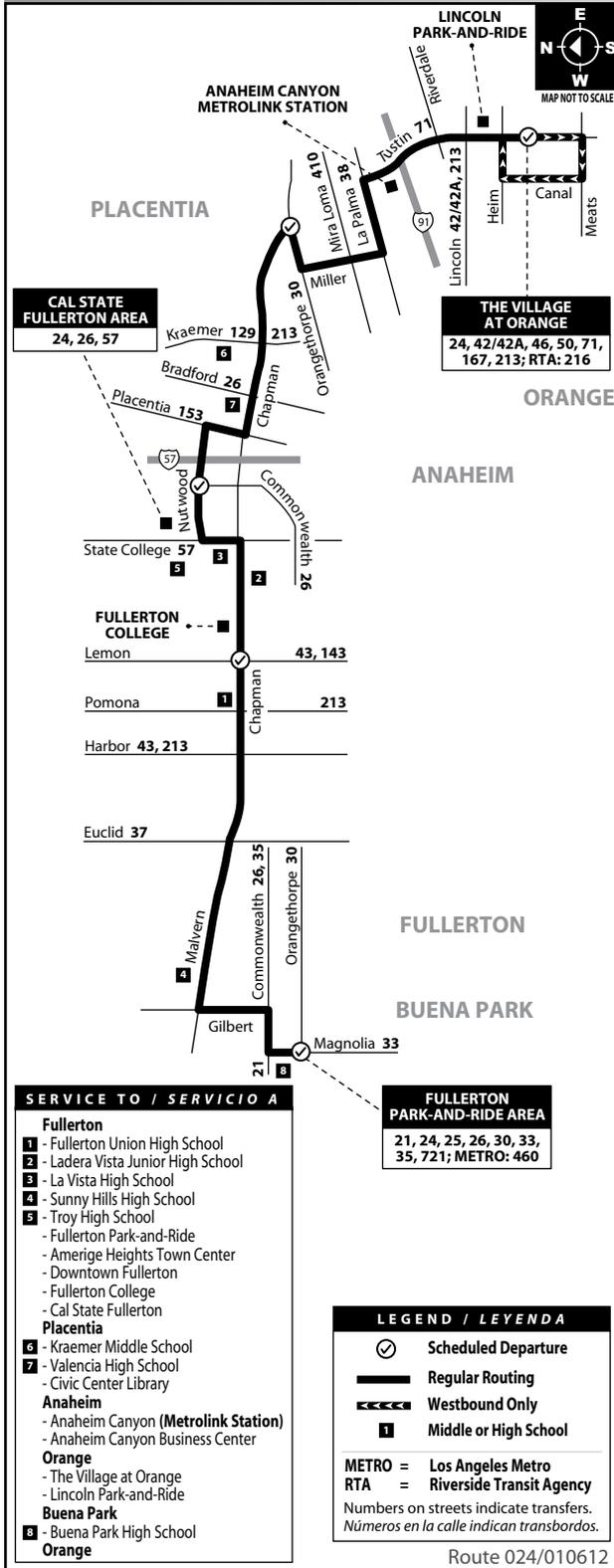
Fullerton Park-and-Ride	Buena Park Metrolink Station	Valley View & Orangethorpe	Cypress College	Valley View & Chapman	Graham & McFadden	Warner & Pacific Coast Hwy
5:16	5:23	5:40	5:46	5:55	6:06	6:17
6:10	6:18	6:36	6:44	6:54	7:10	7:21
7:11	7:19	7:37	7:45	7:55	8:11	8:22
8:10	8:20	8:42	8:53	9:06	9:19	9:29
9:10	9:20	9:42	9:53	10:06	10:19	10:29
3:12	3:21	3:40	3:48	3:58	4:13	4:24
4:25	4:34	4:53	5:01	5:11	5:26	5:37
5:13	5:22	5:40	5:47	5:56	6:11	6:21
6:17	6:26	6:44	6:51	7:00	7:15	7:25
7:13	7:23	7:40	7:46	7:54	8:04	8:13
8:10	8:20	8:37	8:43	8:51	9:01	9:10

NOTE: No weekend service.

NOTA: No hay servicio los fines de semana.

Fullerton to Orange via Malvern Ave / Chapman Ave / Tustin Ave

Route 24



MONDAY - FRIDAY: Eastbound TO: Orange

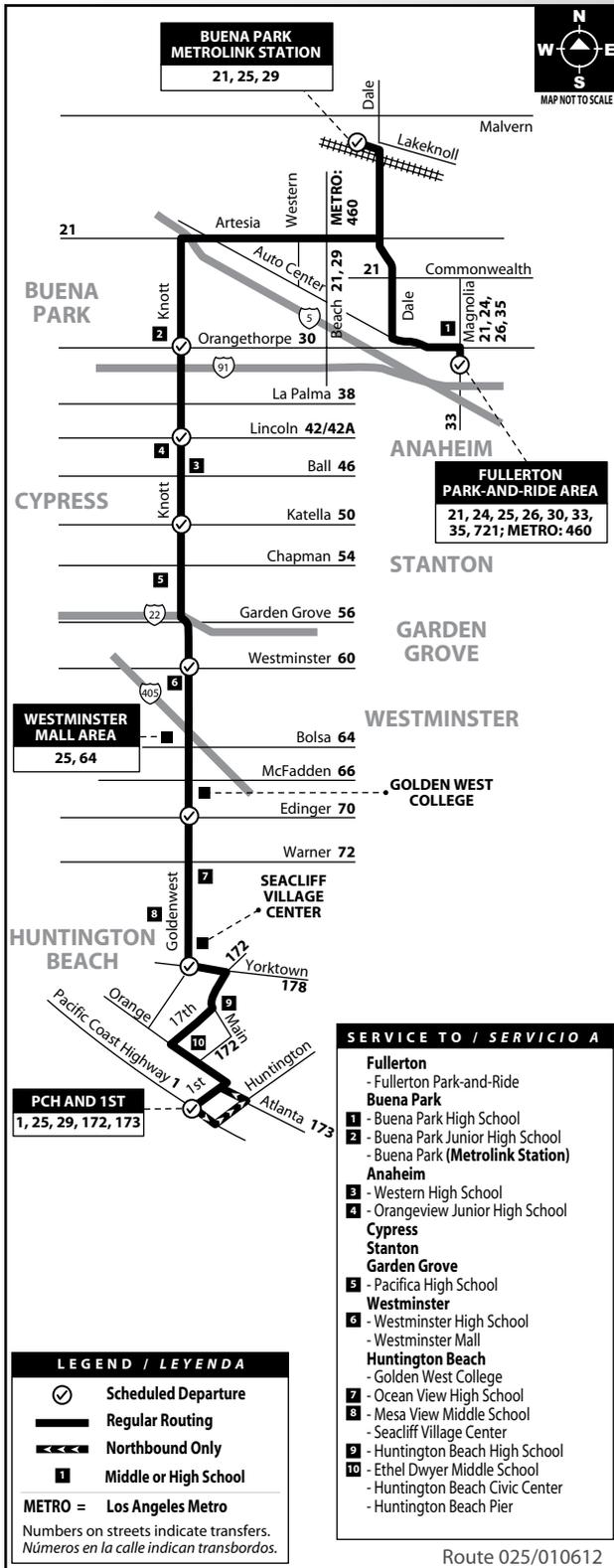
Fullerton Park-and-Ride	Chapman & Lemon	Nutwood & Commonwealth	Orangethorpe & Chapman	The Village at Orange
5:00	5:15	5:22	5:30	5:43
6:00	6:15	6:22	6:30	6:43
6:57	7:18	7:27	7:38	7:52
7:47	8:08	8:17	8:28	8:42
8:50	9:11	9:20	9:31	9:45
9:57	10:15	10:25	10:35	10:49
10:57	11:15	11:25	11:35	11:49
12:03	12:21	12:31	12:41	12:55
1:03	1:21	1:31	1:41	1:55
2:11	2:29	2:39	2:49	3:03
2:49	3:09	3:24	3:35	3:51
3:57	4:17	4:32	4:43	4:59
5:04	5:24	5:34	5:43	5:58
6:00	6:17	6:26	6:35	6:47
7:06	7:23	7:32	7:41	7:53
8:00	8:17	8:26	8:35	8:47
9:00	9:17	9:26	9:35	9:47

MONDAY - FRIDAY: Westbound TO: Fullerton Park-and-Ride

The Village at Orange	Chapman & Orangethorpe	Nutwood & Commonwealth	Chapman & Lemon	Fullerton Park-and-Ride
4:55	5:08	5:16	5:24	5:39
5:57	6:17	6:27	6:38	6:59
7:00	7:18	7:29	7:37	7:54
8:03	8:21	8:32	8:40	8:57
8:51	9:09	9:20	9:28	9:45
9:54	10:12	10:23	10:31	10:48
10:58	11:16	11:27	11:37	11:54
11:58	12:16	12:27	12:37	12:54
1:04	1:21	1:31	1:42	2:02
2:05	2:22	2:32	2:43	3:03
3:12	3:31	3:44	3:54	4:16
4:00	4:19	4:32	4:42	5:04
5:08	5:27	5:38	5:48	6:05
6:07	6:26	6:37	6:47	7:04
6:59	7:17	7:25	7:33	7:48
8:03	8:21	8:29	8:37	8:52

Route 25

Fullerton to Huntington Beach via Knott Ave / Goldenwest St



MONDAY - FRIDAY: Northbound TO: Fullerton Park-and-Ride

Pacific Coast Hwy & 1st	Goldenwest & Yorktown	Goldenwest & Edinger	Goldenwest & Westminster	Knott & Katella	Knott & Lincoln	Knott & Orangethorpe	Buena Park Metrolink Station	Fullerton Park-and-Ride
4:53	5:05	5:15	5:23	5:36	5:45	5:52	6:02	6:11
							6:05	6:15
5:38	5:50	6:00	6:08	6:21	6:30	6:37	6:47	6:56
							6:52	7:02
6:22	6:35	6:45	6:53	7:06	7:15	7:22	7:34	7:43
							7:41	7:51
7:07	7:20	7:30	7:38	7:51	8:01	8:09	8:23	8:32
							8:32	8:42
7:50	8:04	8:15	8:23	8:37	8:48	8:56	9:10	9:19
8:35	8:49	9:00	9:08	9:22	9:31	9:39	9:51	10:00
9:20	9:34	9:45	9:53	10:07	10:16	10:24	10:36	10:45
10:05	10:19	10:30	10:38	10:52	11:01	11:09	11:21	11:30
10:50	11:04	11:15	11:23	11:37	11:46	11:54	12:06	12:15
11:35	11:49	12:00	12:08	12:22	12:31	12:39	12:51	1:00
12:20	12:34	12:45	12:53	1:07	1:16	1:24	1:36	1:45
1:02	1:16	1:28	1:38	1:52	2:02	2:10	2:21	2:31
1:47	2:01	2:13	2:23	2:37	2:47	2:55	3:06	3:16
2:39	2:52	3:04	3:13	3:27	3:37	3:45	3:56	4:05
							4:11	4:21
3:20	3:35	3:47	3:57	4:12	4:22	4:30	4:41	4:50
							4:47	4:57
							5:17	5:27
4:03	4:18	4:30	4:40	4:55	5:05	5:13	5:24	5:33
							5:52	6:02
4:48	5:02	5:14	5:26	5:43	5:54	6:03	6:15	6:24
5:31	5:45	5:58	6:08	6:23	6:34	6:43	6:56	7:05
6:19	6:32	6:44	6:53	7:07	7:17	7:25	7:36	7:45
7:22	7:35	7:45	7:53	8:05	8:14	8:22	8:31	8:40
8:22	8:35	8:45	8:53	9:05	9:14	9:22	9:31	9:40
9:35	9:46	9:56	10:03	10:12	10:20	10:26	10:34	10:43

Route 025/010612

Fullerton to Huntington Beach
via Knott Ave / Goldenwest St

Route 25

MONDAY - FRIDAY: Southbound
TO: Huntington Beach

Fullerton Park-and-Ride	Buena Park Metrolink Station	Knott & Orangethorpe	Knott & Lincoln	Knott & Katella	Goldenwest & Westminster	Goldenwest & Edinger	Goldenwest & Yorktown	Pacific Coast Hwy & 1st
4:41	4:50	5:01	5:07	5:16	5:27	5:34	5:43	5:51
5:29	5:38	5:49	5:56	6:05	6:17	6:24	6:34	6:44
5:50	6:00							
6:11	6:20	6:31	6:39	6:48	7:02	7:10	7:22	7:33
6:27	6:37							
6:54	7:03	7:14	7:22	7:31	7:47	7:59	8:11	8:25
7:10	7:20							
7:41	7:50	8:01	8:09	8:18	8:34	8:43	8:55	9:07
8:12	8:22							
8:23	8:32	8:45	8:55	9:06	9:21	9:30	9:42	9:54
8:50	9:00							
9:05	9:14	9:31	9:41	9:52	10:07	10:16	10:28	10:40
9:49	9:58	10:15	10:25	10:36	10:51	11:00	11:12	11:24
10:38	10:47	11:01	11:10	11:20	11:35	11:44	11:56	12:08
11:22	11:31	11:45	11:54	12:04	12:19	12:28	12:40	12:52
12:06	12:15	12:29	12:38	12:48	1:03	1:12	1:24	1:36
12:53	1:02	1:14	1:23	1:33	1:47	1:56	2:08	2:19
1:38	1:47	1:59	2:08	2:18	2:32	2:41	2:52	3:04
2:23	2:32	2:44	2:53	3:03	3:17	3:26	3:38	3:49
3:08	3:17	3:29	3:38	3:48	4:02	4:11	4:23	4:34
3:53	4:02	4:14	4:23	4:33	4:47	4:56	5:08	5:19
4:22	4:32							
4:32	4:41	4:57	5:07	5:18	5:32	5:41	5:52	6:03
5:02	5:12							
5:17	5:26	5:42	5:52	6:03	6:17	6:26	6:37	6:48
5:37	5:47							
6:06	6:15	6:29	6:37	6:49	7:02	7:11	7:23	7:34
6:34	6:44							
6:57	7:06	7:19	7:26	7:35	7:47	7:54	8:04	8:13
7:45	7:54	8:06	8:13	8:21	8:32	8:39	8:48	8:57
8:48	8:57	9:08	9:14	9:21	9:32	9:39	9:48	9:57
9:47	9:56	10:07	10:13	10:20	10:31	10:38	10:47	10:56

SAT, SUN and HOLIDAY: Northbound
TO: Fullerton Park-and-Ride

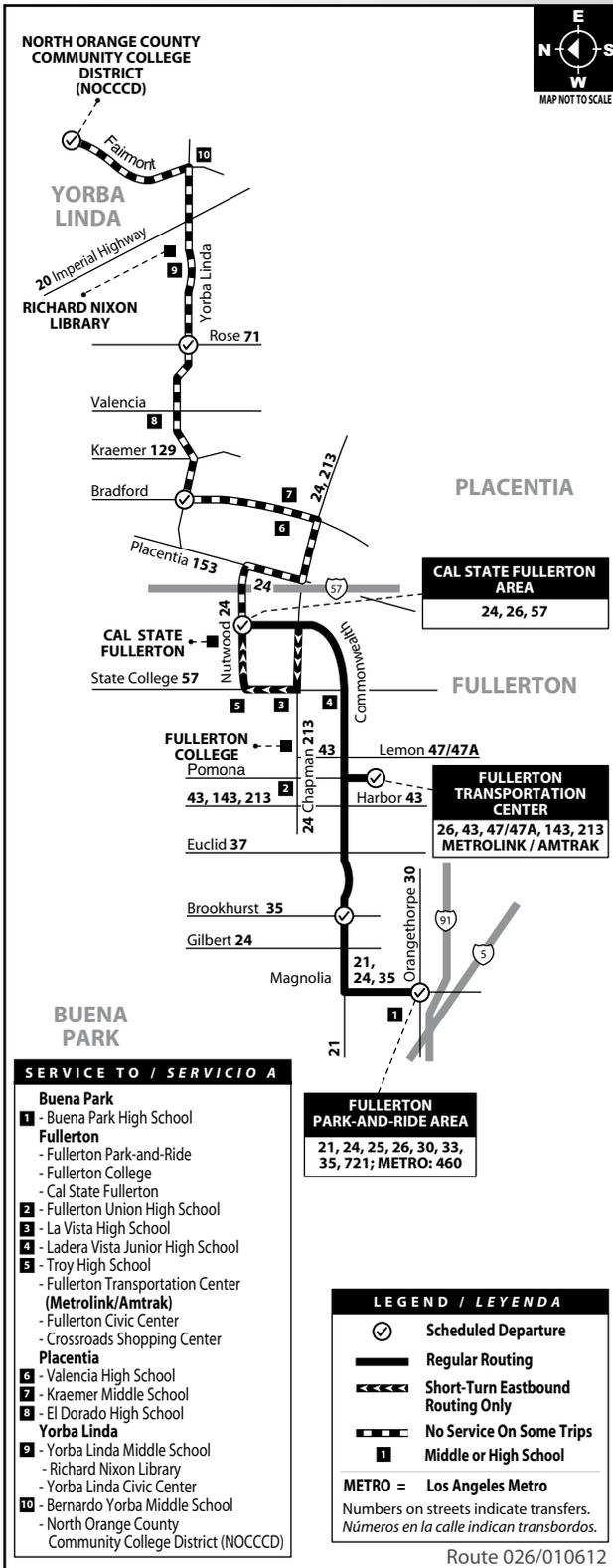
Pacific Coast Hwy & 1st	Goldenwest & Yorktown	Goldenwest & Edinger	Goldenwest & Westminster	Knott & Katella	Knott & Lincoln	Knott & Orangethorpe	Buena Park Metrolink Station	Fullerton Park-and-Ride
7:53	8:04	8:15	8:22	8:31	8:39	8:45	8:56	9:06
8:52	9:03	9:14	9:21	9:30	9:38	9:45	9:56	10:06
9:50	10:03	10:14	10:24	10:35	10:43	10:50	11:01	11:11
10:50	11:03	11:14	11:24	11:35	11:43	11:50	12:01	12:11
11:50	12:03	12:14	12:24	12:35	12:43	12:50	1:01	1:11
12:50	1:03	1:14	1:24	1:35	1:43	1:50	2:01	2:11
1:50	2:03	2:14	2:24	2:35	2:43	2:50	3:01	3:11
2:50	3:03	3:14	3:24	3:35	3:43	3:50	4:00	4:10
3:52	4:03	4:14	4:24	4:35	4:43	4:50	5:00	5:10
4:52	5:03	5:14	5:24	5:35	5:43	5:50	6:00	6:10
5:54	6:05	6:16	6:24	6:34	6:40	6:45	6:55	7:05

SAT, SUN and HOLIDAY: Southbound
TO: Huntington Beach

Fullerton Park-and-Ride	Buena Park Metrolink Station	Knott & Orangethorpe	Knott & Lincoln	Knott & Katella	Goldenwest & Westminster	Goldenwest & Edinger	Goldenwest & Yorktown	Pacific Coast Hwy & 1st
7:20	7:29	7:41	7:47	7:55	8:04	8:14	8:25	8:36
8:17	8:26	8:38	8:45	8:53	9:04	9:14	9:26	9:39
9:17	9:26	9:38	9:45	9:53	10:04	10:14	10:26	10:39
10:17	10:26	10:38	10:45	10:53	11:04	11:14	11:26	11:39
11:17	11:26	11:38	11:45	11:53	12:04	12:14	12:26	12:39
12:21	12:30	12:42	12:49	12:57	1:07	1:14	1:26	1:39
1:22	1:31	1:42	1:49	1:57	2:07	2:14	2:26	2:39
2:22	2:31	2:42	2:49	2:57	3:07	3:14	3:26	3:39
3:22	3:31	3:42	3:49	3:57	4:07	4:14	4:26	4:39
4:23	4:32	4:43	4:50	4:57	5:07	5:14	5:25	5:40
5:24	5:33	5:44	5:50	5:57	6:07	6:14	6:25	6:40
6:24	6:33	6:44	6:50	6:57	7:07	7:14	7:25	7:40

Route 26

Fullerton to Yorba Linda
via Commonwealth Ave / Yorba Linda Ave



MONDAY - FRIDAY: Eastbound
TO: Cal State Fullerton or Yorba Linda

Fullerton Park-and-Ride	Commonwealth & Brookhurst	Fullerton Transportation Center	Commonwealth & Nutwood	Bradford & Yorba Linda	Yorba Linda & Rose	NOCCCD
5:05	5:10	5:20	5:32	5:44	5:49	6:04
6:05	6:10	6:20	6:32	6:44	6:49	7:03
6:26	6:31	6:41	6:56			
6:51	6:59	7:11	7:23	7:35	7:40	7:59
7:16	7:24	7:36	7:51			
7:49	7:57	8:07	8:19	8:31	8:36	8:55
8:25	8:33	8:43	8:58			
8:50	8:58	9:07	9:19	9:31	9:36	9:55
9:22	9:29	9:39	9:54			
9:50	9:58	10:07	10:19	10:29	10:34	10:55
10:22	10:30	10:39	10:54			
10:50	10:58	11:07	11:19	11:31	11:36	11:55
11:20	11:28	11:39	11:56			
11:48	11:56	12:07	12:21	12:34	12:41	12:59
12:18	12:26	12:37	12:54			
12:48	12:56	1:07	1:21	1:34	1:41	1:58
1:18	1:26	1:37	1:54			
1:48	1:56	2:07	2:19	2:31	2:38	2:58
2:19	2:26	2:37	2:54			
2:47	2:55	3:06	3:20	3:33	3:40	3:55
3:18	3:26	3:37	3:54			
3:49	3:56	4:07	4:19	4:30	4:37	4:56
4:22	4:30	4:41	4:58			
4:52	5:00	5:11	5:25	5:36	5:41	6:00
5:21	5:28	5:40	5:51	6:00	6:05	6:18
6:29	6:36	6:45	6:56	7:05	7:10	7:23
7:24	7:31	7:40	7:51	8:00	8:05	8:18
8:39	8:46	8:55	9:06	9:15	9:20	9:33
9:51	9:57	10:05	10:16	10:25	10:30	10:43

Fullerton to Yorba Linda
via Commonwealth Ave / Yorba Linda Ave

Route 26

MONDAY - FRIDAY: Westbound
TO: Fullerton Park-and-Ride

NOCCD	Yorba Linda & Rose	Bradford & Yorba Linda	Commonwealth & Nutwood	Fullerton Transportation Center	Commonwealth & Brookhurst	Fullerton Park-and-Ride
5:11	5:21	5:26	5:37	5:45	5:53	6:03
			6:07	6:15	6:23	6:33
6:15	6:25	6:30	6:41	6:49	6:57	7:07
			7:11	7:19	7:27	7:38
7:08	7:22	7:29	7:42	7:50	7:58	8:09
			8:12	8:20	8:28	8:39
8:10	8:24	8:31	8:44	8:52	9:00	9:11
			9:12	9:20	9:28	9:39
9:06	9:20	9:27	9:40	9:48	9:56	10:07
			10:10	10:18	10:26	10:37
10:06	10:20	10:27	10:40	10:48	10:56	11:07
			11:10	11:18	11:26	11:37
11:06	11:20	11:27	11:40	11:48	11:56	12:07
			12:10	12:18	12:26	12:37
12:06	12:20	12:27	12:40	12:48	12:56	1:07
			1:05	1:15	1:23	1:34
1:08	1:21	1:29	1:38	1:48	1:57	2:08
			2:06	2:16	2:25	2:36
2:06	2:19	2:27	2:37	2:47	2:56	3:07
			3:08	3:18	3:27	3:38
3:02	3:15	3:23	3:34	3:48	3:57	4:08
			4:05	4:19	4:28	4:39
4:01	4:16	4:24	4:34	4:48	4:57	5:08
			5:04	5:18	5:27	5:38
5:02	5:17	5:25	5:37	5:53	6:02	6:13
6:18	6:30	6:37	6:48	7:00	7:08	7:16
7:29	7:41	7:47	7:57	8:05	8:13	8:21
8:39	8:51	8:57	9:07	9:15	9:23	9:31
9:54	10:06	10:12	10:22	10:30	10:38	10:46

SAT, SUN and HOLIDAY: Eastbound
TO: Yorba Linda

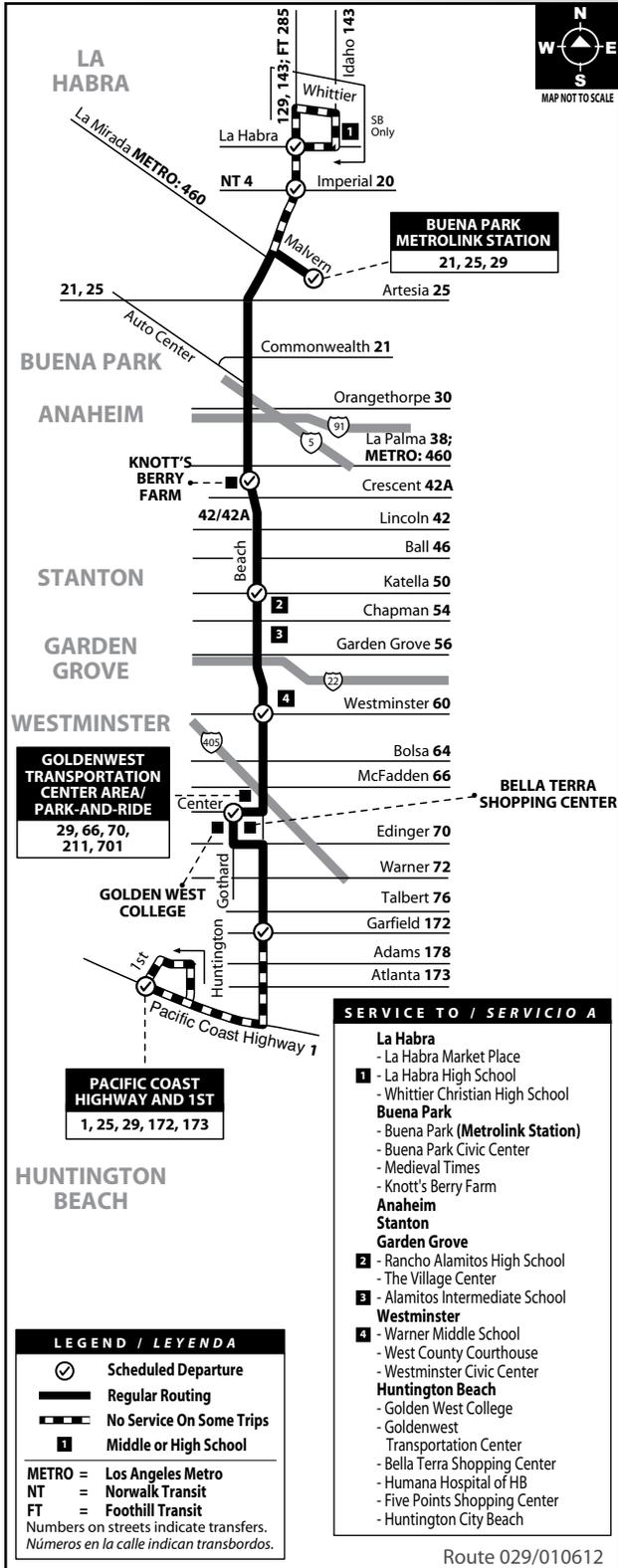
Fullerton Park-and-Ride	Commonwealth & Brookhurst	Fullerton Transportation Center	Commonwealth & Nutwood	Bradford & Yorba Linda	Yorba Linda & Rose	NOCCD
8:20	8:28	8:33	8:42	8:52	8:58	9:13
9:20	9:28	9:33	9:42	9:52	9:58	10:13
10:20	10:28	10:34	10:44	10:53	11:00	11:14
11:20	11:28	11:34	11:44	11:53	12:00	12:14
12:20	12:28	12:34	12:44	12:53	1:00	1:14
1:20	1:28	1:34	1:44	1:53	2:00	2:14
2:20	2:28	2:34	2:44	2:53	3:00	3:14
3:20	3:27	3:32	3:41	3:51	3:57	4:10
4:20	4:27	4:32	4:41	4:51	4:57	5:10
5:20	5:27	5:32	5:41	5:51	5:57	6:10
6:25	6:32	6:37	6:46	6:56	7:02	7:15

SAT, SUN and HOLIDAY: Westbound
TO: Fullerton Park-and-Ride

NOCCD	Yorba Linda & Rose	Bradford & Yorba Linda	Commonwealth & Nutwood	Fullerton Transportation Center	Commonwealth & Brookhurst	Fullerton Park-and-Ride
7:44	7:56	8:01	8:07	8:17	8:25	8:33
8:44	8:56	9:01	9:07	9:17	9:25	9:33
9:44	9:56	10:01	10:07	10:17	10:25	10:33
10:46	10:58	11:03	11:09	11:19	11:27	11:35
11:42	11:57	12:02	12:09	12:18	12:26	12:34
12:42	12:57	1:02	1:09	1:18	1:26	1:34
1:42	1:54	1:59	2:06	2:18	2:26	2:34
2:42	2:53	2:59	3:05	3:15	3:24	3:32
3:42	3:53	3:59	4:05	4:15	4:24	4:32
4:42	4:53	4:59	5:05	5:15	5:24	5:32
5:42	5:53	5:59	6:05	6:15	6:24	6:32

Route 29

La Habra to Huntington Beach via Beach Blvd



MONDAY - FRIDAY: Northbound TO: Buena Park or La Habra

Pacific Coast Hwy & 1st	Beach & Garfield	Center & Gothard	Beach & Westminster	Beach & Katella	Knott's Berry Farm	Buena Park Metrolink Station	Beach & Imperial	Beach & La Habra
4:00	4:09	4:21	4:30	4:40	4:49	5:06	5:09
4:31	4:40	4:52	5:01	5:11	5:20	5:33
4:54	5:06	5:20	5:31	5:43	5:54	6:13	6:17
5:24	5:36	5:50	6:01	6:13	6:24	6:37
5:38	5:50	6:08	6:21	6:32	6:43	7:05	7:10
5:58	6:10	6:28	6:41	6:52	7:03	7:16
6:18	6:30	6:48	7:01	7:12	7:23	7:45	7:50
6:41	6:53	7:10	7:21	7:33	7:46	8:00
7:01	7:13	7:30	7:41	7:53	8:06	8:28	8:33
7:20	7:32	7:50	8:01	8:13	8:26	8:40
7:40	7:52	8:10	8:21	8:33	8:46	9:08	9:13
8:00	8:12	8:30	8:41	8:53	9:06	9:20
8:21	8:31	8:49	9:01	9:13	9:25	9:45	9:50
8:41	8:51	9:09	9:21	9:33	9:45	9:59
8:59	9:11	9:29	9:41	9:53	10:05	10:25	10:30
9:18	9:30	9:48	10:01	10:13	10:25	10:41
9:37	9:49	10:07	10:21	10:35	10:47	11:07	11:13
9:57	10:09	10:27	10:41	10:55	11:08	11:24
10:17	10:29	10:47	11:01	11:15	11:28	11:48	11:54
10:35	10:47	11:07	11:21	11:35	11:48	12:04
10:56	11:08	11:28	11:41	11:55	12:08	12:28	12:34
11:14	11:27	11:48	12:01	12:15	12:28	12:44
11:31	11:44	12:07	12:21	12:35	12:48	1:08	1:13
11:51	12:04	12:27	12:41	12:55	1:08	1:24
12:14	12:27	12:48	1:01	1:14	1:27	1:47	1:52
12:33	12:46	1:07	1:20	1:33	1:46	2:02
12:53	1:06	1:26	1:39	1:52	2:06	2:28	2:33
1:12	1:25	1:45	1:58	2:11	2:25	2:42
1:29	1:42	2:02	2:16	2:29	2:45	3:07	3:12
1:46	1:58	2:20	2:34	2:50	3:06	3:23
2:04	2:16	2:39	2:54	3:10	3:26	3:49	3:55
2:23	2:36	2:59	3:14	3:30	3:46	4:03
2:46	2:59	3:20	3:35	3:51	4:07	4:30	4:36
3:07	3:20	3:41	3:56	4:12	4:28	4:44
3:29	3:42	4:03	4:18	4:34	4:48	5:13	5:19
3:52	4:05	4:26	4:40	4:56	5:10	5:26
4:14	4:27	4:47	5:01	5:15	5:29	5:54	6:00
4:34	4:47	5:08	5:22	5:36	5:50	6:06
4:54	5:07	5:28	5:42	5:56	6:08	6:29	6:34
5:16	5:29	5:49	6:02	6:16	6:28	6:42
5:39	5:52	6:10	6:22	6:35	6:47	7:08	7:13
6:00	6:13	6:30	6:42	6:55	7:07	7:21
6:20	6:33	6:50	7:02	7:15	7:27	7:48	7:53
6:41	6:54	7:11	7:22	7:35	7:47	8:01
7:12	7:24	7:41	7:52	8:05	8:17	8:35	8:40
7:42	7:54	8:11	8:22	8:35	8:47	9:01
8:29	8:39	8:56	9:07	9:17	9:29	9:47	9:52
9:46	9:56	10:11	10:21	10:31	10:41	10:53
10:51	11:01	11:14	11:23	11:33	11:43	12:00	12:05

La Habra to Huntington Beach via Beach Blvd

Route 29

MONDAY - FRIDAY: Southbound TO: Huntington Beach

Beach & La Habra	Beach & Imperial	Buena Park Metrolink Station	Knott's Berry Farm	Beach & Katella	Beach & Westminster	Gothard & Center	Beach & Garfield	Pacific Coast Hwy & 1st
		4:48	5:01	5:13	5:23	5:31	5:46	5:57
5:04	5:14	5:31	5:43	5:53	6:01	6:16	6:27
		5:44	5:59	6:11	6:23	6:33	6:50	7:01
5:51	6:02	6:19	6:31	6:43	6:53	7:10	7:21
		6:22	6:37	6:49	7:03	7:13	7:33	7:48
6:26	6:37	6:57	7:09	7:23	7:34	7:54	8:09
		6:59	7:16	7:29	7:43	7:54	8:14	8:29
7:03	7:14	7:34	7:47	8:03	8:14	8:31	8:44
		7:36	7:53	8:06	8:22	8:33	8:50	9:03
7:40	7:53	8:12	8:25	8:41	8:52	9:09	9:24
		8:14	8:31	8:44	9:00	9:11	9:32	9:47
8:21	8:34	8:53	9:06	9:19	9:30	9:51	10:06
		8:55	9:12	9:25	9:38	9:49	10:10	10:25
8:58	9:11	9:30	9:44	9:58	10:08	10:30	10:44
		9:32	9:51	10:05	10:19	10:29	10:51	11:05
9:38	9:51	10:11	10:25	10:40	10:51	11:13	11:27
		10:13	10:32	10:46	11:01	11:12	11:38	11:52
10:20	10:33	10:53	11:07	11:22	11:33	11:59	12:13
		10:56	11:15	11:29	11:42	11:53	12:16	12:30
11:00	11:12	11:35	11:49	12:02	12:13	12:34	12:47
		11:37	11:55	12:09	12:22	12:33	12:54	1:07
11:40	11:52	12:15	12:29	12:42	12:54	1:15	1:28
		12:17	12:35	12:49	1:02	1:14	1:34	1:47
12:20	12:32	12:55	1:09	1:22	1:34	1:54	2:07
		12:57	1:15	1:29	1:42	1:54	2:14	2:27
12:56	1:08	1:33	1:47	2:02	2:14	2:34	2:47
		1:34	1:52	2:06	2:21	2:32	2:52	3:05
1:33	1:45	2:10	2:26	2:40	2:51	3:11	3:24
		2:11	2:29	2:45	2:59	3:10	3:30	3:43
2:11	2:25	2:49	3:05	3:19	3:30	3:50	4:05
		2:51	3:09	3:25	3:39	3:50	4:10	4:25
2:51	3:05	3:29	3:45	3:59	4:10	4:30	4:45
		3:32	3:50	4:06	4:20	4:31	4:51	5:06
3:34	3:47	4:11	4:27	4:41	4:52	5:12	5:27
		4:12	4:32	4:48	5:02	5:13	5:33	5:48
4:16	4:29	4:53	5:08	5:22	5:33	5:53	6:08
		4:54	5:14	5:29	5:42	5:52	6:12	6:27
4:59	5:12	5:36	5:49	6:02	6:12	6:31	6:44
		5:36	5:55	6:08	6:21	6:31	6:50	7:03
5:43	5:56	6:16	6:29	6:41	6:51	7:08	7:21
		6:18	6:37	6:49	7:01	7:11	7:28	7:41
6:23	6:36	6:56	7:08	7:21	7:31	7:48	8:00
		6:58	7:16	7:28	7:41	7:51	8:07	8:19
7:04	7:17	7:37	7:48	8:01	8:11	8:27	8:39
		7:47	8:05	8:16	8:29	8:39	8:55	9:07
8:02	8:15	8:35	8:46	8:59	9:09	9:25	9:37
		9:17	9:32	9:43	9:54	10:04	10:20	10:32
10:01	10:14	10:33	10:43	10:54	11:03	11:17	11:27
		11:11	11:25	11:35	11:46	11:54	12:07	12:16

SATURDAY: Northbound TO: Buena Park or La Habra

Pacific Coast Hwy & 1st	Beach & Garfield	Center & Gothard	Beach & Westminster	Beach & Katella	Knott's Berry Farm	Buena Park Metrolink Station	Beach & Imperial	Beach & La Habra
4:04	4:13	4:25	4:35	4:46	4:55		5:12	5:14
5:10	5:19	5:35	5:46	5:58	6:10		6:29	6:32
5:32	5:41	5:57	6:08	6:20	6:32	6:45		
6:06	6:15	6:31	6:42	6:54	7:06		7:25	7:28
6:32	6:41	6:57	7:08	7:20	7:32	7:45		
7:02	7:11	7:27	7:38	7:50	8:02		8:21	8:24
7:20	7:31	7:48	8:00	8:14	8:27	8:40		
7:40	7:51	8:08	8:20	8:34	8:47	9:00		
8:00	8:11	8:28	8:40	8:54	9:07		9:29	9:32
8:20	8:31	8:48	9:00	9:14	9:27	9:40		
8:41	8:52	9:09	9:21	9:35	9:48	10:01		
9:02	9:13	9:30	9:42	9:56	10:09		10:31	10:34
9:13	9:24	9:45	9:57	10:10	10:22	10:39		
9:27	9:38	9:59	10:11	10:24	10:36	10:53		
9:42	9:53	10:14	10:26	10:39	10:51	11:08		
10:05	10:16	10:37	10:49	11:02	11:14		11:37	11:40
10:28	10:39	11:00	11:12	11:25	11:37	11:53		
10:50	11:01	11:19	11:33	11:48	12:03	12:19		
11:11	11:22	11:40	11:54	12:09	12:24		12:46	12:49
11:27	11:38	12:01	12:15	12:29	12:43	12:59		
11:48	11:59	12:22	12:36	12:50	1:04	1:20		
12:10	12:21	12:44	12:58	1:12	1:26		1:48	1:51
12:26	12:37	1:00	1:14	1:28	1:42	1:58		
12:43	12:54	1:17	1:31	1:45	1:59	2:15		
1:03	1:16	1:35	1:48	2:03	2:16		2:38	2:41
1:31	1:44	2:03	2:16	2:31	2:44	3:00		
1:54	2:07	2:26	2:39	2:54	3:07	3:23		
2:17	2:30	2:49	3:02	3:17	3:30		3:52	3:55
2:39	2:52	3:11	3:24	3:39	3:52	4:08		
3:01	3:14	3:33	3:46	4:01	4:13	4:29		
3:23	3:36	3:55	4:08	4:23	4:35		4:58	5:01
3:43	3:56	4:15	4:28	4:43	4:55	5:11		
4:03	4:16	4:35	4:48	5:03	5:15	5:31		
4:23	4:36	4:55	5:08	5:23	5:35		5:55	5:58
4:40	4:53	5:12	5:25	5:40	5:52	6:08		
4:58	5:11	5:30	5:43	5:58	6:10	6:26		
5:21	5:33	5:50	6:02	6:15	6:26	6:39		
5:41	5:53	6:10	6:22	6:35	6:46		7:04	7:06
6:03	6:15	6:32	6:44	6:57	7:08	7:21		
6:27	6:39	6:56	7:08	7:21	7:32	7:45		
6:54	7:06	7:21	7:33	7:46	7:56		8:12	8:14
7:14	7:26	7:41	7:53	8:06	8:16	8:29		
7:35	7:47	8:02	8:14	8:27	8:37	8:50		
7:55	8:07	8:22	8:34	8:47	8:57	9:10		
8:14	8:26	8:41	8:53	9:06	9:16		9:32	9:34
8:45	8:57	9:12	9:24	9:37	9:47	10:00		
9:15	9:27	9:42	9:54	10:07	10:17		10:33	10:35
10:15	10:27	10:42	10:54	11:07	11:17	11:30		

Route 29

La Habra to Huntington Beach via Beach Blvd

SATURDAY: Southbound TO: Huntington Beach

Beach & La Habra	Beach & Imperial	Buena Park Metrolink Station	Knott's Berry Farm	Beach & Katella	Beach & Westminster	Gothard & Center	Beach & Garfield	Pacific Coast Hwy & 1st
4:31	4:40	4:56	5:06	5:15	5:23	5:37	5:49
		5:17	5:30	5:40	5:49	5:57	6:11	6:23
		5:39	5:52	6:03	6:14	6:23	6:36	6:48
		5:59	6:12	6:23	6:34	6:43	6:56	7:08
6:04	6:14	6:32	6:43	6:54	7:03	7:16	7:28
		6:39	6:52	7:03	7:14	7:23	7:36	7:48
		6:54	7:12	7:23	7:34	7:43	7:56	8:08
		7:10	7:28	7:41	7:54	8:05	8:18	8:32
7:13	7:26	7:49	8:02	8:15	8:26	8:39	8:53
		7:54	8:12	8:25	8:38	8:49	9:02	9:16
		8:11	8:29	8:42	8:55	9:06	9:19	9:33
8:12	8:25	8:48	9:01	9:14	9:25	9:38	9:52
		8:51	9:09	9:22	9:35	9:46	9:59	10:13
		9:12	9:30	9:43	9:56	10:07	10:20	10:34
9:16	9:29	9:52	10:05	10:18	10:29	10:42	10:56
		9:55	10:13	10:26	10:39	10:50	11:03	11:17
		10:16	10:34	10:47	11:00	11:11	11:24	11:38
10:21	10:34	10:57	11:10	11:23	11:34	11:47	12:01
		10:54	11:12	11:25	11:38	11:49	12:02	12:16
		11:04	11:26	11:39	11:52	12:03	12:16	12:30
		11:17	11:39	11:52	12:06	12:20	12:38	12:54
11:27	11:41	12:07	12:20	12:34	12:48	1:06	1:22
		12:08	12:30	12:43	12:57	1:11	1:29	1:45
		12:31	12:53	1:06	1:20	1:34	1:52	2:08
12:33	12:47	1:13	1:26	1:40	1:51	2:12	2:28
		1:11	1:33	1:46	2:00	2:11	2:32	2:48
		1:36	1:58	2:11	2:25	2:36	2:57	3:13
1:39	1:53	2:19	2:32	2:46	2:57	3:18	3:34
		2:15	2:37	2:50	3:04	3:15	3:36	3:52
		2:33	2:55	3:08	3:22	3:33	3:54	4:10
		2:55	3:13	3:26	3:40	3:51	4:12	4:28
2:52	3:06	3:32	3:45	3:59	4:10	4:31	4:47
		3:36	3:54	4:07	4:19	4:29	4:45	5:00
		3:58	4:16	4:29	4:41	4:51	5:07	5:22
4:04	4:16	4:38	4:51	5:03	5:13	5:29	5:44
		4:37	4:55	5:08	5:20	5:30	5:46	6:01
		4:54	5:12	5:25	5:37	5:47	6:03	6:18
5:10	5:22	5:43	5:56	6:08	6:18	6:33	6:45
		5:45	6:03	6:16	6:28	6:38	6:53	7:05
		6:05	6:23	6:36	6:48	6:58	7:13	7:25
6:10	6:22	6:43	6:56	7:08	7:18	7:33	7:45
		6:45	7:03	7:16	7:28	7:38	7:53	8:05
		7:05	7:23	7:36	7:48	7:58	8:13	8:25
7:15	7:27	7:48	8:01	8:13	8:23	8:38	8:50
8:19	8:30	8:50	9:02	9:13	9:22	9:36	9:48
9:08	9:19	9:39	9:51	10:02	10:11	10:25	10:37
10:09	10:20	10:40	10:52	11:03	11:12	11:26	11:38
11:14	11:25	11:45	11:57	12:08	12:17	12:31	12:43

SUNDAY: Northbound TO: Buena Park or La Habra

Pacific Coast Hwy & 1st	Beach & Garfield	Center & Gothard	Beach & Westminster	Beach & Katella	Knott's Berry Farm	Buena Park Metrolink Station	Beach & Imperial	Beach & La Habra
5:21	5:30	5:44	5:53	6:03	6:14	6:31	6:33
5:49	6:00	6:16	6:28	6:40	6:54	7:12	7:14
6:19	6:30	6:46	6:58	7:10	7:24	7:40		
6:44	6:55	7:11	7:23	7:35	7:49	8:07	8:09
7:19	7:30	7:46	7:58	8:10	8:24	8:40		
7:53	8:04	8:19	8:33	8:45	8:57	9:16	9:18
8:28	8:39	8:54	9:08	9:20	9:32	9:48		
8:48	8:59	9:14	9:28	9:40	9:52	10:08		
9:13	9:24	9:39	9:53	10:05	10:17	10:36	10:38
9:33	9:45	10:01	10:13	10:26	10:37	10:53		
9:53	10:05	10:21	10:33	10:46	10:57	11:13		
10:13	10:25	10:41	10:53	11:06	11:17	11:37	11:40
10:33	10:45	11:01	11:13	11:26	11:37	11:53		
10:53	11:05	11:21	11:33	11:46	11:57	12:13		
11:13	11:25	11:41	11:53	12:06	12:17	12:37	12:40
11:31	11:43	11:59	12:13	12:27	12:39	12:55		
11:51	12:03	12:19	12:33	12:47	12:59	1:15		
12:11	12:23	12:39	12:53	1:07	1:19	1:40	1:43
12:31	12:43	12:59	1:13	1:27	1:39	1:55		
12:51	1:03	1:19	1:33	1:47	1:59	2:15		
1:11	1:23	1:39	1:53	2:07	2:19	2:40	2:43
1:31	1:43	1:59	2:13	2:27	2:39	2:55		
1:50	2:02	2:19	2:33	2:47	2:58	3:14		
2:10	2:22	2:39	2:53	3:07	3:18	3:34		
2:30	2:42	2:59	3:13	3:27	3:38	3:56	3:58
2:50	3:02	3:19	3:33	3:47	3:58	4:14		
3:11	3:23	3:40	3:53	4:06	4:16	4:32		
3:31	3:43	4:00	4:13	4:26	4:36	4:56	4:59
3:51	4:03	4:20	4:33	4:46	4:56	5:12		
4:11	4:23	4:40	4:53	5:06	5:16	5:32		
4:31	4:43	5:00	5:13	5:26	5:36	5:51		
4:51	5:03	5:20	5:33	5:46	5:56	6:16	6:19
5:11	5:23	5:40	5:53	6:06	6:16	6:31		
5:31	5:43	6:00	6:13	6:26	6:36	6:51		
5:51	6:03	6:20	6:33	6:46	6:56	7:16	7:19
6:11	6:23	6:40	6:53	7:06	7:16	7:31		
6:31	6:43	7:00	7:13	7:26	7:36	7:51		
6:54	7:06	7:19	7:33	7:45	7:55	8:14	8:16
7:14	7:26	7:39	7:53	8:05	8:15	8:30		
7:39	7:51	8:04	8:18	8:30	8:40	8:55		
8:09	8:21	8:34	8:48	9:00	9:10	9:29	9:31
8:39	8:51	9:04	9:18	9:30	9:40	9:55		
9:11	9:23	9:36	9:48	10:00	10:11	10:30	10:32
10:16	10:28	10:41	10:53	11:05	11:16	11:35	11:37

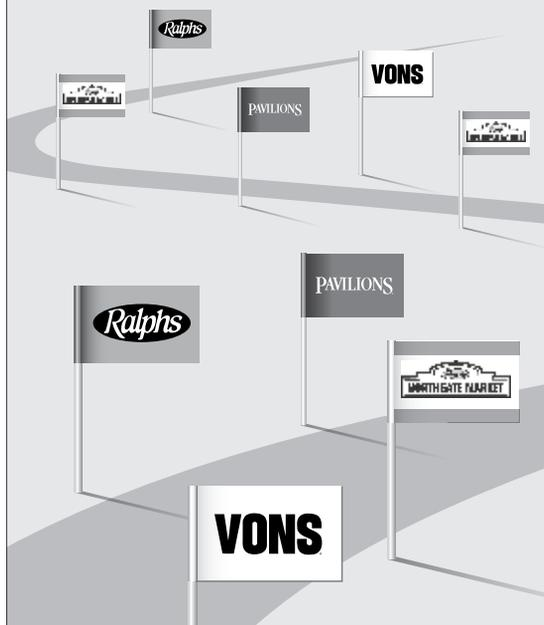
La Habra to Huntington Beach
via Beach Blvd

Route 29

SUNDAY: Southbound
TO: Huntington Beach

Beach & La Habra	Beach & Imperial	Buena Park Metrolink Station	Knott's Berry Farm	Beach & Katella	Beach & Westminster	Gothard & Center	Beach & Garfield	Pacific Coast Hwy & 1st
5:13	5:22	5:38	5:50	6:00	6:08	6:23	6:35
6:18	6:27	6:43	6:55	7:05	7:13	7:28	7:40
		7:00	7:15	7:27	7:39	7:50	8:04	8:16
7:21	7:33	7:50	8:02	8:14	8:25	8:39	8:51
		7:55	8:10	8:22	8:34	8:45	8:59	9:11
		8:15	8:30	8:43	8:55	9:06	9:22	9:39
8:18	8:30	8:51	9:04	9:16	9:27	9:43	10:00
		8:56	9:11	9:24	9:36	9:47	10:03	10:20
		9:16	9:31	9:44	9:56	10:07	10:23	10:40
9:18	9:30	9:51	10:04	10:16	10:27	10:43	11:00
		9:57	10:12	10:25	10:37	10:48	11:04	11:21
		10:17	10:32	10:44	10:56	11:08	11:25	11:42
10:21	10:33	10:54	11:06	11:18	11:30	11:47	12:04
		11:02	11:17	11:29	11:41	11:53	12:10	12:27
		11:22	11:38	11:50	12:02	12:14	12:31	12:48
11:27	11:39	12:00	12:12	12:24	12:36	12:53	1:10
		12:05	12:21	12:33	12:45	12:57	1:14	1:31
		12:26	12:42	12:54	1:06	1:18	1:35	1:52
		12:47	1:03	1:15	1:27	1:39	1:56	2:13
12:51	1:03	1:24	1:36	1:48	2:00	2:17	2:34
		1:29	1:45	1:57	2:09	2:20	2:38	2:56
		1:50	2:06	2:18	2:30	2:41	2:59	3:17
1:52	2:05	2:28	2:40	2:52	3:03	3:21	3:39
		2:32	2:48	3:00	3:12	3:23	3:41	3:59
		2:52	3:08	3:20	3:32	3:43	4:01	4:19
2:52	3:05	3:28	3:40	3:52	4:03	4:21	4:39
		3:31	3:47	3:59	4:11	4:22	4:40	4:58
		3:50	4:06	4:18	4:30	4:41	4:59	5:17
		4:09	4:25	4:37	4:49	5:00	5:18	5:36
4:08	4:21	4:44	4:56	5:08	5:19	5:37	5:55
		4:46	5:02	5:14	5:26	5:37	5:55	6:13
		5:04	5:20	5:32	5:44	5:55	6:10	6:22
5:09	5:20	5:40	5:52	6:04	6:15	6:30	6:42
		5:44	6:00	6:12	6:24	6:35	6:50	7:02
		6:05	6:21	6:33	6:45	6:56	7:11	7:23
6:11	6:22	6:42	6:54	7:06	7:17	7:32	7:44
		6:42	6:58	7:10	7:22	7:33	7:48	8:00
		7:03	7:19	7:31	7:43	7:54	8:09	8:21
7:09	7:20	7:40	7:52	8:04	8:15	8:30	8:42
		7:54	8:10	8:22	8:34	8:45	9:00	9:12
8:14	8:24	8:43	8:55	9:06	9:17	9:29	9:39
		9:07	9:23	9:35	9:46	9:57	10:09	10:19
9:15	9:25	9:44	9:56	10:07	10:18	10:30	10:40
10:03	10:13	10:32	10:44	10:55	11:06	11:18	11:28

Wherever you
get groceries
you can buy
your bus pass!



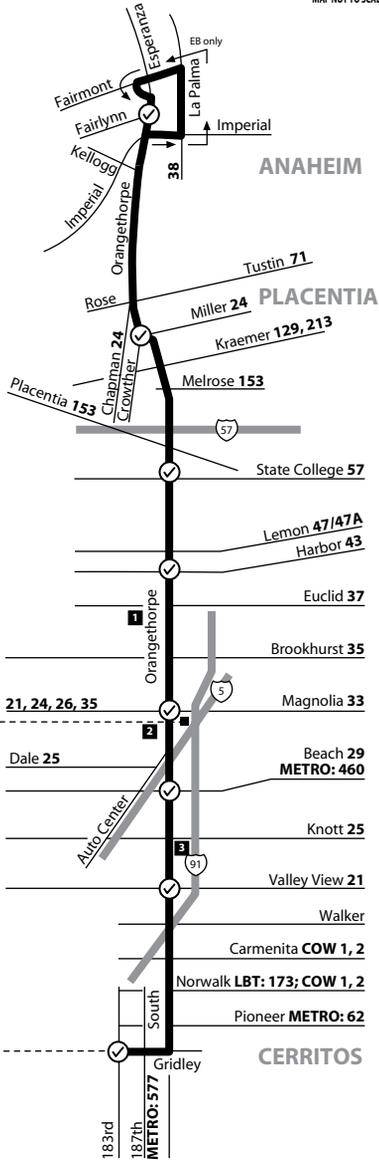
The math is quite simple. When you use a bus pass instead of paying cash you save money. And now you can pick one up wherever you buy groceries. Ralphs. Vons. Pavilions. Northgate Market. There are over 200+ locations. Surely there's one just around the corner from you!

For a list of locations, visit
octa.net/buyapass



Route 30

Cerritos to Anaheim
via Orangethorpe Ave



**FULLERTON
PARK-AND-RIDE AREA**
21, 24, 25, 26, 30, 33, 35,
721; METRO: 460

LOS CERRITOS CENTER
30; METRO: 62, 130, 577x;
LBT: 172, 173, 192;
NT: 2, 8; COW: 1, 2

SERVICE TO / SERVICIO A

Anaheim
- Anaheim Canyon Business Center
Fullerton
- Orangefair Mall
- Fullerton Park-and-Ride
1 - Nicolas Junior High School
Buena Park
2 - Buena Park High School
3 - Buena Park Junior High School
La Palma
Cerritos
- Los Cerritos Center

LEGEND / LEYENDA

☑ Scheduled Departure
— Regular Routing
1 Middle or High School

COW = Cerritos On Wheels
LBT = Long Beach Transit
NT = Norwalk Transit
METRO = Los Angeles Metro

Numbers on streets indicate transfers.
Números en la calle indican transbordos.

Route 030/010612

MONDAY - FRIDAY: Eastbound TO: Anaheim

Los Cerritos Center	Orangethorpe & Valley View	Orangethorpe & Beach	Orangethorpe & Magnolia	Orangethorpe & Harbor	Orangethorpe & State College	Orangethorpe & Crowther	Esperanza & Fairlynn
4:13	4:24	4:29	4:32	4:42	4:49	4:57	5:15
4:58	5:09	5:14	5:17	5:27	5:35	5:43	6:01
5:37	5:50	5:57	6:01	6:12	6:20	6:28	6:48
6:16	6:32	6:39	6:43	6:57	7:05	7:15	7:38
6:55	7:12	7:21	7:26	7:42	7:51	8:01	8:21
7:47	8:04	8:11	8:15	8:27	8:35	8:43	8:59
8:32	8:49	8:56	9:00	9:12	9:20	9:28	9:44
9:17	9:34	9:41	9:45	9:57	10:05	10:13	10:29
10:02	10:19	10:26	10:30	10:42	10:51	10:59	11:18
10:47	11:04	11:11	11:15	11:27	11:36	11:44	12:03
11:32	11:49	11:56	12:00	12:12	12:21	12:29	12:48
12:17	12:34	12:41	12:45	12:57	1:06	1:14	1:33
1:02	1:19	1:26	1:30	1:42	1:51	1:59	2:18
1:44	2:04	2:11	2:15	2:27	2:35	2:43	3:05
2:29	2:49	2:56	3:00	3:12	3:20	3:28	3:50
3:14	3:34	3:41	3:45	3:57	4:05	4:13	4:35
4:01	4:21	4:28	4:32	4:44	4:52	5:00	5:22
4:47	5:07	5:14	5:18	5:30	5:38	5:46	6:07
5:36	5:56	6:03	6:07	6:18	6:25	6:33	6:51
6:36	6:56	7:03	7:07	7:18	7:25	7:33	7:51
7:36	7:56	8:03	8:07	8:18	8:25	8:33	8:51
8:43	9:00	9:06	9:09	9:18	9:25	9:32	9:49
9:48	10:02	10:07	10:10	10:18	10:24	10:30	10:47
10:48	11:02	11:07	11:10	11:18	11:25		

Cerritos to Anaheim
via Orangethorpe Ave

Route 30

MONDAY - FRIDAY: Westbound
TO: Los Cerritos Center

Esperanza & Fairlynn	Orangethorpe & Crowther	Orangethorpe & State College	Orangethorpe & Harbor	Orangethorpe & Magnolia	Orangethorpe & Beach	Orangethorpe & Valley View	Los Cerritos Center
		4:39	4:46	4:56	5:01	5:07	5:24
4:56	5:06	5:14	5:21	5:31	5:36	5:42	5:59
5:41	5:51	5:59	6:06	6:16	6:21	6:27	6:44
6:22	6:35	6:44	6:51	7:01	7:06	7:12	7:31
7:03	7:16	7:26	7:33	7:44	7:50	7:55	8:15
7:48	8:01	8:11	8:18	8:30	8:36	8:42	9:02
8:33	8:46	8:56	9:03	9:15	9:21	9:27	9:47
9:19	9:31	9:41	9:48	9:59	10:04	10:10	10:30
10:04	10:16	10:26	10:33	10:44	10:49	10:55	11:15
10:49	11:01	11:11	11:18	11:29	11:34	11:40	12:01
11:32	11:44	11:54	12:03	12:15	12:21	12:28	12:50
12:17	12:29	12:39	12:48	1:00	1:06	1:13	1:35
1:02	1:14	1:24	1:33	1:45	1:51	1:58	2:20
1:47	1:59	2:09	2:18	2:30	2:36	2:43	3:05
2:32	2:44	2:54	3:03	3:15	3:21	3:28	3:50
3:14	3:29	3:39	3:50	4:03	4:09	4:16	4:37
4:00	4:15	4:25	4:36	4:49	4:55	5:02	5:23
4:45	5:00	5:10	5:21	5:34	5:40	5:47	6:08
5:32	5:46	5:56	6:06	6:18	6:23	6:29	6:50
6:24	6:36	6:45	6:51	7:03	7:07	7:13	7:32
7:25	7:36	7:44	7:50	8:02	8:06	8:11	8:29
8:28	8:38	8:45	8:50	9:01	9:05	9:10	9:27
9:28	9:38	9:45	9:50	10:01	10:05	10:10	10:27

SATURDAY: Eastbound
TO: Anaheim

Los Cerritos Center	Orangethorpe & Valley View	Orangethorpe & Beach	Orangethorpe & Magnolia	Orangethorpe & Harbor	Orangethorpe & State College	Orangethorpe & Crowther	Esperanza & Fairlynn
6:48	7:02	7:09	7:13	7:25	7:32	7:40	7:58
7:48	8:02	8:09	8:13	8:25	8:32	8:40	8:58
8:46	9:02	9:09	9:13	9:25	9:32	9:39	9:50
9:46	10:02	10:09	10:13	10:25	10:32	10:39	10:59
10:46	11:02	11:09	11:13	11:25	11:32	11:39	11:59
11:43	12:01	12:08	12:12	12:25	12:33	12:40	12:59
12:43	1:01	1:08	1:12	1:25	1:33	1:40	1:59
1:43	2:01	2:08	2:12	2:25	2:33	2:40	2:59
2:43	3:01	3:08	3:12	3:25	3:33	3:40	3:59
3:43	4:01	4:08	4:12	4:25	4:33	4:40	4:59
4:43	5:01	5:08	5:12	5:25	5:33	5:40	5:59
5:45	6:02	6:09	6:13	6:25	6:32	6:39	6:57
6:45	7:02	7:09	7:13	7:25	7:32	7:39	7:57
7:45	8:02	8:09	8:13	8:25	8:32	8:39	8:57

SATURDAY: Westbound
TO: Los Cerritos Center

Esperanza & Fairlynn	Orangethorpe & Crowther	Orangethorpe & State College	Orangethorpe & Harbor	Orangethorpe & Magnolia	Orangethorpe & Beach	Orangethorpe & Valley View	Los Cerritos Center
6:22	6:33	6:41	6:47	6:57	7:01	7:07	7:25
7:22	7:33	7:41	7:47	7:57	8:01	8:07	8:25
8:22	8:33	8:41	8:47	8:57	9:01	9:07	9:25
9:20	9:32	9:41	9:47	9:58	10:03	10:08	10:28
10:20	10:32	10:41	10:47	10:58	11:03	11:08	11:28
11:20	11:32	11:41	11:47	11:59	12:04	12:09	12:31
12:20	12:32	12:41	12:47	12:59	1:04	1:09	1:31
1:20	1:32	1:41	1:47	1:59	2:04	2:09	2:31
2:20	2:32	2:41	2:47	2:59	3:04	3:09	3:31
3:20	3:32	3:41	3:47	3:59	4:04	4:09	4:31
4:20	4:32	4:41	4:47	4:59	5:04	5:09	5:31
5:20	5:32	5:41	5:47	5:59	6:04	6:09	6:31
6:21	6:33	6:41	6:47	6:58	7:03	7:08	7:28
7:23	7:32	7:40	7:47	7:57	8:02	8:07	8:26

Route 30

Cerritos to Anaheim
via Orangethorpe Ave

SUNDAY and HOLIDAY: Eastbound TO: Anaheim

Los Cerritos Center	Orangethorpe & Valley View	Orangethorpe & Beach	Orangethorpe & Magnolia	Orangethorpe & Harbor	Orangethorpe & State College	Orangethorpe & Crowther	Esperanza & Fairlynn
6:45	6:59	7:06	7:09	7:19	7:25	7:30	7:49
7:46	8:00	8:07	8:10	8:20	8:26	8:31	8:50
8:45	9:00	9:07	9:10	9:21	9:28	9:33	9:51
9:44	10:00	10:07	10:10	10:21	10:28	10:34	10:53
10:44	11:00	11:07	11:10	11:21	11:28	11:34	11:53
11:44	12:00	12:07	12:10	12:21	12:28	12:34	12:53
12:44	1:00	1:07	1:10	1:21	1:28	1:34	1:53
1:44	2:00	2:07	2:10	2:21	2:28	2:34	2:53
2:44	3:00	3:07	3:10	3:21	3:28	3:34	3:53
3:44	4:00	4:07	4:10	4:21	4:28	4:34	4:53
4:41	5:00	5:07	5:11	5:22	5:29	5:35	5:53
5:44	6:02	6:08	6:11	6:22	6:29	6:35	6:53
6:46	7:02	7:08	7:11	7:22	7:28	7:33	7:52
7:47	8:03	8:09	8:12	8:22	8:27	8:32	8:50

SUNDAY and HOLIDAY: Westbound TO: Los Cerritos Center

Esperanza & Fairlynn	Orangethorpe & Crowther	Orangethorpe & State College	Orangethorpe & Harbor	Orangethorpe & Magnolia	Orangethorpe & Beach	Orangethorpe & Valley View	Los Cerritos Center
6:21	6:31	6:39	6:44	6:52	6:56	7:01	7:21
7:21	7:31	7:39	7:44	7:52	7:56	8:01	8:21
8:21	8:31	8:39	8:44	8:54	8:58	9:04	9:23
9:19	9:30	9:38	9:44	9:55	10:00	10:05	10:27
10:19	10:30	10:38	10:44	10:55	11:00	11:05	11:27
11:19	11:30	11:38	11:44	11:55	12:00	12:05	12:27
12:19	12:30	12:38	12:44	12:55	1:00	1:05	1:27
1:19	1:30	1:38	1:44	1:55	2:00	2:05	2:27
2:19	2:30	2:38	2:44	2:55	3:00	3:05	3:27
3:19	3:30	3:38	3:44	3:55	4:00	4:05	4:27
4:19	4:30	4:38	4:44	4:55	5:00	5:05	5:27
5:19	5:30	5:38	5:44	5:55	6:00	6:05	6:27
6:20	6:30	6:38	6:44	6:54	6:58	7:03	7:23
7:20	7:30	7:38	7:44	7:54	7:58	8:03	8:23

When's
your next
bus?
OCTAGO
knows.

¿Cuándo
llegará
el siguiente
autobús?
OCTAGO
sabe.



OCTAGO (628246)



bus (space) stop # (space) route #
(example: bus 2912 33)

bus (espacio) stop # (espacio) # de ruta
(por ejemplo: bus 2912 33)



The next three scheduled arrival
times at your stop.

Los próximos tres tiempos
programados que el autobús
llegará a su parada.



For more details,
visit www.octa.net/octago.
Para más información,
visite www.octa.net/octago.

Times provided are scheduled
and are not "real time".

Los horarios proporcionados son
los que son programados y no son
en "tiempo real".

Msg & data rates may apply.
Tarifas de mensajería de texto
pueden aplicarse.



Fullerton to Huntington Beach via Magnolia St

Route 33

MONDAY - FRIDAY: Northbound TO: Fullerton Park-and-Ride

Magnolia & Pacific Coast Hwy	Magnolia & Talbert	Magnolia & Edinger	Magnolia & Westminster	Magnolia & Katella	Magnolia & Lincoln	Fullerton Park-and-Ride
5:31	5:42	5:46	5:53	6:03	6:12	6:18
5:58	6:12	6:18	6:26	6:36	6:46	6:54
6:34	6:48	6:54	7:02	7:12	7:22	7:30
7:10	7:24	7:30	7:38	7:48	7:58	8:06
7:43	7:56	8:02	8:11	8:23	8:33	8:41
8:18	8:31	8:37	8:46	8:58	9:08	9:16
8:53	9:06	9:12	9:21	9:33	9:43	9:51
9:26	9:40	9:48	9:58	10:09	10:19	10:26
10:01	10:15	10:23	10:33	10:44	10:54	11:01
10:36	10:50	10:58	11:08	11:19	11:29	11:36
11:12	11:26	11:31	11:41	11:53	12:02	12:11
11:50	12:04	12:10	12:18	12:29	12:39	12:46
12:22	12:38	12:44	12:53	1:05	1:14	1:21
12:57	1:13	1:19	1:28	1:40	1:49	1:56
1:30	1:44	1:51	2:00	2:13	2:22	2:31
2:05	2:19	2:26	2:35	2:48	2:57	3:06
2:37	2:53	2:59	3:11	3:24	3:33	3:41
3:12	3:28	3:34	3:46	3:59	4:08	4:16
3:47	4:03	4:09	4:21	4:34	4:43	4:51
4:22	4:38	4:44	4:56	5:09	5:18	5:26
4:57	5:13	5:19	5:31	5:44	5:53	6:01
5:32	5:48	5:54	6:06	6:19	6:28	6:36
6:14	6:28	6:35	6:45	6:55	7:04	7:11
6:49	7:03	7:10	7:20	7:30	7:39	7:46
7:23	7:37	7:44	7:54	8:04	8:13	8:20
7:52	8:08	8:15	8:25	8:35	8:45	8:52

MONDAY - FRIDAY: Southbound TO: Huntington Beach

Fullerton Park-and-Ride	Magnolia & Lincoln	Magnolia & Katella	Magnolia & Westminster	Magnolia & Edinger	Magnolia & Talbert	Magnolia & Pacific Coast Hwy
4:45	4:51	4:57	5:06	5:12	5:16	5:25
5:20	5:25	5:33	5:43	5:51	5:58	6:08
5:55	6:04	6:13	6:26	6:34	6:42	6:55
6:30	6:39	6:48	7:01	7:09	7:17	7:30
7:05	7:14	7:23	7:36	7:44	7:52	8:05
7:40	7:49	7:59	8:13	8:22	8:28	8:42
8:15	8:24	8:34	8:48	8:57	9:03	9:17
8:50	8:59	9:09	9:23	9:32	9:39	9:51
9:25	9:34	9:44	9:58	10:07	10:14	10:26
10:00	10:09	10:19	10:33	10:42	10:49	11:01
10:35	10:44	10:53	11:05	11:15	11:23	11:36
11:10	11:19	11:28	11:40	11:50	11:58	12:11
11:45	11:54	12:03	12:15	12:25	12:33	12:46
12:20	12:29	12:38	12:50	1:00	1:08	1:21
12:55	1:05	1:13	1:23	1:31	1:38	1:51
1:30	1:40	1:48	1:58	2:06	2:13	2:26
2:05	2:13	2:22	2:33	2:41	2:48	3:00
2:40	2:48	2:57	3:08	3:16	3:23	3:35
3:15	3:23	3:32	3:43	3:51	3:58	4:10
3:50	3:59	4:08	4:19	4:27	4:35	4:47
4:25	4:34	4:43	4:54	5:02	5:10	5:22
5:00	5:09	5:18	5:29	5:37	5:45	5:57
5:35	5:43	5:52	6:03	6:10	6:17	6:28
6:11	6:19	6:28	6:39	6:46	6:53	7:04
6:47	6:55	7:05	7:19	7:26	7:33	7:45
7:20	7:27	7:34	7:43	7:49	7:55	8:07

MAP NOT TO SCALE

FULLERTON PARK-AND-RIDE AREA
21, 24, 25, 26, 30, 33, 35, 721; METRO: 460

SERVICE TO / SERVICIO A

Buena Park
1 - Buena Park High School

Fullerton
- Fullerton Park-and-Ride

Anaheim
2 - Dale Junior High School
3 - Savanna High School
4 - Magnolia High School

Stanton

Garden Grove
5 - Bolsa Grande High School

Westminster
- Little Saigon

Fountain Valley
6 - Vista View Middle School
7 - Harry C. Fulton Middle School

Huntington Beach
8 - Talbert (Samuel E.) Middle School
9 - Isaac L. Sowers Middle School
10 - Edison High School
- Huntington State Beach

LEGEND / LEYENDA

Scheduled Departure

Regular Routing

Middle or High School

METRO = Los Angeles Metro
Numbers on streets indicate transfers.
Números en la calle indican transbordos.

Route 033/010612

Route 33

Fullerton to Huntington Beach via Magnolia St

SATURDAY: Northbound TO: Fullerton Park-and-Ride

Magnolia & Pacific Coast Hwy	Magnolia & Talbert	Magnolia & Edinger	Magnolia & Westminster	Magnolia & Katella	Magnolia & Lincoln	Fullerton Park-and-Ride
8:32	8:46	8:54	9:02	9:14	9:23	9:30
9:39	9:53	10:01	10:09	10:21	10:30	10:37
10:45	10:59	11:07	11:15	11:27	11:36	11:43
11:52	12:06	12:14	12:22	12:34	12:43	12:50
1:01	1:14	1:21	1:28	1:39	1:48	1:55
2:06	2:19	2:26	2:33	2:44	2:53	3:00
3:11	3:24	3:31	3:38	3:49	3:58	4:05
4:16	4:29	4:36	4:43	4:54	5:03	5:10
5:21	5:34	5:41	5:48	5:59	6:08	6:15
6:26	6:39	6:46	6:53	7:04	7:13	7:20

SATURDAY: Southbound TO: Huntington Beach

Fullerton Park-and-Ride	Magnolia & Lincoln	Magnolia & Katella	Magnolia & Westminster	Magnolia & Edinger	Magnolia & Talbert	Magnolia & Pacific Coast Hwy
7:28	7:35	7:43	7:54	8:02	8:09	8:21
8:35	8:42	8:50	9:01	9:09	9:16	9:28
9:41	9:48	9:56	10:07	10:15	10:22	10:34
10:48	10:55	11:03	11:14	11:22	11:29	11:41
11:54	12:01	12:10	12:22	12:31	12:38	12:50
1:01	1:08	1:17	1:27	1:34	1:41	1:52
2:06	2:13	2:22	2:32	2:39	2:46	2:57
3:11	3:18	3:27	3:37	3:44	3:51	4:02
4:16	4:23	4:32	4:42	4:49	4:56	5:07
5:21	5:28	5:37	5:47	5:54	6:01	6:12

SUNDAY and HOLIDAY: Northbound TO: Fullerton Park-and-Ride

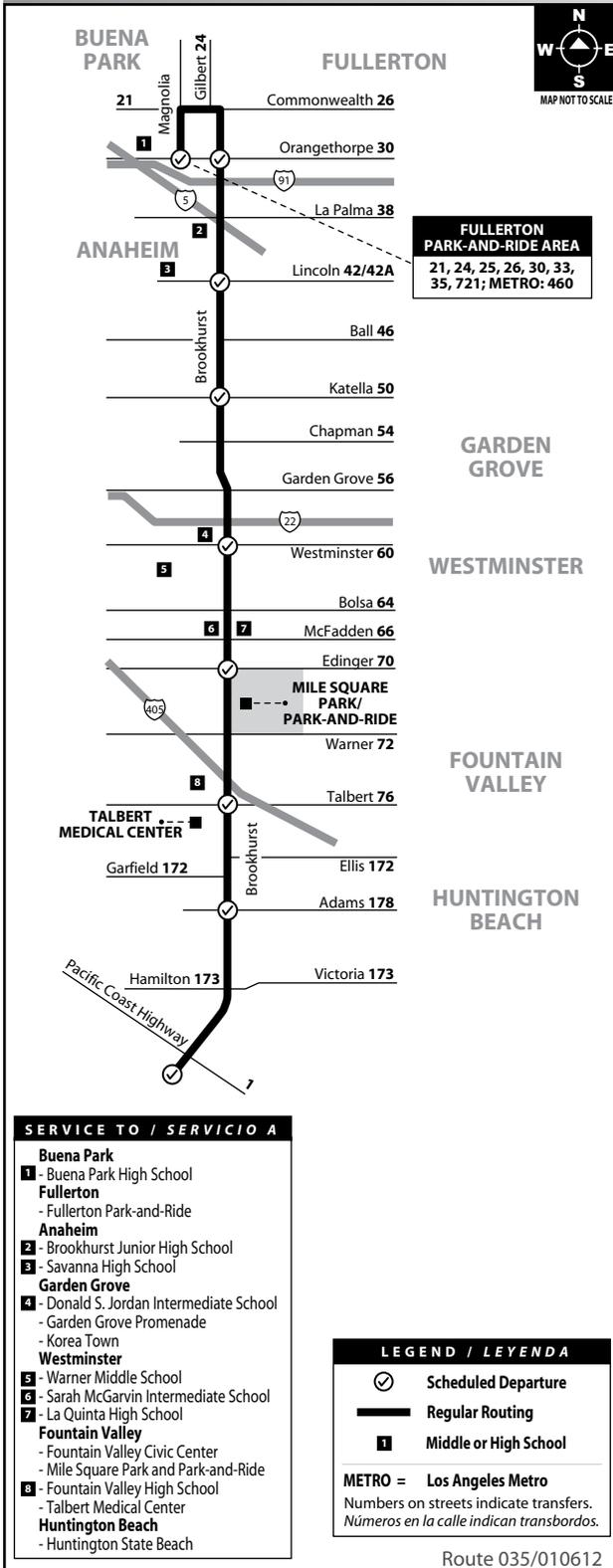
Magnolia & Pacific Coast Hwy	Magnolia & Talbert	Magnolia & Edinger	Magnolia & Westminster	Magnolia & Katella	Magnolia & Lincoln	Fullerton Park-and-Ride
9:39	9:53	10:01	10:09	10:21	10:30	10:37
10:45	10:59	11:07	11:15	11:27	11:36	11:43
11:52	12:06	12:14	12:22	12:34	12:43	12:50
1:01	1:14	1:21	1:28	1:39	1:48	1:55
2:06	2:19	2:26	2:33	2:44	2:53	3:00
3:11	3:24	3:31	3:38	3:49	3:58	4:05
4:16	4:29	4:36	4:43	4:54	5:03	5:10
5:21	5:34	5:41	5:48	5:59	6:08	6:15
6:26	6:39	6:46	6:53	7:04	7:13	7:20

SUNDAY and HOLIDAY: Southbound TO: Huntington Beach

Fullerton Park-and-Ride	Magnolia & Lincoln	Magnolia & Katella	Magnolia & Westminster	Magnolia & Edinger	Magnolia & Talbert	Magnolia & Pacific Coast Hwy
8:35	8:42	8:50	9:01	9:09	9:16	9:28
9:41	9:48	9:56	10:07	10:15	10:22	10:34
10:48	10:55	11:03	11:14	11:22	11:29	11:41
11:54	12:01	12:10	12:22	12:31	12:38	12:50
1:01	1:08	1:17	1:27	1:34	1:41	1:52
2:06	2:13	2:22	2:32	2:39	2:46	2:57
3:11	3:18	3:27	3:37	3:44	3:51	4:02
4:16	4:23	4:32	4:42	4:49	4:56	5:07
5:21	5:28	5:37	5:47	5:54	6:01	6:12

Fullerton to Huntington Beach via Brookhurst St

Route 35



MONDAY - FRIDAY: Northbound TO: Fullerton Park-and-Ride

Brookhurst & Pacific Coast Hwy	Brookhurst & Adams	Brookhurst & Talbert	Brookhurst & Edinger	Brookhurst & Westminster	Brookhurst & Katella	Brookhurst & Lincoln	Brookhurst & Orangethorpe	Fullerton Park-and-Ride
4:37	4:44	4:50	4:55	5:00	5:09	5:16	5:23	5:33
5:16	5:23	5:29	5:34	5:40	5:50	5:57	6:04	6:15
5:47	5:54	6:00	6:06	6:13	6:23	6:32	6:40	6:53
6:15	6:23	6:29	6:35	6:43	6:56	7:05	7:13	7:26
6:40	6:49	6:57	7:04	7:13	7:28	7:38	7:48	8:03
7:10	7:19	7:27	7:34	7:43	7:58	8:08	8:18	8:33
7:38	7:47	7:56	8:04	8:13	8:27	8:36	8:44	8:58
8:10	8:19	8:27	8:34	8:43	8:56	9:05	9:13	9:26
8:48	8:57	9:05	9:12	9:21	9:34	9:43	9:51	10:04
9:28	9:37	9:45	9:52	10:01	10:14	10:23	10:31	10:44
10:07	10:16	10:24	10:31	10:41	10:57	11:07	11:16	11:29
10:47	10:56	11:04	11:11	11:21	11:37	11:47	11:56	12:09
11:27	11:36	11:44	11:51	12:01	12:17	12:27	12:36	12:49
12:02	12:11	12:19	12:26	12:36	12:52	1:02	1:11	1:24
12:42	12:51	12:59	1:06	1:16	1:32	1:42	1:51	2:04
1:22	1:31	1:39	1:46	1:56	2:12	2:22	2:31	2:44
2:01	2:10	2:19	2:26	2:36	2:53	3:04	3:14	3:30
2:34	2:43	2:53	3:01	3:11	3:27	3:36	3:45	3:57
3:04	3:13	3:23	3:31	3:41	3:57	4:06	4:15	4:27
3:32	3:42	3:51	3:59	4:11	4:26	4:36	4:46	4:59
4:02	4:12	4:21	4:29	4:41	4:56	5:06	5:16	5:29
4:32	4:42	4:51	4:59	5:11	5:26	5:36	5:46	5:59
5:02	5:12	5:21	5:29	5:41	5:56	6:06	6:16	6:29
5:45	5:55	6:03	6:11	6:21	6:36	6:45	6:54	7:06
6:51	6:59	7:07	7:13	7:21	7:34	7:43	7:51	8:02
7:51	7:59	8:07	8:13	8:21	8:34	8:43	8:51	9:02
8:53	9:01	9:08	9:13	9:21	9:32	9:40	9:47	9:57

Route 35

Fullerton to Huntington Beach via Brookhurst St

MONDAY - FRIDAY: Southbound TO: Huntington Beach

Fullerton Park-and-Ride	Brookhurst & Orangethorpe	Brookhurst & Lincoln	Brookhurst & Katella	Brookhurst & Westminster	Brookhurst & Edinger	Brookhurst & Talbert	Brookhurst & Adams	Brookhurst & Pacific Coast Hwy
4:49	4:58	5:04	5:11	5:20	5:27	5:34	5:40	5:48
5:17	5:27	5:35	5:43	5:55	6:02	6:10	6:17	6:26
5:43	5:54	6:03	6:12	6:25	6:33	6:41	6:48	6:57
6:08	6:20	6:30	6:39	6:55	7:03	7:12	7:19	7:29
6:35	6:48	6:58	7:08	7:25	7:34	7:43	7:50	7:59
7:05	7:18	7:28	7:38	7:55	8:04	8:13	8:20	8:29
7:40	7:53	8:04	8:14	8:30	8:38	8:46	8:52	9:01
8:25	8:37	8:46	8:55	9:10	9:19	9:27	9:35	9:43
9:07	9:19	9:28	9:37	9:52	10:01	10:09	10:17	10:25
9:47	9:59	10:08	10:17	10:32	10:41	10:49	10:57	11:05
10:27	10:39	10:48	10:57	11:12	11:21	11:29	11:37	11:45
11:05	11:17	11:27	11:36	11:52	12:01	12:10	12:18	12:26
11:43	11:55	12:05	12:14	12:30	12:39	12:48	12:56	1:04
12:23	12:35	12:45	12:54	1:10	1:19	1:28	1:36	1:44
1:03	1:15	1:25	1:34	1:50	1:59	2:08	2:16	2:24
1:40	1:53	2:04	2:14	2:30	2:39	2:47	2:56	3:05
2:10	2:23	2:34	2:44	3:00	3:09	3:17	3:26	3:35
2:40	2:53	3:04	3:14	3:30	3:39	3:47	3:56	4:05
3:10	3:23	3:34	3:44	4:00	4:09	4:17	4:26	4:35
3:40	3:53	4:04	4:14	4:30	4:39	4:47	4:56	5:05
4:10	4:23	4:34	4:44	5:00	5:09	5:17	5:26	5:35
4:40	4:53	5:04	5:14	5:30	5:39	5:47	5:56	6:05
5:17	5:30	5:41	5:51	6:06	6:15	6:22	6:30	6:39
6:14	6:25	6:34	6:44	6:56	7:05	7:12	7:20	7:28
7:18	7:29	7:37	7:45	7:56	8:04	8:11	8:18	8:26
8:22	8:31	8:39	8:46	8:56	9:02	9:08	9:15	9:22

SATURDAY: Northbound TO: Fullerton Park-and-Ride

Brookhurst & Pacific Coast Hwy	Brookhurst & Adams	Brookhurst & Talbert	Brookhurst & Edinger	Brookhurst & Westminster	Brookhurst & Katella	Brookhurst & Lincoln	Brookhurst & Orangethorpe	Fullerton Park-and-Ride
4:59	5:08	5:14	5:21	5:29	5:41	5:49	5:56	6:08
5:44	5:53	5:59	6:06	6:14	6:26	6:34	6:41	6:53
6:29	6:38	6:44	6:51	6:59	7:11	7:19	7:26	7:38
7:14	7:23	7:29	7:36	7:44	7:56	8:04	8:11	8:23
7:59	8:08	8:14	8:21	8:29	8:41	8:49	8:56	9:08
8:40	8:50	8:57	9:04	9:14	9:26	9:34	9:43	9:54
9:25	9:35	9:42	9:49	9:59	10:11	10:19	10:28	10:39
10:10	10:19	10:27	10:34	10:44	10:59	11:07	11:16	11:28
10:55	11:04	11:12	11:19	11:29	11:44	11:52	12:01	12:13
11:40	11:49	11:57	12:04	12:14	12:29	12:37	12:46	12:58
12:25	12:34	12:42	12:49	12:59	1:14	1:22	1:31	1:43
1:10	1:19	1:27	1:34	1:44	1:59	2:07	2:16	2:28
1:55	2:04	2:12	2:19	2:29	2:44	2:52	3:01	3:13
2:40	2:49	2:57	3:04	3:14	3:29	3:37	3:46	3:58
3:26	3:36	3:44	3:51	3:59	4:12	4:20	4:29	4:41
4:11	4:21	4:29	4:36	4:44	4:57	5:05	5:14	5:26
4:56	5:06	5:14	5:21	5:29	5:42	5:50	5:59	6:11
5:43	5:52	5:59	6:05	6:14	6:26	6:34	6:42	6:53
6:33	6:42	6:49	6:55	7:04	7:16	7:24	7:32	7:43

Fullerton to Huntington Beach via Brookhurst St

Route 35

SATURDAY: Southbound TO: Huntington Beach

Fullerton Park-and-Ride	Brookhurst & Orangethorpe	Brookhurst & Lincoln	Brookhurst & Katella	Brookhurst & Westminster	Brookhurst & Edinger	Brookhurst & Talbert	Brookhurst & Adams	Brookhurst & Pacific Coast Hwy
4:59	5:11	5:18	5:26	5:40	5:49	5:55	6:03	6:11
5:44	5:56	6:03	6:11	6:25	6:34	6:40	6:48	6:56
6:29	6:41	6:48	6:56	7:10	7:19	7:25	7:33	7:41
7:14	7:26	7:33	7:41	7:55	8:04	8:10	8:18	8:26
7:59	8:11	8:18	8:26	8:40	8:49	8:55	9:03	9:11
8:44	8:55	9:03	9:10	9:25	9:35	9:42	9:50	9:58
9:29	9:40	9:48	9:55	10:10	10:20	10:27	10:35	10:43
10:14	10:25	10:33	10:40	10:55	11:05	11:12	11:20	11:28
10:56	11:08	11:17	11:26	11:40	11:51	11:57	12:06	12:14
11:41	11:53	12:02	12:11	12:25	12:36	12:42	12:51	12:59
12:26	12:38	12:47	12:56	1:10	1:21	1:27	1:36	1:44
1:11	1:23	1:32	1:41	1:55	2:06	2:12	2:21	2:29
1:59	2:10	2:18	2:26	2:40	2:50	2:57	3:06	3:14
2:44	2:55	3:03	3:11	3:25	3:35	3:42	3:51	3:59
3:29	3:40	3:48	3:56	4:10	4:20	4:27	4:36	4:44
4:13	4:24	4:33	4:42	4:55	5:03	5:10	5:18	5:26
4:58	5:09	5:18	5:27	5:40	5:48	5:55	6:03	6:11
5:44	5:56	6:04	6:12	6:25	6:33	6:40	6:47	6:55
6:29	6:41	6:49	6:57	7:10	7:18	7:25	7:32	7:40

SUNDAY and HOLIDAY: Northbound TO: Fullerton Park-and-Ride

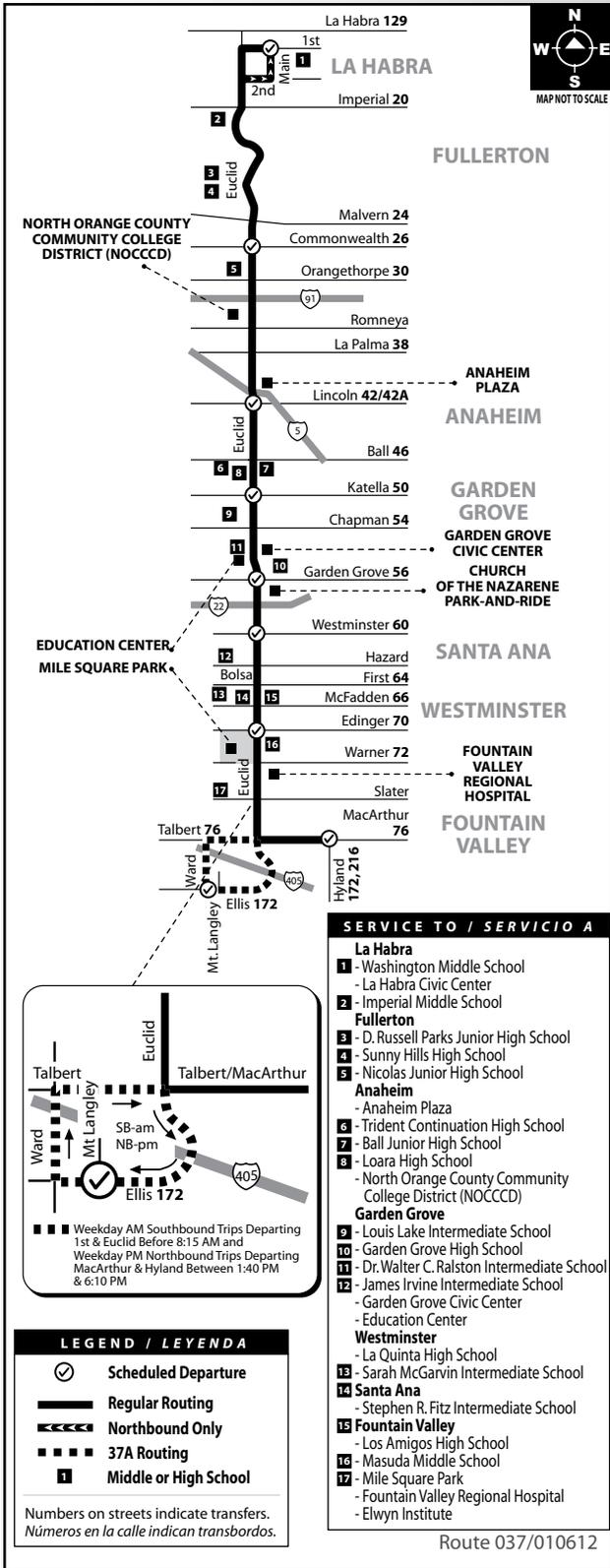
Brookhurst & Pacific Coast Hwy	Brookhurst & Adams	Brookhurst & Talbert	Brookhurst & Edinger	Brookhurst & Westminster	Brookhurst & Katella	Brookhurst & Lincoln	Brookhurst & Orangethorpe	Fullerton Park-and-Ride
5:04	5:11	5:16	5:21	5:28	5:38	5:46	5:53	6:04
6:02	6:10	6:16	6:21	6:28	6:39	6:48	6:54	7:05
7:02	7:10	7:16	7:21	7:28	7:39	7:48	7:54	8:05
8:02	8:10	8:16	8:21	8:28	8:39	8:48	8:54	9:05
8:58	9:07	9:14	9:19	9:28	9:41	9:50	9:57	10:08
9:58	10:07	10:14	10:19	10:28	10:41	10:50	10:57	11:08
10:55	11:03	11:11	11:18	11:28	11:41	11:51	11:59	12:12
11:55	12:03	12:11	12:18	12:28	12:41	12:51	12:59	1:12
12:55	1:03	1:11	1:18	1:28	1:41	1:51	1:59	2:12
1:55	2:03	2:11	2:18	2:28	2:41	2:51	2:59	3:12
2:55	3:03	3:11	3:18	3:28	3:41	3:51	3:59	4:12
3:55	4:03	4:11	4:18	4:28	4:41	4:51	4:59	5:12
4:59	5:07	5:14	5:19	5:28	5:40	5:48	5:56	6:09
5:59	6:07	6:14	6:19	6:28	6:40	6:48	6:56	7:09

SUNDAY and HOLIDAY: Southbound TO: Huntington Beach

Fullerton Park-and-Ride	Brookhurst & Orangethorpe	Brookhurst & Lincoln	Brookhurst & Katella	Brookhurst & Westminster	Brookhurst & Edinger	Brookhurst & Talbert	Brookhurst & Adams	Brookhurst & Pacific Coast Hwy
5:32	5:42	5:50	5:56	6:08	6:17	6:24	6:30	6:39
6:32	6:42	6:50	6:56	7:08	7:17	7:24	7:30	7:39
7:32	7:42	7:50	7:56	8:08	8:17	8:24	8:30	8:39
8:29	8:40	8:48	8:56	9:08	9:19	9:26	9:33	9:42
9:25	9:36	9:45	9:53	10:08	10:18	10:25	10:33	10:42
10:25	10:36	10:45	10:53	11:08	11:18	11:25	11:33	11:42
11:25	11:36	11:45	11:53	12:08	12:18	12:25	12:33	12:42
12:23	12:35	12:44	12:52	1:08	1:18	1:25	1:33	1:43
1:23	1:35	1:44	1:52	2:08	2:18	2:25	2:33	2:43
2:23	2:35	2:44	2:52	3:08	3:18	3:25	3:33	3:43
3:27	3:38	3:46	3:54	4:08	4:18	4:25	4:31	4:41
4:28	4:39	4:46	4:54	5:08	5:17	5:23	5:29	5:39
5:28	5:39	5:46	5:54	6:08	6:17	6:23	6:29	6:39
6:31	6:42	6:48	6:55	7:08	7:17	7:23	7:29	7:37

Route 37/37A

La Habra to Fountain Valley
via Euclid St



MONDAY - FRIDAY: Northbound TO: La Habra

	MacArthur & Hyland	Ellis & Mount Langley	Euclid & Edinger	Euclid & Westminster	Euclid & Garden Grove	Euclid & Katella	Euclid & Lincoln	Euclid & Commonwealth	1st & Main
	4:54	5:04	5:12	5:17	5:24	5:32	5:44	5:59
	5:34	5:44	5:52	5:57	6:04	6:12	6:24	6:39
	6:04	6:14	6:22	6:27	6:34	6:42	6:54	7:09
	6:34	6:44	6:53	6:59	7:08	7:18	7:31	7:47
	7:04	7:14	7:23	7:29	7:38	7:48	8:01	8:17
	7:34	7:44	7:53	7:59	8:08	8:18	8:31	8:47
	8:05	8:15	8:24	8:30	8:39	8:49	9:02	9:18
	8:34	8:44	8:53	8:59	9:08	9:18	9:31	9:47
	9:14	9:23	9:32	9:38	9:46	9:54	10:05	10:18
	9:52	10:02	10:11	10:17	10:25	10:34	10:48	11:03
	10:34	10:44	10:53	10:58	11:06	11:14	11:27	11:40
	11:11	11:21	11:29	11:35	11:44	11:53	12:07	12:21
	11:51	12:01	12:09	12:15	12:24	12:33	12:47	1:01
	12:32	12:42	12:52	12:57	1:06	1:16	1:30	1:45
	1:14	1:24	1:34	1:39	1:48	1:58	2:12	2:27
A	1:54	2:02	2:14	2:23	2:30	2:39	2:49	3:04	3:20
A	2:28	2:36	2:48	2:57	3:04	3:13	3:23	3:38	3:54
A	2:54	3:02	3:14	3:23	3:30	3:39	3:49	4:04	4:20
A	3:24	3:32	3:44	3:53	4:00	4:09	4:19	4:34	4:50
A	3:54	4:02	4:14	4:23	4:30	4:39	4:49	5:04	5:20
A	4:19	4:27	4:39	4:48	4:55	5:04	5:14	5:29	5:45
A	4:49	4:58	5:12	5:23	5:31	5:40	5:50	6:04	6:20
A	5:24	5:32	5:46	5:55	6:04	6:12	6:21	6:34	6:47
A	6:00	6:08	6:22	6:31	6:40	6:48	6:57	7:10	7:23
	6:40	6:50	6:58	7:03	7:10	7:17	7:27	7:41
	7:20	7:30	7:38	7:43	7:50	7:57	8:07	8:21
	8:00	8:10	8:18	8:23	8:30	8:37	8:47	9:01
	9:00	9:10	9:18	9:23	9:30	9:37	9:47	10:01
	10:00	10:10	10:18	10:23	10:30	10:37	10:47	11:01

A = Operates routing via Euclid / Ellis, Ward, Talbert and Euclid.

NOTE: Passengers heading to Huntington Beach should transfer to Route 172 at Euclid and Talbert.

La Habra to Fountain Valley
via Euclid St

Route 37/37A

MONDAY - FRIDAY: Southbound
TO: Fountain Valley

SATURDAY: Northbound
TO: La Habra

	1st & Main	Euclid & Commonwealth	Euclid & Lincoln	Euclid & Katella	Euclid & Garden Grove	Euclid & Westminster	Euclid & Edinger	Ellis & Mount Langley	MacArthur & Hyland
A	4:25	4:36	4:44	4:51	4:58	5:02	5:08	5:16	5:23
A	5:05	5:16	5:25	5:33	5:40	5:44	5:52	6:02	6:12
A	5:37	5:49	5:59	6:08	6:17	6:22	6:29	6:38	6:47
A	6:08	6:20	6:30	6:39	6:48	6:53	7:00	7:09	7:18
A	6:35	6:49	7:01	7:12	7:22	7:27	7:36	7:47	7:56
A	7:04	7:18	7:30	7:41	7:51	7:56	8:05	8:16	8:25
A	7:35	7:49	8:01	8:12	8:22	8:27	8:36	8:47	8:56
A	8:05	8:19	8:31	8:42	8:52	8:57	9:06	9:17	9:26
	8:35	8:49	9:02	9:12	9:20	9:25	9:33	9:47
	9:10	9:24	9:37	9:47	9:55	10:00	10:08	10:22
	9:50	10:04	10:17	10:27	10:35	10:40	10:48	11:02
	10:30	10:44	10:57	11:07	11:15	11:20	11:28	11:42
	11:12	11:26	11:39	11:49	11:57	12:02	12:10	12:24
	11:50	12:04	12:17	12:27	12:35	12:40	12:48	1:02
	12:30	12:43	12:56	1:05	1:14	1:20	1:28	1:39
	1:10	1:23	1:36	1:45	1:54	2:00	2:08	2:19
	1:54	2:07	2:20	2:29	2:38	2:44	2:52	3:03
	2:20	2:33	2:45	2:56	3:05	3:11	3:19	3:31
	2:50	3:03	3:15	3:26	3:35	3:41	3:49	4:01
	3:20	3:33	3:45	3:56	4:05	4:11	4:19	4:31
	3:50	4:03	4:15	4:26	4:35	4:41	4:49	5:01
	4:20	4:34	4:48	4:58	5:07	5:12	5:20	5:31
	4:50	5:04	5:18	5:28	5:37	5:42	5:50	6:01
	5:20	5:34	5:48	5:58	6:07	6:12	6:20	6:31
	5:55	6:09	6:23	6:33	6:42	6:47	6:55	7:06
	6:29	6:43	6:57	7:07	7:16	7:21	7:29	7:40
	7:04	7:16	7:26	7:34	7:42	7:46	7:53	8:05
	7:44	7:56	8:06	8:14	8:22	8:26	8:33	8:45
	8:30	8:42	8:52	9:00	9:08	9:12	9:19	9:31
	9:24	9:37	9:48	9:56	10:03	10:07	10:12	10:23
	10:24	10:37	10:48	10:56	11:03	11:07	11:12	11:23

MacArthur & Hyland	Euclid & Edinger	Euclid & Westminster	Euclid & Garden Grove	Euclid & Katella	Euclid & Lincoln	Euclid & Commonwealth	1st & Main
5:30	5:44	5:51	5:55	6:02	6:09	6:19	6:34
6:30	6:43	6:51	6:56	7:04	7:12	7:25	7:39
7:30	7:43	7:51	7:56	8:04	8:12	8:25	8:39
8:35	8:48	8:56	9:01	9:09	9:17	9:30	9:44
9:10	9:23	9:31	9:36	9:44	9:52	10:05	10:19
9:45	9:58	10:06	10:11	10:19	10:27	10:40	10:54
10:20	10:33	10:41	10:46	10:54	11:02	11:15	11:29
10:55	11:08	11:16	11:21	11:29	11:37	11:50	12:04
11:30	11:43	11:51	11:56	12:04	12:12	12:25	12:39
12:05	12:18	12:26	12:31	12:39	12:47	1:00	1:14
12:40	12:53	1:01	1:07	1:14	1:23	1:35	1:49
1:15	1:28	1:36	1:42	1:49	1:58	2:10	2:24
1:50	2:03	2:11	2:17	2:24	2:33	2:45	2:59
2:25	2:38	2:46	2:52	2:59	3:08	3:20	3:34
3:00	3:13	3:21	3:27	3:34	3:43	3:55	4:09
3:35	3:48	3:56	4:02	4:09	4:18	4:30	4:44
4:10	4:23	4:31	4:36	4:44	4:53	5:04	5:17
4:45	4:58	5:06	5:11	5:19	5:28	5:39	5:52
5:20	5:33	5:40	5:45	5:52	5:59	6:10	6:23
6:20	6:33	6:40	6:45	6:52	6:59	7:10	7:23
7:25	7:38	7:45	7:50	7:57	8:04	8:15	8:29

A = Operates routing via Euclid / Ellis, Ward, Talbert and Euclid.

Route 37/37A

La Habra to Fountain Valley
via Euclid St

SATURDAY: Southbound TO: Fountain Valley

1st & Main	Euclid & Commonwealth	Euclid & Lincoln	Euclid & Katella	Euclid & Garden Grove	Euclid & Westminster	Euclid & Edinger	MacArthur & Hyland
5:45	5:59	6:07	6:15	6:22	6:26	6:32	6:48
6:45	6:58	7:09	7:18	7:26	7:31	7:38	7:53
7:40	7:53	8:04	8:13	8:21	8:26	8:33	8:48
8:15	8:28	8:39	8:48	8:56	9:01	9:08	9:23
8:50	9:03	9:14	9:23	9:31	9:36	9:43	9:58
9:25	9:38	9:49	9:58	10:06	10:11	10:18	10:33
10:00	10:13	10:24	10:33	10:41	10:46	10:53	11:08
10:35	10:49	11:01	11:11	11:20	11:26	11:33	11:49
11:10	11:24	11:36	11:46	11:55	12:01	12:08	12:24
11:45	11:57	12:10	12:19	12:28	12:34	12:41	12:56
12:20	12:32	12:45	12:54	1:03	1:09	1:16	1:31
12:55	1:07	1:20	1:29	1:38	1:44	1:51	2:06
1:30	1:42	1:55	2:04	2:13	2:19	2:26	2:41
2:05	2:17	2:29	2:39	2:48	2:53	3:00	3:15
2:40	2:52	3:04	3:14	3:23	3:28	3:35	3:50
3:15	3:27	3:39	3:49	3:58	4:03	4:10	4:25
3:50	4:02	4:14	4:24	4:33	4:38	4:45	5:00
4:25	4:37	4:49	4:59	5:08	5:13	5:20	5:35
5:00	5:12	5:24	5:32	5:41	5:47	5:54	6:09
6:05	6:17	6:29	6:37	6:46	6:52	6:59	7:14
7:00	7:12	7:24	7:32	7:41	7:47	7:54	8:10
8:00	8:12	8:24	8:32	8:41	8:47	8:54	9:10

SUNDAY and HOLIDAY: Northbound TO: La Habra

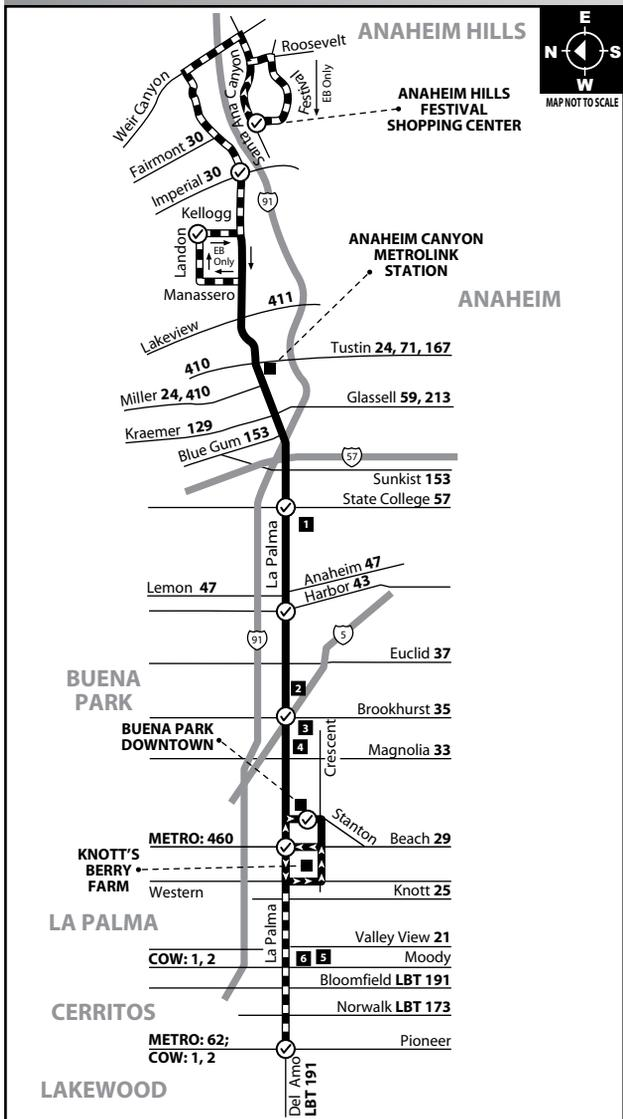
MacArthur & Hyland	Euclid & Edinger	Euclid & Westminster	Euclid & Garden Grove	Euclid & Katella	Euclid & Lincoln	Euclid & Commonwealth	1st & Main
7:29	7:41	7:50	7:55	8:00	8:09	8:19	8:34
8:29	8:41	8:50	8:55	9:00	9:09	9:19	9:34
9:29	9:41	9:50	9:55	10:00	10:09	10:19	10:34
10:29	10:41	10:50	10:55	11:00	11:10	11:22	11:38
11:27	11:40	11:47	11:52	11:59	12:09	12:21	12:37
12:27	12:40	12:47	12:52	12:59	1:09	1:21	1:37
1:27	1:40	1:47	1:52	1:59	2:08	2:20	2:38
2:27	2:40	2:48	2:54	3:01	3:10	3:22	3:40
3:27	3:40	3:48	3:54	4:01	4:10	4:22	4:40
4:27	4:40	4:48	4:54	5:01	5:10	5:22	5:40
5:27	5:40	5:48	5:54	6:01	6:10	6:22	6:40
6:27	6:40	6:48	6:54	7:01	7:10	7:22	7:40

SUNDAY and HOLIDAY: Southbound TO: Fountain Valley

1st & Main	Euclid & Commonwealth	Euclid & Lincoln	Euclid & Katella	Euclid & Garden Grove	Euclid & Westminster	Euclid & Edinger	MacArthur & Hyland
6:55	7:07	7:18	7:25	7:33	7:37	7:44	8:00
7:55	8:07	8:18	8:25	8:33	8:37	8:44	9:00
8:55	9:07	9:18	9:25	9:33	9:37	9:45	10:02
9:55	10:09	10:22	10:29	10:37	10:41	10:49	11:06
10:55	11:09	11:22	11:29	11:37	11:41	11:49	12:06
11:55	12:09	12:22	12:29	12:39	12:43	12:51	1:07
12:55	1:08	1:22	1:29	1:39	1:43	1:51	2:07
1:55	2:08	2:22	2:29	2:39	2:43	2:51	3:07
2:55	3:08	3:22	3:29	3:39	3:43	3:48	4:04
3:55	4:09	4:22	4:29	4:37	4:41	4:48	5:04
4:55	5:09	5:22	5:29	5:37	5:41	5:48	6:04
5:55	6:09	6:22	6:29	6:37	6:41	6:48	7:04
6:55	7:09	7:22	7:29	7:37	7:41	7:48	8:04

Lakewood to Anaheim Hills via Del Amo Blvd / La Palma Ave

Route 38



MONDAY - FRIDAY: Eastbound TO: La Palma & Imperial or Anaheim Hills Festival

Del Amo & Pioneer	Stanton & La Palma	La Palma & Beach	La Palma & Brookhurst	La Palma & Harbor	La Palma & State College	Landon & Kellogg	La Palma & Imperial	Anaheim Hills Festival
		4:17	4:23	4:32	4:41	5:03	5:14
		4:47	4:53	5:02	5:11	5:33	5:44
		5:02	5:08	5:17	5:26	5:45		
5:01	5:17	5:23	5:32	5:41	6:00		
		5:26	5:32	5:41	5:50	6:12	6:23
	5:39	5:43	5:49	5:58	6:07	6:26		
5:40	5:56	6:02	6:11	6:20	6:39		
		6:11	6:17	6:26	6:35	6:57	7:08
		6:22	6:29	6:38	6:47	7:06		
6:18	6:38	6:47	6:56	7:07	7:26		
			6:59	7:09	7:20			
		6:53	7:02	7:12	7:23	7:46	8:00
	7:04	7:08	7:17	7:27	7:38	7:57		
7:03	7:23	7:32	7:42	7:53	8:12		
	7:32	7:36	7:46	7:56	8:07	8:29	8:43
	7:47	7:51	8:01	8:11	8:22	8:40		
7:43	8:06	8:16	8:26	8:37	8:55		
	8:17	8:21	8:31	8:41	8:52	9:14	9:28
	8:32	8:36	8:46	8:56	9:07	9:25		
8:28	8:51	9:01	9:11	9:22	9:40		
	9:05	9:09	9:19	9:29	9:40	10:02	10:16
	9:25	9:29	9:39	9:49	10:00	10:18		
9:32	9:55	10:05	10:16	10:27	10:45		
	10:18	10:22	10:32	10:42	10:53	11:15	11:29
	10:44	10:48	10:58	11:09	11:20	11:41		
10:51	11:13	11:23	11:34	11:45	12:06		
	11:34	11:38	11:48	11:59	12:10	12:31	12:43
		11:59	12:09	12:20	12:31	12:52		
11:54	12:16	12:26	12:37	12:48	1:09		
	12:29	12:33	12:43	12:54	1:05	1:26	1:38
	12:46	12:50	1:00	1:11	1:22	1:43		
12:44	1:06	1:16	1:27	1:38	1:59		
	1:17	1:21	1:31	1:42	1:53	2:14	2:26
	1:32	1:36	1:46	1:57	2:08	2:29		
1:30	1:52	2:02	2:13	2:24	2:45		
	2:03	2:07	2:17	2:28	2:39	3:00	3:12
	2:17	2:21	2:31	2:42	2:53	3:14		
2:15	2:37	2:47	2:58	3:09	3:30		
	2:49	2:53	3:03	3:14	3:25	3:46	3:58
	3:05	3:09	3:19	3:30	3:41	4:02		
3:04	3:24	3:34	3:46	3:57	4:17		
	3:35	3:39	3:49	4:01	4:12	4:33	4:51
	3:50	3:54	4:04	4:16	4:27	4:47		
3:49	4:09	4:19	4:31	4:42	5:02		
	4:20	4:24	4:34	4:46	4:57	5:18	5:36
	4:35	4:39	4:49	5:01	5:12	5:32		
4:34	4:54	5:04	5:16	5:27	5:47		
	5:06	5:10	5:21	5:31	5:42	6:03	6:16
	5:23	5:27	5:38	5:48	5:59	6:16		
5:25	5:45	5:56	6:06	6:17	6:34		
	6:01	6:05	6:16	6:26	6:37	6:58	7:11
6:05	6:25	6:36	6:46	6:57	7:14		
6:52	7:08	7:18	7:27	7:35	7:50	8:00
7:37	7:53	8:03	8:12	8:20	8:32		
8:32	8:48	8:58	9:07	9:15	9:30	9:40
9:22	9:38	9:48	9:57	10:05	10:17		
10:29	10:43	10:48	10:54	11:00	11:12		
11:33	11:47	11:52	11:58	12:04	12:16		

S

S = School Tripper

SERVICE TO / SERVICIO A

- Anaheim Hills**
- Anaheim Hills Festival Shopping Center
- Anaheim**
- Anaheim Canyon Business Center
- OC Social Services Agency
- Anaheim Canyon (Metrolink Station)
- Anaheim Regional Medical Center
- Kaiser Hospital
- 1** - Sycamore Junior High School
2 - Servite High School
3 - Brookhurst Junior High School
4 - Savanna High School
- Buena Park**
- Buena Park Downtown
- Knott's Berry Farm
- La Palma**
5 - Walker Junior High School
6 - Kennedy High School
- La Palma Civic Center
- Cerritos**
Lakewood
- Artesia High School

LEGEND / LEYENDA

- Scheduled Departure
- Regular Routing
- Westbound Only
- No Service On Some Weekday Trips
- Middle or High School

METRO = Los Angeles Metro
COW = Cerritos On Wheels
LBT = Long Beach Transit

Numbers on streets indicate transfers.
Números en la calle indican transbordos.

Route 038/010612

Route 38

Lakewood to Anaheim Hills
via Del Amo Blvd / La Palma Ave

MONDAY - FRIDAY: Westbound
TO: Buena Park or Lakewood

	Anaheim Hills Festival	La Palma & Imperial	Landon & Kellogg	La Palma & State College	La Palma & Harbor	La Palma & Brookhurst	La Palma & Beach	Stanton & La Palma	Del Amo & Pioneer
	4:22	4:31	4:48	4:56	5:03	5:11	5:14	
			5:05	5:21	5:29	5:36	5:44	5:56
	5:25	5:34	5:51	5:59	6:06	6:14	6:17	
			5:57	6:13	6:22	6:32	6:43	7:01
	6:08	6:19	6:37	6:46	6:56	7:07	7:13	
			6:38	6:56	7:05	7:15	7:26	7:32	
				7:01	7:12	7:22			
			6:48	7:06	7:15	7:25	7:36	7:55
	6:49	7:01	7:21	7:33	7:43	7:55	8:01	
			7:18	7:39	7:51	8:01	8:13	8:19	
			7:36	7:57	8:09	8:19	8:31	8:49
	7:42	7:54	8:14	8:26	8:36	8:48	8:54	
			8:08	8:29	8:41	8:51	9:03	9:09	
			8:23	8:44	8:56	9:06	9:18	9:36
	8:27	8:39	9:01	9:13	9:23	9:35		
			8:53	9:14	9:26	9:36	9:48	9:54	
			9:09	9:30	9:42	9:53	10:07	10:25
	9:17	9:29	9:49	10:01	10:12	10:26	10:33	
			9:56	10:17	10:29	10:40	10:54	11:01	
			10:26	10:47	10:57	11:06	11:20	11:37
	10:38	10:52	11:12	11:22	11:31	11:45	11:50	
			11:16	11:37	11:47	11:56	12:10	12:15	
			11:41	12:02	12:12	12:21	12:35	12:52
	11:48	12:02	12:22	12:32	12:41	12:55	1:00	
			12:18	12:39	12:49	12:58	1:12	1:17	
			12:33	12:54	1:04	1:13	1:27	1:44
	12:36	12:50	1:10	1:20	1:29	1:43	1:48	
			1:03	1:24	1:34	1:43	1:56	2:01	
			1:20	1:41	1:51	2:00	2:13	2:31
	1:21	1:35	1:59	2:10	2:21	2:33	2:38	
			1:54	2:16	2:27	2:38	2:50	2:55	
			2:10	2:32	2:43	2:54	3:06	3:24
	2:09	2:23	2:47	2:58	3:09	3:21	3:26	
			2:40	3:02	3:13	3:24	3:36	3:41	
			2:55	3:17	3:28	3:39	3:51	4:09
	2:54	3:08	3:32	3:43	3:54	4:06	4:11	
			3:25	3:47	3:58	4:09	4:21	4:26	
			3:36	4:04	4:15	4:26	4:38	4:56
	3:40	3:54	4:18	4:29	4:40	4:52	4:57	
			4:11	4:35	4:47	4:57	5:09	5:14	
			4:26	4:50	5:02	5:12	5:24	5:42
	4:28	4:42	5:06	5:18	5:28	5:40	5:45	
			4:58	5:22	5:34	5:44	5:56		
			5:13	5:37	5:49	5:59	6:11	6:29
	5:19	5:33	5:57	6:09	6:19	6:31		
			6:03	6:27	6:39	6:49	7:01	7:19
	6:26	6:40	7:01	7:09	7:18	7:28	7:42
			7:24	7:42	7:50	7:59	8:09	8:23
	8:09	8:20	8:35	8:42	8:49	8:56	9:10
	9:09	9:20	9:35	9:42	9:49	9:56	10:10
			10:27	10:43	10:50	10:57	11:04	11:18
			11:27	11:43	11:50	11:57	12:04	12:18
			12:33	12:49	12:56	1:03	1:10	1:24

S = School Tripper

SAT, SUN and HOLIDAY: Eastbound
TO: Anaheim Hills Festival

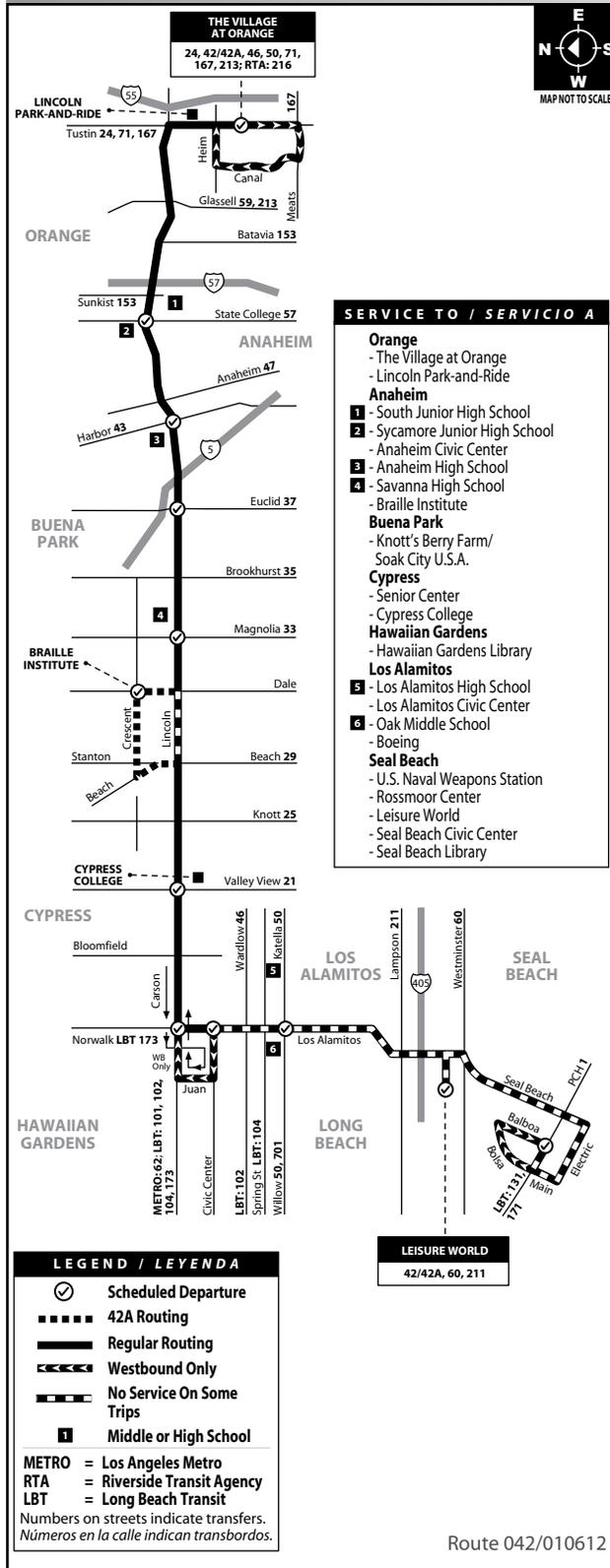
Del Amo & Pioneer	La Palma & Beach	La Palma & Brookhurst	La Palma & Harbor	La Palma & State College	La Palma & Imperial	Anaheim Hills Festival
5:18	5:32	5:40	5:49	5:59	6:19	6:30
6:01	6:17	6:25	6:34	6:45	7:04	7:15
6:46	7:02	7:10	7:19	7:30	7:49	8:00
7:31	7:47	7:55	8:04	8:15	8:34	8:45
8:16	8:32	8:40	8:49	9:00	9:19	9:30
9:01	9:17	9:25	9:34	9:45	10:04	10:15
9:38	9:58	10:09	10:19	10:29	10:48	10:58
10:23	10:43	10:54	11:04	11:14	11:33	11:43
11:08	11:28	11:39	11:49	11:59	12:18	12:28
11:53	12:13	12:24	12:34	12:44	1:03	1:13
12:38	12:58	1:09	1:19	1:29	1:48	1:58
1:23	1:43	1:54	2:04	2:14	2:33	2:43
2:08	2:28	2:39	2:49	2:59	3:18	3:28
2:53	3:13	3:24	3:34	3:44	4:03	4:13
3:38	3:58	4:09	4:19	4:29	4:48	4:58
4:23	4:43	4:54	5:04	5:14	5:33	5:43
5:08	5:28	5:39	5:49	5:59	6:18	6:28
5:53	6:13	6:24	6:34	6:44	7:03	7:13
6:38	6:58	7:09	7:19	7:29	7:48	7:58
7:31	7:47	7:58	8:04	8:11	8:26	8:37
8:16	8:32	8:43	8:49	8:56	9:11	9:23

SAT, SUN and HOLIDAY: Westbound
TO: Lakewood

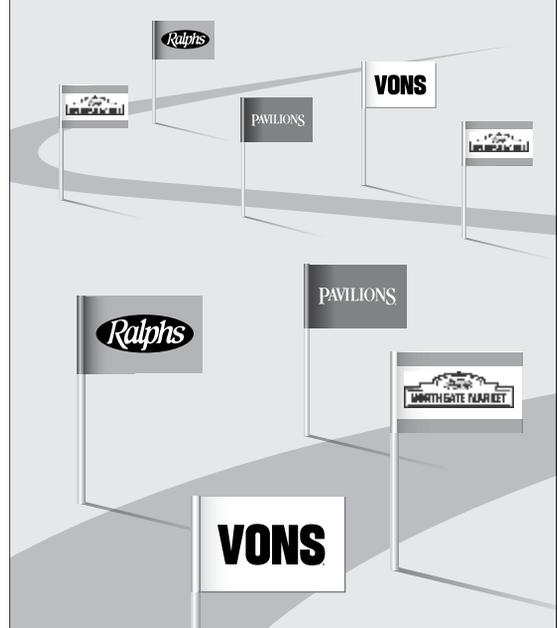
Anaheim Hills Festival	La Palma & Imperial	La Palma & State College	La Palma & Harbor	La Palma & Brookhurst	La Palma & Beach	Del Amo & Pioneer
5:59	6:09	6:27	6:35	6:43	6:51	7:05
6:44	6:54	7:12	7:20	7:28	7:36	7:50
7:23	7:36	7:54	8:05	8:15	8:27	8:43
8:08	8:21	8:39	8:50	9:00	9:12	9:28
8:53	9:06	9:24	9:35	9:45	9:57	10:13
9:38	9:51	10:09	10:20	10:30	10:42	10:58
10:23	10:36	10:54	11:05	11:15	11:27	11:43
11:08	11:21	11:39	11:50	12:00	12:12	12:28
11:53	12:06	12:24	12:35	12:45	12:57	1:13
12:38	12:51	1:09	1:20	1:30	1:42	1:58
1:23	1:36	1:54	2:05	2:15	2:27	2:43
2:08	2:21	2:39	2:50	3:00	3:12	3:28
2:53	3:06	3:24	3:35	3:45	3:57	4:13
3:38	3:51	4:09	4:20	4:30	4:42	4:58
4:23	4:36	4:54	5:05	5:15	5:27	5:43
5:16	5:26	5:42	5:50	5:59	6:11	6:24
6:01	6:11	6:27	6:35	6:44	6:56	7:09
6:46	6:56	7:12	7:20	7:29	7:41	7:54
7:31	7:41	7:57	8:05	8:14	8:26	8:39

Seal Beach to Orange
via Seal Beach Blvd /
Los Alamitos Blvd / Lincoln Ave

Route 42/42A



**Wherever you
get groceries
you can buy
your bus pass!**



The math is quite simple. When you use a bus pass instead of paying cash you save money. And now you can pick one up wherever you buy groceries. Ralphs. Vons. Pavilions. Northgate Market. There are over 200+ locations. Surely there's one just around the corner from you!

For a list of locations, visit octa.net/buyapass



Route 42/42A

Seal Beach to Orange
via Seal Beach Blvd /
Los Alamitos Blvd / Lincoln Ave

MONDAY - FRIDAY: Eastbound
TO: Hawaiian Gardens or The Village at Orange

	Pacific Coast Hwy & Balboa	Leisure World	Los Alamitos & Katella	Norwalk & Civic Center	Carson & Norwalk	Lincoln & Valley View	Braille Institute	Lincoln & Magnolia	Lincoln & Euclid	Lincoln & Harbor	Lincoln & State College	The Village at Orange
					4:53	5:01	5:13	5:19	5:23	5:30	5:46
					5:11	5:19	5:31	5:37	5:41	5:48	6:04
	5:05	5:15	5:22	5:27	5:35	5:47	5:55	5:59	6:07	6:24
					5:45	5:53	6:05	6:13	6:17	6:25	6:42
	5:39	5:49	5:56	6:01	6:10	6:23	6:31	6:36	6:45	7:02
					6:18	6:27	6:41	6:49	6:54	7:03	7:20
	6:09	6:21	6:29	6:36	6:45	6:59	7:07	7:12	7:22	7:39
					6:49	6:59	7:15	7:25	7:32	7:43	8:01
A	6:26	6:40	6:51	6:59	7:11	7:27	7:33	7:43	7:48	7:58	8:15
S	6:55	7:09	7:21	7:33								
					7:20	7:32	7:51	8:01	8:06	8:16	8:33
A	6:58	7:14	7:27	7:35	7:47	8:03	8:09	8:19	8:24	8:34	8:51
					7:56	8:08	8:27	8:37	8:42	8:52	9:09
A	7:40	7:57	8:08	8:15	8:26	8:41	8:46	8:54	9:00	9:09	9:26
					8:35	8:47	9:04	9:12	9:18	9:27	9:44
A	8:16	8:33	8:44	8:51	9:02	9:17	9:22	9:30	9:36	9:45	10:02
					9:11	9:23	9:40	9:48	9:53	10:02	10:17
					9:29	9:41	9:58	10:06	10:11	10:20	10:35
A	9:14	9:26	9:36	9:42	9:55	10:10	10:15	10:24	10:29	10:40	10:57
					10:04	10:16	10:33	10:42	10:47	10:58	11:15
					10:22	10:34	10:51	11:00	11:05	11:16	11:33
A	10:08	10:20	10:30	10:36	10:49	11:04	11:09	11:18	11:23	11:34	11:51
					10:58	11:10	11:27	11:36	11:41	11:52	12:09
					11:16	11:28	11:45	11:54	11:59	12:10	12:27
A	11:02	11:14	11:24	11:30	11:43	11:58	12:03	12:12	12:17	12:28	12:45
					11:51	12:03	12:20	12:30	12:37	12:48	1:05
					12:11	12:23	12:39	12:48	12:54	1:05	1:22
A	11:54	12:06	12:16	12:22	12:35	12:50	12:56	1:06	1:12	1:23	1:40
					12:47	12:59	1:15	1:24	1:30	1:41	1:58
					1:05	1:17	1:33	1:42	1:48	1:59	2:16
A	12:48	1:00	1:11	1:17	1:30	1:45	1:51	2:00	2:06	2:15	2:32
					1:40	1:52	2:09	2:18	2:24	2:33	2:50
S									2:35	2:45	2:54	3:11
					2:02	2:13	2:30	2:40	2:47	2:56	3:13
S								2:44	2:53	2:59	3:11	
A	1:42	1:55	2:05	2:11	2:24	2:39	2:45	2:54	3:00	3:09	3:27
					2:29	2:41	3:00	3:10	3:15	3:26	3:44
A	2:11	2:24	2:36	2:44	2:56	3:12	3:17	3:28	3:34	3:45	4:04
					3:05	3:17	3:35	3:46	3:52	4:03	4:22
A	2:47	3:00	3:12	3:20	3:33	3:48	3:53	4:04	4:09	4:19	4:38
					3:42	3:54	4:12	4:22	4:27	4:37	4:55
A	3:24	3:37	3:49	3:57	4:10	4:25	4:30	4:40	4:45	4:55	5:13
					4:18	4:30	4:48	4:58	5:03	5:13	5:31
A	4:00	4:13	4:25	4:33	4:46	5:01	5:06	5:16	5:21	5:31	5:49
					4:54	5:06	5:24	5:34	5:39	5:49	6:07
A	4:36	4:49	5:01	5:09	5:22	5:37	5:42	5:52	5:57	6:07	6:25
	5:10	5:23	5:35	5:43	5:56	6:13	6:22	6:27	6:36	6:53
					6:17	6:28	6:43	6:52	6:57	7:06	7:23
	6:18	6:29	6:40	6:48	6:59	7:13	7:22	7:27	7:36	7:53
	7:10	7:21	7:30	7:36	7:47	8:00	8:07	8:12	8:19	8:35
	7:55	8:06	8:15	8:21	8:32	8:45	8:52	8:57	9:04	9:20
	9:00	9:10	9:19	9:24	9:34	9:47	9:54	9:58	10:05	10:20
	10:26	10:35	10:43	10:48	10:57	11:08	11:14	11:18	11:24	11:36

A = Operates alternate routing serving the Braille Institute.
S = Operates on days Anaheim and Los Alamitos High Schools are in session.

Seal Beach to Orange
via Seal Beach Blvd /
Los Alamitos Blvd / Lincoln Ave

Route 42/42A

MONDAY - FRIDAY: Westbound
TO: Hawaiian Gardens or Seal Beach

	The Village at Orange	Lincoln & State College	Lincoln & Harbor	Lincoln & Euclid	Lincoln & Magnolia	Braille Institute	Lincoln & Valley View	Carson & Norwalk	Norwalk & Civic Center	Los Alamitos & Katella	Leisure World	Pacific Coast Hwy & Balboa
	4:13	4:25	4:32	4:36	4:41	4:50	4:57	5:03	5:09	5:23
	4:38	4:50	4:57	5:01	5:06	5:15	5:22	5:28	5:34	5:48
	4:57	5:13	5:21	5:26	5:33	5:44	5:52	5:58	6:04	6:19
	5:16	5:32	5:40	5:45	5:52	6:03	6:14				
	5:32	5:49	5:57	6:03	6:11	6:23	6:31	6:39	6:48	7:04
	5:50	6:07	6:15	6:21	6:29	6:41	6:52				
	6:05	6:24	6:33	6:39	6:47	7:02	7:12	7:21	7:30	7:48
	6:24	6:42	6:51	6:57	7:05	7:20	7:37				
A	6:40	7:00	7:09	7:15	7:23	7:27	7:41	7:51	7:59	8:08	8:22
A	6:58	7:18	7:27	7:33	7:41	7:45	7:59	8:09	8:17	8:26	8:40
A	7:07	7:27	7:36	7:42	7:50	7:55						
	7:15	7:35	7:45	7:51	7:59	8:14	8:30				
A	7:34	7:54	8:03	8:09	8:17	8:21	8:35	8:45	8:53	9:02	9:16
	7:52	8:12	8:21	8:27	8:35	8:50	9:06				
A	8:10	8:30	8:39	8:45	8:53	8:57	9:11	9:21	9:29	9:38	9:52
	8:28	8:48	8:57	9:03	9:11	9:26	9:42				
	8:46	9:06	9:15	9:21	9:29	9:44	10:00				
A	9:04	9:24	9:33	9:39	9:47	9:51	10:05	10:15	10:23	10:32	10:46
	9:22	9:42	9:51	9:57	10:05	10:20	10:36				
	9:40	10:00	10:09	10:15	10:23	10:38	10:54				
A	9:57	10:17	10:27	10:33	10:42	10:46	11:01	11:11	11:19	11:28	11:43
	10:15	10:35	10:45	10:51	11:00	11:16	11:32				
	10:33	10:53	11:03	11:09	11:18	11:34	11:50				
A	10:51	11:11	11:21	11:27	11:36	11:40	11:55	12:05	12:13	12:22	12:37
	11:10	11:30	11:40	11:46	11:55	12:11	12:27				
	11:28	11:48	11:58	12:04	12:13	12:29	12:45				
A	11:44	12:04	12:14	12:20	12:29	12:33	12:48	12:58	1:06	1:15	1:30
	12:04	12:24	12:34	12:40	12:49	1:05	1:21				
	12:22	12:42	12:52	12:58	1:07	1:23	1:39				
A	12:40	1:00	1:10	1:16	1:25	1:29	1:44	1:54	2:02	2:11	2:26
	12:58	1:18	1:28	1:34	1:43	1:59	2:15				
	1:16	1:36	1:46	1:52	2:01	2:17	2:33				
S									2:46	2:55	3:06	3:21
A	1:30	1:51	2:02	2:10	2:18	2:23	2:38	2:48	2:57	3:08	3:23
	1:49	2:10	2:21	2:28	2:36	2:53	3:13				
S		2:25	2:35	2:42	2:51	2:55	3:13					
	2:11	2:32	2:43	2:50	2:58	3:15	3:35				
A	2:29	2:50	3:01	3:08	3:16	3:21	3:36	3:46	3:55	4:06	4:21
	2:47	3:08	3:19	3:26	3:34	3:51	4:11				
A	3:05	3:26	3:37	3:44	3:52	3:57	4:12	4:22	4:31	4:42	4:57
	3:23	3:44	3:55	4:02	4:10	4:27	4:47				
A	3:41	4:03	4:13	4:20	4:29	4:34	4:50	5:00	5:07	5:15	5:30
	3:59	4:21	4:31	4:38	4:47	5:05	5:26				
A	4:17	4:39	4:49	4:56	5:04	5:08	5:23	5:33	5:41	5:49	6:04
	4:35	4:57	5:07	5:14	5:22	5:38	5:56				
A	4:53	5:15	5:25	5:32	5:40	5:44	5:59	6:09	6:17	6:25	6:40
	5:12	5:34	5:44	5:50	5:58	6:14	6:32				
	5:33	5:53	6:03	6:10	6:18	6:32	6:47				
	5:55	6:15	6:24	6:30	6:37	6:51	7:00	7:06	7:13	7:26
	6:25	6:45	6:54	7:00	7:07	7:21	7:34				
	7:02	7:21	7:29	7:35	7:42	7:55	8:04	8:10	8:16	8:29
	7:47	8:06	8:14	8:20	8:27	8:40	8:53				
	8:36	8:52	8:59	9:05	9:12	9:25	9:33	9:38	9:44	9:56
	9:37	9:53	10:00	10:06	10:13	10:26	10:38				
	11:01	11:15	11:22	11:26	11:31	11:42	11:54				

A = Operates alternate routing serving the Braille Institute.

S = Operates on days Savanna, Anaheim and Los Alamitos High Schools are in session.

Route 42/42A

Seal Beach to Orange
*via Seal Beach Blvd /
 Los Alamitos Blvd / Lincoln Ave*

SATURDAY, SUNDAY and HOLIDAY: Eastbound
TO: The Village at Orange

	Pacific Coast Hwy & Balboa	Leisure World	Los Alamitos & Katella	Norwalk & Civic Center	Carson & Norwalk	Lincoln & Valley View	Braille Institute	Lincoln & Magnolia	Lincoln & Euclid	Lincoln & Harbor	Lincoln & State College	The Village at Orange
					5:46	5:54	6:06	6:13	6:16	6:23	6:38
	6:06	6:15	6:21	6:25	6:34	6:46	6:53	6:56	7:04	7:19
	6:40	6:50	6:58	7:03	7:12	7:26	7:33	7:37	7:46	8:01
A	7:10	7:21	7:29	7:35	7:46	7:59	8:05	8:13	8:17	8:26	8:41
A	7:45	7:56	8:04	8:10	8:21	8:34	8:40	8:48	8:52	9:01	9:16
					8:49	8:57	9:12	9:20	9:24	9:33	9:49
A	8:42	8:53	9:01	9:07	9:18	9:31	9:37	9:45	9:48	9:57	10:13
A	9:06	9:17	9:26	9:32	9:43	9:56	10:02	10:10	10:15	10:24	10:41
					10:01	10:12	10:27	10:35	10:39	10:48	11:04
A	9:52	10:04	10:13	10:19	10:30	10:45	10:50	11:00	11:05	11:14	11:31
					10:49	11:00	11:16	11:25	11:31	11:40	11:58
A	10:40	10:53	11:03	11:09	11:21	11:37	11:42	11:50	11:55	12:04	12:22
					11:38	11:50	12:06	12:15	12:21	12:30	12:48
A	11:31	11:44	11:54	12:00	12:12	12:27	12:32	12:40	12:45	12:54	1:12
					12:28	12:40	12:56	1:05	1:11	1:20	1:38
A	12:21	12:34	12:44	12:50	1:02	1:17	1:22	1:30	1:35	1:44	2:02
					1:20	1:31	1:47	1:55	2:00	2:09	2:26
A	1:11	1:25	1:36	1:41	1:52	2:07	2:12	2:20	2:25	2:34	2:52
					2:11	2:22	2:38	2:46	2:51	3:00	3:17
A	2:00	2:14	2:26	2:31	2:42	2:58	3:03	3:11	3:15	3:24	3:42
					3:00	3:11	3:28	3:36	3:41	3:51	4:09
A	2:52	3:05	3:17	3:21	3:32	3:48	3:53	4:01	4:05	4:14	4:32
					3:51	4:02	4:17	4:26	4:30	4:39	4:57
A	3:43	3:55	4:07	4:11	4:22	4:37	4:43	4:51	4:55	5:04	5:22
					4:41	4:52	5:07	5:16	5:20	5:29	5:47
A	4:34	4:46	4:57	5:03	5:14	5:28	5:33	5:41	5:44	5:53	6:11
A	5:04	5:16	5:26	5:32	5:44	5:58	6:03	6:11	6:14	6:22	6:40
	5:38	5:50	6:00	6:07	6:19	6:33	6:41	6:44	6:52	7:08
	6:36	6:46	6:55	7:00	7:11	7:24	7:31	7:34	7:42	7:56
	7:51	8:01	8:10	8:15	8:26	8:39	8:46	8:49	8:57	9:11

A = Operates alternate routing serving the Braille Institute.

Seal Beach to Orange
*via Seal Beach Blvd /
 Los Alamitos Blvd / Lincoln Ave*

Route 42/42A

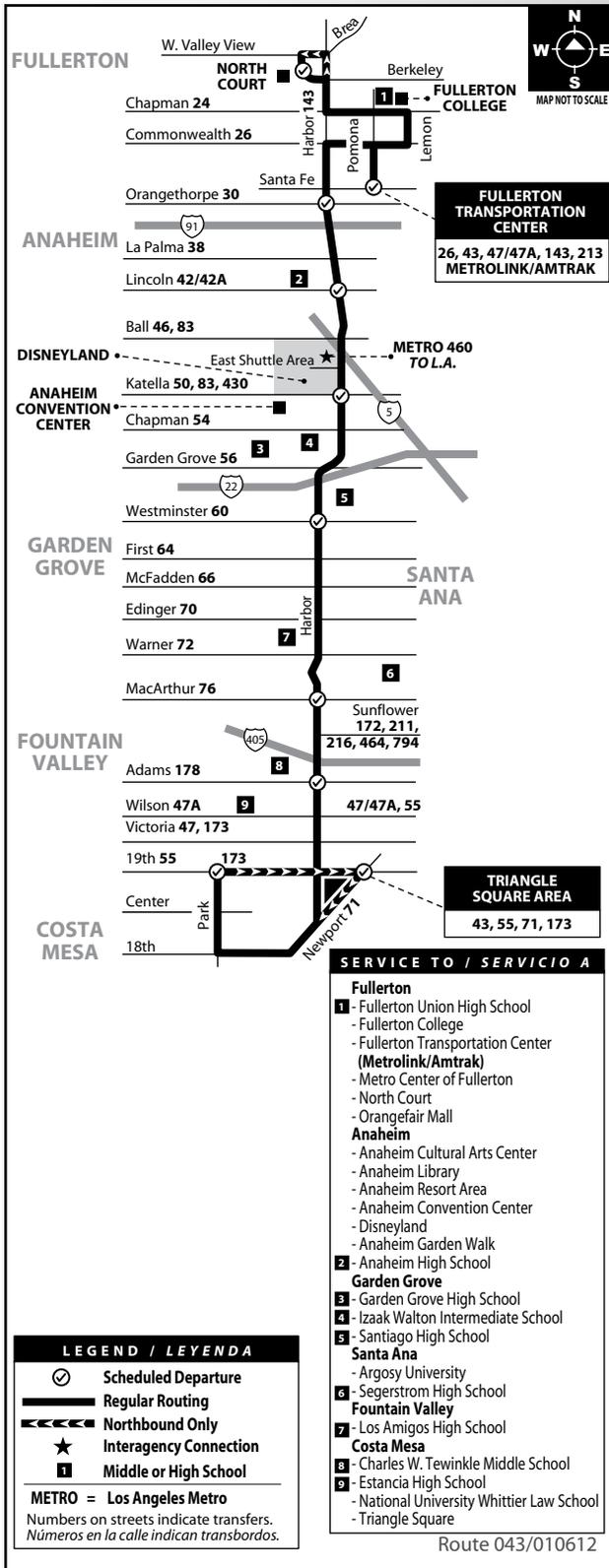
SATURDAY, SUNDAY and HOLIDAY: Westbound
TO: Hawaiian Gardens or Seal Beach

	The Village at Orange	Lincoln & State College	Lincoln & Harbor	Lincoln & Euclid	Lincoln & Magnolia	Braille Institute	Lincoln & Valley View	Carson & Norwalk	Norwalk & Civic Center	Los Alamitos & Katella	Leisure World	Pacific Coast Hwy & Balboa
	5:41	5:56	6:03	6:06	6:12	6:23	6:30	6:36	6:44	6:58
	6:26	6:41	6:48	6:51	6:57	7:08	7:15	7:21	7:29	7:43
A	6:59	7:17	7:26	7:31	7:38	7:42	7:57	8:06	8:13	8:20	8:34
A	7:39	7:57	8:06	8:11	8:18	8:22	8:37	8:47	8:55	9:02	9:16
	8:14	8:32	8:41	8:46	8:53	9:09	9:23				
A	8:49	9:07	9:16	9:21	9:28	9:32	9:48	9:59	10:07	10:15	10:29
	9:14	9:32	9:41	9:46	9:53	10:09	10:23				
A	9:40	9:58	10:07	10:11	10:18	10:22	10:38	10:50	10:58	11:06	11:20
	10:05	10:23	10:32	10:37	10:44	11:00	11:14				
A	10:27	10:49	10:58	11:02	11:08	11:12	11:29	11:39	11:47	11:55	12:09
	10:52	11:12	11:21	11:27	11:34	11:51	12:06				
A	11:18	11:38	11:47	11:52	12:00	12:04	12:21	12:31	12:38	12:47	1:02
	11:43	12:03	12:11	12:17	12:25	12:44	1:01				
A	12:09	12:29	12:37	12:42	12:49	12:53	1:12	1:22	1:29	1:38	1:54
	12:33	12:53	1:01	1:07	1:15	1:31	1:45				
A	12:59	1:19	1:27	1:32	1:39	1:43	2:00	2:10	2:17	2:25	2:41
	1:23	1:43	1:51	1:57	2:05	2:21	2:35				
A	1:49	2:09	2:17	2:22	2:29	2:33	2:50	3:00	3:07	3:15	3:31
	2:15	2:34	2:42	2:47	2:55	3:10	3:23				
A	2:40	2:59	3:07	3:12	3:20	3:24	3:40	3:50	3:57	4:05	4:22
	3:05	3:24	3:32	3:37	3:45	4:00	4:13				
A	3:30	3:49	3:57	4:02	4:10	4:14	4:30	4:40	4:47	4:55	5:12
	3:56	4:14	4:23	4:27	4:34	4:49	5:02				
A	4:20	4:39	4:47	4:52	4:59	5:03	5:17	5:27	5:34	5:41	5:58
	4:45	5:04	5:12	5:17	5:24	5:39	5:51				
A	5:10	5:29	5:37	5:42	5:49	5:52	6:06	6:15	6:22	6:29	6:45
A	5:36	5:55	6:03	6:07	6:14	6:18	6:32	6:41	6:48	6:55	7:09
	6:06	6:24	6:32	6:37	6:44	6:58	7:08	7:14	7:21	7:35
	7:01	7:19	7:27	7:32	7:39	7:53	8:03	8:09	8:16	8:30
	8:12	8:29	8:37	8:42	8:49	9:03	9:15				

A = Operates alternate routing serving the Braille Institute.

Route 43

Fullerton to Costa Mesa
via Harbor Blvd



MONDAY - FRIDAY: Northbound TO: Fullerton

	19th & Newport	Park & 19th	Harbor & Adams	Harbor & MacArthur	Harbor & Westminster	Harbor & Katella	Harbor & Lincoln	Harbor & Orangethorpe	Fullerton Transportation Center	North Court
4:00		4:08	4:13	4:24	4:37	4:46	4:52	4:56	5:01
4:14		4:22	4:27	4:38	4:51	5:00	5:06	5:10	5:15
4:28		4:36	4:41	4:52	5:05	5:14	5:20	5:24	5:29
4:42		4:50	4:55	5:07	5:21	5:30	5:38	5:42	5:50
4:58		5:05	5:10	5:22	5:36	5:45	5:53	5:57	6:05	
5:08		5:17	5:22	5:37	5:51	6:02	6:11	6:16	6:23	
5:23		5:32	5:37	5:52	6:06	6:17	6:26	6:31	6:38	
5:38		5:47	5:52	6:07	6:21	6:32	6:41	6:46	6:53	
5:48		5:58	6:05	6:22	6:38	6:49	6:58	7:03	7:13	
6:03		6:13	6:20	6:37	6:53	7:04	7:13	7:18	7:28	
6:18		6:28	6:35	6:52	7:08	7:19	7:28	7:33	7:43	
6:33		6:43	6:50	7:07	7:23	7:34	7:43	7:48	7:58	
6:46		6:57	7:05	7:22	7:40	7:52	8:01	8:05	8:15	
7:01		7:12	7:20	7:37	7:55	8:07	8:16	8:20	8:30	
7:14		7:25	7:33	7:50	8:08	8:20	8:29	8:33	8:43	
7:27		7:38	7:46	8:03	8:21	8:33	8:42	8:46	8:56	
7:42		7:53	8:01	8:18	8:36	8:48	8:57	9:01	9:11	
7:57		8:09	8:17	8:33	8:49	9:02	9:11	9:15	9:24	
8:12		8:24	8:32	8:48	9:04	9:17	9:26	9:30	9:39	
8:27		8:39	8:47	9:03	9:19	9:32	9:41	9:45	9:54	
8:42		8:54	9:02	9:18	9:34	9:47	9:56	10:00	10:09	
8:57		9:09	9:17	9:33	9:49	10:02	10:11	10:15	10:24	
9:12		9:24	9:32	9:48	10:04	10:17	10:26	10:30	10:39	
9:27		9:39	9:47	10:03	10:19	10:32	10:41	10:45	10:54	
9:42		9:54	10:02	10:18	10:34	10:47	10:56	11:00	11:09	
9:57		10:09	10:17	10:33	10:49	11:02	11:11	11:15	11:24	
10:12		10:24	10:32	10:48	11:04	11:17	11:26	11:30	11:39	
10:24		10:36	10:45	11:03	11:22	11:33	11:43	11:48	11:58	
10:40		10:52	11:01	11:19	11:38	11:49	11:59	12:04	12:14	
10:56		11:08	11:17	11:35	11:54	12:05	12:15	12:20	12:30	
11:12		11:24	11:33	11:51	12:10	12:21	12:31	12:36	12:46	
11:28		11:40	11:49	12:07	12:26	12:37	12:47	12:52	1:02	
11:43		11:55	12:04	12:22	12:41	12:52	1:02	1:07	1:17	
11:58		12:10	12:19	12:37	12:56	1:07	1:17	1:22	1:32	
12:13		12:25	12:34	12:52	1:11	1:22	1:32	1:37	1:47	
12:28		12:40	12:49	1:07	1:26	1:37	1:47	1:52	2:02	
12:43		12:55	1:04	1:22	1:41	1:52	2:02	2:07	2:17	

Fullerton to Costa Mesa
via Harbor Blvd

Route 43

MONDAY - FRIDAY: Northbound
TO: Fullerton (cont.)

MONDAY - FRIDAY: Southbound
TO: Costa Mesa

19th & Newport	Park & 19th	Harbor & Adams	Harbor & MacArthur	Harbor & Westminster	Harbor & Katella	Harbor & Lincoln	Harbor & Orangethorpe	Fullerton Transportation Center	North Court
	12:58	1:10	1:19	1:37	1:56	2:07	2:17	2:22	2:32
	1:13	1:25	1:34	1:52	2:11	2:22	2:32	2:37	2:47
	1:25	1:37	1:46	2:07	2:26	2:39	2:49	2:54	3:05
	1:40	1:52	2:01	2:22	2:41	2:54	3:04	3:09	3:20
	1:55	2:07	2:16	2:37	2:56	3:09	3:19	3:24	3:35
	2:10	2:22	2:31	2:52	3:11	3:24	3:34	3:39	3:50
	2:25	2:37	2:46	3:07	3:26	3:39	3:49	3:54	4:05
	2:40	2:52	3:01	3:22	3:41	3:54	4:04	4:09	4:20
	2:55	3:07	3:16	3:37	3:56	4:09	4:19	4:24	4:35
	3:10	3:22	3:31	3:52	4:11	4:24	4:34	4:39	4:50
	3:25	3:37	3:46	4:07	4:26	4:39	4:49	4:54	5:05
	3:40	3:52	4:01	4:22	4:41	4:54	5:04	5:09	5:20
	3:55	4:07	4:16	4:37	4:56	5:09	5:19	5:24	5:35
	4:08	4:20	4:29	4:52	5:13	5:27	5:37	5:42	5:52
	4:23	4:35	4:44	5:07	5:28	5:41	5:50	5:54	6:04
	4:39	4:52	5:01	5:22	5:41	5:52	6:01	6:05	6:15
	4:54	5:07	5:16	5:37	5:56	6:07	6:16	6:20	6:30
	5:09	5:22	5:31	5:52	6:11	6:22	6:31	6:35	6:45
	5:24	5:37	5:46	6:07	6:26	6:37	6:46	6:50	7:00
	5:39	5:52	6:01	6:22	6:41	6:52	7:01	7:05	7:15
	6:02	6:13	6:21	6:37	6:52	7:03	7:11	7:15	7:23
	6:17	6:28	6:36	6:52	7:07	7:18	7:26	7:30	7:38
	6:31	6:42	6:50	7:06	7:21	7:32	7:40	7:44	7:52
	6:45	6:56	7:04	7:20	7:35	7:46	7:54	7:58	8:06
	6:59	7:10	7:18	7:34	7:49	8:00	8:08	8:12	8:20
	7:13	7:24	7:32	7:48	8:03	8:14	8:22	8:26	8:34
	7:27	7:38	7:46	8:02	8:17	8:28	8:36	8:40	8:48
	7:42	7:53	8:01	8:17	8:30	8:41	8:49	8:53	9:00
	8:05	8:15	8:22	8:37	8:50	8:57	9:05	9:09	9:16
	8:29	8:39	8:46	9:01	9:14	9:21	9:29	9:33	9:40
	8:58	9:06	9:12	9:24	9:36	9:45	9:51	9:55	10:02
	9:23	9:31	9:37	9:49	10:01	10:10	10:16	10:20	10:27
9:59	10:07	10:13	10:25	10:37	10:46	10:52	10:56	11:03
10:34	10:42	10:48	11:00	11:12	11:21	11:27	11:31	11:38
11:04	11:12	11:18	11:30	11:42	11:51	11:57	12:01	12:08
11:34	11:42	11:48	12:00	12:12	12:21	12:27	12:31	12:38
12:34	12:42	12:48	1:00	1:12	1:21	1:27	1:31	1:38

North Court	Fullerton Transportation Center	Harbor & Orangethorpe	Harbor & Lincoln	Harbor & Katella	Harbor & Westminster	Harbor & MacArthur	Harbor & Adams	Park & 19th	19th & Newport
4:00	4:05	4:09	4:15	4:24	4:36	4:50	4:56	5:04	
4:15	4:20	4:24	4:30	4:39	4:51	5:05	5:11	5:19	
4:31	4:36	4:40	4:46	4:55	5:07	5:21	5:27	5:35	
4:47	4:52	4:56	5:02	5:11	5:23	5:37	5:43	5:51	
4:58	5:03	5:08	5:14	5:25	5:39	5:53	5:59	6:08	
5:12	5:17	5:22	5:28	5:39	5:53	6:07	6:13	6:22	
5:26	5:31	5:36	5:42	5:53	6:07	6:21	6:27	6:36	
5:36	5:42	5:47	5:54	6:05	6:22	6:39	6:48	6:59	
5:51	5:57	6:02	6:09	6:20	6:37	6:54	7:03	7:14	
6:06	6:12	6:17	6:24	6:35	6:52	7:09	7:18	7:29	
6:21	6:27	6:32	6:39	6:50	7:07	7:24	7:33	7:44	
6:36	6:42	6:47	6:54	7:05	7:22	7:39	7:48	7:59	
6:51	6:57	7:02	7:09	7:20	7:37	7:54	8:03	8:14	
6:59	7:06	7:12	7:20	7:34	7:52	8:07	8:15	8:27	
7:14	7:21	7:27	7:35	7:49	8:07	8:22	8:30	8:42	
7:29	7:36	7:42	7:50	8:04	8:22	8:37	8:45	8:57	
7:44	7:52	7:58	8:07	8:20	8:37	8:53	9:01	9:14	
7:59	8:07	8:13	8:22	8:35	8:52	9:08	9:16	9:29	
8:14	8:22	8:28	8:37	8:50	9:07	9:23	9:31	9:44	
8:29	8:37	8:43	8:52	9:05	9:22	9:38	9:46	9:59	
8:44	8:52	8:58	9:07	9:20	9:37	9:53	10:01	10:14	
8:59	9:07	9:13	9:22	9:35	9:52	10:08	10:16	10:29	
9:14	9:22	9:28	9:37	9:50	10:07	10:23	10:31	10:44	
9:29	9:37	9:43	9:52	10:05	10:22	10:38	10:46	10:59	
9:44	9:52	9:58	10:07	10:20	10:37	10:53	11:01	11:14	
9:59	10:07	10:13	10:22	10:35	10:52	11:08	11:16	11:29	
10:14	10:22	10:28	10:37	10:50	11:07	11:23	11:31	11:44	
10:29	10:37	10:43	10:52	11:05	11:22	11:38	11:46	11:59	
10:44	10:52	10:58	11:07	11:20	11:37	11:53	12:01	12:14	
10:58	11:07	11:13	11:22	11:34	11:52	12:09	12:18	12:31	
11:12	11:21	11:27	11:36	11:48	12:06	12:23	12:32	12:45	
11:26	11:35	11:41	11:50	12:02	12:20	12:37	12:46	12:59	
11:41	11:50	11:56	12:05	12:17	12:35	12:52	1:01	1:14	
11:56	12:05	12:11	12:20	12:32	12:50	1:07	1:16	1:29	
12:11	12:20	12:26	12:35	12:47	1:05	1:22	1:31	1:44	
12:27	12:36	12:42	12:51	1:03	1:21	1:38	1:47	2:00	
12:40	12:48	12:55	1:04	1:16	1:35	1:54	2:03	2:15	

Route 43

Fullerton to Costa Mesa via Harbor Blvd

MONDAY - FRIDAY: Southbound TO: Costa Mesa (cont.)

North Court	Fullerton Transportation Center	Harbor & Orangethorpe	Harbor & Lincoln	Harbor & Katella	Harbor & Westminster	Harbor & MacArthur	Harbor & Adams	Park & 19th	19th & Newport
12:54	1:02	1:09	1:18	1:30	1:49	2:08	2:17	2:29	
1:08	1:16	1:23	1:32	1:44	2:03	2:22	2:31	2:43	
1:23	1:31	1:38	1:47	1:59	2:18	2:37	2:46	2:58	
1:38	1:46	1:53	2:02	2:14	2:33	2:52	3:01	3:13	
1:53	2:01	2:08	2:17	2:29	2:48	3:07	3:16	3:28	
2:08	2:16	2:23	2:32	2:44	3:03	3:22	3:31	3:43	
2:23	2:31	2:38	2:47	2:59	3:18	3:37	3:46	3:58	
2:37	2:48	2:54	3:03	3:15	3:33	3:50	4:00	4:15	
2:52	3:03	3:09	3:18	3:30	3:48	4:05	4:15	4:30	
3:07	3:18	3:24	3:33	3:45	4:03	4:20	4:30	4:45	
3:22	3:33	3:39	3:48	4:00	4:18	4:35	4:45	5:00	
3:37	3:48	3:54	4:03	4:15	4:33	4:50	5:00	5:15	
3:52	4:03	4:09	4:18	4:30	4:48	5:05	5:15	5:30	
4:03	4:12	4:19	4:30	4:43	5:03	5:23	5:32	5:45	
4:18	4:27	4:34	4:45	4:58	5:18	5:38	5:47	6:00	
4:38	4:47	4:53	5:03	5:15	5:33	5:50	5:59	6:13	
4:53	5:02	5:08	5:18	5:30	5:48	6:05	6:14	6:28	
5:08	5:17	5:23	5:33	5:45	6:03	6:20	6:29	6:43	
5:23	5:32	5:38	5:48	6:00	6:18	6:35	6:44	6:58	
5:38	5:47	5:53	6:03	6:15	6:33	6:50	6:59	7:13	
5:53	6:02	6:08	6:18	6:30	6:48	7:05	7:14	7:28	
6:08	6:17	6:23	6:33	6:45	7:03	7:20	7:29	7:43	
6:28	6:36	6:42	6:50	7:02	7:18	7:32	7:39	7:50	
6:43	6:51	6:57	7:05	7:17	7:33	7:47	7:54	8:05	
6:58	7:06	7:12	7:20	7:32	7:48	8:02	8:09	8:20	
7:12	7:20	7:26	7:34	7:46	8:02	8:16	8:23	8:34	
7:26	7:34	7:40	7:48	8:00	8:16	8:30	8:37	8:48	
7:48	7:56	8:02	8:10	8:22	8:38	8:52	8:59	9:10	
8:08	8:16	8:22	8:30	8:42	8:58	9:12	9:19	9:27
8:30	8:38	8:44	8:52	9:04	9:20	9:34	9:41	9:49
9:11	9:18	9:23	9:30	9:41	9:56	10:10	10:17	10:25
9:49	9:55	10:00	10:07	10:17	10:29	10:41	10:48	10:57
10:20	10:26	10:31	10:38	10:48	11:00	11:12	11:19	11:28
10:50	10:56	11:01	11:08	11:18	11:30	11:42	11:49	11:58
11:23	11:28	11:33	11:38	11:47	12:00	12:12	12:17	12:26
12:23	12:28	12:33	12:38	12:47	1:00	1:12	1:17	1:26

SATURDAY: Northbound TO: Fullerton

19th & Newport	Park & 19th	Harbor & Adams	Harbor & MacArthur	Harbor & Westminster	Harbor & Katella	Harbor & Lincoln	Harbor & Orangethorpe	Fullerton Transportation Center	North Court
4:00	4:08	4:13	4:26	4:37	4:45	4:51	4:55	5:02
4:30	4:38	4:43	4:56	5:07	5:15	5:21	5:25	5:32
	4:59	5:08	5:13	5:26	5:37	5:45	5:51	5:55	6:02
	5:29	5:38	5:43	5:56	6:07	6:15	6:21	6:25	6:32
	5:55	6:04	6:11	6:26	6:40	6:50	6:57	7:01	7:08
	6:18	6:27	6:34	6:49	7:03	7:13	7:20	7:24	7:31
	6:39	6:48	6:55	7:10	7:24	7:34	7:41	7:45	7:52
	7:00	7:09	7:16	7:31	7:45	7:55	8:02	8:06	8:13
	7:16	7:26	7:34	7:52	8:08	8:19	8:28	8:33	8:42
	7:37	7:47	7:55	8:13	8:29	8:40	8:49	8:54	9:03
	7:57	8:07	8:15	8:33	8:49	9:00	9:09	9:14	9:23
	8:17	8:27	8:35	8:53	9:09	9:20	9:29	9:34	9:43
	8:38	8:49	8:57	9:13	9:32	9:44	9:53	9:58	10:07
	8:57	9:08	9:16	9:32	9:51	10:03	10:12	10:17	10:26
	9:16	9:27	9:35	9:51	10:10	10:22	10:31	10:36	10:45
	9:34	9:45	9:53	10:09	10:28	10:40	10:49	10:54	11:03
	9:52	10:03	10:11	10:27	10:46	10:58	11:07	11:12	11:21
	10:09	10:20	10:28	10:44	11:03	11:15	11:24	11:29	11:38
	10:26	10:37	10:45	11:01	11:20	11:32	11:41	11:46	11:55
	10:41	10:54	11:02	11:19	11:38	11:49	11:59	12:04	12:13
	10:59	11:12	11:20	11:37	11:56	12:07	12:17	12:22	12:31
	11:17	11:30	11:38	11:55	12:14	12:25	12:35	12:40	12:49
	11:35	11:48	11:56	12:13	12:32	12:43	12:53	12:58	1:07
	11:52	12:04	12:13	12:31	12:50	1:01	1:11	1:16	1:25
	12:10	12:22	12:31	12:49	1:08	1:19	1:29	1:34	1:43
	12:28	12:40	12:49	1:07	1:26	1:37	1:47	1:52	2:01
	12:46	12:58	1:07	1:25	1:44	1:55	2:05	2:10	2:19
	1:04	1:16	1:25	1:43	2:02	2:13	2:23	2:28	2:37
	1:22	1:34	1:43	2:01	2:20	2:31	2:41	2:46	2:55
	1:40	1:53	2:01	2:19	2:40	2:52	3:02	3:08	3:17
	1:58	2:11	2:19	2:37	2:58	3:10	3:20	3:26	3:35
	2:16	2:29	2:37	2:55	3:16	3:28	3:38	3:44	3:53
	2:34	2:47	2:55	3:13	3:34	3:46	3:56	4:02	4:11
	2:52	3:05	3:13	3:31	3:52	4:04	4:14	4:20	4:29
	3:10	3:23	3:31	3:49	4:10	4:22	4:32	4:38	4:47
	3:28	3:41	3:49	4:07	4:28	4:40	4:50	4:56	5:05
	3:47	3:59	4:07	4:25	4:45	4:56	5:06	5:11	5:20
	4:05	4:17	4:25	4:43	5:03	5:14	5:24	5:29	5:38
	4:23	4:35	4:43	5:01	5:21	5:32	5:42	5:47	5:56
	4:41	4:53	5:01	5:19	5:39	5:50	6:00	6:05	6:14
	4:59	5:11	5:19	5:37	5:57	6:08	6:18	6:23	6:32
	5:16	5:29	5:37	5:55	6:15	6:26	6:34	6:38	6:46
	5:36	5:49	5:57	6:15	6:35	6:46	6:54	6:58	7:06
	5:56	6:09	6:17	6:35	6:55	7:06	7:14	7:18	7:26
	6:22	6:33	6:40	6:57	7:14	7:25	7:33	7:37	7:45
	6:42	6:53	7:00	7:17	7:34	7:45	7:53	7:57	8:05
	7:02	7:13	7:20	7:37	7:54	8:05	8:13	8:17	8:25
	7:27	7:38	7:45	8:02	8:19	8:30	8:38	8:42	8:50
	7:58	8:09	8:16	8:33	8:50	9:01	9:09	9:13	9:21
	8:31	8:42	8:49	9:04	9:20	9:30	9:38	9:42	9:50
	9:27	9:38	9:45	10:00	10:16	10:26	10:34	10:38	10:46
10:33	10:41	10:47	11:00	11:13	11:22	11:29	11:34	11:41
11:33	11:41	11:47	12:00	12:13	12:22	12:29	12:34	12:41
12:33	12:41	12:47	1:00	1:13	1:22	1:29	1:34	1:41

Fullerton to Costa Mesa
via Harbor Blvd

Route 43

SATURDAY: Southbound
TO: Costa Mesa

North Court	Fullerton Transportation Center	Harbor & Orangethorpe	Harbor & Lincoln	Harbor & Katella	Harbor & Westminster	Harbor & MacArthur	Harbor & Adams	Park & 19th	19th & Newport
4:00	4:06	4:10	4:17	4:25	4:36	4:49	4:55	5:04	
4:30	4:36	4:40	4:47	4:55	5:06	5:19	5:25	5:34	
5:00	5:06	5:10	5:17	5:25	5:36	5:49	5:55	6:04	
5:25	5:31	5:35	5:42	5:50	6:01	6:14	6:20	6:29	
5:47	5:53	5:58	6:05	6:16	6:31	6:47	6:54	7:03	
6:17	6:23	6:28	6:35	6:46	7:01	7:17	7:24	7:33	
6:42	6:48	6:53	7:00	7:11	7:26	7:42	7:49	7:58	
7:05	7:11	7:16	7:23	7:34	7:49	8:05	8:12	8:21	
7:22	7:28	7:33	7:41	7:53	8:09	8:26	8:32	8:42	
7:42	7:48	7:53	8:01	8:13	8:29	8:46	8:52	9:02	
8:02	8:08	8:13	8:21	8:33	8:49	9:06	9:12	9:22	
8:22	8:28	8:33	8:41	8:53	9:09	9:26	9:32	9:42	
8:42	8:48	8:53	9:01	9:13	9:29	9:46	9:52	10:02	
9:00	9:06	9:11	9:19	9:31	9:47	10:04	10:10	10:20	
9:18	9:24	9:29	9:37	9:49	10:05	10:22	10:28	10:38	
9:36	9:42	9:47	9:55	10:07	10:23	10:40	10:46	10:56	
9:54	10:00	10:05	10:13	10:25	10:41	10:58	11:04	11:14	
10:04	10:11	10:18	10:27	10:40	10:59	11:16	11:24	11:37	
10:22	10:29	10:36	10:45	10:58	11:17	11:34	11:42	11:55	
10:40	10:47	10:54	11:03	11:16	11:35	11:52	12:00	12:13	
10:58	11:05	11:12	11:21	11:34	11:53	12:10	12:18	12:31	
11:16	11:23	11:30	11:39	11:52	12:11	12:28	12:36	12:49	
11:34	11:41	11:48	11:57	12:10	12:29	12:46	12:54	1:07	
11:52	11:59	12:06	12:15	12:28	12:47	1:04	1:12	1:25	
12:10	12:17	12:24	12:33	12:46	1:05	1:22	1:30	1:43	
12:28	12:35	12:42	12:51	1:04	1:23	1:40	1:48	2:01	
12:48	12:55	1:02	1:11	1:24	1:41	1:58	2:07	2:20	
1:06	1:13	1:20	1:29	1:42	1:59	2:16	2:25	2:38	
1:24	1:31	1:38	1:47	2:00	2:17	2:34	2:43	2:56	
1:42	1:49	1:56	2:05	2:18	2:35	2:52	3:01	3:14	
2:00	2:07	2:13	2:21	2:35	2:53	3:09	3:17	3:32	
2:18	2:25	2:31	2:39	2:53	3:11	3:27	3:35	3:50	
2:36	2:43	2:49	2:57	3:11	3:29	3:45	3:53	4:08	
2:54	3:01	3:07	3:15	3:29	3:47	4:03	4:11	4:26	
3:12	3:19	3:25	3:33	3:47	4:05	4:21	4:29	4:44	
3:30	3:37	3:43	3:51	4:05	4:23	4:39	4:47	5:02	
3:48	3:55	4:01	4:10	4:22	4:41	4:57	5:05	5:18	
4:06	4:13	4:19	4:28	4:40	4:59	5:15	5:23	5:36	
4:21	4:29	4:36	4:45	4:58	5:17	5:33	5:41	5:54	
4:39	4:47	4:54	5:03	5:16	5:35	5:51	5:59	6:12	
4:57	5:05	5:12	5:21	5:34	5:53	6:09	6:17	6:30	
5:15	5:23	5:30	5:39	5:52	6:11	6:27	6:35	6:48	
5:39	5:46	5:53	6:02	6:14	6:31	6:46	6:54	7:07	
5:59	6:06	6:13	6:22	6:34	6:51	7:06	7:14	7:27	
6:19	6:26	6:33	6:42	6:54	7:11	7:26	7:34	7:47	
6:39	6:46	6:53	7:02	7:14	7:31	7:46	7:54	8:07	
7:02	7:09	7:15	7:23	7:34	7:51	8:05	8:11	8:21	
7:25	7:32	7:38	7:46	7:57	8:14	8:28	8:34	8:44	
7:55	8:02	8:08	8:16	8:27	8:44	8:58	9:04	9:14	
8:31	8:36	8:41	8:49	9:00	9:14	9:27	9:34	••••	9:42
9:12	9:17	9:22	9:30	9:41	9:55	10:08	10:15	••••	10:23
10:17	10:22	10:27	10:35	10:46	11:00	11:13	11:20	••••	11:28
11:23	11:28	11:33	11:39	11:49	12:00	12:13	12:19	••••	12:27
12:23	12:28	12:33	12:39	12:49	1:00	1:13	1:19	••••	1:27

SUNDAY and HOLIDAY: Northbound
TO: Fullerton

19th & Newport	Park & 19th	Harbor & Adams	Harbor & MacArthur	Harbor & Westminster	Harbor & Katella	Harbor & Lincoln	Harbor & Orangethorpe	Fullerton Transportation Center	North Court
	4:00	4:08	4:14	4:26	4:36	4:45	4:51	4:57	5:04
	4:29	4:38	4:44	4:56	5:08	5:17	5:24	5:29	5:36
	4:59	5:08	5:14	5:26	5:38	5:47	5:54	5:59	6:06
	5:29	5:38	5:44	5:56	6:08	6:17	6:24	6:29	6:36
	5:59	6:08	6:14	6:26	6:38	6:47	6:54	6:59	7:06
	6:23	6:33	6:40	6:56	7:10	7:19	7:27	7:33	7:40
	6:53	7:03	7:10	7:26	7:40	7:49	7:57	8:03	8:08
	7:23	7:33	7:40	7:56	8:10	8:19	8:27	8:33	8:38
	7:41	7:51	7:58	8:14	8:28	8:37	8:45	8:51	8:56
	7:59	8:09	8:16	8:32	8:46	8:55	9:03	9:09	9:16
	8:14	8:26	8:34	8:50	9:06	9:17	9:25	9:31	9:38
	8:32	8:44	8:52	9:08	9:24	9:35	9:43	9:49	9:56
	8:50	9:02	9:10	9:26	9:42	9:53	10:01	10:07	10:14
	9:08	9:20	9:28	9:44	10:00	10:11	10:19	10:25	10:32
	9:26	9:38	9:46	10:02	10:18	10:29	10:37	10:43	10:50
	9:44	9:56	10:04	10:20	10:36	10:47	10:55	11:01	11:08
	10:02	10:14	10:22	10:38	10:54	11:05	11:13	11:19	11:26
	10:20	10:32	10:40	10:56	11:12	11:23	11:31	11:37	11:44
	10:36	10:48	10:56	11:12	11:28	11:39	11:47	11:53	12:00
	10:52	11:04	11:12	11:28	11:44	11:55	12:03	12:09	12:16
	11:10	11:22	11:30	11:46	12:02	12:13	12:21	12:27	12:34
	11:28	11:40	11:48	12:04	12:20	12:31	12:39	12:45	12:52
	11:46	11:58	12:06	12:22	12:38	12:49	12:57	1:03	1:10
	12:04	12:16	12:24	12:40	12:56	1:07	1:15	1:21	1:28
	12:22	12:34	12:42	12:58	1:14	1:25	1:33	1:39	1:46
	12:40	12:52	1:00	1:16	1:32	1:43	1:51	1:57	2:04
	12:58	1:10	1:18	1:34	1:50	2:01	2:09	2:15	2:22
	1:16	1:28	1:36	1:52	2:08	2:19	2:27	2:33	2:40
	1:33	1:45	1:53	2:09	2:25	2:36	2:44	2:50	2:57
	1:50	2:02	2:10	2:26	2:42	2:53	3:01	3:07	3:14
	2:07	2:19	2:27	2:43	2:59	3:10	3:18	3:24	3:31
	2:25	2:37	2:45	3:01	3:17	3:28	3:36	3:42	3:49
	2:43	2:55	3:03	3:19	3:35	3:46	3:54	4:00	4:07
	3:01	3:13	3:21	3:37	3:53	4:04	4:12	4:18	4:23
	3:20	3:32	3:40	3:56	4:12	4:23	4:31	4:37	4:42
	3:39	3:51	3:59	4:15	4:31	4:42	4:50	4:56	5:01
	3:58	4:10	4:18	4:34	4:50	5:01	5:09	5:15	5:20
	4:17	4:29	4:37	4:53	5:09	5:20	5:28	5:34	5:39
	4:39	4:51	4:59	5:15	5:31	5:42	5:50	5:56	6:01
	5:04	5:16	5:24	5:40	5:56	6:07	6:15	6:21	6:26
	5:29	5:41	5:49	6:05	6:21	6:32	6:40	6:46	6:51
	5:54	6:06	6:14	6:30	6:46	6:57	7:05	7:11	7:16
	6:24	6:36	6:44	7:00	7:16	7:27	7:35	7:41	7:46
	6:54	7:06	7:14	7:30	7:46	7:57	8:05	8:11	8:17
	7:24	7:36	7:44	8:00	8:16	8:27	8:35	8:41	8:47
	7:54	8:06	8:14	8:30	8:46	8:57	9:05	9:11	9:17
	8:24	8:36	8:44	9:00	9:16	9:27	9:35	9:41	9:47
	9:33	9:41	9:47	10:00	10:11	10:20	10:26	10:30	10:37
10:33	••••	10:41	10:47	11:00	11:11	11:20	11:26	11:30	11:38
11:33	••••	11:41	11:47	12:00	12:11	12:20	12:26	12:30	12:38
12:33	••••	12:41	12:47	1:00	1:11	1:20	1:26	1:30	1:38

Route 43

Fullerton to Costa Mesa
via Harbor Blvd

SUNDAY and HOLIDAY: Southbound
TO: Costa Mesa

North Court	Fullerton Transportation Center	Harbor & Orangehorpe	Harbor & Lincoln	Harbor & Katella	Harbor & Westminster	Harbor & MacArthur	Harbor & Adams	Park & 19th	19th & Newport
4:00	4:05	4:09	4:16	4:23	4:35	4:47	4:53	5:04	
4:30	4:35	4:39	4:46	4:53	5:05	5:17	5:23	5:34	
5:00	5:05	5:09	5:16	5:23	5:35	5:47	5:53	6:04	
5:30	5:35	5:39	5:46	5:53	6:05	6:17	6:23	6:34	
5:51	5:56	6:02	6:10	6:21	6:35	6:52	6:59	7:12	
6:21	6:26	6:32	6:40	6:51	7:05	7:22	7:29	7:42	
6:51	6:56	7:02	7:10	7:21	7:35	7:52	7:59	8:12	
7:20	7:25	7:31	7:39	7:50	8:04	8:21	8:28	8:41	
7:50	7:55	8:01	8:09	8:20	8:34	8:51	8:58	9:11	
8:20	8:25	8:31	8:39	8:50	9:04	9:21	9:28	9:41	
8:50	8:55	9:01	9:09	9:20	9:34	9:51	9:58	10:11	
9:12	9:18	9:24	9:32	9:43	9:57	10:14	10:21	10:34	
9:32	9:38	9:44	9:52	10:03	10:17	10:34	10:41	10:54	
9:50	9:56	10:02	10:10	10:20	10:37	10:53	11:01	11:15	
10:08	10:14	10:20	10:28	10:38	10:55	11:11	11:19	11:33	
10:26	10:32	10:38	10:46	10:56	11:13	11:29	11:37	11:51	
10:44	10:51	10:57	11:05	11:15	11:32	11:48	11:56	12:10	
11:03	11:10	11:16	11:24	11:34	11:51	12:07	12:15	12:29	
11:22	11:29	11:35	11:43	11:53	12:10	12:26	12:34	12:48	
11:41	11:48	11:54	12:02	12:12	12:29	12:45	12:53	1:07	
11:59	12:06	12:12	12:20	12:30	12:47	1:03	1:11	1:25	
12:14	12:21	12:27	12:35	12:45	1:02	1:18	1:26	1:40	
12:31	12:38	12:44	12:52	1:02	1:19	1:35	1:43	1:57	
12:49	12:56	1:02	1:10	1:20	1:37	1:53	2:01	2:15	
1:07	1:14	1:20	1:28	1:38	1:55	2:11	2:19	2:33	
1:25	1:32	1:38	1:46	1:56	2:13	2:29	2:37	2:51	
1:43	1:50	1:56	2:04	2:14	2:31	2:47	2:55	3:09	
2:01	2:08	2:14	2:22	2:32	2:49	3:05	3:13	3:27	
2:20	2:26	2:32	2:40	2:50	3:07	3:23	3:31	3:45	
2:38	2:44	2:50	2:58	3:08	3:25	3:41	3:49	4:03	
2:56	3:02	3:08	3:16	3:26	3:43	3:59	4:07	4:21	
3:15	3:21	3:27	3:35	3:45	4:02	4:18	4:26	4:40	
3:32	3:38	3:44	3:52	4:02	4:19	4:35	4:43	4:57	
3:50	3:56	4:02	4:10	4:20	4:37	4:53	5:01	5:15	
4:08	4:14	4:20	4:28	4:38	4:55	5:11	5:19	5:33	
4:26	4:32	4:38	4:46	4:56	5:13	5:29	5:37	5:51	
4:44	4:50	4:56	5:04	5:14	5:31	5:47	5:55	6:09	
5:02	5:08	5:14	5:22	5:32	5:49	6:05	6:13	6:27	
5:21	5:26	5:32	5:40	5:50	6:07	6:23	6:31	6:45	
5:50	5:55	6:01	6:09	6:19	6:36	6:52	7:00	7:14	
6:21	6:26	6:32	6:39	6:50	7:06	7:21	7:28	7:40	
6:51	6:56	7:02	7:09	7:20	7:36	7:51	7:58	8:10	
7:21	7:26	7:32	7:39	7:50	8:06	8:21	8:28	8:40	
7:51	7:56	8:02	8:09	8:20	8:36	8:51	8:58	9:10	
8:36	8:41	8:47	8:54	9:05	9:21	9:36	9:43	9:55	
9:21	9:26	9:31	9:36	9:47	9:59	10:12	10:17	10:24
10:22	10:27	10:32	10:37	10:48	11:00	11:13	11:18	11:25
11:22	11:27	11:32	11:37	11:48	12:00	12:13	12:18	12:26
12:22	12:27	12:32	12:37	12:48	1:00	1:13	1:18	1:26

When's
your next
bus?
OCTAGO
knows.

¿Cuándo
llegará
el siguiente
autobús?
OCTAGO
sabe.



OCTAGO (628246)



bus (space) stop # (space) route #
(example: bus 2912 33)

bus (espacio) stop # (espacio) # de ruta
(por ejemplo: bus 2912 33)



The next three scheduled arrival
times at your stop.

Los próximos tres tiempos
programados que el autobús
llegará a su parada.



For more details,
visit www.octa.net/octago.
Para más información,
visite www.octa.net/octago.

Times provided are scheduled
and are not "real time".

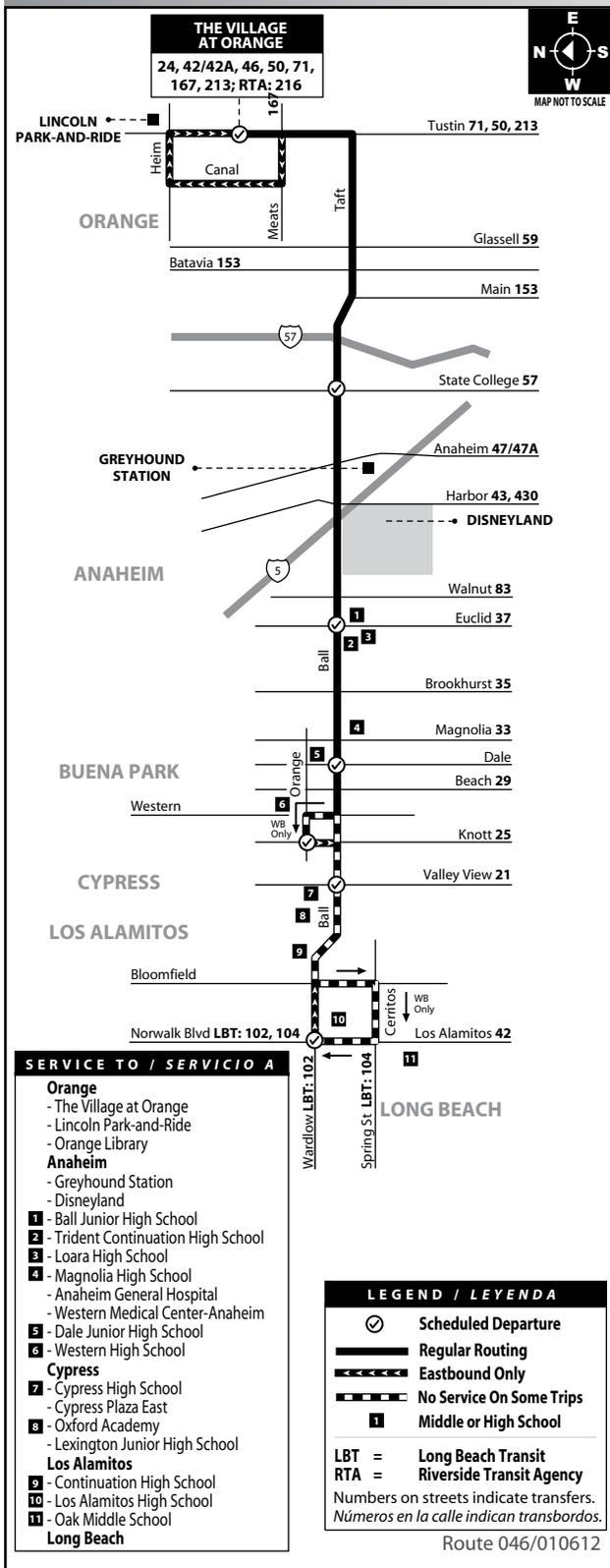
Los horarios proporcionados son
los que son programados y no son
en "tiempo real".

Msg & data rates may apply.
Tarifas de mensajería de texto
pueden aplicarse.



Los Alamitos to Orange via Ball Rd / Taft Ave

Route 46



MONDAY - FRIDAY: Eastbound TO: The Village at Orange

Norwalk & Wardlow	Ball & Valley View	Knott & Orange	Ball & Dale	Ball & Euclid	Ball & State College	The Village at Orange
4:30	4:37	4:44	4:52	5:05	5:23
5:20	5:27	5:34	5:42	5:55	6:13
		5:52	6:01	6:12	6:27	6:47
6:18	6:25	6:33	6:42	6:56	7:16
6:37	6:45	6:55	7:06	7:22	7:43
		7:03	7:15	7:30	7:48	8:09
7:17	7:27	7:39	7:54	8:11	8:33
		7:59	8:10	8:23	8:39	9:00
		8:15	8:29			
8:20	8:29	8:40	8:53	9:09	9:30
		9:03	9:12	9:23	9:38	9:58
9:24	9:33	9:42	9:54	10:09	10:29
		10:01	10:11	10:23	10:38	10:58
10:23	10:32	10:41	10:53	11:08	11:28
		11:00	11:11	11:23	11:39	12:00
11:23	11:32	11:42	11:53	12:09	12:30
		12:02	12:12	12:24	12:40	1:01
12:24	12:33	12:43	12:54	1:10	1:31
		1:02	1:13	1:24	1:40	2:01
1:23	1:32	1:42	1:53	2:09	2:30
		1:56	2:06	2:17	2:33	2:56
2:09	2:18	2:28	2:39	2:55	3:17
		2:31	2:41	2:56	3:13	3:35
		2:37	2:47	2:59	3:14	3:35
2:52	3:01	3:11	3:23	3:38	4:00
		3:25	3:35	3:47	4:02	4:23
3:40	3:49	3:59	4:11	4:26	4:48
		4:11	4:22	4:35	4:50	5:12
4:27	4:36	4:46	4:59	5:14	5:36
		4:58	5:09	5:23	5:38	6:00
5:27	5:36	5:46	5:58	6:13	6:34
6:30	6:39	6:47	6:58	7:11	7:30
7:32	7:41	7:49	7:58	8:11	8:30
8:34	8:42	8:49	8:58	9:10	9:26
9:36	9:43	9:50	9:58	10:09	10:24
10:39	10:45	10:52	10:58	11:09	11:23

S = Operates on days Magnolia High School is in session.

Route 46

Los Alamitos to Orange
via Ball Rd / Taft Ave

MONDAY - FRIDAY:
Westbound
TO: Los Alamitos

The Village at Orange	Ball & State College	Ball & Euclid	Ball & Dale	Knott & Orange	Ball & Valley View	Norwalk & Wardlow
4:29	4:42	4:51	4:59	5:07	5:17
4:59	5:12	5:21	5:29	5:37	5:47
5:27	5:41	5:51	6:00	6:08	6:19
5:52	6:07	6:19	6:29	6:41		
6:18	6:33	6:45	6:56	7:06	7:18
6:37	6:54	7:08	7:20	7:35		
6:59	7:16	7:30	7:42	7:54	8:07
7:21	7:38	7:52	8:03	8:14	8:26
7:43	8:01	8:16	8:27	8:41		
8:15	8:31	8:45	8:56	9:07	9:19
8:46	9:02	9:16	9:27	9:41		
9:16	9:33	9:46	9:57	10:08	10:18
9:46	10:03	10:16	10:27	10:41		
10:16	10:33	10:46	10:57	11:08	11:18
10:46	11:03	11:16	11:28	11:41		
11:15	11:32	11:45	11:57	12:07	12:19
11:44	12:01	12:16	12:28	12:42		
12:16	12:33	12:46	12:58	1:08	1:20
12:44	1:01	1:16	1:28	1:41		
1:16	1:33	1:46	1:59	2:09	2:22
1:44	2:01	2:16	2:29	2:44		
2:11	2:30	2:46	3:00	3:12	3:27
2:39	3:00	3:16	3:28	3:41		
3:09	3:30	3:46	3:58	4:08	4:22
3:35	3:55	4:11	4:23	4:36		
3:58	4:19	4:35	4:48	4:59	5:12
4:21	4:42	4:59	5:12	5:26		
4:44	5:06	5:23	5:36	5:46	5:59
5:09	5:31	5:47	5:58	6:11		
5:47	6:07	6:22	6:33	6:43	6:55
6:50	7:09	7:22	7:33	7:42	7:53
7:55	8:10	8:22	8:32	8:41	8:50
8:57	9:11	9:22	9:32	9:41	9:50
9:58	10:11	10:22	10:30	10:36	10:45
10:58	11:11	11:22	11:30	11:36	11:45

SAT, SUN and HOLIDAY:
Eastbound
TO: The Village at Orange

Norwalk & Wardlow	Ball & Valley View	Ball & Dale	Ball & Euclid	Ball & State College	The Village at Orange
6:35	6:41	6:48	6:58	7:12	7:28
7:17	7:25	7:33	7:43	7:57	8:14
8:01	8:09	8:18	8:29	8:43	9:02
8:51	8:59	9:08	9:19	9:33	9:52
9:41	9:49	9:58	10:09	10:23	10:43
10:29	10:38	10:48	10:59	11:14	11:35
11:19	11:28	11:38	11:49	12:04	12:25
12:09	12:18	12:28	12:39	12:54	1:15
1:00	1:09	1:19	1:30	1:45	2:06
1:51	2:00	2:10	2:21	2:36	2:57
2:42	2:51	3:01	3:12	3:27	3:48
3:33	3:42	3:52	4:03	4:18	4:39
4:24	4:33	4:43	4:53	5:07	5:27
5:15	5:23	5:33	5:43	5:57	6:16
6:05	6:13	6:23	6:33	6:47	7:06
6:59	7:06	7:14	7:23	7:36	7:53

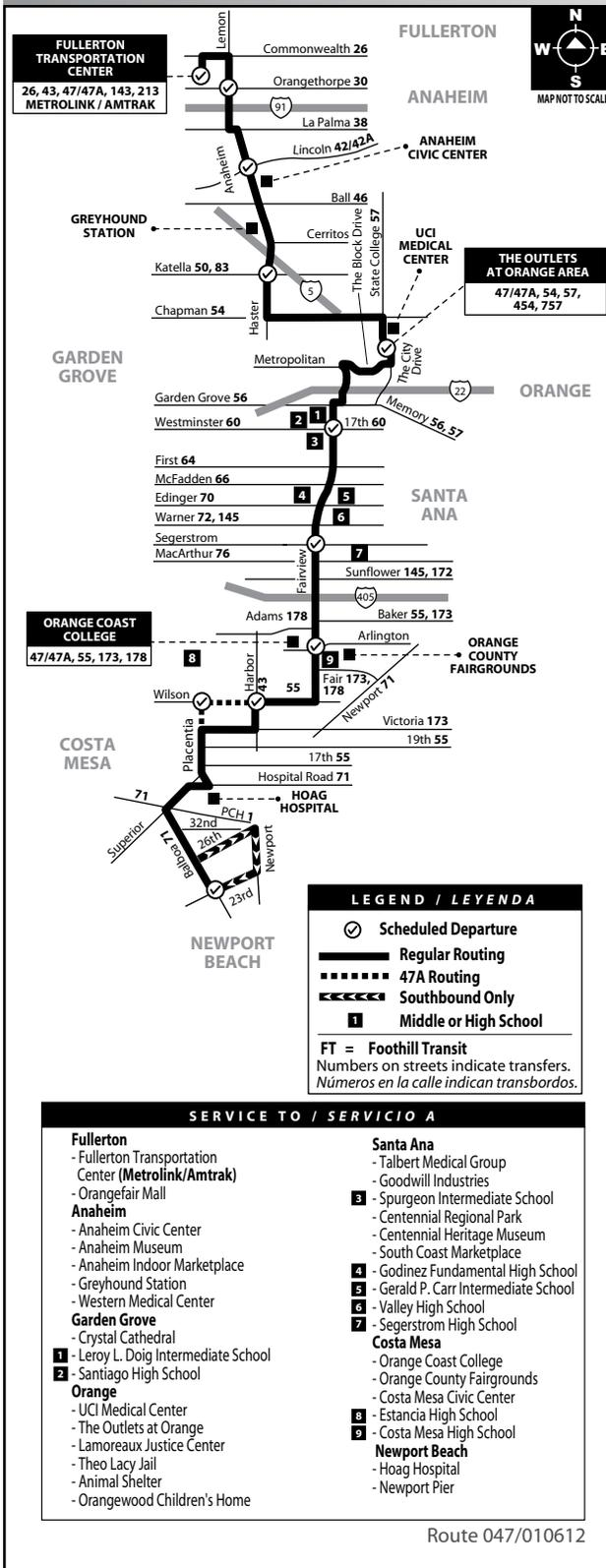
Operates Saturday Only.
Unicamente Los Sabados.

SAT, SUN and HOLIDAY:
Westbound
TO: Los Alamitos

The Village at Orange	Ball & State College	Ball & Euclid	Ball & Dale	Ball & Valley View	Norwalk & Wardlow
7:45	7:59	8:10	8:19	8:28	8:39
8:29	8:44	8:56	9:06	9:15	9:26
9:17	9:32	9:44	9:54	10:04	10:16
10:07	10:22	10:34	10:44	10:54	11:06
10:57	11:12	11:24	11:34	11:44	11:56
11:46	12:02	12:15	12:26	12:36	12:48
12:36	12:52	1:05	1:16	1:26	1:38
1:26	1:42	1:55	2:06	2:16	2:28
2:17	2:33	2:46	2:57	3:07	3:19
3:08	3:24	3:37	3:48	3:58	4:10
3:59	4:15	4:28	4:39	4:49	5:01
4:50	5:06	5:19	5:30	5:40	5:52
5:41	5:56	6:09	6:19	6:29	6:40
6:33	6:48	6:59	7:09	7:18	7:29
7:25	7:38	7:49	7:58	8:07	8:17

Fullerton to Newport Beach via Anaheim Blvd / Fairview St

Route 47/47A



MONDAY - FRIDAY: Northbound TO: Fullerton Transportation Center

	Balboa & 23rd	Wilson & Placentia	Wilson & Harbor	Fairview & Arlington	Fairview & Segerstrom	Fairview & Westminster	The Outlets at Orange	Anaheim & Katella	Anaheim & Lincoln	Lemon & Orangethorpe	Fullerton Transportation Center
	3:54	4:07	4:10	4:18	4:31	4:38	4:46	4:53	4:59	5:03
	4:33	4:49	4:52	5:00	5:14	5:23	5:34	5:45	5:52	5:57
	5:03	5:19	5:22	5:30	5:44	5:53	6:04	6:15	6:22	6:27
	5:23	5:39	5:42	5:50	6:04	6:13	6:24	6:35	6:42	6:47
	5:29	5:46	5:51	6:02	6:18	6:28	6:41	6:52	6:59	7:04
A	5:41	5:56	6:00	6:05	6:16	6:32	6:42	6:55	7:06	7:13	7:18
	5:57	6:14	6:19	6:30	6:46	6:56	7:09	7:20	7:27	7:32
	6:11	6:28	6:33	6:44	7:00	7:10	7:23	7:34	7:41	7:46
	6:26	6:43	6:48	6:59	7:15	7:25	7:38	7:49	7:56	8:01
A	6:39	6:54	6:58	7:03	7:14	7:30	7:40	7:53	8:04	8:11	8:16
	6:56	7:13	7:18	7:29	7:45	7:55	8:08	8:19	8:26	8:31
	7:05	7:27	7:33	7:43	8:00	8:10	8:21	8:32	8:40	8:45
	7:20	7:42	7:48	7:58	8:15	8:25	8:36	8:47	8:55	9:00
A	7:38	7:53	7:57	8:03	8:13	8:30	8:40	8:51	9:02	9:10	9:15
	7:55	8:17	8:23	8:33	8:50	9:00	9:11	9:22	9:30	9:35
	8:15	8:37	8:43	8:53	9:10	9:20	9:31	9:42	9:50	9:55
A	8:39	8:53	8:57	9:03	9:13	9:30	9:40	9:51	10:02	10:10	10:15
	8:55	9:17	9:23	9:33	9:50	10:00	10:11	10:22	10:30	10:35
	9:15	9:37	9:43	9:53	10:10	10:20	10:31	10:42	10:50	10:55
A	9:40	9:54	9:58	10:04	10:14	10:31	10:41	10:52	11:03	11:11	11:16
	9:56	10:17	10:23	10:34	10:49	11:00	11:13	11:26	11:34	11:39
	10:15	10:36	10:42	10:53	11:08	11:19	11:32	11:45	11:53	11:58
A	10:37	10:52	10:55	11:01	11:12	11:27	11:38	11:51	12:04	12:12	12:17
	10:53	11:14	11:20	11:31	11:46	11:57	12:10	12:23	12:31	12:36
	11:12	11:33	11:39	11:50	12:05	12:16	12:29	12:42	12:50	12:55
A	11:34	11:49	11:52	11:58	12:09	12:24	12:35	12:48	1:01	1:09	1:14
	11:50	12:11	12:17	12:28	12:43	12:54	1:07	1:20	1:28	1:33
	12:08	12:29	12:35	12:46	1:01	1:12	1:25	1:38	1:46	1:51
A	12:31	12:46	12:49	12:55	1:06	1:21	1:32	1:45	1:58	2:06	2:11
	12:48	1:09	1:15	1:26	1:41	1:52	2:05	2:18	2:26	2:31
	1:08	1:29	1:35	1:46	2:01	2:12	2:25	2:38	2:46	2:51
	1:27	1:47	1:52	2:04	2:21	2:32	2:45	2:59	3:07	3:13
A	1:39	1:55	1:58	2:03	2:15	2:32	2:44	2:58	3:12	3:20	3:26
	1:50	2:10	2:15	2:27	2:44	2:56	3:10	3:24	3:32	3:38
	2:02	2:22	2:27	2:39	2:56	3:08	3:22	3:36	3:44	3:50
	2:14	2:34	2:39	2:51	3:08	3:20	3:34	3:48	3:56	4:02
	2:20	2:39	2:45	2:58	3:20	3:32	3:44	3:57	4:05	4:11
A	2:30	2:49	2:55	3:08	3:30	3:42	3:54	4:07	4:15	4:21
	2:39	2:57	3:01	3:07	3:20	3:42	3:54	4:06	4:19	4:27	4:33
	2:53	3:12	3:18	3:31	3:53	4:05	4:17	4:30	4:38	4:44
	3:04	3:23	3:29	3:42	4:04	4:16	4:28	4:41	4:49	4:55
	3:16	3:35	3:41	3:54	4:16	4:28	4:40	4:53	5:01	5:07
	3:27	3:48	3:54	4:06	4:29	4:40	4:54	5:07	5:16	5:22
A	3:40	3:56	4:00	4:06	4:18	4:41	4:52	5:06	5:19	5:28	5:34
	3:51	4:12	4:18	4:30	4:53	5:04	5:18	5:31	5:40	5:46
	4:03	4:24	4:30	4:42	5:05	5:16	5:30	5:43	5:52	5:58
	4:18	4:39	4:45	4:57	5:20	5:31	5:45	5:58	6:07	6:13
A	4:34	4:50	4:54	5:00	5:12	5:35	5:46	6:00	6:13	6:22	6:28
	4:52	5:14	5:20	5:34	5:52	6:01	6:14	6:25	6:32	6:37
	5:06	5:28	5:34	5:48	6:06	6:15	6:28	6:39	6:46	6:51
A	5:22	5:44	5:50	6:04	6:22	6:31	6:44	6:55	7:02	7:07
	5:44	6:00	6:04	6:10	6:24	6:42	6:51	7:04	7:15	7:22	7:27
	6:02	6:24	6:30	6:44	7:02	7:11	7:24	7:35	7:42	7:47
	6:37	6:59	7:05	7:19	7:37	7:46	7:59	8:10	8:17	8:22
	7:23	7:41	7:46	7:56	8:11	8:21	8:32	8:40	8:47	8:52
	8:13	8:31	8:36	8:46	9:01	9:11	9:22	9:30	9:37	9:42
	9:03	9:21	9:26	9:36	9:51	10:01	10:12	10:20	10:27	10:32
	9:53	10:11	10:16	10:26	10:41	10:51	11:02	11:10	11:17	11:22

A = Operates routing via Fairview, Wilson, and Placentia

Route 47/47A

Fullerton to Newport Beach via Anaheim Blvd / Fairview St

MONDAY - FRIDAY: Southbound TO: Newport Beach

SATURDAY, SUNDAY and HOLIDAY: Northbound TO: Fullerton Transportation Center

	Fullerton Transportation Center	Lemon & Orangethorpe	Anaheim & Lincoln	Haster & Katella	The Outlets at Orange	Fairview & Westminster	Fairview & Segerstrom	Fairview & Arlington	Harbor & Wilson	Wilson & Placentia	Balboa & 23rd
A	4:32	4:34	4:41	4:49	4:57	4:42	4:56	5:04	5:09	5:26
	4:48	4:50	4:57	5:05	5:13	5:21	5:35	5:43	5:49	5:52	6:04
	5:01	5:04	5:11	5:21	5:29	5:39	5:54	6:04	6:12	6:32
	5:15	5:18	5:25	5:35	5:43	5:53	6:08	6:18	6:26	6:46
	5:29	5:32	5:39	5:49	5:57	6:07	6:22	6:32	6:40	7:00
A	5:44	5:47	5:54	6:04	6:12	6:22	6:37	6:47	6:52	6:55	7:09
	5:52	5:56	6:05	6:15	6:26	6:38	6:59	7:11	7:18	7:38
	6:07	6:11	6:20	6:30	6:41	6:53	7:14	7:26	7:33	7:53
A	6:19	6:23	6:32	6:42	6:53	7:05	7:26	7:38	7:46	7:49	8:05
	6:31	6:35	6:44	6:54	7:05	7:17	7:38	7:50	7:57	8:17
	6:42	6:46	6:55	7:05	7:16	7:28	7:49	8:01	8:08	8:28
	6:53	6:57	7:06	7:16	7:27	7:39	8:00	8:12	8:19	8:39
	7:03	7:07	7:17	7:29	7:39	7:51	8:06	8:19	8:26	8:46
A	7:20	7:24	7:33	7:45	7:53	8:06	8:21	8:35	8:42	9:03
	7:31	7:35	7:45	7:57	8:07	8:19	8:34	8:47	8:53	8:56	9:12
	7:42	7:46	7:56	8:08	8:18	8:30	8:45	8:58	9:05	9:25
	7:56	8:00	8:10	8:22	8:32	8:44	8:59	9:12	9:19	9:39
	8:11	8:15	8:25	8:37	8:47	8:59	9:14	9:27	9:34	9:54
A	8:30	8:34	8:44	8:56	9:06	9:18	9:33	9:46	9:52	9:55	10:11
	8:50	8:54	9:04	9:16	9:26	9:38	9:53	10:06	10:13	10:33
	9:10	9:14	9:24	9:36	9:46	9:58	10:13	10:26	10:33	10:53
A	9:29	9:32	9:43	9:55	10:06	10:18	10:33	10:44	10:52	10:56	11:12
	9:49	9:52	10:03	10:15	10:26	10:38	10:53	11:04	11:12	11:32
	10:09	10:12	10:23	10:35	10:46	10:58	11:13	11:24	11:32	11:52
A	10:29	10:32	10:43	10:55	11:06	11:18	11:33	11:44	11:52	11:56	12:12
	10:49	10:52	11:03	11:15	11:26	11:38	11:53	12:04	12:12	12:32
	11:09	11:12	11:23	11:35	11:46	11:58	12:13	12:24	12:32	12:52
A	11:29	11:32	11:43	11:55	12:06	12:18	12:33	12:44	12:52	12:56	1:12
	11:49	11:52	12:03	12:15	12:26	12:38	12:53	1:04	1:12	1:32
A	12:09	12:12	12:23	12:35	12:46	12:58	1:13	1:24	1:32	1:52
	12:27	12:31	12:42	12:54	1:06	1:18	1:36	1:47	1:55	1:59	2:16
	12:47	12:51	1:02	1:14	1:26	1:38	1:56	2:07	2:15	2:35
	1:07	1:11	1:22	1:34	1:46	1:58	2:16	2:27	2:35	2:55
	1:22	1:26	1:37	1:49	2:01	2:13	2:31	2:42	2:50	3:10
A	1:35	1:39	1:50	2:02	2:14	2:26	2:44	2:55	3:03	3:07	3:24
	1:48	1:52	2:03	2:15	2:27	2:39	2:57	3:08	3:16	3:36
	2:00	2:04	2:15	2:27	2:39	2:51	3:09	3:20	3:28	3:48
	2:12	2:16	2:27	2:39	2:51	3:03	3:21	3:32	3:40	4:00
	2:24	2:28	2:39	2:51	3:03	3:15	3:33	3:44	3:52	4:12
A	2:36	2:40	2:51	3:03	3:15	3:27	3:45	3:56	4:04	4:08	4:25
	2:49	2:53	3:04	3:16	3:28	3:40	3:58	4:09	4:17	4:37
	3:02	3:06	3:17	3:29	3:41	3:53	4:11	4:22	4:30	4:50
	3:14	3:18	3:29	3:41	3:53	4:05	4:23	4:34	4:42	5:02
	3:25	3:29	3:40	3:52	4:04	4:16	4:34	4:45	4:53	5:13
A	3:36	3:40	3:51	4:03	4:15	4:27	4:45	4:56	5:04	5:08	5:25
	3:48	3:52	4:03	4:15	4:27	4:39	4:57	5:08	5:16	5:36
	4:00	4:04	4:15	4:27	4:39	4:51	5:09	5:20	5:28	5:48
	4:15	4:19	4:30	4:42	4:54	5:06	5:24	5:35	5:43	6:03
	4:29	4:33	4:44	4:56	5:08	5:20	5:38	5:49	5:57	6:17
A	4:43	4:47	4:58	5:10	5:22	5:34	5:52	6:03	6:11	6:15	6:32
	4:57	5:01	5:12	5:24	5:36	5:48	6:06	6:17	6:25	6:45
	5:17	5:21	5:32	5:44	5:56	6:08	6:26	6:37	6:45	7:05
	5:38	5:41	5:52	6:04	6:16	6:28	6:43	6:53	7:00	7:18
	6:11	6:14	6:25	6:37	6:49	7:01	7:16	7:26	7:33	7:51
	6:44	6:47	6:58	7:10	7:22	7:34	7:49	7:59	8:06	8:24
	7:08	7:11	7:22	7:34	7:46	7:58	8:13	8:23	8:30	8:48
	7:58	8:01	8:12	8:24	8:36	8:48	9:03	9:13	9:20	9:38
	9:02	9:05	9:13	9:25	9:34	9:44	9:59	10:09	10:16	10:31
	10:06	10:08	10:18	10:28	10:36	10:46	10:58	11:04	11:09	11:24

	Balboa & 23rd	Wilson & Placentia	Wilson & Harbor	Fairview & Arlington	Fairview & Segerstrom	Fairview & Westminster	The Outlets at Orange	Anaheim & Katella	Anaheim & Lincoln	Lemon & Orangethorpe	Fullerton Transportation Center
A	5:03	5:18	5:23	5:32	5:46	5:52	6:01	6:10	6:16	6:19
	5:28	5:43	5:48	5:57	6:11	6:17	6:26	6:35	6:41	6:44
A	5:58	6:10	6:13	6:18	6:27	6:41	6:47	6:56	7:05	7:11	7:14
	6:27	6:43	6:48	6:57	7:11	7:17	7:27	7:39	7:45	7:48
A	6:57	7:09	7:13	7:18	7:27	7:41	7:47	7:57	8:09	8:15	8:18
	7:27	7:43	7:48	7:57	8:11	8:17	8:27	8:39	8:45	8:48
A	7:49	8:02	8:07	8:14	8:25	8:40	8:47	8:58	9:09	9:15	9:18
	8:19	8:37	8:44	8:55	9:10	9:17	9:28	9:39	9:45	9:48
A	8:49	9:02	9:07	9:14	9:25	9:40	9:47	9:58	10:09	10:15	10:18
	9:15	9:33	9:40	9:51	10:06	10:13	10:24	10:35	10:41	10:44
	9:35	9:53	10:00	10:11	10:26	10:33	10:44	10:55	11:01	11:04
A	9:55	10:08	10:13	10:20	10:31	10:46	10:53	11:04	11:15	11:21	11:24
	10:15	10:33	10:40	10:51	11:06	11:13	11:24	11:35	11:41	11:44
A	10:31	10:50	10:57	11:09	11:24	11:33	11:46	11:58	12:05	12:09
	10:53	11:06	11:12	11:19	11:31	11:46	11:55	12:08	12:20	12:27	12:31
A	11:13	11:32	11:39	11:51	12:06	12:15	12:28	12:40	12:47	12:51
	11:33	11:52	11:59	12:11	12:26	12:35	12:48	1:00	1:07	1:11
A	11:53	12:06	12:12	12:19	12:31	12:46	12:55	1:08	1:20	1:27	1:31
	12:13	12:32	12:39	12:51	1:06	1:15	1:28	1:40	1:47	1:51
A	12:33	12:52	12:59	1:11	1:26	1:35	1:48	2:00	2:07	2:11
	12:53	1:06	1:12	1:19	1:31	1:46	1:55	2:08	2:20	2:27	2:31
A	1:13	1:32	1:39	1:51	2:06	2:15	2:28	2:40	2:47	2:51
	1:33	1:52	1:59	2:11	2:26	2:35	2:48	3:00	3:07	3:11
A	1:53	2:06	2:12	2:19	2:31	2:46	2:55	3:08	3:20	3:27	3:31
	2:13	2:32	2:39	2:51	3:06	3:15	3:28	3:40	3:47	3:51
A	2:33	2:52	2:59	3:11	3:26	3:35	3:48	4:00	4:07	4:11
	2:53	3:06	3:12	3:19	3:31	3:46	3:55	4:08	4:20	4:27	4:31
A	3:13	3:32	3:39	3:51	4:06	4:15	4:28	4:40	4:47	4:51
	3:33	3:52	3:59	4:11	4:26	4:35	4:48	5:00	5:07	5:11
A	3:53	4:06	4:12	4:19	4:31	4:46	4:55	5:08	5:20	5:27	5:31
	4:23	4:42	4:49	5:01	5:16	5:25	5:38	5:50	5:57	6:01
A	4:53	5:06	5:12	5:19	5:31	5:46	5:55	6:08	6:20	6:27	6:31
	5:26	5:45	5:52	6:01	6:17	6:25	6:35	6:46	6:52	6:55
A	6:01	6:14	6:20	6:27	6:36	6:52	7:00	7:10	7:21	7:27	7:30
	6:36	6:55	7:02	7:11	7:27	7:35	7:45	7:56	8:02	8:05
	7:11	7:30	7:37	7:46	8:02	8:10	8:20	8:31	8:37	8:40
	7:46	8:05	8:12	8:21	8:37	8:45	8:55	9:06	9:12	9:15
	8:26	8:45	8:52	9:01	9:17	9:25	9:35	9:46	9:52	9:55
	9:23	9:42	9:49	9:58	10:14	10:22	10:32	10:43	10:49	10:52

A = Operates routing via Fairview, Wilson, and Placentia

Fullerton to Newport Beach
via Anaheim Blvd / Fairview St

Route 47/47A

SATURDAY, SUNDAY and HOLIDAY: Southbound
TO: Newport Beach

	Fullerton Transportation Center	Lemon & Orange	Anaheim & Lincoln	Haster & Katella	The Outlets at Orange	Fairview & Westminster	Fairview & Segerstrom	Fairview & Arlington	Harbor & Wilson	Wilson & Placentia	Balboa & 23rd
A	4:48	4:51	4:57	5:05	5:13	5:19	5:35	5:42	5:48	5:51	6:10
A	5:18	5:21	5:27	5:35	5:43	5:49	6:05	6:12	6:18	6:21	6:40
	5:49	5:52	5:58	6:06	6:14	6:20	6:36	6:43	6:49	7:11
A	6:14	6:17	6:23	6:31	6:39	6:45	7:01	7:08	7:14	7:17	7:36
	6:42	6:45	6:51	6:59	7:07	7:13	7:29	7:36	7:42	8:04
A	7:04	7:07	7:15	7:26	7:36	7:46	8:00	8:10	8:16	8:19	8:36
	7:33	7:36	7:44	7:55	8:05	8:15	8:29	8:39	8:45	9:05
A	8:01	8:04	8:12	8:23	8:33	8:43	8:57	9:07	9:13	9:16	9:33
	8:31	8:34	8:42	8:53	9:03	9:13	9:27	9:37	9:43	10:03
A	9:01	9:04	9:12	9:23	9:33	9:43	9:57	10:07	10:13	10:16	10:33
	9:28	9:31	9:39	9:50	10:00	10:10	10:24	10:34	10:40	11:00
	9:48	9:51	9:59	10:10	10:20	10:30	10:44	10:54	11:00	11:20
A	10:08	10:11	10:19	10:30	10:40	10:50	11:04	11:14	11:20	11:23	11:40
	10:28	10:31	10:39	10:50	11:00	11:10	11:24	11:34	11:40	12:00
	10:48	10:51	10:59	11:10	11:20	11:30	11:44	11:54	12:00	12:20
A	11:05	11:09	11:18	11:29	11:40	11:50	12:03	12:13	12:19	12:22	12:40
	11:25	11:29	11:38	11:49	12:00	12:10	12:23	12:33	12:39	1:00
	11:45	11:49	11:58	12:09	12:20	12:30	12:43	12:53	12:59	1:20
A	12:06	12:10	12:19	12:30	12:41	12:51	1:04	1:14	1:20	1:23	1:41
	12:25	12:29	12:38	12:49	1:00	1:10	1:23	1:33	1:39	2:00
	12:45	12:49	12:58	1:09	1:20	1:30	1:43	1:53	1:59	2:20
A	1:05	1:09	1:18	1:29	1:40	1:50	2:03	2:13	2:19	2:22	2:40
	1:25	1:29	1:38	1:49	2:00	2:10	2:23	2:33	2:39	3:00
	1:45	1:49	1:58	2:09	2:20	2:30	2:43	2:53	2:59	3:20
A	2:05	2:09	2:18	2:29	2:40	2:50	3:03	3:13	3:19	3:22	3:40
	2:26	2:30	2:39	2:50	3:01	3:11	3:24	3:34	3:40	4:01
	2:45	2:49	2:58	3:09	3:20	3:30	3:43	3:53	3:59	4:20
A	3:05	3:09	3:18	3:29	3:40	3:50	4:03	4:13	4:19	4:22	4:40
	3:25	3:29	3:38	3:49	4:00	4:10	4:23	4:33	4:39	5:00
	3:45	3:49	3:58	4:09	4:20	4:30	4:43	4:53	4:59	5:20
A	4:05	4:09	4:18	4:29	4:40	4:50	5:03	5:13	5:19	5:22	5:40
	4:35	4:39	4:48	4:59	5:10	5:20	5:33	5:43	5:49	6:10
A	5:05	5:09	5:18	5:29	5:40	5:50	6:03	6:13	6:19	6:22	6:40
	5:35	5:39	5:48	5:59	6:10	6:20	6:33	6:43	6:49	7:10
	6:05	6:09	6:18	6:29	6:40	6:50	7:03	7:13	7:19	7:40
	6:38	6:42	6:51	7:02	7:13	7:23	7:36	7:46	7:52	8:13
	7:16	7:21	7:29	7:39	7:48	7:58	8:10	8:19	8:25	8:44
	7:58	8:03	8:11	8:21	8:30	8:40	8:52	9:01	9:07	9:26
	8:58	9:03	9:11	9:21	9:30	9:40	9:52	10:01	10:07	10:26

A = Operates routing via Fairview, Wilson, and Placentia

All buses.
All trains.
All day.

\$7



INTRODUCING THE OCLINK PASS!

Our new weekday OCLINK pass gives you unlimited rides on Metrolink trains and OCTA buses* to your favorite destinations within Orange County. Use your OCLINK pass to catch an Angels game, go antiques in Orange, have dinner in Fullerton, or ride just about anywhere else in OC.

*Valid on all local fixed-route buses. Not valid on ACCESS and Express bus service.

OCLINK passes can be purchased:

1. Online at octa.net/OCLINK or call 714-560-5932
2. On all OCTA local fixed-route buses
3. At **Ralphs**, **VONS** and **PAVILIONS** supermarkets
4. At the OCTA Store in Orange
5. At Orange County Metrolink station ticket vending machines

If purchasing a prepaid pass, you must validate your ticket at a validating machine, located at all Metrolink stations, before boarding the train.



METROLINK
Expanded Service for Expanded Living

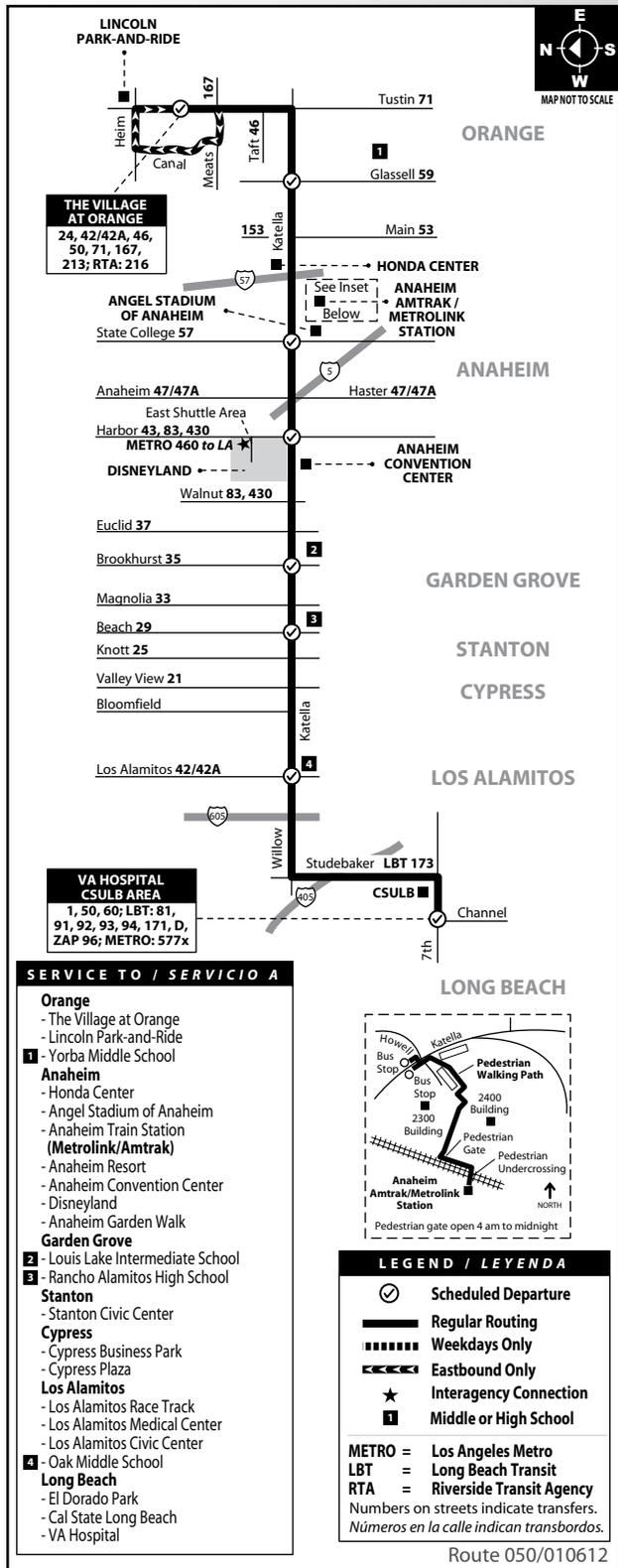


octa.net/OCLINK



Route 50

Long Beach to Orange
via Katella Ave



MONDAY - FRIDAY: Eastbound TO: The Village at Orange

7th & Channel	Katella & Los Alamitos	Katella & Beach	Katella & Brookhurst	Katella & Harbor	Katella & State College	Katella & Glassell	The Village at Orange
4:00	4:09	4:20	4:27	4:38	4:46	4:53	5:04
5:00	5:09	5:20	5:27	5:38	5:46	5:53	6:04
5:52	6:02	6:17	6:24	6:35	6:42	6:50	7:02
6:14	6:24	6:39	6:48	7:01	7:09	7:18	7:32
6:49	6:59	7:15	7:24	7:38	7:46	7:53	8:05
7:18	7:30	7:49	7:59	8:13	8:21	8:29	8:41
7:41	7:53	8:12	8:22	8:36	8:44	8:52	9:04
8:04	8:16	8:35	8:45	8:59	9:07	9:15	9:27
8:30	8:42	9:01	9:11	9:25	9:33	9:41	9:53
9:16	9:29	9:45	9:52	10:05	10:11	10:19	10:32
9:56	10:09	10:25	10:32	10:45	10:51	10:59	11:12
10:36	10:49	11:05	11:12	11:25	11:31	11:39	11:52
11:16	11:28	11:46	11:53	12:05	12:11	12:22	12:36
11:56	12:08	12:26	12:33	12:45	12:51	1:02	1:16
12:36	12:48	1:06	1:13	1:25	1:31	1:42	1:56
1:16	1:28	1:46	1:53	2:05	2:11	2:22	2:36
1:42	1:54	2:12	2:19	2:31	2:37	2:48	3:02
2:06	2:18	2:36	2:43	2:55	3:01	3:12	3:26
2:29	2:42	3:01	3:09	3:22	3:29	3:37	3:50
2:53	3:06	3:25	3:33	3:46	3:53	4:01	4:14
3:16	3:29	3:48	3:56	4:09	4:16	4:24	4:37
3:39	3:52	4:11	4:19	4:32	4:39	4:47	5:00
4:02	4:15	4:34	4:42	4:55	5:02	5:10	5:23
4:37	4:50	5:09	5:17	5:30	5:37	5:45	5:58
5:07	5:20	5:39	5:47	6:00	6:07	6:15	6:28
5:46	5:58	6:14	6:21	6:31	6:38	6:46	6:58
6:34	6:46	7:02	7:09	7:19	7:26	7:34	7:46
7:35	7:47	8:03	8:10	8:20	8:27	8:35	8:47
8:41	8:53	9:09	9:16	9:26	9:33	9:41	9:53
9:39	9:50	10:02	10:08	10:17	10:23	10:29	10:39
10:34	10:45	10:57	11:03	11:12	11:18	11:24	11:34
11:29	11:40	11:51	11:56	12:04	12:09	12:15	12:25
12:36	12:46	12:57	1:04	1:12	1:18	1:23	1:33

Long Beach to Orange
via Katella Ave

Route 50

MONDAY - FRIDAY: Westbound
TO: Long Beach

The Village at Orange	Katella & Glassell	Katella & State College	Katella & Harbor	Katella & Brookhurst	Katella & Beach	Katella & Los Alamitos	7th & Channel
4:00	4:09	4:16	4:23	4:33	4:40	4:52	5:05
5:00	5:09	5:16	5:23	5:33	5:40	5:52	6:05
5:27	5:37	5:46	5:52	6:02	6:09	6:24	6:39
5:58	6:08	6:17	6:23	6:33	6:41	6:59	7:15
6:28	6:38	6:47	6:53	7:03	7:11	7:29	7:45
6:50	7:00	7:10	7:18	7:28	7:36	7:52	8:09
7:15	7:25	7:35	7:43	7:53	8:01	8:17	8:34
7:40	7:50	8:00	8:08	8:18	8:26	8:42	8:59
8:05	8:15	8:25	8:33	8:43	8:51	9:07	9:24
8:30	8:40	8:50	8:58	9:08	9:16	9:32	9:49
9:00	9:11	9:20	9:28	9:38	9:46	10:04	10:20
9:40	9:51	10:00	10:08	10:18	10:26	10:44	11:00
10:20	10:31	10:40	10:48	10:58	11:06	11:24	11:40
11:00	11:11	11:20	11:28	11:38	11:46	12:04	12:20
11:40	11:51	12:00	12:08	12:18	12:26	12:44	1:00
12:20	12:31	12:40	12:48	12:58	1:06	1:24	1:40
12:54	1:05	1:14	1:22	1:32	1:40	1:58	2:14
1:29	1:40	1:49	1:57	2:07	2:15	2:33	2:49
2:02	2:14	2:23	2:32	2:44	2:53	3:14	3:35
2:26	2:38	2:47	2:56	3:08	3:17	3:38	3:59
2:49	3:01	3:10	3:19	3:31	3:40	4:01	4:22
3:15	3:27	3:36	3:45	3:57	4:06	4:27	4:48
3:39	3:52	4:03	4:11	4:22	4:31	4:47	5:05
4:05	4:18	4:29	4:37	4:48	4:57	5:13	5:31
4:27	4:40	4:51	4:59	5:10	5:19	5:35	5:53
4:50	5:03	5:14	5:22	5:33	5:42	5:58	6:16
5:36	5:49	6:00	6:08	6:19	6:28	6:44	7:02
6:21	6:33	6:43	6:52	7:04	7:11	7:27	7:48
7:11	7:20	7:29	7:37	7:47	7:54	8:08	8:22
8:13	8:22	8:31	8:39	8:49	8:56	9:10	9:24
9:08	9:17	9:26	9:34	9:44	9:51	10:05	10:19
10:08	10:17	10:26	10:34	10:44	10:51	11:05	11:19
11:17	11:24	11:30	11:39	11:48	11:54	12:06	12:18
12:31	12:38	12:44	12:53	1:02	1:08	1:20	1:32

SAT, SUN and HOLIDAY: Eastbound
TO: The Village at Orange

7th & Channel	Katella & Los Alamitos	Katella & Beach	Katella & Brookhurst	Katella & Harbor	Katella & State College	Katella & Glassell	The Village at Orange
4:00	4:11	4:24	4:31	4:41	4:48	4:57	5:08
5:04	5:15	5:28	5:35	5:45	5:52	6:01	6:12
6:01	6:11	6:26	6:34	6:45	6:52	7:01	7:14
7:03	7:13	7:28	7:36	7:47	7:54	8:03	8:16
7:56	8:08	8:24	8:33	8:49	8:55	9:05	9:21
8:58	9:10	9:26	9:35	9:51	9:57	10:07	10:23
10:00	10:12	10:28	10:37	10:53	10:59	11:09	11:25
11:03	11:16	11:32	11:39	11:55	12:03	12:14	12:28
12:05	12:18	12:34	12:41	12:57	1:05	1:16	1:30
1:07	1:20	1:36	1:43	1:59	2:07	2:18	2:32
2:09	2:22	2:38	2:45	3:01	3:09	3:20	3:34
3:11	3:24	3:40	3:47	4:03	4:11	4:22	4:36
4:18	4:29	4:45	4:52	5:05	5:13	5:23	5:38
5:20	5:31	5:47	5:54	6:07	6:15	6:25	6:40
6:22	6:33	6:49	6:56	7:09	7:17	7:27	7:42
7:24	7:36	7:51	7:56	8:06	8:14	8:22	8:35
8:31	8:43	8:58	9:03	9:13	9:21	9:29	9:42
9:17	9:29	9:44	9:49	9:59	10:07	10:15	10:28
10:06	10:18	10:33	10:38	10:48	10:56	11:04	11:17
11:21	11:31	11:42	11:47	11:54	11:59	12:05	12:16
12:43	12:53	1:04	1:09	1:16	1:21	1:27	1:38

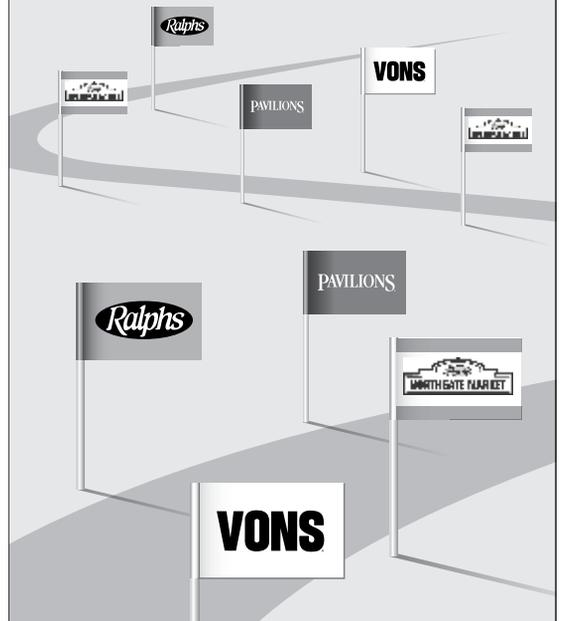
Route 50

Long Beach to Orange
via Katella Ave

SAT, SUN and HOLIDAY: Westbound
TO: Long Beach

The Village at Orange	Katella & Glassell	Katella & State College	Katella & Harbor	Katella & Brookhurst	Katella & Beach	Katella & Los Alamitos	7th & Channel
4:00	4:07	4:14	4:19	4:25	4:31	4:43	4:59
4:33	4:40	4:47	4:52	4:58	5:04	5:16	5:32
5:34	5:42	5:48	5:54	6:03	6:08	6:23	6:39
6:36	6:44	6:50	6:56	7:05	7:10	7:25	7:41
7:35	7:43	7:52	7:58	8:10	8:15	8:30	8:49
8:37	8:45	8:54	9:00	9:12	9:17	9:32	9:51
9:39	9:47	9:56	10:02	10:14	10:19	10:34	10:53
10:33	10:45	10:56	11:04	11:16	11:22	11:36	11:56
11:35	11:47	11:58	12:06	12:18	12:24	12:38	12:58
12:37	12:49	1:00	1:08	1:20	1:26	1:40	2:00
1:40	1:51	2:00	2:10	2:22	2:27	2:44	3:01
2:42	2:53	3:02	3:12	3:24	3:29	3:46	4:03
3:44	3:55	4:04	4:14	4:26	4:31	4:48	5:05
4:46	4:57	5:06	5:16	5:28	5:33	5:50	6:07
5:49	6:00	6:08	6:18	6:31	6:38	6:50	7:07
6:51	7:02	7:10	7:20	7:33	7:40	7:52	8:09
7:55	8:04	8:14	8:22	8:33	8:39	8:53	9:09
8:45	8:54	9:04	9:12	9:23	9:29	9:43	9:59
9:56	10:05	10:15	10:23	10:34	10:40	10:54	11:10
11:26	11:33	11:40	11:48	11:56	12:02	12:14	12:28
12:24	12:31	12:38	12:46	12:54	1:00	1:12	1:26

**Wherever you
get groceries
you can buy
your bus pass!**



The math is quite simple. When you use a bus pass instead of paying cash you save money. And now you can pick one up wherever you buy groceries. Ralphs. Vons. Pavilions. Northgate Market. There are over 200+ locations. Surely there's one just around the corner from you!

For a list of locations, visit
octa.net/buyapass

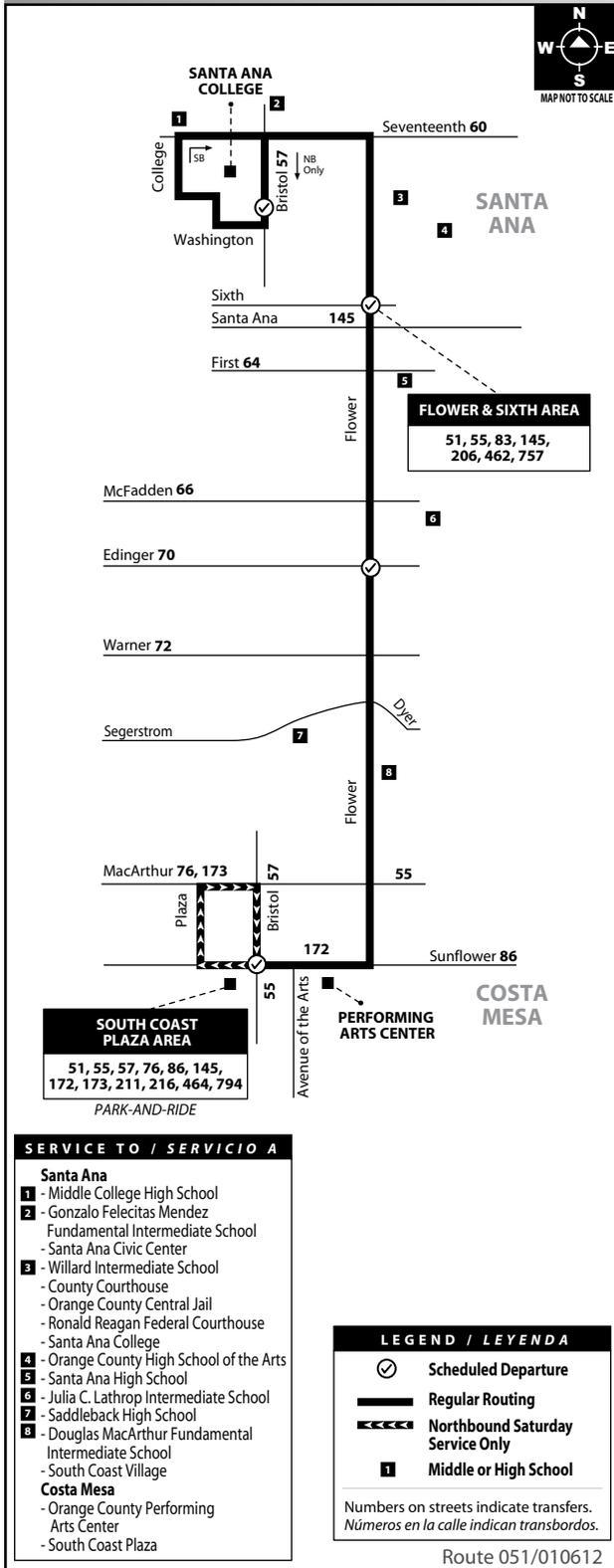


NOTE: No Sunday service.

NOTA: No hay servicio los domingos.

Santa Ana to Costa Mesa via Flower St

Route 51



MONDAY - FRIDAY: Northbound TO: Santa Ana

Sunflower & Park Center	Flower & Edinger	Flower & 6th	Bristol & Washington
4:50	4:58	5:03	5:09
5:20	5:30	5:38	5:45
5:50	6:00	6:08	6:15
6:20	6:30	6:38	6:45
6:42	6:55	7:07	7:18
7:20	7:33	7:45	7:56
7:50	8:03	8:11	8:17
8:20	8:33	8:41	8:47
9:09	9:19	9:26	9:36
9:50	10:00	10:07	10:17
10:35	10:45	10:52	11:02
11:20	11:30	11:37	11:47
12:05	12:15	12:22	12:32
12:50	1:04	1:12	1:23
1:35	1:49	1:57	2:08
2:20	2:34	2:42	2:53
2:55	3:09	3:17	3:28
3:20	3:34	3:43	3:52
3:50	4:04	4:13	4:22
4:20	4:34	4:43	4:52
4:50	5:05	5:15	5:25
5:20	5:35	5:45	5:55
5:50	6:05	6:15	6:25
6:45	6:59	7:05	7:12
7:45	7:55	8:01	8:08
8:45	8:55	9:01	9:08
9:45	9:55	10:01	10:08

MONDAY - FRIDAY: Southbound TO: South Coast Plaza

Bristol & Washington	Flower & 6th	Flower & Edinger	Sunflower & Bristol
5:26	5:35	5:41	5:53
5:58	6:09	6:17	6:29
6:28	6:39	6:47	6:59
6:56	7:07	7:17	7:29
7:21	7:35	7:47	8:01
7:59	8:10	8:18	8:31
8:27	8:38	8:46	8:59
8:57	9:08	9:16	9:29
9:42	9:53	10:01	10:14
10:27	10:38	10:46	10:59
11:12	11:23	11:31	11:44
11:57	12:08	12:16	12:29
12:40	12:52	1:00	1:14
1:26	1:38	1:46	2:00
2:11	2:23	2:31	2:45
2:56	3:08	3:16	3:30
3:30	3:43	3:52	4:05
3:55	4:08	4:17	4:30
4:25	4:38	4:47	5:00
4:55	5:08	5:17	5:30
5:29	5:42	5:51	6:04
6:00	6:13	6:22	6:35
6:34	6:47	6:56	7:09
7:38	7:47	7:55	8:09
8:39	8:49	8:54	9:04
9:41	9:51	9:56	10:06

Route 51

Santa Ana to Costa Mesa
via Flower St

NOTE: No Sunday service.

NOTA: No hay servicio los domingos.

SATURDAY: Northbound
TO: Santa Ana

Sunflower & Bristol	Flower & Edinger	Flower & 6th	Bristol & Washington
6:15	6:28	6:34	6:42
7:15	7:28	7:34	7:42
8:15	8:28	8:34	8:42
9:15	9:28	9:34	9:42
10:15	10:30	10:37	10:46
11:15	11:30	11:37	11:46
12:15	12:30	12:37	12:46
1:15	1:30	1:37	1:46
2:15	2:30	2:37	2:46
3:15	3:30	3:37	3:46
4:15	4:30	4:37	4:46
5:15	5:28	5:34	5:41
6:15	6:28	6:34	6:41
7:15	7:28	7:34	7:41

SATURDAY: Southbound
TO: South Coast Plaza

Bristol & Washington	Flower & 6th	Flower & Edinger	Sunflower & Bristol
7:02	7:10	7:18	7:29
8:02	8:10	8:18	8:29
9:02	9:10	9:18	9:29
10:02	10:10	10:18	10:29
10:58	11:08	11:17	11:29
11:58	12:08	12:17	12:29
12:58	1:08	1:17	1:29
1:58	2:08	2:17	2:29
2:58	3:08	3:17	3:29
3:58	4:08	4:17	4:29
4:58	5:08	5:17	5:29
6:03	6:11	6:18	6:29
7:03	7:11	7:18	7:29
8:03	8:11	8:18	8:29

When's
your next
bus?
OCTAGO
knows.

¿Cuándo
llegará
el siguiente
autobús?
OCTAGO
sabe.



OCTAGO (628246)



bus (space) stop # (space) route #
(example: bus 2912 33)

bus (espacio) stop # (espacio) # de ruta
(por ejemplo: bus 2912 33)



The next three scheduled arrival times at your stop.

Los próximos tres tiempos programados que el autobús llegará a su parada.



For more details, visit www.octa.net/octago.
Para más información, visite www.octa.net/octago.

Times provided are scheduled and are not "real time".

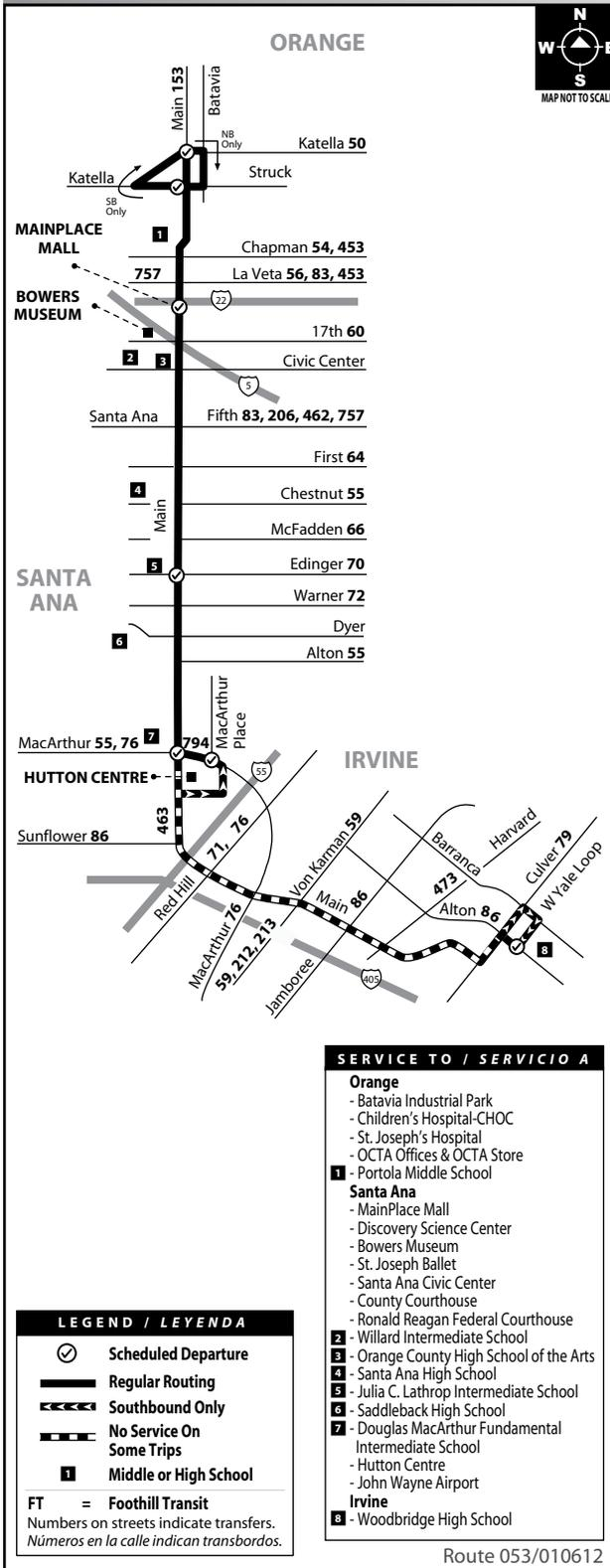
Los horarios proporcionados son los que son programados y no son en "tiempo real".

Msg & data rates may apply.
Tarifas de mensajería de texto pueden aplicarse.



Orange to Irvine
via Main St

Route 53



MONDAY - FRIDAY: Northbound
TO: Orange

West Yale Loop & Alton	MacArthur Blvd & MacArthur Pl	Main & MacArthur (Santa Ana)	Main & Edinger	Santa Ana MainPlace	Main & Katella	Struck & Main
	4:31	4:32	4:39	4:47	4:54	5:01
	4:54	4:55	5:03	5:15	5:21	5:28
	5:06	5:07	5:15	5:27	5:33	5:40
	5:18	5:19	5:27	5:39	5:45	5:52
5:14	5:28	5:37	5:51	5:59	6:06
	5:39	5:40	5:49	6:03	6:11	6:18
5:38	5:52	6:01	6:15	6:23	6:30
	6:02	6:03	6:12	6:27	6:36	6:43
	6:11	6:12	6:22	6:39	6:47	6:56
6:08	6:24	6:34	6:51	6:59	7:08
	6:35	6:36	6:46	7:03	7:11	7:20
	6:47	6:48	6:58	7:15	7:23	7:32
6:44	7:00	7:10	7:27	7:35	7:44
	7:09	7:10	7:20	7:39	7:48	7:56
	7:21	7:22	7:32	7:51	8:00	8:08
7:17	7:34	7:44	8:03	8:12	8:20
	7:45	7:46	7:56	8:15	8:24	8:32
7:41	7:58	8:08	8:27	8:36	8:44
	8:08	8:09	8:19	8:39	8:47	8:55
8:00	8:21	8:31	8:51	8:59	9:07
	8:32	8:33	8:43	9:03	9:11	9:19
8:24	8:45	8:55	9:15	9:23	9:31
	8:56	8:57	9:07	9:27	9:37	9:45
	9:08	9:09	9:19	9:39	9:49	9:57
9:05	9:23	9:33	9:51	10:00	10:08
	9:34	9:35	9:45	10:03	10:12	10:20
	9:46	9:47	9:57	10:15	10:24	10:32
	9:55	9:56	10:06	10:27	10:36	10:44
9:49	10:08	10:18	10:39	10:48	10:56
	10:19	10:20	10:30	10:51	11:00	11:08
	10:31	10:32	10:42	11:03	11:12	11:20
10:25	10:44	10:54	11:15	11:24	11:32
	10:55	10:56	11:06	11:27	11:36	11:44
	11:07	11:08	11:18	11:39	11:48	11:56
11:01	11:20	11:30	11:51	12:00	12:08
	11:29	11:30	11:41	12:03	12:14	12:22
	11:41	11:42	11:53	12:15	12:26	12:34
	11:53	11:54	12:05	12:27	12:38	12:46
11:44	12:03	12:15	12:39	12:49	12:59
	12:16	12:17	12:29	12:51	1:01	1:09
	12:28	12:29	12:41	1:03	1:13	1:21

Route 53

Orange to Irvine
via Main St

MONDAY - FRIDAY: Northbound
TO: Orange (cont)

West Yale Loop & Alton	MacArthur Blvd & MacArthur Pl	Main & MacArthur (Santa Ana)	Main & Edinger	Santa Ana MainPlace	Main & Katella	Struck & Main
12:23	12:41	12:53	1:15	1:25	1:33
	12:54	12:55	1:05	1:27	1:37	1:45
	1:06	1:07	1:17	1:39	1:49	1:57
	1:18	1:19	1:29	1:51	2:01	2:09
1:09	1:31	1:41	2:03	2:13	2:21
	1:42	1:43	1:53	2:15	2:25	2:33
	1:54	1:55	2:05	2:27	2:37	2:45
1:41	2:04	2:17	2:39	2:49	2:57
	2:15	2:16	2:29	2:51	3:01	3:09
	2:27	2:28	2:41	3:03	3:13	3:21
2:17	2:40	2:53	3:15	3:25	3:33
	2:51	2:52	3:05	3:27	3:37	3:45
	3:03	3:04	3:17	3:39	3:49	3:57
2:53	3:16	3:29	3:51	4:01	4:09
	3:27	3:28	3:41	4:03	4:13	4:21
3:17	3:40	3:53	4:15	4:25	4:33
	3:52	3:53	4:05	4:27	4:38	4:45
3:42	4:05	4:17	4:39	4:50	4:57
	4:12	4:13	4:26	4:51	5:01	5:09
	4:24	4:25	4:38	5:03	5:13	5:21
4:13	4:37	4:50	5:15	5:25	5:33
	4:48	4:49	5:02	5:27	5:37	5:45
4:37	5:01	5:14	5:39	5:49	5:57
	5:14	5:15	5:28	5:51	6:00	6:08
5:04	5:27	5:40	6:03	6:12	6:20
	5:38	5:39	5:52	6:15	6:24	6:32
	5:50	5:51	6:04	6:27	6:36	6:44
5:40	6:03	6:16	6:39	6:48	6:56
	6:18	6:19	6:30	6:51	6:58	7:05
6:11	6:31	6:42	7:03	7:10	7:17
	6:49	6:50	7:00	7:18	7:25	7:32
6:47	7:05	7:15	7:33	7:40	7:47
	7:19	7:20	7:30	7:48	7:55	8:02
7:23	7:39	7:47	8:03	8:10	8:17
	7:58	7:59	8:07	8:23	8:30	8:37
	8:18	8:19	8:27	8:43	8:50	8:57
8:23	8:39	8:47	9:03	9:10	9:17
	9:00	9:01	9:09	9:23	9:30	9:36
	9:30	9:31	9:39	9:53	10:00	10:06
	10:09	10:10	10:17	10:29	10:35	10:42
	11:09	11:10	11:17	11:29	11:35	11:42

MONDAY - FRIDAY: Southbound
TO: Hutton Centre or Irvine

Struck & Main	Main & Katella	Santa Ana MainPlace	Main & Edinger	Main & MacArthur (Santa Ana)	MacArthur Blvd & MacArthur Pl	West Yale Loop & Alton
4:37	4:39	4:46	5:00	5:08	5:28
4:59	5:01	5:08	5:22	5:30	5:50
5:14	5:16	5:23	5:37	5:45	6:05
5:26	5:28	5:35	5:49	5:57	6:17
5:37	5:39	5:47	6:01	6:10	6:15	
5:48	5:50	5:59	6:16	6:25	6:47
6:00	6:02	6:11	6:28	6:37	6:59
6:12	6:14	6:23	6:40	6:49	7:11
6:24	6:26	6:35	6:53	7:04	7:28
6:36	6:38	6:47	7:05	7:16	7:21	
6:48	6:50	6:59	7:17	7:28	7:33	
7:00	7:02	7:11	7:29	7:40	8:04
7:11	7:13	7:23	7:44	7:55	8:02	
7:23	7:25	7:35	7:56	8:07	8:14	
7:35	7:37	7:47	8:06	8:16	8:23	
7:47	7:49	7:59	8:18	8:28	8:54
7:59	8:01	8:11	8:28	8:37	8:43	
8:11	8:13	8:23	8:40	8:49	8:55	
8:23	8:25	8:35	8:52	9:01	9:26
8:35	8:37	8:47	9:04	9:13	9:19	
8:47	8:49	8:59	9:16	9:25	9:31	
8:59	9:01	9:11	9:28	9:37	10:02
9:11	9:13	9:23	9:40	9:49	9:55	
9:22	9:24	9:35	9:52	10:02	10:09	
9:34	9:36	9:47	10:04	10:14	10:21	
9:46	9:48	9:59	10:16	10:26	10:51
9:58	10:00	10:11	10:28	10:38	10:45	
10:10	10:12	10:23	10:40	10:50	10:57	
10:23	10:25	10:35	10:53	11:03	11:26
10:35	10:37	10:47	11:05	11:15	11:21	
10:46	10:48	10:59	11:19	11:30	11:37	
10:58	11:00	11:11	11:31	11:42	12:03
11:10	11:12	11:23	11:43	11:54	12:01	
11:22	11:24	11:35	11:55	12:06	12:13	
11:34	11:36	11:47	12:06	12:17	12:42
11:45	11:47	11:59	12:20	12:30	12:36	
11:57	11:59	12:11	12:32	12:42	12:48	
12:09	12:11	12:23	12:44	12:54	1:00	
12:21	12:23	12:35	12:56	1:06	1:30
12:33	12:35	12:47	1:06	1:16	1:22	
12:45	12:47	12:59	1:18	1:28	1:34	

MONDAY - FRIDAY: Southbound
TO: Hutton Centre or Irvine (cont)

Struck & Main	Main & Katella	Santa Ana MainPlace	Main & Edinger	Main & MacArthur (Santa Ana)	MacArthur Blvd & MacArthur Pl	West Yale Loop & Alton
12:56	12:58	1:11	1:31	1:41	2:08
1:08	1:10	1:23	1:42	1:52	1:57	
1:20	1:22	1:35	1:54	2:04	2:09	
1:32	1:34	1:47	2:06	2:16	2:40
1:44	1:46	1:59	2:18	2:28	2:33	
1:56	1:58	2:11	2:32	2:42	2:48	
2:08	2:10	2:23	2:45	2:56	3:23
2:20	2:22	2:35	2:57	3:08	3:15	
2:32	2:34	2:47	3:09	3:20	3:27	
2:44	2:46	2:59	3:21	3:32	3:59
2:57	2:59	3:11	3:32	3:42	3:49	
3:09	3:11	3:23	3:44	3:54	4:19
3:21	3:23	3:35	3:56	4:06	4:13	
3:33	3:35	3:47	4:08	4:18	4:25	
3:45	3:47	3:59	4:20	4:30	4:55
3:57	3:59	4:11	4:32	4:42	4:49	
4:09	4:11	4:23	4:44	4:54	5:19
4:21	4:23	4:35	4:56	5:06	5:13	
4:33	4:35	4:47	5:08	5:18	5:25	
4:45	4:47	4:59	5:20	5:30	5:55
4:57	4:59	5:11	5:32	5:42	5:49	
5:10	5:12	5:23	5:44	5:54	5:59	
5:22	5:24	5:35	5:56	6:06	6:11	
5:34	5:36	5:47	6:08	6:18	6:40
5:46	5:48	5:59	6:20	6:30	6:35	
5:59	6:01	6:11	6:32	6:41	6:46	
6:11	6:13	6:23	6:44	6:53	6:58	
6:23	6:25	6:35	6:53	7:02	7:07	
6:35	6:37	6:47	7:05	7:14	7:38
6:47	6:49	6:59	7:17	7:26	7:31	
7:02	7:04	7:14	7:30	7:38	7:43	
7:17	7:19	7:29	7:45	7:53	7:58	
7:37	7:39	7:49	8:05	8:13	8:35
8:02	8:04	8:14	8:30	8:38	8:43	
8:33	8:35	8:44	8:58	9:05	9:10	
9:03	9:05	9:14	9:28	9:35	9:40	
9:38	9:40	9:49	10:03	10:10	10:15	
10:15	10:17	10:24	10:36	10:43	10:48	
11:04	11:06	11:12	11:23	11:29	11:33	
12:09	12:11	12:17	12:28	12:34	12:38	

SATURDAY: Northbound
TO: Orange

West Yale Loop & Alton	MacArthur Blvd & MacArthur Pl	Main & MacArthur (Santa Ana)	Main & Edinger	Santa Ana MainPlace	Main & Katella	Struck & Main
	5:57	5:58	6:06	6:21	6:29	6:34
6:05	6:18	6:26	6:41	6:49	6:54
	6:33	6:35	6:43	6:59	7:08	7:13
	6:48	6:50	6:58	7:14	7:23	7:28
6:52	7:05	7:13	7:29	7:38	7:43
	7:18	7:20	7:28	7:44	7:53	7:58
	7:33	7:35	7:43	7:59	8:08	8:13
7:32	7:48	7:58	8:15	8:24	8:29
	8:01	8:03	8:13	8:30	8:39	8:44
	8:16	8:18	8:28	8:45	8:54	8:59
8:17	8:33	8:43	9:00	9:09	9:14
	8:46	8:48	8:58	9:15	9:24	9:29
	9:01	9:03	9:13	9:30	9:39	9:44
9:02	9:18	9:28	9:45	9:54	9:59
	9:31	9:33	9:43	10:00	10:09	10:14
	9:45	9:47	9:58	10:18	10:29	10:33
9:47	10:02	10:13	10:33	10:44	10:48
	10:15	10:17	10:28	10:48	10:59	11:03
	10:29	10:31	10:43	11:04	11:16	11:21
10:30	10:46	10:58	11:19	11:31	11:36
	11:00	11:02	11:13	11:33	11:43	11:48
	11:15	11:17	11:28	11:48	11:58	12:03
11:14	11:32	11:43	12:03	12:13	12:18
	11:45	11:47	11:58	12:18	12:28	12:33
	12:00	12:02	12:13	12:33	12:43	12:48
11:59	12:17	12:28	12:48	12:58	1:03
	12:30	12:32	12:43	1:03	1:13	1:18
	12:45	12:47	12:58	1:18	1:28	1:33
12:44	1:02	1:13	1:33	1:43	1:48
	1:15	1:17	1:28	1:48	1:58	2:03

Route 53

Orange to Irvine
via Main St

SATURDAY: Northbound
TO: Orange (cont)

West Yale Loop & Alton	MacArthur Blvd & MacArthur Pl	Main & MacArthur (Santa Ana)	Main & Edinger	Santa Ana MainPlace	Main & Katella	Struck & Main
	1:30	1:32	1:43	2:03	2:13	2:18
1:29	1:47	1:58	2:18	2:28	2:33
	2:00	2:02	2:13	2:33	2:43	2:48
	2:15	2:17	2:28	2:48	2:58	3:03
2:14	2:32	2:43	3:03	3:13	3:18
	2:45	2:47	2:58	3:18	3:28	3:33
	3:00	3:02	3:13	3:31	3:40	3:45
3:00	3:17	3:28	3:46	3:55	4:00
	3:30	3:32	3:43	4:01	4:10	4:15
	3:45	3:47	3:58	4:16	4:25	4:30
3:45	4:02	4:13	4:31	4:40	4:45
	4:15	4:17	4:28	4:46	4:55	5:00
	4:30	4:32	4:43	5:01	5:10	5:15
4:32	4:49	4:58	5:15	5:24	5:29
	5:02	5:04	5:13	5:30	5:39	5:44
	5:17	5:19	5:28	5:45	5:54	5:59
5:17	5:34	5:43	6:00	6:09	6:14
	5:47	5:49	5:58	6:15	6:24	6:29
	6:02	6:04	6:13	6:30	6:39	6:44
6:02	6:19	6:28	6:45	6:54	6:59
	6:32	6:34	6:43	7:00	7:09	7:14
	6:48	6:50	6:58	7:14	7:23	7:27
6:51	7:05	7:13	7:29	7:38	7:42
	7:18	7:20	7:28	7:44	7:53	7:57
	7:33	7:35	7:43	7:59	8:08	8:12
7:36	7:50	7:58	8:14	8:23	8:27
	8:03	8:05	8:13	8:29	8:38	8:42
	8:20	8:21	8:28	8:43	8:50	8:54
8:21	8:36	8:43	8:58	9:05	9:09
	9:01	9:02	9:09	9:24	9:31	9:35

SATURDAY: Southbound
TO: Hutton Centre or Irvine

Struck & Main	Main & Katella	Santa Ana MainPlace	Main & Edinger	Main & MacArthur (Santa Ana)	MacArthur Blvd & MacArthur Pl	West Yale Loop & Alton
5:51	5:53	6:00	6:13	6:22	6:27	
6:12	6:14	6:21	6:34	6:43	6:48	
6:27	6:29	6:36	6:49	6:58	7:21
6:38	6:40	6:48	7:04	7:13	7:18	
6:53	6:55	7:03	7:19	7:28	7:33	
7:08	7:10	7:18	7:34	7:43	8:05
7:23	7:25	7:33	7:49	7:58	8:03	
7:38	7:40	7:48	8:04	8:13	8:18	
7:53	7:55	8:03	8:19	8:28	8:50
8:08	8:10	8:18	8:34	8:43	8:48	
8:23	8:25	8:33	8:49	8:58	9:03	
8:38	8:40	8:48	9:04	9:13	9:35
8:53	8:55	9:03	9:19	9:28	9:33	
9:05	9:07	9:17	9:34	9:44	9:49	
9:20	9:22	9:32	9:49	9:59	10:18
9:35	9:37	9:47	10:04	10:14	10:19	
9:50	9:52	10:02	10:19	10:29	10:34	
10:05	10:07	10:17	10:34	10:44	11:03
10:20	10:22	10:32	10:49	10:59	11:04	
10:35	10:37	10:47	11:04	11:14	11:19	
10:50	10:52	11:02	11:19	11:29	11:48
11:05	11:07	11:17	11:34	11:44	11:49	
11:16	11:18	11:29	11:49	11:59	12:04	
11:31	11:33	11:44	12:04	12:14	12:35
11:46	11:48	11:59	12:19	12:29	12:34	
12:01	12:03	12:14	12:34	12:44	12:49	
12:16	12:18	12:29	12:49	12:59	1:20
12:31	12:33	12:44	1:04	1:14	1:19	
12:46	12:48	12:59	1:19	1:29	1:34	
1:01	1:03	1:14	1:34	1:44	2:05

SATURDAY: Southbound
TO: Hutton Centre or Irvine (cont)

Struck & Main	Main & Katella	Santa Ana MainPlace	Main & Edinger	Main & MacArthur (Santa Ana)	MacArthur Blvd & MacArthur Pl	West Yale Loop & Alton
1:16	1:18	1:29	1:49	1:59	2:04	
1:31	1:33	1:44	2:04	2:14	2:19	
1:46	1:48	1:59	2:19	2:29	2:50
2:04	2:06	2:15	2:34	2:43	2:48	
2:19	2:21	2:30	2:49	2:58	3:03	
2:34	2:36	2:45	3:04	3:13	3:35
2:49	2:51	3:00	3:19	3:28	3:33	
3:04	3:06	3:15	3:34	3:43	3:48	
3:19	3:21	3:30	3:49	3:58	4:20
3:34	3:36	3:45	4:04	4:13	4:18	
3:49	3:51	4:00	4:19	4:28	4:33	
4:04	4:06	4:15	4:34	4:43	5:05
4:20	4:22	4:32	4:49	4:58	5:04	
4:35	4:37	4:47	5:04	5:13	5:19	
4:50	4:52	5:02	5:19	5:28	5:46
5:05	5:07	5:17	5:34	5:43	5:49	
5:20	5:22	5:32	5:49	5:58	6:04	
5:35	5:37	5:47	6:04	6:13	6:31
5:50	5:52	6:02	6:19	6:28	6:34	
6:05	6:07	6:17	6:34	6:43	6:49	
6:22	6:24	6:33	6:49	6:57	7:16
6:37	6:39	6:48	7:04	7:12	7:16	
6:52	6:54	7:03	7:19	7:27	7:31	
7:07	7:09	7:18	7:34	7:42	8:01
7:22	7:24	7:33	7:49	7:57	8:01	
7:37	7:39	7:48	8:04	8:12	8:16	
7:52	7:54	8:03	8:19	8:27	8:46
8:07	8:09	8:18	8:34	8:42	8:46	
8:24	8:26	8:34	8:49	8:56	9:00	
8:39	8:41	8:49	9:04	9:11	9:30
8:54	8:56	9:04	9:19	9:26	9:30	
9:09	9:11	9:19	9:34	9:41	9:45	
9:24	9:26	9:34	9:49	9:56	10:15

SUNDAY and HOLIDAY: Northbound
TO: Orange

West Yale Loop & Alton	MacArthur Blvd & MacArthur Pl	Main & MacArthur (Santa Ana)	Main & Edinger	Santa Ana MainPlace	Main & Katella	Struck & Main
5:32	5:46	5:54	6:06	6:15	6:21
	6:10	6:11	6:19	6:32	6:42	6:48
	6:34	6:35	6:43	6:56	7:06	7:12
6:44	6:59	7:07	7:20	7:30	7:36
	7:18	7:19	7:27	7:40	7:50	7:56
	7:38	7:39	7:47	8:00	8:10	8:16
7:44	7:59	8:07	8:20	8:30	8:36
	8:17	8:18	8:27	8:42	8:51	8:57
	8:37	8:38	8:47	9:02	9:11	9:17
8:40	8:58	9:07	9:22	9:31	9:37
	9:12	9:13	9:22	9:37	9:46	9:52
	9:27	9:28	9:37	9:52	10:01	10:07
	9:42	9:43	9:52	10:07	10:16	10:22
9:40	9:58	10:07	10:25	10:35	10:40
	10:12	10:13	10:22	10:40	10:50	10:55
	10:27	10:28	10:37	10:55	11:05	11:10
	10:42	10:43	10:52	11:10	11:20	11:25
10:40	10:58	11:07	11:25	11:35	11:40
	11:12	11:13	11:22	11:40	11:50	11:55
	11:27	11:28	11:37	11:55	12:05	12:10
	11:42	11:43	11:52	12:10	12:20	12:25
11:40	11:58	12:07	12:25	12:35	12:40
	12:12	12:13	12:22	12:40	12:50	12:55
	12:27	12:28	12:37	12:55	1:05	1:10
	12:42	12:43	12:52	1:10	1:20	1:25
12:40	12:58	1:07	1:25	1:35	1:40
	1:12	1:13	1:22	1:40	1:50	1:55
	1:27	1:28	1:37	1:55	2:05	2:10
	1:42	1:43	1:52	2:10	2:20	2:25
1:40	1:58	2:07	2:25	2:35	2:40
	2:12	2:13	2:22	2:40	2:50	2:55
	2:27	2:28	2:37	2:55	3:05	3:10
	2:42	2:43	2:52	3:10	3:20	3:25
2:40	2:58	3:07	3:25	3:35	3:40
	3:12	3:13	3:22	3:40	3:50	3:55
	3:27	3:28	3:37	3:55	4:05	4:10
	3:42	3:43	3:52	4:10	4:20	4:25
3:40	3:58	4:07	4:25	4:35	4:40
	4:12	4:13	4:22	4:40	4:50	4:55
	4:27	4:28	4:37	4:55	5:05	5:10
	4:42	4:43	4:52	5:08	5:18	5:23
4:41	4:58	5:07	5:23	5:33	5:38
	5:12	5:13	5:22	5:38	5:48	5:53
	5:27	5:28	5:37	5:53	6:03	6:08
	5:42	5:43	5:52	6:08	6:18	6:23
5:41	5:59	6:07	6:21	6:31	6:35
	6:18	6:19	6:27	6:41	6:51	6:55
	6:38	6:39	6:47	7:01	7:11	7:15
6:41	6:59	7:07	7:21	7:31	7:35
	7:18	7:19	7:27	7:41	7:51	7:55
	7:38	7:39	7:47	8:01	8:11	8:15
7:44	8:02	8:10	8:24	8:34	8:38
	8:28	8:29	8:37	8:49	8:58	9:03
	9:05	9:06	9:14	9:26	9:35	9:40

Route 53


Orange to Irvine
via Main St

SUNDAY and HOLIDAY: Southbound
TO: Hutton Centre or Irvine

Struck & Main	Main & Katella	Santa Ana MainPlace	Main & Edinger	Main & MacArthur (Santa Ana)	MacArthur Blvd & MacArthur Pl	West Yale Loop & Alton
6:04	6:05	6:13	6:27	6:34	6:38	
6:20	6:21	6:29	6:43	6:50	7:09
6:40	6:41	6:49	7:03	7:10	7:14	
7:00	7:01	7:09	7:23	7:30	7:34	
7:18	7:19	7:27	7:43	7:51	8:10
7:38	7:39	7:47	8:03	8:11	8:15	
7:58	7:59	8:07	8:23	8:31	8:35	
8:18	8:19	8:27	8:43	8:51	9:10
8:37	8:38	8:46	9:02	9:10	9:14	
8:55	8:56	9:04	9:20	9:28	9:32	
9:10	9:11	9:20	9:38	9:48	10:08
9:28	9:29	9:38	9:56	10:06	10:11	
9:46	9:47	9:56	10:14	10:24	10:29	
10:06	10:07	10:16	10:34	10:44	10:49	
10:24	10:25	10:33	10:49	10:57	11:16
10:39	10:40	10:48	11:04	11:12	11:17	
10:54	10:55	11:03	11:19	11:27	11:32	
11:09	11:10	11:18	11:34	11:42	11:47	
11:22	11:23	11:32	11:49	11:58	12:17
11:35	11:36	11:46	12:04	12:14	12:19	
11:50	11:51	12:01	12:19	12:29	12:34	
12:08	12:09	12:18	12:34	12:43	12:48	
12:23	12:24	12:33	12:49	12:58	1:18
12:38	12:39	12:48	1:04	1:13	1:18	
12:53	12:54	1:03	1:19	1:28	1:33	
1:05	1:06	1:16	1:34	1:44	1:48	
1:20	1:21	1:31	1:49	1:59	2:17
1:35	1:36	1:46	2:04	2:14	2:18	
1:50	1:51	2:01	2:19	2:29	2:33	
2:05	2:06	2:16	2:34	2:44	2:48	
2:20	2:21	2:31	2:49	2:59	3:17
2:35	2:36	2:46	3:04	3:14	3:18	
2:50	2:51	3:01	3:19	3:29	3:33	
3:05	3:06	3:16	3:34	3:44	3:48	
3:22	3:23	3:32	3:49	3:58	4:16
3:37	3:38	3:47	4:04	4:13	4:17	
3:52	3:53	4:02	4:19	4:28	4:32	
4:07	4:08	4:17	4:34	4:43	4:47	
4:22	4:23	4:32	4:49	4:58	5:16
4:37	4:38	4:47	5:04	5:13	5:17	
4:52	4:53	5:02	5:19	5:28	5:32	
5:07	5:08	5:17	5:34	5:43	5:47	
5:22	5:23	5:32	5:49	5:58	6:16
5:37	5:38	5:47	6:04	6:13	6:17	
5:52	5:53	6:02	6:19	6:28	6:32	
6:07	6:08	6:17	6:34	6:43	6:47	
6:22	6:23	6:32	6:49	6:58	7:16
6:42	6:43	6:52	7:09	7:18	7:22	
7:04	7:05	7:13	7:29	7:36	7:41	
7:24	7:25	7:33	7:49	7:56	8:01	
7:44	7:45	7:53	8:09	8:16	8:21	
8:05	8:06	8:14	8:30	8:37	8:42	
8:25	8:26	8:34	8:50	8:57	9:02	
9:04	9:05	9:12	9:25	9:32	9:37	
9:45	9:46	9:53	10:06	10:13	10:18	

All buses.
All trains.
All day.

\$7



**INTRODUCING THE
OCLINK PASS!**

Our new weekday OCLINK pass gives you unlimited rides on Metrolink trains and OCTA buses* to your favorite destinations within Orange County. Use your OCLINK pass to catch an Angels game, go antiques in Orange, have dinner in Fullerton, or ride just about anywhere else in OC.

*Valid on all local fixed-route buses. Not valid on ACCESS and Express bus service.

OCLINK passes can be purchased:

1. Online at octa.net/OCLINK or call 714-560-5932
2. On all OCTA local fixed-route buses
3. At **Ralphs**, **VONS** and **PAVILIONS** supermarkets
4. At the OCTA Store in Orange
5. At Orange County Metrolink station ticket vending machines

If purchasing a prepaid pass, you must validate your ticket at a validating machine, located at all Metrolink stations, before boarding the train.



METROLINK
Expanded Service for Expanded Living



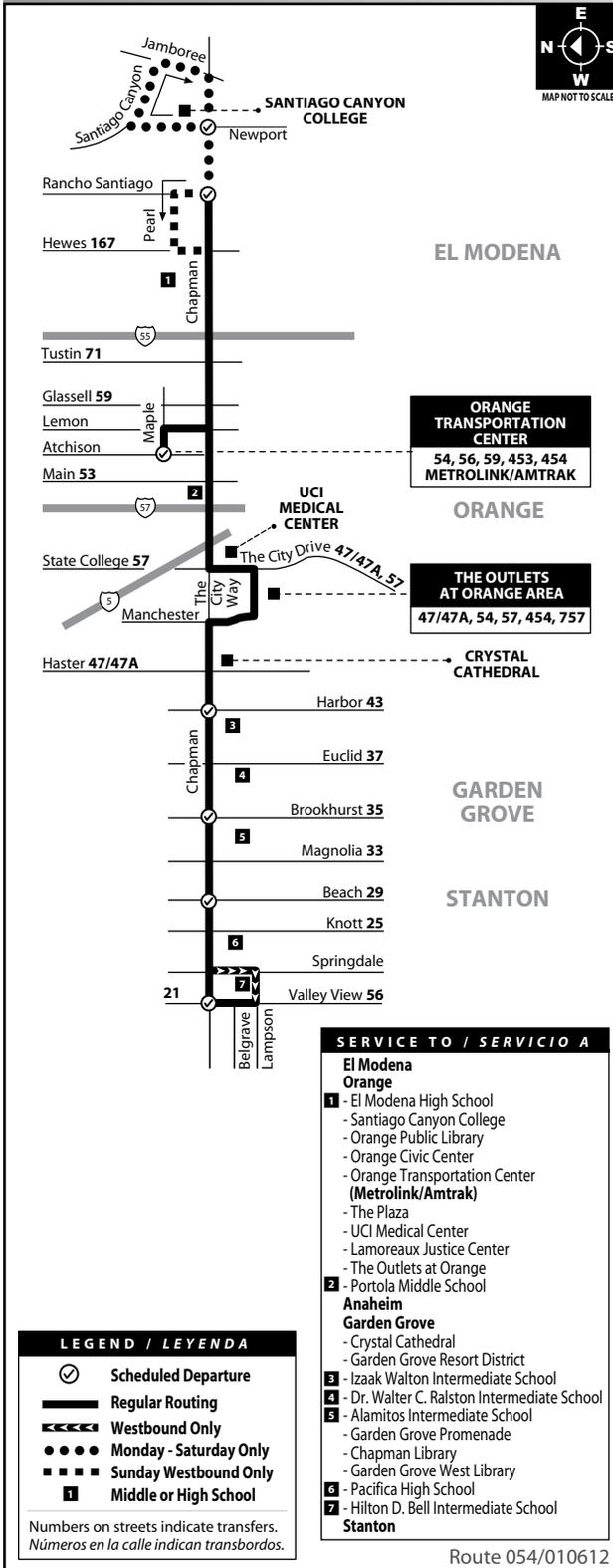
octa.net/OCLINK



NOTE: This route does not operate east of Rancho Santiago St. on Sundays.

Garden Grove to Orange via Chapman Ave

Route 54



Route 054/010612

MONDAY - FRIDAY: Eastbound TO: Santiago Canyon College

Chapman & Valley View	Chapman & Beach	Chapman & Brookhurst	Chapman & Harbor	Orange Transportation Center	Chapman & Rancho Santiago	Santiago Canyon College
5:02	5:08	5:13	5:20	5:33	5:45	5:53
5:20	5:27	5:33	5:42	5:55	6:08	6:17
5:34	5:41	5:49	5:59	6:15	6:30	6:41
5:54	6:01	6:09	6:19	6:35	6:50	7:01
6:10	6:18	6:26	6:36	6:55	7:12	7:24
6:29	6:37	6:45	6:55	7:15	7:32	7:46
6:49	6:57	7:05	7:15	7:35	7:52	8:06
7:09	7:17	7:25	7:35	7:55	8:12	8:26
7:30	7:38	7:46	7:56	8:15	8:32	8:44
7:51	7:59	8:07	8:17	8:35	8:51	9:02
8:12	8:20	8:28	8:38	8:56	9:12	9:23
8:35	8:43	8:51	9:01	9:19	9:35	9:46
9:01	9:09	9:17	9:27	9:45	10:01	10:12
9:31	9:39	9:47	9:57	10:15	10:31	10:42
10:00	10:08	10:16	10:26	10:45	11:01	11:14
10:30	10:38	10:46	10:56	11:15	11:31	11:44
11:00	11:08	11:16	11:26	11:45	12:01	12:14
11:30	11:38	11:46	11:56	12:15	12:31	12:44
12:00	12:08	12:16	12:26	12:45	1:01	1:14
12:31	12:39	12:47	12:57	1:15	1:31	1:42
1:01	1:09	1:17	1:27	1:45	2:01	2:12
1:28	1:37	1:45	1:55	2:13	2:31	2:42
1:51	2:00	2:08	2:18	2:36	2:54	3:05
2:12	2:21	2:29	2:39	2:57	3:15	3:26
2:32	2:41	2:49	2:59	3:17	3:35	3:46
2:52	3:01	3:09	3:19	3:37	3:55	4:06
3:15	3:24	3:32	3:42	4:00	4:18	4:29
3:30	3:42	3:51	4:01	4:19	4:35	4:47
3:49	4:01	4:10	4:20	4:38	4:54	5:06
4:09	4:18	4:27	4:37	4:58	5:15	5:29
4:29	4:38	4:47	4:57	5:18	5:35	5:49
4:51	5:00	5:08	5:18	5:38	5:54	6:05
5:12	5:21	5:29	5:39	5:59	6:15	6:26
5:40	5:48	5:56	6:06	6:21	6:36	6:45
5:58	6:06	6:14	6:24	6:39	6:54	7:03
6:18	6:26	6:34	6:44	6:59	7:14	7:23
6:42	6:50	6:58	7:08	7:23	7:38	7:47
7:22	7:30	7:38	7:48	8:03	8:18	8:27
7:58	8:06	8:13	8:23	8:38	8:51	9:00
9:03	9:10	9:16	9:24	9:38	9:49	9:58
10:03	10:10	10:16	10:24	10:38	10:49	10:58

Route 54

Garden Grove to Orange via Chapman Ave

**NOTE: This route
does not operate east of
Rancho Santiago St. on Sundays.**

MONDAY - FRIDAY: Westbound TO: Garden Grove

Santiago Canyon College	Chapman & Rancho Santiago	Orange Transportation Center	Chapman & Harbor	Chapman & Brookhurst	Chapman & Beach	Chapman & Valley View
4:43	4:53	5:02	5:19	5:28	5:35	5:48
5:13	5:23	5:32	5:49	5:58	6:05	6:18
5:33	5:43	5:52	6:09	6:18	6:25	6:38
5:51	6:01	6:12	6:30	6:40	6:47	7:00
6:11	6:21	6:32	6:50	7:00	7:07	7:20
6:30	6:39	6:52	7:10	7:20	7:27	7:42
6:47	6:58	7:12	7:33	7:43	7:52	8:09
7:07	7:18	7:32	7:53	8:03	8:12	8:29
7:27	7:38	7:52	8:12	8:21	8:30	8:44
7:47	7:58	8:12	8:32	8:41	8:50	9:04
8:09	8:20	8:34	8:54	9:03	9:12	9:26
8:31	8:42	8:56	9:16	9:25	9:34	9:48
8:56	9:07	9:21	9:41	9:50	9:59	10:13
9:26	9:37	9:51	10:11	10:20	10:29	10:43
9:56	10:07	10:21	10:41	10:50	10:59	11:13
10:26	10:37	10:51	11:11	11:20	11:29	11:43
10:55	11:06	11:21	11:42	11:52	12:01	12:16
11:25	11:36	11:51	12:12	12:22	12:31	12:46
11:55	12:06	12:21	12:42	12:52	1:01	1:16
12:25	12:36	12:51	1:12	1:22	1:31	1:46
12:56	1:07	1:21	1:42	1:51	1:59	2:12
1:18	1:29	1:43	2:04	2:13	2:21	2:34
1:37	1:48	2:03	2:26	2:36	2:44	2:59
1:57	2:08	2:23	2:46	2:56	3:04	3:19
2:17	2:28	2:43	3:06	3:16	3:24	3:39
2:34	2:45	3:03	3:26	3:36	3:45	4:00
2:54	3:05	3:23	3:46	3:56	4:05	4:20
3:17	3:28	3:46	4:09	4:19	4:28	4:43
3:40	3:51	4:06	4:29	4:39	4:48	5:01
4:00	4:11	4:26	4:50	5:00	5:09	5:24
4:20	4:31	4:46	5:10	5:20	5:29	5:44
4:38	4:49	5:06	5:32	5:42	5:51	6:05
4:58	5:09	5:26	5:49	5:59	6:08	6:22
5:18	5:29	5:46	6:09	6:19	6:28	6:42
5:40	5:51	6:07	6:28	6:37	6:46	6:59
6:06	6:17	6:32	6:51	7:00	7:08	7:20
6:31	6:42	6:57	7:16	7:25	7:33	7:45
7:03	7:14	7:27	7:46	7:55	8:03	8:14
7:39	7:50	8:03	8:22	8:31	8:39	8:50
8:21	8:31	8:42	9:00	9:08	9:16	9:27
9:21	9:31	9:42	10:00	10:08	10:16	10:27
10:21	10:31	10:42	11:00	11:08	11:16	11:27

SATURDAY: Eastbound TO: Santiago Canyon College

Chapman & Valley View	Chapman & Beach	Chapman & Brookhurst	Chapman & Harbor	Orange Transportation Center	Chapman & Rancho Santiago	Santiago Canyon College
5:57	6:04	6:11	6:18	6:34	6:47	6:55
6:47	6:54	7:01	7:08	7:24	7:37	7:45
7:26	7:34	7:41	7:48	8:05	8:19	8:27
8:01	8:09	8:16	8:23	8:40	8:54	9:02
8:36	8:44	8:51	8:58	9:15	9:29	9:37
9:11	9:19	9:26	9:33	9:50	10:04	10:12
9:44	9:51	9:59	10:08	10:26	10:41	10:49
10:19	10:26	10:34	10:43	11:01	11:16	11:24
10:53	11:00	11:08	11:18	11:38	11:53	12:01
11:28	11:35	11:43	11:53	12:13	12:28	12:36
12:02	12:11	12:19	12:28	12:48	1:05	1:13
12:37	12:46	12:54	1:03	1:23	1:40	1:48
1:12	1:21	1:29	1:38	1:58	2:15	2:23
1:47	1:56	2:04	2:13	2:33	2:50	2:58
2:22	2:31	2:39	2:48	3:08	3:25	3:33
3:00	3:07	3:15	3:23	3:43	3:58	4:06
3:35	3:42	3:50	3:58	4:18	4:33	4:41
4:10	4:17	4:25	4:33	4:53	5:08	5:16
4:45	4:52	5:00	5:08	5:28	5:43	5:51
5:20	5:27	5:35	5:43	6:03	6:18	6:26
5:55	6:02	6:10	6:18	6:38	6:53	7:01
6:40	6:47	6:55	7:03	7:23	7:38	7:46
7:36	7:43	7:50	7:58	8:16	8:30	8:37
9:01	9:07	9:13	9:18	9:33	9:44	9:51

NOTE: This route does not operate east of Rancho Santiago St. on Sundays.

Garden Grove to Orange
via Chapman Ave

Route 54

SATURDAY: Westbound
TO: Garden Grove

Santiago Canyon College	Chapman & Rancho Santiago	Orange Transportation Center	Chapman & Harbor	Chapman & Brookhurst	Chapman & Beach	Chapman & Valley View
5:56	6:04	6:16	6:27	6:35	6:41	6:50
6:41	6:49	7:01	7:12	7:20	7:26	7:35
7:10	7:19	7:33	7:47	7:55	8:02	8:13
7:45	7:54	8:08	8:22	8:30	8:37	8:48
8:18	8:27	8:42	8:57	9:06	9:14	9:25
8:53	9:02	9:17	9:32	9:41	9:49	10:00
9:27	9:36	9:51	10:07	10:17	10:26	10:38
9:55	10:06	10:23	10:42	10:52	11:00	11:11
10:30	10:41	10:58	11:17	11:27	11:35	11:46
11:05	11:16	11:33	11:52	12:02	12:10	12:21
11:40	11:51	12:08	12:27	12:37	12:45	12:56
12:15	12:26	12:43	1:02	1:12	1:20	1:31
12:50	1:01	1:18	1:37	1:47	1:55	2:06
1:25	1:36	1:53	2:12	2:22	2:30	2:41
2:03	2:13	2:29	2:47	2:57	3:05	3:15
2:38	2:48	3:04	3:22	3:32	3:40	3:50
3:13	3:23	3:39	3:57	4:07	4:15	4:25
3:48	3:58	4:14	4:32	4:42	4:50	5:00
4:23	4:33	4:49	5:07	5:17	5:25	5:35
4:58	5:08	5:24	5:42	5:52	6:00	6:10
5:33	5:43	5:59	6:17	6:27	6:35	6:45
6:13	6:23	6:39	6:57	7:07	7:15	7:25
7:18	7:26	7:39	7:57	8:05	8:12	8:21
8:52	9:01	9:13	9:27	9:34	9:41	9:50

SUNDAY and HOLIDAY: Eastbound
TO: Orange

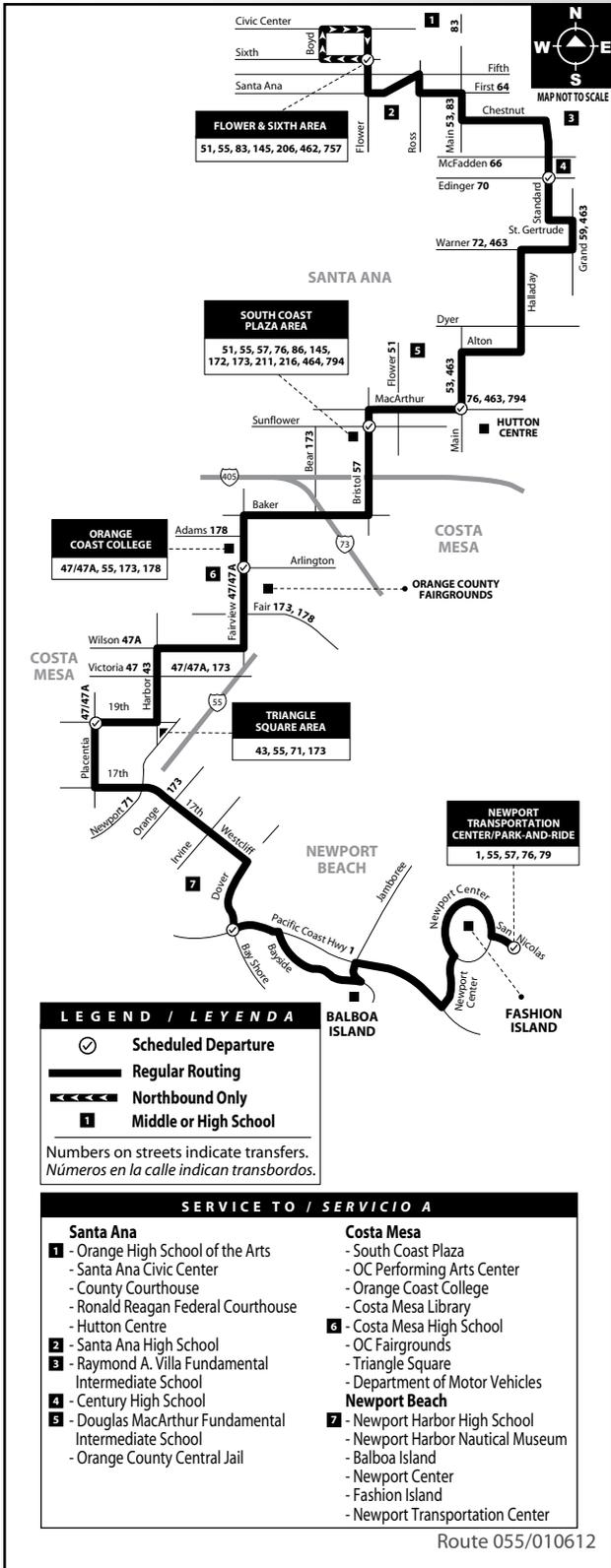
Chapman & Valley View	Chapman & Beach	Chapman & Brookhurst	Chapman & Harbor	Orange Transportation Center	Rancho Santiago & Chapman
7:05	7:13	7:20	7:30	7:43	7:56
8:05	8:13	8:20	8:30	8:43	8:56
8:43	8:50	8:59	9:10	9:28	9:44
9:23	9:30	9:39	9:50	10:08	10:24
10:03	10:10	10:19	10:30	10:48	11:04
10:43	10:50	10:59	11:10	11:28	11:44
11:23	11:30	11:39	11:50	12:08	12:24
12:03	12:10	12:19	12:30	12:48	1:04
12:43	12:50	12:59	1:10	1:28	1:44
1:23	1:30	1:39	1:50	2:08	2:24
2:02	2:10	2:18	2:30	2:49	3:06
2:44	2:51	2:59	3:10	3:27	3:44
3:24	3:31	3:39	3:50	4:07	4:24
4:05	4:12	4:20	4:30	4:47	5:02
4:45	4:52	5:00	5:10	5:27	5:42
5:25	5:32	5:40	5:50	6:07	6:22
6:05	6:12	6:20	6:30	6:47	7:02
7:05	7:12	7:20	7:30	7:47	8:02
8:08	8:15	8:22	8:30	8:47	9:00

SUNDAY and HOLIDAY: Westbound
TO: Garden Grove

Rancho Santiago & Chapman	Orange Transportation Center	Chapman & Harbor	Chapman & Brookhurst	Chapman & Beach	Chapman & Valley View
7:28	7:43	7:59	8:07	8:15	8:26
8:07	8:23	8:39	8:48	8:57	9:08
8:43	9:00	9:19	9:28	9:37	9:47
9:22	9:40	9:59	10:08	10:17	10:27
9:59	10:17	10:39	10:49	10:57	11:09
10:37	10:56	11:19	11:30	11:38	11:50
11:17	11:36	11:59	12:10	12:18	12:30
11:57	12:16	12:39	12:50	12:58	1:10
12:39	12:58	1:19	1:29	1:37	1:49
1:19	1:38	1:59	2:09	2:17	2:29
1:59	2:18	2:39	2:49	2:57	3:09
2:42	2:59	3:19	3:29	3:38	3:49
3:22	3:39	3:59	4:09	4:18	4:29
4:02	4:19	4:39	4:49	4:58	5:09
4:42	4:59	5:19	5:29	5:38	5:49
5:22	5:39	5:59	6:08	6:16	6:26
6:02	6:19	6:39	6:48	6:56	7:06
7:02	7:19	7:39	7:48	7:56	8:06
8:05	8:20	8:39	8:47	8:55	9:05

Route 55

Santa Ana to Newport Beach via Standard Ave / Bristol St / Fairview St / 17th St



MONDAY - FRIDAY: Northbound TO: Santa Ana

Newport Transportation Center	Dover & Pacific Coast Hwy	Placentia & 19th	Fairview & Arlington	Bristol & Sunflower	Main & MacArthur (Santa Ana)	Standard & Edinger	Flower & 6th
4:20	4:29	4:38	4:50	5:00	5:06	5:20	5:38
4:50	4:59	5:08	5:20	5:30	5:36	5:50	6:08
5:10	5:19	5:28	5:40	5:50	5:56	6:10	6:28
5:30	5:39	5:48	6:00	6:10	6:16	6:30	6:48
5:50	5:59	6:08	6:20	6:30	6:36	6:50	7:08
6:02	6:13	6:25	6:40	6:52	6:59	7:14	7:33
6:21	6:32	6:44	6:59	7:11	7:18	7:33	7:52
6:42	6:53	7:05	7:20	7:32	7:39	7:54	8:13
7:02	7:13	7:25	7:40	7:52	7:59	8:14	8:33
7:22	7:33	7:45	8:00	8:12	8:19	8:34	8:53
7:42	7:53	8:05	8:20	8:32	8:39	8:54	9:13
8:02	8:13	8:25	8:40	8:52	8:59	9:14	9:33
8:22	8:33	8:45	9:00	9:12	9:19	9:34	9:53
8:42	8:53	9:05	9:20	9:32	9:39	9:54	10:13
9:14	9:25	9:37	9:52	10:04	10:11	10:26	10:45
9:44	9:55	10:07	10:22	10:34	10:41	10:56	11:15
10:11	10:23	10:35	10:52	11:03	11:09	11:23	11:44
10:36	10:49	11:01	11:20	11:33	11:39	11:53	12:14
11:11	11:23	11:35	11:52	12:03	12:09	12:23	12:44
11:34	11:46	12:02	12:18	12:32	12:39	12:55	1:17
12:08	12:20	12:36	12:52	1:06	1:13	1:29	1:51
12:38	12:50	1:06	1:22	1:36	1:43	1:59	2:21
1:08	1:20	1:36	1:52	2:06	2:13	2:29	2:51
S	1:47	2:03	2:19	2:33			
1:45	1:57	2:13	2:29	2:43	2:50	3:06	3:28
2:05	2:17	2:33	2:49	3:03	3:10	3:26	3:48
2:30	2:43	3:00	3:17	3:32	3:41	3:58	4:20
2:53	3:05	3:20	3:36	3:49	3:56	4:13	4:36
3:10	3:24	3:39	3:54	4:08	4:16	4:32	4:55
3:28	3:42	3:57	4:12	4:26	4:34	4:50	5:13
3:46	4:00	4:15	4:30	4:44	4:52	5:08	5:31
4:04	4:18	4:33	4:48	5:02	5:10	5:26	5:49
4:22	4:36	4:51	5:06	5:20	5:28	5:44	6:07
4:42	4:55	5:08	5:24	5:38	5:44	5:58	6:17
5:00	5:13	5:26	5:42	5:56	6:02	6:16	6:35
5:21	5:33	5:46	6:00	6:12	6:19	6:31	6:47
5:39	5:51	6:04	6:18	6:30	6:37	6:49	7:05
5:57	6:09	6:22	6:36	6:48	6:55	7:07	7:23
6:23	6:35	6:48	7:02	7:14	7:21	7:33	7:49
6:50	7:02	7:15	7:29	7:41	7:48	8:00	8:16
7:21	7:32	7:44	7:56	8:06	8:12	8:24	8:40
7:55	8:06	8:18	8:30	8:40	8:46	8:58	9:14
8:30	8:41	8:53	9:05	9:15	9:21	9:33	9:49
9:10	9:21	9:33	9:45	9:55	10:01	10:13	10:29
10:10	10:21	10:33	10:45	10:55	11:01	11:13	11:29

S = Operates on days Newport Harbor High School is in session.

Santa Ana to Newport Beach
via Standard Ave / Bristol St / Fairview St / 17th St

Route 55

MONDAY - FRIDAY: Southbound
TO: Newport Beach

SATURDAY: Northbound
TO: Santa Ana

Flower & 6th	Standard & Edinger	MacArthur & Main (Santa Ana)	Bristol & Sunflower	Fairview & Arlington	Placentia & 19th	Pacific Coast Hwy & Bay Shore	Newport Transportation Center
4:24	4:35	4:47	4:51	5:00	5:13	5:26	5:42
4:53	5:05	5:17	5:21	5:30	5:43	5:56	6:12
5:08	5:20	5:32	5:36	5:45	5:58	6:11	6:27
5:23	5:35	5:47	5:51	6:00	6:13	6:26	6:42
5:38	5:50	6:02	6:06	6:15	6:28	6:41	6:57
5:53	6:05	6:17	6:21	6:30	6:43	6:56	7:12
6:03	6:16	6:29	6:34	6:44	6:58	7:12	7:28
6:13	6:26	6:42	6:47	6:59	7:14	7:31	7:47
6:20	6:33	6:49	6:54	7:06	7:21	7:38	7:54
6:29	6:45	7:00	7:05	7:18	7:34	7:50	8:06
6:41	6:57	7:12	7:17	7:30	7:46	8:02	8:18
6:53	7:09	7:24	7:29	7:42	7:58	8:14	8:30
7:05	7:21	7:36	7:41	7:54	8:10	8:26	8:42
7:19	7:32	7:46	7:52	8:05	8:20	8:35	8:52
7:32	7:45	7:59	8:05	8:18	8:33	8:48	9:05
7:47	8:00	8:14	8:20	8:33	8:48	9:03	9:20
8:02	8:15	8:29	8:35	8:48	9:03	9:18	9:35
8:16	8:29	8:43	8:49	9:02	9:17	9:32	9:49
8:32	8:45	8:59	9:05	9:18	9:33	9:48	10:05
9:07	9:21	9:33	9:37	9:48	10:04	10:19	10:35
9:37	9:51	10:03	10:07	10:18	10:34	10:49	11:05
10:07	10:21	10:33	10:37	10:48	11:04	11:19	11:35
10:32	10:46	10:58	11:05	11:18	11:36	11:52	12:09
11:02	11:16	11:28	11:35	11:48	12:06	12:22	12:39
11:32	11:46	11:58	12:05	12:18	12:36	12:52	1:09
12:02	12:16	12:28	12:35	12:48	1:06	1:22	1:39
12:29	12:44	12:58	1:07	1:20	1:38	1:54	2:11
1:02	1:16	1:28	1:35	1:48	2:06	2:22	2:39
1:29	1:44	1:58	2:04	2:18	2:35	2:53	3:11
1:59	2:14	2:28	2:34	2:48	3:05	3:23	3:41
2:17	2:32	2:46	2:52	3:06	3:22	3:35	3:51
2:35	2:50	3:04	3:10	3:24	3:40	3:53	4:09
2:53	3:08	3:22	3:28	3:42	3:58	4:11	4:27
3:11	3:26	3:40	3:46	4:00	4:16	4:29	4:45
3:33	3:48	4:02	4:08	4:20	4:37	4:50	5:07
3:51	4:06	4:20	4:24	4:36	4:53	5:06	5:23
4:01	4:16	4:30	4:37	4:54	5:12	5:26	5:42
4:19	4:34	4:48	4:55	5:12	5:30	5:44	6:00
4:37	4:52	5:06	5:15	5:32	5:50	6:04	6:23
4:55	5:10	5:24	5:31	5:48	6:06	6:20	6:36
5:31	5:46	5:59	6:05	6:17	6:33	6:46	7:01
5:53	6:08	6:21	6:27	6:39	6:55	7:08	7:23
6:21	6:35	6:46	6:51	7:01	7:15	7:28	7:42
6:43	6:57	7:08	7:13	7:23	7:37	7:50	8:04
7:05	7:19	7:30	7:35	7:45	7:59	8:12	8:26
7:38	7:52	8:03	8:08	8:18	8:32	8:45	8:59
8:15	8:29	8:40	8:45	8:55	9:09	9:22	9:36
8:50	9:04	9:15	9:20	9:30	9:44	9:57	10:11
9:33	9:43	9:52	9:56	10:05	10:16	10:27	10:40
10:33	10:43	10:52	10:56	11:05	11:16	11:27	11:40

Newport Transportation Center	Dover & Pacific Coast Hwy	Placentia & 19th	Fairview & Arlington	Bristol & Sunflower	Main & MacArthur (Santa Ana)	Standard & Edinger	Flower & 6th
			5:40	5:50	5:57	6:08	6:27
			6:09	6:20	6:27	6:38	6:57
5:58	6:09	6:21	6:39	6:50	6:57	7:08	7:27
6:28	6:39	6:51	7:09	7:20	7:27	7:38	7:57
6:58	7:09	7:21	7:39	7:50	7:57	8:08	8:27
7:28	7:39	7:51	8:09	8:20	8:27	8:38	8:57
7:58	8:09	8:21	8:39	8:50	8:57	9:08	9:27
8:28	8:39	8:51	9:09	9:20	9:27	9:38	9:57
8:54	9:06	9:19	9:38	9:50	9:58	10:10	10:29
9:24	9:36	9:49	10:08	10:20	10:28	10:40	10:59
9:54	10:06	10:19	10:38	10:50	10:58	11:10	11:29
10:24	10:36	10:49	11:08	11:20	11:28	11:40	11:59
10:54	11:06	11:19	11:38	11:50	11:58	12:10	12:29
11:24	11:36	11:49	12:08	12:20	12:28	12:40	12:59
11:54	12:06	12:19	12:38	12:50	12:58	1:10	1:29
12:24	12:36	12:49	1:08	1:20	1:28	1:40	1:59
12:54	1:06	1:19	1:38	1:50	1:58	2:10	2:29
1:24	1:36	1:49	2:08	2:20	2:28	2:40	2:59
1:54	2:06	2:19	2:38	2:50	2:58	3:10	3:29
2:24	2:36	2:49	3:08	3:20	3:28	3:40	3:59
2:54	3:06	3:19	3:38	3:50	3:58	4:10	4:29
3:24	3:36	3:49	4:08	4:20	4:28	4:40	4:59
3:54	4:06	4:19	4:38	4:50	4:58	5:10	5:29
4:24	4:36	4:49	5:08	5:20	5:28	5:40	5:59
4:54	5:06	5:19	5:38	5:50	5:58	6:10	6:29
5:27	5:39	5:51	6:09	6:20	6:28	6:39	6:58
6:02	6:14	6:26	6:44	6:55	7:03	7:14	7:33
6:37	6:49	7:01	7:19	7:30	7:38	7:49	8:08
7:15	7:26	7:37	7:54	8:05	8:12	8:23	8:42
7:45	7:56	8:07	8:24	8:35	8:42	8:53	9:12
8:15	8:26	8:37	8:54	9:05	9:12	9:23	9:42
8:45	8:56	9:07	9:24	9:35	9:42	9:53	10:12
9:15	9:26	9:37	9:54	10:05	10:12	10:23	10:42
9:45	9:56	10:07	10:24	10:35	10:42	10:53	11:12

Route 55

Santa Ana to Newport Beach

via Standard Ave / Bristol St / Fairview St / 17th St

SATURDAY: Southbound TO: Newport Beach

Flower & 6th	Standard & Edinger	MacArthur & Main (Santa Ana)	Bristol & Sunflower	Fairview & Arlington	Placentia & 19th	Pacific Coast Hwy & Bay Shore	Newport Transportation Center
4:58	5:12	5:24	5:30	5:39	5:51	6:03	6:19
5:27	5:41	5:53	6:00	6:09	6:22	6:36	6:54
5:57	6:11	6:23	6:30	6:39	6:52	7:06	7:24
6:27	6:41	6:53	7:00	7:09	7:22	7:36	7:54
6:57	7:11	7:23	7:30	7:39	7:52	8:06	8:24
7:27	7:41	7:53	8:00	8:09	8:22	8:36	8:54
7:57	8:11	8:23	8:30	8:39	8:52	9:06	9:24
8:25	8:39	8:52	9:00	9:11	9:25	9:40	9:58
8:55	9:09	9:22	9:30	9:41	9:55	10:10	10:28
9:25	9:39	9:52	10:00	10:11	10:25	10:40	10:58
9:55	10:09	10:22	10:30	10:41	10:55	11:10	11:28
10:25	10:39	10:52	11:00	11:11	11:25	11:40	11:58
10:55	11:09	11:22	11:30	11:41	11:55	12:10	12:28
11:25	11:39	11:52	12:00	12:11	12:25	12:40	12:58
11:55	12:09	12:22	12:30	12:41	12:55	1:10	1:28
12:25	12:39	12:52	1:00	1:11	1:25	1:40	1:58
12:51	1:08	1:22	1:30	1:42	1:55	2:10	2:28
1:25	1:39	1:52	2:00	2:11	2:25	2:40	2:58
1:55	2:09	2:22	2:30	2:41	2:55	3:10	3:28
2:25	2:39	2:52	3:00	3:11	3:25	3:40	3:58
2:55	3:09	3:22	3:30	3:41	3:55	4:10	4:28
3:25	3:39	3:52	4:00	4:11	4:25	4:40	4:58
3:55	4:09	4:22	4:30	4:41	4:55	5:10	5:28
4:25	4:39	4:52	5:00	5:11	5:25	5:40	5:58
4:55	5:09	5:22	5:30	5:41	5:55	6:10	6:28
5:25	5:39	5:52	6:00	6:11	6:25	6:40	6:58
5:56	6:10	6:22	6:30	6:40	6:52	7:05	7:23
6:26	6:40	6:52	7:00	7:10	7:22	7:35	7:53
6:56	7:10	7:22	7:30	7:40	7:52	8:05	8:23
7:26	7:40	7:52	8:00	8:10	8:22	8:35	8:53
7:57	8:11	8:23	8:30	8:40	8:51	9:04	9:21
8:27	8:41	8:53	9:00	9:10	9:21	9:34	9:50
8:54	9:08	9:20	9:27	9:37	9:48	10:01	10:18

SUNDAY and HOLIDAY: Northbound TO: Santa Ana

Newport Transportation Center	Dover & Pacific Coast Hwy	Placentia & 19th	Fairview & Arlington	Bristol & Sunflower	Main & MacArthur (Santa Ana)	Standard & Edinger	Flower & 6th
5:58	6:09	6:21	6:39	6:50	6:57	7:08	7:27
6:32	6:43	6:55	7:13	7:24	7:31	7:42	8:01
7:08	7:19	7:31	7:49	8:00	8:07	8:18	8:37
7:43	7:54	8:06	8:24	8:35	8:42	8:53	9:12
8:14	8:26	8:39	8:58	9:10	9:18	9:30	9:49
8:44	8:56	9:09	9:28	9:40	9:48	10:00	10:19
9:14	9:26	9:39	9:58	10:10	10:18	10:30	10:49
9:44	9:56	10:09	10:28	10:40	10:48	11:00	11:19
10:14	10:26	10:39	10:58	11:10	11:18	11:30	11:49
10:44	10:56	11:09	11:28	11:40	11:48	12:00	12:19
11:14	11:26	11:39	11:58	12:10	12:18	12:30	12:49
11:44	11:56	12:09	12:28	12:40	12:48	1:00	1:19
12:14	12:26	12:39	12:58	1:10	1:18	1:30	1:49
12:44	12:56	1:09	1:28	1:40	1:48	2:00	2:19
1:14	1:26	1:39	1:58	2:10	2:18	2:30	2:49
1:44	1:56	2:09	2:28	2:40	2:48	3:00	3:19
2:14	2:26	2:39	2:58	3:10	3:18	3:30	3:49
2:44	2:56	3:09	3:28	3:40	3:48	4:00	4:19
3:14	3:26	3:39	3:58	4:10	4:18	4:30	4:49
3:44	3:56	4:09	4:28	4:40	4:48	5:00	5:19
4:14	4:26	4:39	4:58	5:10	5:18	5:30	5:49
4:44	4:56	5:09	5:28	5:40	5:48	6:00	6:19
5:14	5:26	5:39	5:58	6:10	6:18	6:30	6:49
5:44	5:56	6:09	6:28	6:40	6:48	7:00	7:19
6:14	6:26	6:39	6:58	7:10	7:18	7:30	7:49
6:44	6:56	7:09	7:28	7:40	7:48	8:00	8:19
7:20	7:31	7:42	7:59	8:10	8:17	8:28	8:47
7:50	8:01	8:12	8:29	8:40	8:47	8:58	9:17
8:30	8:41	8:52	9:09	9:20	9:27	9:38	9:57

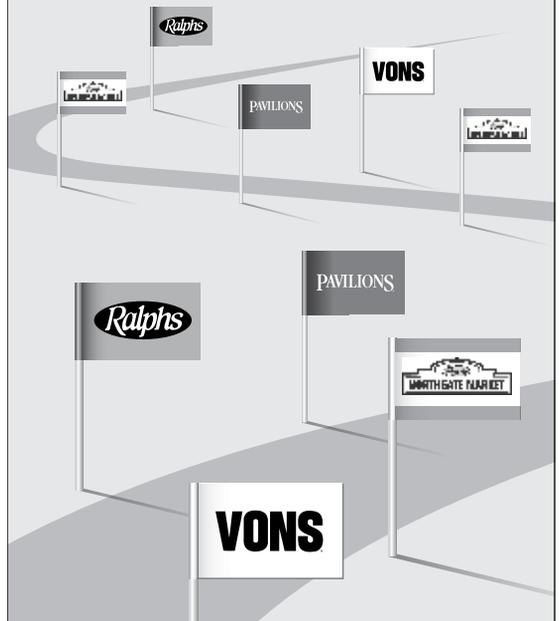
Santa Ana to Newport Beach
via Standard Ave / Bristol St / Fairview St / 17th St

Route 55

SUNDAY and HOLIDAY: Southbound
TO: Newport Beach

Flower & 6th	Standard & Edinger	MacArthur & Main (Santa Ana)	Bristol & Sunflower	Fairview & Arlington	Placentia & 19th	Pacific Coast Hwy & Bay Shore	Newport Transportation Center
4:58	5:12	5:24	5:30	5:39	5:51	6:03	6:19
5:32	5:46	5:58	6:05	6:14	6:27	6:41	6:59
6:07	6:21	6:33	6:40	6:49	7:02	7:16	7:34
6:42	6:56	7:08	7:15	7:24	7:37	7:51	8:09
7:12	7:26	7:38	7:45	7:54	8:07	8:21	8:39
7:42	7:56	8:08	8:15	8:24	8:37	8:51	9:09
8:12	8:26	8:38	8:45	8:54	9:07	9:21	9:39
8:40	8:54	9:07	9:15	9:26	9:40	9:55	10:13
9:10	9:24	9:37	9:45	9:56	10:10	10:25	10:43
9:40	9:54	10:07	10:15	10:26	10:40	10:55	11:13
10:10	10:24	10:37	10:45	10:56	11:10	11:25	11:43
10:40	10:54	11:07	11:15	11:26	11:40	11:55	12:13
11:10	11:24	11:37	11:45	11:56	12:10	12:25	12:43
11:40	11:54	12:07	12:15	12:26	12:40	12:55	1:13
12:10	12:24	12:37	12:45	12:56	1:10	1:25	1:43
12:40	12:54	1:07	1:15	1:26	1:40	1:55	2:13
1:10	1:24	1:37	1:45	1:56	2:10	2:25	2:43
1:40	1:54	2:07	2:15	2:26	2:40	2:55	3:13
2:10	2:24	2:37	2:45	2:56	3:10	3:25	3:43
2:40	2:54	3:07	3:15	3:26	3:40	3:55	4:13
3:10	3:24	3:37	3:45	3:56	4:10	4:25	4:43
3:40	3:54	4:07	4:15	4:26	4:40	4:55	5:13
4:10	4:24	4:37	4:45	4:56	5:10	5:25	5:43
4:40	4:54	5:07	5:15	5:26	5:40	5:55	6:13
5:10	5:24	5:37	5:45	5:56	6:10	6:25	6:43
5:40	5:54	6:07	6:15	6:26	6:40	6:55	7:13
6:11	6:25	6:37	6:45	6:55	7:07	7:20	7:38
6:41	6:55	7:07	7:15	7:25	7:37	7:50	8:08
7:07	7:21	7:34	7:42	7:53	8:07	8:22	8:40
7:39	7:53	8:05	8:12	8:22	8:33	8:46	9:03
8:09	8:23	8:35	8:42	8:52	9:03	9:16	9:33

Wherever you get groceries you can buy your bus pass!



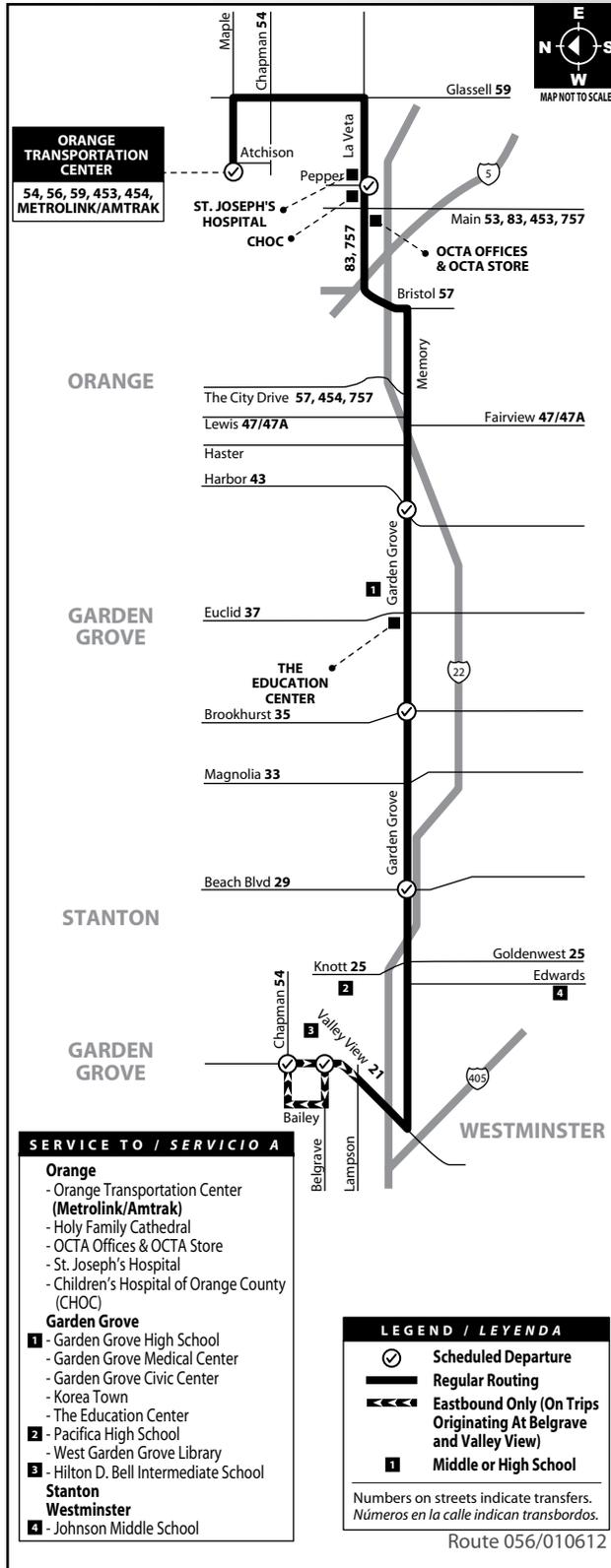
The math is quite simple. When you use a bus pass instead of paying cash you save money. And now you can pick one up wherever you buy groceries. Ralphs. Vons. Pavilions. Northgate Market. There are over 200+ locations. Surely there's one just around the corner from you!

For a list of locations, visit octa.net/buyapass



Route 56

Garden Grove to Orange
via Garden Grove Blvd



MONDAY - FRIDAY: Eastbound
TO: Orange Transportation Center

	Chapman & Valley View	Belgrave & Valley View	Garden Grove & Beach	Garden Grove & Brookhurst	Garden Grove & Harbor	La Veta & Pepper	Orange Transportation Center
			4:51	4:57	5:04	5:15	5:23
5:26		5:38	5:46	5:54	6:07	6:17
5:59		6:14	6:24	6:34	6:47	6:57
	6:35		6:53	7:04	7:14	7:28	7:38
	7:12		7:31	7:43	7:54	8:08	8:18
	7:52		8:12	8:23	8:34	8:48	8:57
	8:34		8:52	9:04	9:14	9:28	9:37
	9:14		9:32	9:44	9:54	10:08	10:17
	9:52		10:12	10:24	10:34	10:50	11:00
	10:32		10:52	11:04	11:14	11:30	11:40
	11:12		11:32	11:44	11:54	12:10	12:20
	11:52		12:12	12:24	12:34	12:50	1:00
	12:32		12:52	1:04	1:14	1:30	1:40
	1:12		1:32	1:44	1:54	2:10	2:20
	1:52		2:12	2:24	2:34	2:50	3:00
	2:35		2:55	3:04	3:14	3:29	3:40
	3:15		3:35	3:44	3:54	4:09	4:20
	3:50		4:10	4:19	4:29	4:44	4:55
	4:33		4:54	5:04	5:14	5:30	5:43
	5:06		5:32	5:43	5:54	6:10	6:22
6:14		6:35	6:45	6:54	7:06	7:14
7:39		7:58	8:06	8:13	8:25	8:33
8:51		9:09	9:17	9:24	9:36	9:44

Garden Grove to Orange
via Garden Grove Blvd

Route 56

MONDAY - FRIDAY: Westbound
TO: Garden Grove

Orange Transportation Center	La Veta & Pepper	Garden Grove & Harbor	Garden Grove & Brookhurst	Garden Grove & Beach	Belgrave & Valley View	Chapman & Valley View
5:07	5:14	5:25	5:34	5:43	5:56	
5:54	6:01	6:15	6:25	6:35	6:49	
6:34	6:41	6:55	7:05	7:15	7:29	
7:13	7:22	7:35	7:46	7:56	8:11	
7:53	8:02	8:15	8:26	8:36	8:51	
8:33	8:42	8:55	9:06	9:16	9:31	
9:13	9:22	9:35	9:46	9:56	10:11	
9:53	10:01	10:15	10:27	10:39	10:54	
10:33	10:41	10:55	11:07	11:19	11:34	
11:13	11:21	11:35	11:47	11:59	12:14	
11:52	12:01	12:15	12:28	12:39	12:56	
12:32	12:41	12:55	1:08	1:19	1:36	
1:12	1:21	1:35	1:46	1:57	2:12	
1:52	2:01	2:15	2:26	2:37	2:52	
2:32	2:41	2:55	3:06	3:17	3:32	
3:12	3:21	3:35	3:46	3:57	4:12	
3:51	3:59	4:15	4:26	4:37	4:55	
4:31	4:39	4:55	5:07	5:18	5:36
5:11	5:19	5:35	5:47	5:58	6:16
6:08	6:16	6:27	6:38	6:48	7:06
7:09	7:16	7:27	7:37	7:46	8:01
8:09	8:16	8:27	8:37	8:46	9:01
9:12	9:18	9:27	9:35	9:43	9:54

SAT, SUN and HOLIDAY: Eastbound
TO: Orange Transportation Center

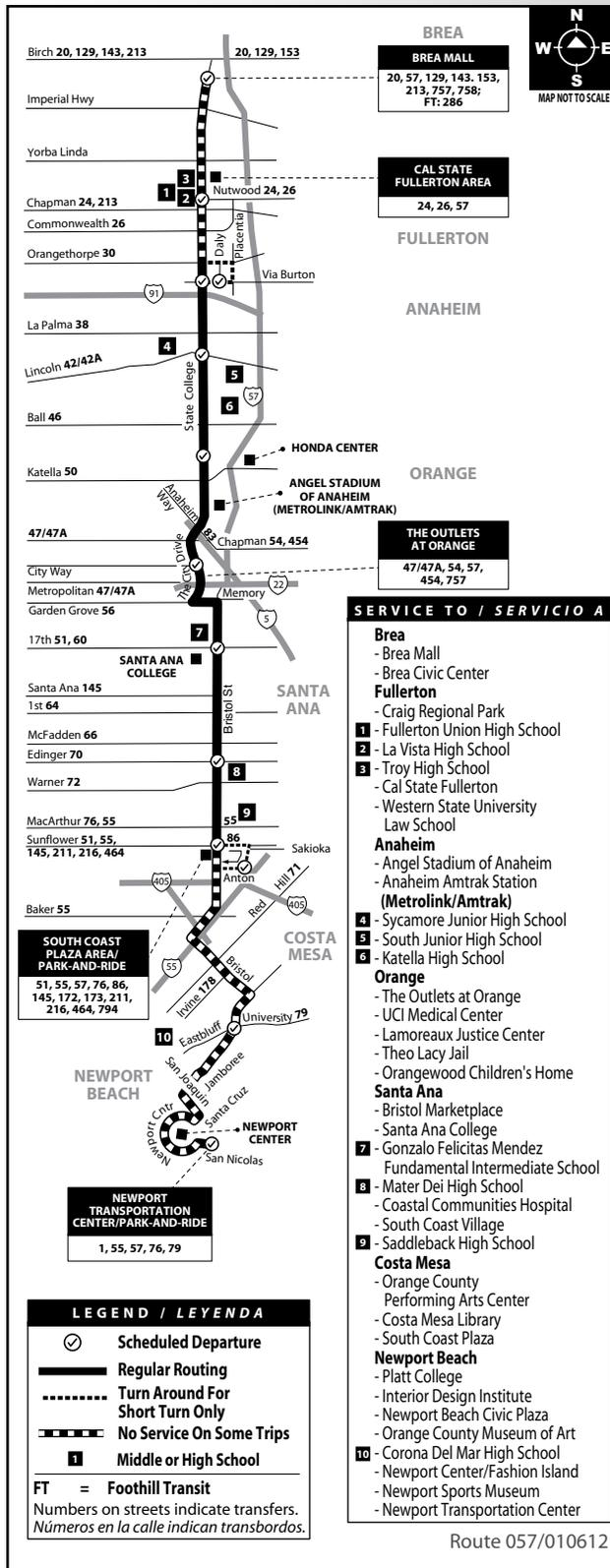
Chapman & Valley View	Belgrave & Valley View	Garden Grove & Beach	Garden Grove & Brookhurst	Garden Grove & Harbor	La Veta & Pepper	Orange Transportation Center
7:02	7:18	7:26	7:34	7:45	7:54
8:07	8:23	8:31	8:39	8:50	8:59
	9:11	9:28	9:38	9:49	10:02	10:11
	10:21	10:38	10:48	10:59	11:12	11:21
	11:31	11:48	11:58	12:09	12:22	12:31
	12:41	12:58	1:08	1:19	1:32	1:41
	1:51	2:08	2:18	2:29	2:42	2:51
	3:01	3:18	3:28	3:39	3:52	4:01
	4:11	4:28	4:38	4:49	5:02	5:11
5:21	5:42	5:51	5:59	6:12	6:20
6:26	6:47	6:56	7:04	7:17	7:25

SAT, SUN and HOLIDAY: Westbound
TO: Garden Grove

Orange Transportation Center	La Veta & Pepper	Garden Grove & Harbor	Garden Grove & Brookhurst	Garden Grove & Beach	Belgrave & Valley View	Chapman & Valley View
7:02	7:09	7:21	7:32	7:41	7:55
8:07	8:14	8:26	8:37	8:46	9:00	
9:13	9:20	9:32	9:43	9:52	10:06	
10:23	10:30	10:42	10:53	11:02	11:16	
11:32	11:39	11:52	12:04	12:15	12:29	
12:42	12:49	1:02	1:14	1:25	1:39	
1:52	1:59	2:12	2:24	2:35	2:49	
3:02	3:09	3:22	3:34	3:45	3:59	
4:13	4:20	4:32	4:44	4:53	5:07
5:23	5:30	5:42	5:52	6:00	6:14
6:33	6:40	6:52	7:02	7:10	7:24

Route 57

Brea to Newport Beach via State College Blvd / Bristol St



MONDAY - FRIDAY: Northbound TO: Anaheim or Brea Mall

Newport Transportation Center	Jamboree & University	Anton & Sakioka	Bristol & Sunflower	Bristol & Edinger	Bristol & 17th	The Outlets at Orange	State College & Katella	State College & Lincoln	State College & Via Burton	State College & Nutwood	Brea Mall
		4:00	4:03	4:11	4:19	4:25	4:28	4:35	4:39	4:45	4:51
4:00	4:08	4:18	4:28	4:38	4:45	4:53	5:03	5:09	5:16	5:25
		4:55	4:58	5:08	5:18	5:25	5:33	5:43	5:49	5:56	6:05
5:00	5:08	5:18	5:28	5:38	5:45	5:53	6:03	6:09	6:16	6:25
5:30	5:38	5:49	6:00	6:11	6:20	6:28	6:38	6:44	6:51	7:00
		6:00	6:03	6:13	6:23	6:30	6:38	6:49	6:55	7:03	7:15
5:57	6:07	6:18	6:28	6:38	6:45	6:53	7:04	7:10	7:18	7:29
		6:30	6:33	6:43	6:53	7:00	7:08	7:19	7:25	7:33	7:45
6:25	6:34	6:47	7:00	7:12	7:20	7:28	7:39	7:46	7:56	8:08
		6:54	6:57	7:10	7:22	7:30	7:38	8:03			
		7:04	7:07	7:20	7:32	7:40	7:48	8:13			
6:49	7:01	7:14	7:26	7:41	7:50	7:58	8:10	8:17	8:26	8:39
		7:25	7:29	7:41	7:56	8:05	8:13	8:36			
7:19	7:31	7:44	7:56	8:11	8:20	8:28	8:40	8:47	8:56	9:09
7:34	7:46	7:59	8:11	8:26	8:35	8:43	8:55	9:02	9:11	9:24
		8:13	8:17	8:30	8:42	8:50	8:58	9:24			
8:07	8:18	8:32	8:45	8:57	9:05	9:13	9:25	9:30	9:37	9:48
8:22	8:33	8:47	9:00	9:12	9:20	9:28	9:40	9:45	9:52	10:04
		9:01	9:05	9:17	9:28	9:35	9:43	10:07			
8:57	9:07	9:20	9:32	9:43	9:50	9:58	10:09	10:15	10:21	10:34
		9:31	9:35	9:47	9:58	10:05	10:13	10:37			
9:27	9:37	9:50	10:02	10:13	10:20	10:28	10:39	10:45	10:51	11:04
		9:57	10:01	10:15	10:27	10:35	10:44	11:12			
9:50	10:01	10:16	10:30	10:42	10:50	10:59	11:11	11:18	11:25	11:36
		10:27	10:31	10:45	10:57	11:05	11:14	11:42			
10:20	10:31	10:46	11:00	11:12	11:20	11:29	11:41	11:48	11:55	12:06
		10:57	11:01	11:15	11:27	11:35	11:44	12:12			
10:50	11:01	11:16	11:30	11:42	11:50	11:59	12:11	12:18	12:25	12:35
		11:27	11:31	11:45	11:57	12:05	12:14	12:42			
11:20	11:31	11:46	12:00	12:12	12:20	12:29	12:41	12:48	12:55	1:05
		11:57	12:01	12:15	12:27	12:35	12:44	1:12			
11:50	12:01	12:16	12:30	12:42	12:50	12:59	1:11	1:18	1:25	1:36
		12:27	12:31	12:45	12:57	1:05	1:14	1:42			
12:14	12:27	12:44	12:58	1:11	1:20	1:29	1:40	1:48	1:55	2:07
		12:55	12:59	1:13	1:26	1:35	1:44	2:08			
12:44	12:57	1:14	1:28	1:41	1:50	1:59	2:10	2:18	2:25	2:37
		1:25	1:29	1:43	1:56	2:05	2:14	2:40			
1:15	1:28	1:43	1:58	2:12	2:20	2:29	2:42	2:51	3:00	3:13

Route 057/010612

Brea to Newport Beach via State College Blvd / Bristol St

Route 57

MONDAY - FRIDAY: Northbound TO: Anaheim or Brea Mall (cont)

MONDAY - FRIDAY: Southbound TO: Costa Mesa or Newport Transportation Center

MONDAY - FRIDAY: Northbound TO: Anaheim or Brea Mall (cont)										MONDAY - FRIDAY: Southbound TO: Costa Mesa or Newport Transportation Center														
Newport Transportation Center	Jamboree & University	Anton & Sakioka	Bristol & Sunflower	Bristol & Edinger	Bristol & 17th	The Outlets at Orange	State College & Katella	State College & Lincoln	State College & Via Burton	State College & Nutwood	Brea Mall	Brea Mall	State College & Nutwood	State College & Via Burton	State College & Lincoln	State College & Katella	The Outlets at Orange	Bristol & 17th	Bristol & Edinger	Bristol & Sunflower	Anton & Sakioka	Jamboree & Eastbluff	Newport Transportation Center	
		1:49	1:53	2:08	2:22	2:30	2:39	3:07						4:00	4:03	4:10	4:15	4:21	4:32	4:48				
1:35	1:48	2:03	2:18	2:32	2:40	2:49	3:02	3:11	3:20	3:34		4:00	4:07	4:12	4:18	4:25	4:30	4:36	4:47	4:56	5:07	5:17
			2:08	2:12	2:27	2:41	2:49	2:58	3:26				4:30	4:37	4:42	4:48	4:55	5:00	5:06	5:17	5:26	5:37	5:47
1:55	2:08	2:23	2:38	2:52	3:00	3:09	3:22	3:31	3:40	3:54			4:57	5:03	5:10	5:15	5:21	5:32	5:41	5:56	6:07	6:16
			2:29	2:33	2:48	3:02	3:10	3:19	3:47				5:00	5:07	5:12	5:18	5:25	5:30	5:36	5:47	5:56	6:07	6:16
2:15	2:28	2:43	2:58	3:12	3:20	3:29	3:42	3:51	4:00	4:13			5:22	5:28	5:35	5:40	5:46	5:57	6:11	6:13	6:27	6:37
			2:49	2:53	3:08	3:22	3:30	3:39	4:06				5:30	5:37	5:42	5:48	5:55	6:00	6:06	6:17	6:26	6:37	6:46
2:35	2:48	3:03	3:18	3:32	3:40	3:49	4:02	4:11	4:20	4:34			5:49	5:55	6:04	6:10	6:17	6:29	6:43	6:45		
			3:09	3:13	3:29	3:42	3:50	3:59	4:25				5:59	6:05	6:14	6:20	6:27	6:39	6:50	7:04	7:15	7:04	7:15
2:55	3:08	3:23	3:39	3:52	4:00	4:09	4:21	4:29	4:38	4:49			6:05	6:15	6:24	6:30	6:37	6:49	7:00	7:14	7:26	
3:05	3:18	3:33	3:49	4:02	4:10	4:19	4:45					6:19	6:25	6:34	6:40	6:47	6:59	7:10	7:30	7:15		
3:15	3:28	3:43	3:59	4:12	4:20	4:29	4:55					6:27	6:33	6:43	6:50	6:59	7:17	7:30	7:40	7:44	7:57	
3:25	3:38	3:53	4:09	4:22	4:30	4:39	4:51	4:59	5:08	5:19			6:22	6:31	6:37	6:43	6:53	7:00	7:09	7:27	7:54	8:06
3:35	3:48	4:03	4:19	4:32	4:40	4:49	5:15					6:47	6:53	7:03	7:10	7:19	7:37	7:40	7:53	7:53		
3:46	3:58	4:13	4:27	4:41	4:50	4:59	5:21					6:42	6:51	6:57	7:03	7:13	7:20	7:29	7:47	8:00	8:14	8:26
3:58	4:10	4:25	4:39	4:53	5:02	5:11	5:22	5:31	5:38	5:50			7:06	7:12	7:23	7:30	7:42	7:58	8:11	8:13		
4:06	4:18	4:33	4:47	5:01	5:10	5:19	5:30	5:39	5:46	5:58			7:15	7:22	7:33	7:40	7:52	8:08	8:20	8:33	8:45	
4:16	4:28	4:43	4:57	5:11	5:20	5:29	5:51					7:25	7:32	7:43	7:50	8:02	8:18	8:30	8:42	8:34		
4:26	4:38	4:53	5:07	5:21	5:30	5:39	5:50	5:59	6:06	6:19			7:17	7:30	7:37	7:44	7:55	8:02	8:14	8:30	8:55	9:07
4:36	4:48	5:03	5:17	5:31	5:40	5:49	6:10					7:49	7:56	8:07	8:14	8:26	8:42	8:54	9:06	8:57		
4:46	4:58	5:13	5:27	5:41	5:50	5:59	6:21	6:29	6:36	6:48			8:13	8:20	8:31	8:38	8:47	9:04	9:16	9:20		
4:56	5:08	5:23	5:37	5:51	6:00	6:09	6:20	6:49	6:56	7:09			8:05	8:18	8:25	8:32	8:43	8:50	9:16	9:29	9:44	9:57
5:08	5:20	5:35	5:49	6:03	6:12	6:21	6:42					8:37	8:44	8:55	9:02	9:11	9:28	9:41	9:53	9:44		
5:16	5:28	5:43	5:57	6:11	6:20	6:29	6:40					8:29	8:42	8:49	8:56	9:07	9:14	9:23	9:40	9:53	10:08	10:21
5:26	5:38	5:53	6:07	6:21	6:30	6:39	7:01					9:01	9:08	9:19	9:26	9:35	9:52	10:04	10:17	10:08		
5:41	5:52	6:07	6:20	6:31	6:40	6:45	6:57	7:05	7:12	7:23			9:13	9:20	9:31	9:38	9:47	10:04	10:17	10:32	10:45	
5:51	6:02	6:17	6:30	6:41	6:50	6:55	7:07	7:15	7:22	7:34			9:25	9:32	9:43	9:50	9:59	10:16	10:30	10:32		
			6:34	6:37	6:48	6:58	7:05	7:12	7:32				9:20	9:33	9:40	9:47	9:58	10:05	10:14	10:31	10:44	10:59	11:11
6:28	6:39	6:52	7:03	7:13	7:20	7:27	7:36	7:42	7:49	7:57			9:55	10:02	10:13	10:20	10:29	10:46	10:59	11:02		
			7:04	7:07	7:18	7:28	7:35	7:42	8:03				9:50	10:03	10:10	10:17	10:28	10:35	10:44	11:01	11:14	11:29	11:42
6:58	7:09	7:22	7:33	7:43	7:50	7:57	8:06	8:12	8:19	8:26			10:25	10:32	10:43	10:50	10:59	11:16	11:30	11:32		
			7:34	7:37	7:48	7:58	8:05	8:12	8:32				10:22	10:34	10:40	10:47	10:57	11:05	11:14	11:28	11:40	11:56	12:06
7:28	7:39	7:52	8:03	8:13	8:20	8:27	8:36	8:42	8:49	8:57			10:55	11:02	11:12	11:20	11:29	11:43	11:58	11:58		
			8:04	8:07	8:18	8:28	8:35	8:42	9:03				10:52	11:04	11:10	11:17	11:27	11:35	11:44	11:58	12:10	12:26	12:36
7:58	8:09	8:22	8:33	8:43	8:50	8:57	9:06	9:12	9:19	9:27			11:25	11:32	11:42	11:50	11:59	12:13	12:28	12:28		
			8:34	8:37	8:48	8:58	9:05	9:12	9:32				11:22	11:34	11:40	11:47	11:57	12:05	12:14	12:28	12:40	12:56	1:06
8:33	8:44	8:57	9:08	9:18	9:25	9:32	9:41	9:47	9:54	10:01			11:55	12:02	12:12	12:20	12:29	12:43	12:58	12:58		
			9:29	9:32	9:41	9:49	9:55	10:01	10:19				11:48	12:01	12:09	12:17	12:25	12:45	1:01	1:14	1:14	1:29	1:43
9:29	9:39	9:51	10:00	10:08	10:14	10:20	10:27	10:31	10:37	10:45			12:24	12:32	12:42	12:50	1:00	1:16	1:34	1:34		
			10:20	10:23	10:32	10:40	10:46	10:52	11:10				12:18	12:31	12:39	12:47	12:57	1:05	1:15	1:31	1:44	1:59	2:13
10:30	10:40	10:52	11:01	11:09	11:15	11:21	11:28	11:32	11:38	11:46			12:51	12:59	1:09	1:17	1:27	1:43	2:02	2:02		
11:00	11:10	11:22	11:31	11:39	11:45	11:51	11:58	12:02	12:08	12:15													
11:34	11:43	11:53	12:01	12:09	12:15	12:20	12:26	12:30	12:35	12:42													
12:34	12:43	12:53	1:01	1:09	1:15	1:20	1:26	1:30	1:35	1:42													

S = Operates on days Mendez Middle School is in session.

Route 57

Brea to Newport Beach via State College Blvd / Bristol St

MONDAY - FRIDAY: Southbound

SATURDAY: Northbound

TO: Costa Mesa or Newport Transportation Center (cont)

TO: Anaheim or Brea Mall

	Brea Mall	State College & Nutwood	State College & Via Burton	State College & Lincoln	State College & Katella	The Outlets at Orange	Bristol & 17th	Bristol & Edinger	Bristol & Sunflower	Anton & Sakioka	Jamboree & Eastbluff	Newport Transportation Center		Newport Transportation Center	Jamboree & University	Anton & Sakioka	Bristol & Sunflower	Bristol & Edinger	Bristol & 17th	The Outlets at Orange	State College & Katella	State College & Lincoln	State College & Via Burton	State College & Nutwood	Brea Mall
	12:42	12:55	1:03	1:11	1:21	1:29	1:39	1:55	2:08	2:23	2:37		4:00	4:10	4:22	4:32	4:42	4:48	4:54	5:03	5:09	5:16	5:27
			1:15	1:23	1:33	1:41	1:51	2:07	2:26				4:22	4:32	4:44	4:54	5:04	5:10	5:16	5:25	5:31	5:38	5:49
			1:27	1:35	1:45	1:53	2:03	2:19	2:38				4:44	4:54	5:06	5:16	5:26	5:32	5:38	5:47	5:53	6:00	6:11
	1:18	1:31	1:39	1:47	1:57	2:05	2:15	2:31	2:44	2:59	3:13		5:06	5:16	5:28	5:38	5:48	5:54	6:00	6:09	6:15	6:22	6:33
			1:51	1:59	2:09	2:17	2:27	2:43	3:01				5:28	5:38	5:50	6:00	6:10	6:16	6:22	6:31	6:37	6:44	6:55
			2:01	2:09	2:19	2:27	2:37	2:53	3:11				5:50	6:00	6:12	6:22	6:32	6:38	6:44	6:53	6:59	7:06	7:17
S						2:29	2:39	2:55	3:08				6:15	6:25	6:37	6:47	6:57	7:03	7:09	7:18	7:24	7:31	7:43
	1:48	2:03	2:10	2:18	2:28	2:36	2:49	3:07	3:23	3:38	3:50		6:40	6:50	7:02	7:12	7:22	7:28	7:34	7:43	7:49	7:56	8:08
	2:03	2:17	2:24	2:32	2:42	2:49	2:59	3:14	3:28	3:45	3:58		7:01	7:12	7:24	7:35	7:46	7:53	8:00	8:10	8:16	8:24	8:35
			2:37	2:45	2:55	3:02	3:12	3:27	3:43				7:26	7:37	7:49	8:00	8:11	8:18	8:25	8:35	8:41	8:49	9:00
	2:29	2:43	2:50	2:58	3:08	3:15	3:25	3:40	3:54	4:11	4:24		7:51	8:02	8:14	8:25	8:36	8:43	8:50	9:00	9:06	9:14	9:25
			3:03	3:11	3:21	3:28	3:38	3:53	4:09				8:16	8:27	8:39	8:50	9:01	9:08	9:15	9:25	9:31	9:39	9:50
			3:15	3:23	3:33	3:40	3:50	4:05	4:21						8:57	8:59	9:12	9:23	9:30	9:38	9:48	10:03		
	3:04	3:18	3:25	3:33	3:43	3:50	4:00	4:15	4:29	4:46	4:59		8:49	9:00	9:14	9:27	9:38	9:45	9:53	10:03	10:10	10:18	10:29
			3:33	3:41	3:51	3:58	4:08	4:23	4:39						9:27	9:29	9:42	9:53	10:00	10:08	10:18	10:33		
			3:45	3:53	4:03	4:10	4:20	4:35	4:51							9:44	9:57	10:08	10:15	10:23	10:33	10:40	10:48	10:59
	3:25	3:41	3:50	4:00	4:12	4:20	4:30	4:46	5:02	5:19	5:32				9:55	9:57	10:10	10:22	10:30	10:38	10:51	11:06		
			4:00	4:10	4:22	4:30	4:40	4:56	5:11				9:46	9:57	10:12	10:25	10:37	10:45	10:53	11:06	11:13	11:20	11:31
			4:10	4:20	4:32	4:40	4:50	5:06	5:21						10:25	10:27	10:40	10:52	11:00	11:08	11:21	11:36		
	3:55	4:11	4:20	4:30	4:42	4:50	5:00	5:16	5:32	5:49	6:02		10:16	10:27	10:42	10:55	11:07	11:15	11:23	11:36	11:43	11:50	12:01
			4:30	4:40	4:52	5:00	5:10	5:26	5:42						10:55	10:57	11:10	11:22	11:30	11:38	11:51	12:06		
			4:44	4:52	5:03	5:10	5:20	5:34	5:50				10:46	10:57	11:12	11:25	11:37	11:45	11:53	12:06	12:21	12:36	12:51
	4:22	4:39	4:54	5:02	5:13	5:20	5:30	5:44	5:57	6:11	6:21				11:25	11:27	11:40	11:52	12:00	12:08	12:21	12:36		
			5:04	5:12	5:23	5:30	5:40	5:54	6:10				11:16	11:27	11:42	11:55	12:07	12:15	12:23	12:36	12:43	12:50	1:01
			5:14	5:22	5:33	5:40	5:50	6:04	6:21						11:51	11:53	12:09	12:22	12:30	12:39	12:52	1:07		
	4:52	5:09	5:24	5:32	5:43	5:50	6:00	6:14	6:27	6:41	6:51		11:42	11:53	12:08	12:24	12:37	12:45	12:54	1:07	1:13	1:20	1:33
			5:34	5:42	5:53	6:00	6:10	6:24	6:40						12:21	12:23	12:39	12:52	1:00	1:09	1:22	1:37		
			5:44	5:52	6:03	6:10	6:20	6:34	6:51							12:21	12:23	12:39	12:52	1:00	1:09	1:22	1:37	
	5:22	5:39	5:54	6:02	6:13	6:20	6:30	6:44	6:57	7:11	7:21				12:12	12:23	12:38	12:54	1:07	1:15	1:24	1:37	1:43
			6:09	6:17	6:28	6:35	6:45	6:59	7:16						12:51	12:53	1:09	1:22	1:30	1:39	1:52	2:07		
	5:52	6:09	6:24	6:32	6:43	6:50	7:00	7:14	7:27	7:41	7:50		12:43	12:55	1:10	1:24	1:37	1:45	1:54	2:04	2:10	2:17	2:30
			6:41	6:49	7:00	7:05	7:12	7:24	7:39							1:25	1:39	1:52	2:00	2:09	2:19	2:34		
			7:11	7:19	7:30	7:35	7:42	7:54	8:08															
			7:29	7:36	7:45	7:50	7:58	8:10	8:23															
	7:25	7:38	7:44	7:51	8:00	8:05	8:13	8:25	8:33	8:45	8:53													
	7:44	7:57	8:03	8:10	8:19	8:24	8:32	8:44	8:52	9:04	9:13													
			8:14	8:21	8:30	8:35	8:43	8:55	9:08															
	8:25	8:38	8:44	8:51	9:00	9:05	9:13	9:25	9:33	9:45	9:54													
			9:15	9:21	9:30	9:35	9:43	9:55	10:06															
	9:20	9:33	9:39	9:46	9:55	10:00	10:08	10:20	10:28	10:40	10:49													
	9:50	10:03	10:09	10:16	10:25	10:30	10:38	10:50	10:58	11:10	11:19													
	10:58	11:10	11:15	11:21	11:29	11:35	11:42	11:52	12:01	12:12	12:22													
	12:13	12:23	12:28	12:31	12:39	12:44	12:51	12:59	1:06	1:15	1:25													

S = Operates on days Mendez Middle School is in session.

Brea to Newport Beach
via State College Blvd / Bristol St

Route 57

SATURDAY: Northbound
TO: Anaheim or Brea Mall (cont)

Newport Transportation Center	Jamboree & University	Anton & Sakioka	Bristol & Sunflower	Bristol & Edinger	Bristol & 17th	The Outlets at Orange	State College & Katella	State College & Lincoln	State College & Via Burton	State College & Nutwood	Brea Mall
1:13	1:25	1:40	1:54	2:07	2:15	2:24	2:34	2:40	2:47	3:00
		1:53	1:55	2:09	2:22	2:30	2:39	2:49	3:04		
1:43	1:55	2:10	2:24	2:37	2:45	2:54	3:04	3:10	3:17	3:30
		2:23	2:25	2:39	2:52	3:00	3:09	3:19	3:34		
2:11	2:25	2:40	2:54	3:07	3:15	3:24	3:34	3:40	3:47	4:00
		2:53	2:55	3:09	3:22	3:30	3:39	3:49	4:04		
2:43	2:52	3:08	3:24	3:37	3:45	3:54	4:04	4:10	4:17	4:30
		3:23	3:25	3:39	3:52	4:00	4:09	4:19	4:34		
3:13	3:25	3:40	3:54	4:07	4:15	4:24	4:34	4:40	4:47	5:00
		3:52	3:54	4:09	4:22	4:30	4:37	4:45	5:00		
3:43	3:55	4:09	4:24	4:37	4:45	4:52	5:00	5:06	5:13	5:25
		4:22	4:24	4:39	4:52	5:00	5:07	5:15	5:30		
4:13	4:25	4:39	4:54	5:07	5:15	5:22	5:30	5:36	5:43	5:55
		4:52	4:54	5:09	5:22	5:30	5:37	5:45	6:00		
4:43	4:55	5:09	5:24	5:37	5:45	5:52	6:00	6:06	6:13	6:25
		5:22	5:24	5:39	5:52	6:00	6:07	6:15	6:30		
5:20	5:30	5:44	5:58	6:08	6:15	6:22	6:30	6:35	6:42	6:54
		5:57	5:59	6:13	6:23	6:30	6:37	6:45	7:00		
5:50	6:00	6:14	6:28	6:38	6:45	6:52	7:00	7:05	7:12	7:24
		6:27	6:29	6:43	6:53	7:00	7:07	7:15	7:30		
		6:47	6:49	7:03	7:13	7:20	7:27	7:35	7:50		
6:45	6:55	7:09	7:23	7:33	7:40	7:47	7:55	8:00	8:07	8:19
		7:35	7:37	7:48	7:58	8:05	8:12	8:20	8:35		
7:39	7:49	8:01	8:12	8:22	8:29	8:36	8:44	8:49	8:56	9:08
		8:33	8:35	8:46	8:56	9:03	9:10	9:18	9:33		
8:53	9:03	9:15	9:26	9:36	9:43	9:50	9:58	10:03	10:10	10:22
		10:00	10:02	10:13	10:23	10:30	10:37	10:45	11:00		
10:26	10:36	10:48	10:59	11:09	11:16	11:23	11:31	11:36	11:43	11:56
11:34	11:43	11:53	12:00	12:09	12:16	12:23	12:29	12:33	12:38	12:47
12:34	12:43	12:53	1:00	1:09	1:16	1:23	1:29	1:33	1:38	1:47

SATURDAY: Southbound
TO: Costa Mesa or Newport Transportation Center

Brea Mall	State College & Nutwood	State College & Via Burton	State College & Lincoln	State College & Katella	The Outlets at Orange	Bristol & 17th	Bristol & Edinger	Bristol & Sunflower	Anton & Sakioka	Jamboree & Eastbluff	Newport Transportation Center
4:00	4:11	4:17	4:23	4:32	4:36	4:43	4:55	5:05	5:18	5:30
		4:37	4:45	4:54	4:58	5:05	5:17	5:27	5:40	5:52
4:44	4:55	5:01	5:07	5:16	5:20	5:27	5:39	5:49	6:02	6:14
		5:21	5:29	5:38	5:42	5:49	6:01	6:11	6:24	6:36
5:28	5:39	5:45	5:51	6:00	6:04	6:11	6:23	6:33	6:46	6:58
		6:07	6:13	6:22	6:26	6:33	6:45	6:55	7:08	7:21
5:50	6:01	6:07	6:13	6:22	6:26	6:33	6:45	6:55	7:08	7:21
6:12	6:23	6:29	6:35	6:44	6:48	6:55	7:07	7:17	7:30	7:42
6:34	6:45	6:51	6:57	7:06	7:10	7:17	7:29	7:39	7:52	8:04
6:56	7:07	7:13	7:19	7:28	7:32	7:39	7:51	8:01	8:14	8:27
7:18	7:29	7:35	7:41	7:50	7:54	8:01	8:13	8:23	8:36	8:48
7:40	7:51	7:57	8:03	8:12	8:16	8:23	8:35	8:45	8:58	9:10
8:02	8:13	8:19	8:25	8:34	8:38	8:45	8:57	9:07	9:20	9:32
		8:32	8:42	8:51	8:55	9:02	9:14	9:28		
8:32	8:43	8:49	8:57	9:06	9:10	9:19	9:32	9:45	9:59	10:12
		9:00	9:12	9:21	9:25	9:34	9:47	10:02		
9:02	9:13	9:19	9:27	9:36	9:40	9:49	10:02	10:15	10:29	10:41
		9:30	9:42	9:51	9:55	10:04	10:17	10:34		
9:32	9:43	9:49	9:57	10:06	10:10	10:19	10:32	10:45	10:59	11:11
		10:00	10:12	10:21	10:25	10:34	10:47	11:04		
10:02	10:13	10:19	10:27	10:36	10:40	10:49	11:02	11:15	11:29	11:41
		10:30	10:42	10:51	10:55	11:04	11:17	11:34		
10:32	10:43	10:49	10:57	11:06	11:10	11:19	11:32	11:45	11:59	12:11
		10:58	11:09	11:20	11:25	11:34	11:47	12:04		
11:00	11:11	11:17	11:24	11:35	11:40	11:49	12:02	12:15	12:29	12:42
		11:28	11:39	11:50	11:55	12:04	12:17	12:34		
11:30	11:41	11:47	11:54	12:05	12:10	12:19	12:32	12:45	12:59	1:12
		11:58	12:07	12:18	12:25	12:34	12:50	1:08		
11:59	12:11	12:17	12:24	12:35	12:40	12:49	1:05	1:19	1:33	1:46
		12:28	12:39	12:50	12:55	1:04	1:20	1:38		
12:29	12:40	12:46	12:54	1:05	1:10	1:19	1:35	1:49	2:03	2:16

Route 57

Brea to Newport Beach via State College Blvd / Bristol St

SATURDAY: Southbound

SUNDAY and HOLIDAY: Northbound

TO: Costa Mesa or Newport Transportation Center (cont)

TO: Anaheim or Brea Mall

Brea Mall	State College & Nutwood	State College & Via Burton	State College & Lincoln	State College & Katella	The Outlets at Orange	Bristol & 17th	Bristol & Edinger	Bristol & Sunflower	Anton & Sakioka	Jamboree & Eastbluff	Newport Transportation Center
		12:58	1:09	1:20	1:25	1:34	1:50	2:06		
12:59	1:10	1:16	1:24	1:35	1:40	1:49	2:05	2:19	2:33	2:46
		1:28	1:39	1:50	1:55	2:04	2:20	2:38		
1:29	1:41	1:47	1:54	2:05	2:10	2:19	2:35	2:49	3:03	3:16
		1:58	2:09	2:20	2:25	2:34	2:50	3:08		
1:59	2:11	2:17	2:24	2:35	2:40	2:49	3:05	3:19	3:33	3:47
		2:28	2:39	2:50	2:55	3:04	3:20	3:38		
2:29	2:41	2:47	2:54	3:05	3:10	3:19	3:35	3:49	4:03	4:16
		2:58	3:09	3:20	3:25	3:34	3:50	4:08		
2:58	3:11	3:17	3:24	3:34	3:40	3:49	4:05	4:20	4:35	4:47
		3:28	3:39	3:49	3:55	4:04	4:20	4:39		
3:28	3:41	3:47	3:54	4:04	4:10	4:19	4:35	4:50	5:05	5:17
		3:58	4:09	4:19	4:25	4:34	4:50	5:09		
3:57	4:10	4:16	4:24	4:34	4:40	4:49	5:05	5:20	5:35	5:48
		4:27	4:38	4:49	4:55	5:05	5:21	5:37		
4:26	4:38	4:45	4:53	5:04	5:10	5:20	5:36	5:48	6:01	6:12
		4:57	5:08	5:17	5:25	5:35	5:51	6:05		
4:56	5:08	5:15	5:23	5:34	5:40	5:50	6:06	6:18	6:31	6:42
		5:27	5:38	5:49	5:55	6:05	6:21	6:37		
5:24	5:37	5:44	5:52	6:04	6:10	6:20	6:36	6:48	7:01	7:12
		6:12	6:23	6:34	6:40	6:50	7:06	7:22		
6:46	6:59	7:06	7:13	7:26	7:32	7:42	7:58	8:10	8:23	8:33
		7:30	7:39	7:47	7:53	8:01	8:12	8:23		
		7:45	7:56	8:04	8:08	8:16	8:27	8:38		
7:58	8:08	8:14	8:21	8:29	8:33	8:41	8:52	9:01	9:13	9:22
		8:43	8:54	9:02	9:06	9:14	9:25	9:38		
8:51	9:01	9:07	9:14	9:22	9:26	9:34	9:45	9:54	10:06	10:15
		9:41	9:52	10:00	10:04	10:12	10:23	10:37		
10:01	10:11	10:17	10:24	10:32	10:36	10:44	10:55	11:04	11:16	11:23
11:13	11:22	11:27	11:31	11:39	11:43	11:52	11:59	12:06	12:16	12:25
12:13	12:22	12:27	12:31	12:39	12:43	12:52	12:59	1:06	1:16	1:25

Newport Transportation Center	Jamboree & University	Anton & Sakioka	Bristol & Sunflower	Bristol & Edinger	Bristol & 17th	The Outlets at Orange	State College & Katella	State College & Lincoln	State College & Via Burton	State College & Nutwood	Brea Mall
4:00	4:10	4:20	4:31	4:40	4:48	4:52	5:01	5:06	5:11	5:23
4:30	4:40	4:50	5:01	5:10	5:18	5:22	5:31	5:42		
5:00	5:10	5:20	5:31	5:40	5:48	5:52	6:01	6:06	6:11	6:23
5:30	5:40	5:50	6:01	6:10	6:18	6:22	6:31	6:42		
5:55	6:05	6:17	6:28	6:39	6:48	6:53	7:02	7:07	7:12	7:24
6:20	6:30	6:42	6:53	7:04	7:13	7:18	7:27	7:32	7:37	7:49
6:45	6:55	7:07	7:18	7:29	7:38	7:43	7:52	7:57	8:02	8:14
7:10	7:20	7:32	7:43	7:54	8:03	8:08	8:17	8:22	8:27	8:39
7:35	7:45	7:57	8:08	8:19	8:28	8:33	8:42	8:47	8:52	9:04
8:00	8:10	8:22	8:33	8:44	8:53	8:58	9:07	9:12	9:17	9:29
8:23	8:33	8:45	8:57	9:08	9:18	9:23	9:32	9:39	9:44	9:56
		9:06	9:10	9:22	9:33	9:43	9:48	9:57	10:12		
9:05	9:15	9:27	9:39	9:50	10:00	10:05	10:14	10:21	10:26	10:38
		9:38	9:42	9:54	10:05	10:15	10:20	10:29	10:44		
9:35	9:45	9:57	10:09	10:20	10:30	10:35	10:44	10:51	10:56	11:08
		10:08	10:12	10:24	10:35	10:45	10:50	10:59	11:14		
10:05	10:15	10:27	10:39	10:50	11:00	11:05	11:14	11:21	11:26	11:38
		10:38	10:42	10:54	11:05	11:15	11:24	11:36	11:51		
10:33	10:43	10:57	11:09	11:20	11:30	11:39	11:51	11:58	12:04	12:15
		11:08	11:12	11:24	11:35	11:45	11:54	12:06	12:21		
11:03	11:13	11:27	11:39	11:50	12:00	12:09	12:21	12:28	12:34	12:45
		11:38	11:42	11:54	12:05	12:15	12:24	12:36	12:51		
11:33	11:43	11:57	12:09	12:20	12:30	12:39	12:51	12:58	1:04	1:15
		12:08	12:12	12:24	12:35	12:45	12:54	1:06	1:21		
12:03	12:13	12:27	12:39	12:50	1:00	1:09	1:21	1:28	1:34	1:45
		12:38	12:42	12:55	1:06	1:15	1:21	1:32	1:47		
12:31	12:43	12:57	1:10	1:21	1:30	1:36	1:47	1:54	2:00	2:12
		1:08	1:12	1:25	1:36	1:45	1:51	2:02	2:17		
1:01	1:13	1:27	1:40	1:51	2:00	2:06	2:17	2:24	2:30	2:42
		1:38	1:42	1:55	2:06	2:15	2:21	2:32	2:47		
1:31	1:43	1:57	2:10	2:21	2:30	2:36	2:47	2:54	3:00	3:12
		2:08	2:12	2:25	2:36	2:45	2:51	3:02	3:17		

Brea to Newport Beach
via State College Blvd / Bristol St

Route 57

SUNDAY and HOLIDAY: Northbound
TO: Anaheim or Brea Mall (cont)

SUNDAY and HOLIDAY: Southbound
TO: Costa Mesa or Newport Transportation Center

Newport Transportation Center	Jamboree & University	Anton & Sakioka	Bristol & Sunflower	Bristol & Edinger	Bristol & 17th	The Outlets at Orange	State College & Katella	State College & Lincoln	State College & Via Burton	State College & Nutwood	Brea Mall
2:01	2:13	2:27	2:40	2:51	3:00	3:06	3:17	3:24	3:30	3:42
		2:38	2:42	2:55	3:06	3:15	3:21	3:32	3:47		
2:31	2:43	2:57	3:10	3:21	3:30	3:36	3:47	3:54	4:00	4:12
		3:08	3:12	3:25	3:36	3:45	3:51	4:02	4:17		
3:01	3:13	3:27	3:40	3:51	4:00	4:06	4:17	4:24	4:30	4:42
		3:38	3:42	3:55	4:06	4:15	4:21	4:32	4:47		
3:32	3:44	3:58	4:11	4:21	4:30	4:34	4:45	4:52	4:58	5:09
		4:09	4:13	4:26	4:36	4:45	4:49	5:00	5:15		
4:02	4:14	4:28	4:41	4:51	5:00	5:04	5:15	5:22	5:28	5:39
		4:39	4:43	4:56	5:06	5:15	5:19	5:30	5:45		
4:32	4:44	4:58	5:11	5:21	5:30	5:34	5:45	5:52	5:58	6:09
		5:09	5:13	5:26	5:36	5:45	5:49	6:00	6:15		
5:05	5:16	5:29	5:41	5:51	6:00	6:04	6:12	6:17	6:23	6:34
		5:40	5:44	5:56	6:06	6:15	6:19	6:27	6:38		
5:35	5:46	5:59	6:11	6:21	6:30	6:34	6:42	6:47	6:53	7:04
		6:10	6:14	6:26	6:36	6:45	6:49	6:57	7:08		
6:05	6:16	6:29	6:41	6:51	7:00	7:04	7:12	7:17	7:23	7:34
		6:46	6:49	7:01	7:11	7:20	7:24	7:32	7:43		
6:45	6:56	7:09	7:21	7:31	7:40	7:44	7:52	7:57	8:03	8:14
		7:36	7:39	7:51	8:01	8:10	8:14	8:22	8:33		
7:45	7:56	8:09	8:21	8:31	8:40	8:44	8:52	8:57	9:03	9:14
		8:36	8:39	8:51	9:01	9:10	9:14	9:22	9:33		
8:45	8:56	9:09	9:21	9:31	9:40	9:44	9:52	9:57	10:03	10:14
		9:42	9:44	9:53	10:01	10:10	10:15	10:22	10:31		
9:45	9:55	10:06	10:15	10:23	10:32	10:37	10:44	10:48	10:54	11:05
10:29	10:39	10:50	10:59	11:07	11:16	11:21	11:28	11:32	11:38	11:49
11:34	11:43	11:53	12:00	12:09	12:16	12:23	12:29	12:32	12:37	12:46
12:34	12:43	12:53	1:00	1:09	1:16	1:23	1:29	1:33	1:38	1:47

Brea Mall	State College & Nutwood	State College & Via Burton	State College & Lincoln	State College & Katella	The Outlets at Orange	Bristol & 17th	Bristol & Edinger	Bristol & Sunflower	Anton & Sakioka	Jamboree & Eastbluff	Newport Transportation Center
4:00	4:12	4:18	4:23	4:32	4:37	4:44	4:55	5:03	5:15	5:28
		4:46	4:53	5:02	5:07	5:14	5:25	5:37	5:49	6:02
5:00	5:12	5:18	5:23	5:32	5:37	5:44	5:55	6:07	6:19	6:32
		5:46	5:53	6:02	6:07	6:14	6:25	6:37	6:49	7:02
6:00	6:12	6:18	6:23	6:32	6:37	6:44	6:55	7:07	7:19	7:32
		6:46	6:53	7:02	7:07	7:14	7:25	7:37	7:49	8:02
7:02	7:12	7:18	7:23	7:32	7:37	7:44	7:55	8:07	8:19	8:32
		7:28	7:38	7:47	7:52	8:00	8:12	8:23	8:37	8:47
7:27	7:39	7:45	7:53	8:02	8:07	8:15	8:27	8:38	8:52	9:02
		7:58	8:08	8:17	8:22	8:30	8:42	8:53	9:07	9:17
7:57	8:09	8:15	8:23	8:32	8:37	8:45	8:57	9:08	9:22	9:32
	8:24	8:30	8:38	8:47	8:52	9:00	9:12	9:23	9:37	9:47
		8:48	8:58	9:07	9:12	9:20	9:32	9:47		
8:47	8:59	9:05	9:13	9:22	9:27	9:35	9:47	9:58	10:12	10:22
		9:18	9:28	9:37	9:42	9:50	10:02	10:17		
9:17	9:29	9:35	9:43	9:52	9:57	10:05	10:17	10:28	10:42	10:52
		9:48	9:58	10:07	10:12	10:20	10:32	10:47		
9:47	9:59	10:05	10:13	10:22	10:27	10:35	10:47	10:58	11:12	11:22
		10:18	10:28	10:37	10:42	10:50	11:02	11:17		
10:11	10:23	10:30	10:38	10:51	10:57	11:05	11:20	11:31	11:45	11:58
		10:43	10:53	11:06	11:12	11:20	11:35	11:50		
10:45	10:57	11:04	11:12	11:21	11:27	11:35	11:50	12:01	12:15	12:28
		11:13	11:23	11:36	11:42	11:50	12:05	12:20		
11:11	11:23	11:30	11:38	11:51	11:57	12:05	12:20	12:31	12:45	12:58
		11:43	11:53	12:06	12:12	12:20	12:35	12:50		
11:41	11:53	12:00	12:08	12:21	12:27	12:35	12:50	1:01	1:15	1:28
		12:13	12:23	12:36	12:42	12:50	1:05	1:20		
12:15	12:27	12:34	12:42	12:51	12:57	1:05	1:20	1:31	1:45	1:58

Route 57

Brea to Newport Beach
via State College Blvd / Bristol St

SUNDAY and HOLIDAY: Southbound

TO: Costa Mesa or Newport Transportation Center (cont)

Brea Mall	State College & Nurwood	State College & Via Burton	State College & Lincoln	State College & Katella	The Outlets at Orange	Bristol & 17th	Bristol & Edinger	Bristol & Sunflower	Anton & Salkola	Jamboree & Esstbluff	Newport Transportation Center
		12:43	12:53	1:06	1:12	1:20	1:35	1:50		
12:41	12:53	1:00	1:08	1:21	1:27	1:35	1:50	2:01	2:15	2:28
		1:13	1:23	1:36	1:42	1:50	2:05	2:20		
1:14	1:26	1:33	1:40	1:51	1:57	2:06	2:20	2:32	2:46	2:59
		1:46	1:55	2:06	2:12	2:21	2:35	2:51		
1:44	1:56	2:03	2:10	2:21	2:27	2:36	2:50	3:02	3:16	3:29
		2:16	2:25	2:36	2:42	2:51	3:05	3:21		
2:14	2:26	2:33	2:40	2:51	2:57	3:06	3:20	3:32	3:46	3:59
		2:46	2:55	3:06	3:12	3:21	3:35	3:51		
2:44	2:56	3:03	3:10	3:21	3:27	3:36	3:50	4:02	4:16	4:29
		3:16	3:25	3:36	3:42	3:51	4:05	4:21		
3:14	3:26	3:33	3:40	3:51	3:57	4:06	4:20	4:32	4:46	4:59
		3:46	3:55	4:06	4:12	4:21	4:35	4:51		
3:44	3:56	4:03	4:10	4:21	4:27	4:36	4:50	5:02	5:16	5:29
		4:19	4:28	4:37	4:42	4:51	5:04	5:19		
4:16	4:29	4:36	4:43	4:52	4:57	5:06	5:19	5:30	5:43	5:54
		4:49	4:58	5:07	5:12	5:21	5:34	5:49		
4:46	4:59	5:06	5:13	5:22	5:27	5:36	5:49	6:00	6:13	6:24
		5:19	5:28	5:37	5:42	5:51	6:04	6:19		
5:19	5:33	5:40	5:47	5:54	5:57	6:07	6:19	6:29	6:41	6:50
		5:49	5:58	6:07	6:12	6:21	6:34	6:49		
5:51	6:02	6:07	6:14	6:23	6:27	6:35	6:47	6:58	7:10	7:21
6:21	6:32	6:37	6:44	6:53	6:57	7:05	7:17	7:28	7:40	7:51
		7:05	7:14	7:23	7:27	7:35	7:47	8:02		
7:21	7:32	7:37	7:44	7:53	7:57	8:05	8:17	8:28	8:40	8:51
		8:05	8:14	8:23	8:27	8:35	8:47	9:02		
8:21	8:32	8:37	8:44	8:53	8:57	9:05	9:17	9:28	9:40	9:51
		9:23	9:31	9:39	9:42	9:49	9:58	10:13		
10:07	10:17	10:22	10:28	10:36	10:39	10:46	10:55	11:04	11:15	11:25
11:16	11:25	11:30	11:34	11:41	11:43	11:52	11:58	12:04	12:14	12:24
12:13	12:22	12:27	12:31	12:39	12:43	12:52	12:59	1:06	1:16	1:25

When's
your next
bus?
OCTAGO
knows.

¿Cuándo
llegará
el siguiente
autobús?
OCTAGO
sabe.



OCTAGO (628246)



bus (space) stop # (space) route #
(example: bus 2912 33)

bus (espacio) stop # (espacio) # de ruta
(por ejemplo: bus 2912 33)



The next three scheduled arrival
times at your stop.

Los próximos tres tiempos
programados que el autobús
llegará a su parada.



For more details,
visit www.octa.net/octago.
Para más información,
visite www.octa.net/octago.

Times provided are scheduled
and are not "real time".

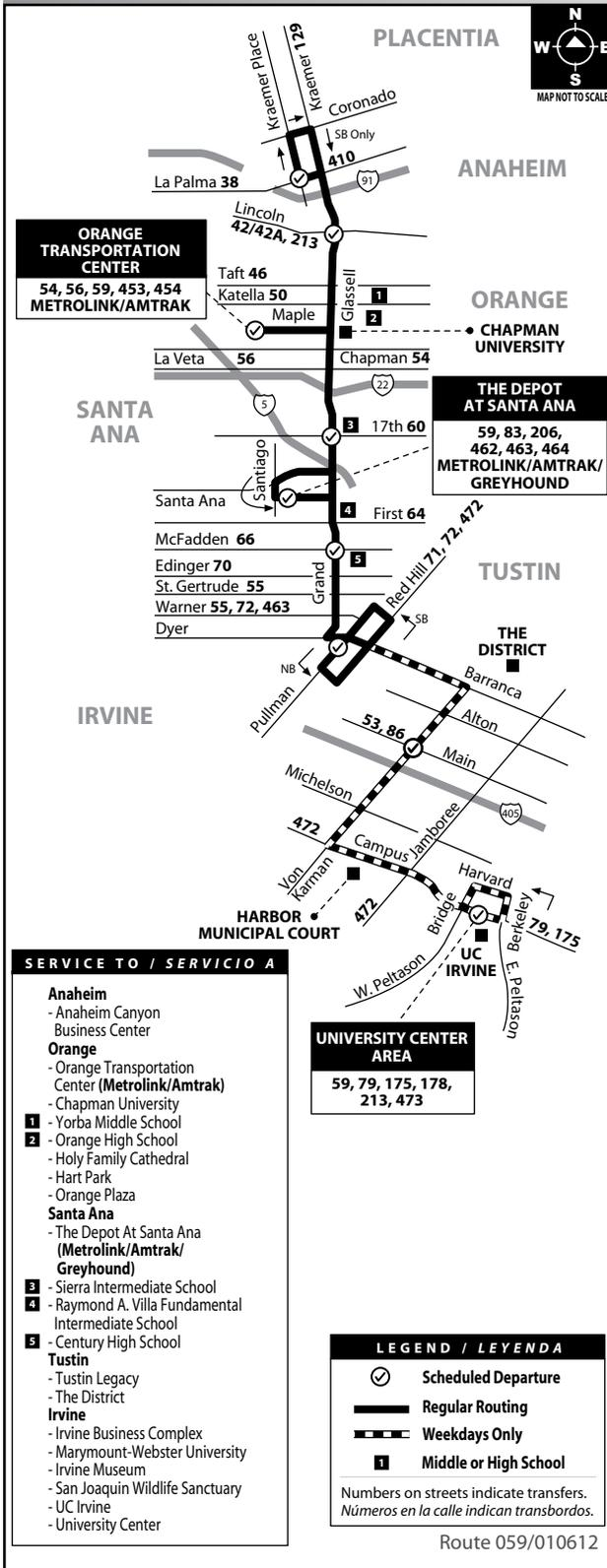
Los horarios proporcionados son
los que son programados y no son
en "tiempo real".

Msg & data rates may apply.
Tarifas de mensajería de texto
pueden aplicarse.



Anaheim to Irvine
via Kraemer Blvd / Glassell St /
Grand Ave / Von Karman Ave

Route 59



MONDAY - FRIDAY: Northbound
TO: Anaheim

University Center	Von Karman & Main	Dyer & Pullman	Pullman & Dyer	Grand & McFadden	The Depot at Santa Ana	Grand & 17th	Orange Transportation Center	Glassell & Lincoln	Kraemer Place & La Palma
4:27	4:37	4:43	4:50	4:59	5:03	5:11	5:23	5:29
4:58	5:08	5:14	5:21	5:30	5:34	5:42	5:54	6:00
5:20	5:30	5:36	5:43	5:52	5:56	6:04	6:16	6:22
5:42	5:52	5:58	6:05	6:14	6:18	6:26	6:38	6:44
5:56	6:06	6:13	6:21	6:32	6:38	6:48	7:02	7:08
6:16	6:26	6:33	6:41	6:52	6:58	7:08	7:22	7:28
6:35	6:48	6:55	7:03	7:14	7:20	7:30	7:43	7:51
6:59	7:12	7:19	7:27	7:38	7:44	7:54	8:07	8:15
7:13	7:28	7:35	7:44	7:59	8:04	8:15	8:26	8:34
7:35	7:50	7:58	8:08	8:20	8:25	8:37	8:51	8:59
8:11	8:26	8:34	8:44	8:56	9:01	9:13	9:27	9:35
			9:07	9:23	9:35	9:40	9:52	10:06	10:14
9:19	9:34	9:42	9:52	10:04	10:09	10:21	10:35	10:43
			10:13	10:29	10:41	10:46	10:58	11:12	11:20
10:27	10:44	10:53	11:03	11:15	11:21	11:33	11:47	11:55
			11:22	11:38	11:50	11:56	12:08	12:22	12:30
11:37	11:54	12:03	12:13	12:25	12:31	12:43	12:57	1:05
			12:32	12:48	1:00	1:06	1:18	1:32	1:40
12:47	1:04	1:13	1:23	1:35	1:41	1:53	2:07	2:15
			1:44	1:58	2:10	2:16	2:28	2:42	2:50
1:43	2:00	2:09	2:19	2:31	2:37	2:49	3:03	3:11
			2:28	2:42	2:54	3:00	3:12	3:26	3:34
2:29	2:46	2:55	3:05	3:17	3:23	3:33	3:47	3:55
2:45	3:01	3:12	3:23	3:35	3:41	3:53	4:07	4:15
		3:27	3:37	3:49	3:55	4:05		
3:10	3:26	3:37	3:48	4:00	4:06	4:18	4:32	4:40
3:31	3:47	3:58	4:09	4:21	4:27	4:39	4:53	5:01
3:54	4:10	4:21	4:32	4:44	4:50	5:02	5:16	5:24
4:08	4:25	4:38	4:50	5:05	5:12	5:24	5:39	5:47
4:31	4:48	5:01	5:13	5:28	5:35	5:47	6:02	6:10
4:52	5:09	5:22	5:34	5:49	5:56	6:08	6:23	6:31
5:36	5:52	6:03	6:11	6:23	6:28	6:40	6:55	7:03
6:24	6:38	6:47	6:55	7:05	7:10	7:19	7:30	7:37
7:10	7:23	7:30	7:37	7:45	7:50	7:58	8:09	8:16
8:12	8:25	8:32	8:39	8:47	8:52	9:00	9:11	9:18
9:20	9:33	9:40	9:47	9:55	10:00	10:08	10:19	10:26
10:21	10:34	10:41	10:48	10:56	11:01	11:09	11:20	11:27

R = Operates on days Century High School is in session.

Route 59

Anaheim to Irvine
via Kraemer Blvd / Glassell St /
Grand Ave / Von Karman Ave

MONDAY - FRIDAY: Southbound TO: Irvine

	Kraemer Place & La Palma	Glassell & Lincoln	Orange Transportation Center	Grand & 17th	The Depot at Santa Ana	Grand & McFadden	Pullman & Dyer	Dyer & Pullman	Von Karman & Main	University Center
	5:07	5:14	5:25	5:33	5:39	5:48	5:57	6:06	6:16
	5:30	5:37	5:48	5:56	6:02	6:11	6:20	6:29	6:39
	5:51	5:58	6:10	6:19	6:24	6:34	6:44	6:53	7:03
	6:09	6:17	6:32	6:43	6:50	7:02	7:12	7:21	7:32
R			6:52	7:03	7:10	7:22	7:32		
	6:31	6:39	6:54	7:05	7:12	7:24	7:34	7:43	7:54
	6:54	7:01	7:16	7:29	7:36	7:48	7:59	8:11	8:23
	7:16	7:23	7:38	7:51	7:58	8:10	8:21	8:33	8:45
	7:36	7:44	8:00	8:11	8:17	8:27	8:35	8:45	8:57
	7:59	8:07	8:23	8:34	8:40	8:50	9:05			
	8:24	8:31	8:45	8:56	9:01	9:11	9:26			
	8:45	8:52	9:06	9:17	9:22	9:32	9:41	9:49	10:02
	9:07	9:14	9:28	9:39	9:44	9:54	10:09			
	9:33	9:40	9:54	10:05	10:10	10:20	10:29	10:37	10:50
	10:04	10:11	10:25	10:36	10:41	10:51	11:06			
	10:39	10:46	11:00	11:11	11:16	11:26	11:35	11:43	11:56
	11:14	11:21	11:35	11:46	11:51	12:01	12:18			
	11:49	11:56	12:10	12:23	12:29	12:40	12:50	1:02	1:14
	12:24	12:31	12:45	12:58	1:04	1:15	1:32			
	12:55	1:02	1:16	1:29	1:35	1:46	1:56	2:08	2:20
	1:33	1:40	1:55	2:06	2:12	2:23	2:40			
W			2:06	2:20	2:26	2:37				
	2:02	2:09	2:24	2:35	2:41	2:52	3:03	3:11	3:23
	2:35	2:43	2:59	3:11	3:18	3:29	3:39	3:47	4:00
M			3:14	3:30	3:37	3:48				
	2:58	3:06	3:22	3:34	3:41	3:52	4:02	4:10	4:23
	3:19	3:27	3:43	3:55	4:02	4:13	4:23	4:31	4:44
	3:42	3:50	4:06	4:18	4:25	4:36	4:46	4:54	5:07
	4:03	4:11	4:27	4:39	4:46	4:57	5:07	5:15	5:28
	4:23	4:31	4:47	4:59	5:06	5:17	5:27	5:35	5:48
	4:51	4:59	5:15	5:27	5:34	5:45	5:53	6:02	6:15
	5:11	5:18	5:33	5:44	5:49	6:00	6:08	6:17	6:30
	5:32	5:39	5:52	6:03	6:08	6:18	6:25	6:32	6:44
	6:10	6:17	6:30	6:38	6:43	6:51	6:58	7:05	7:16
	6:40	6:47	7:00	7:08	7:13	7:21	7:28	7:35	7:46
	7:11	7:18	7:31	7:39	7:44	7:52	7:59	8:06	8:17
	7:53	7:59	8:10	8:18	8:23	8:30	8:37	8:45	8:55
	8:33	8:39	8:50	8:58	9:03	9:10	9:17	9:25	9:35
	9:28	9:34	9:45	9:53	9:58	10:05	10:12	10:20	10:30
	10:38	10:44	10:55	11:03	11:08	11:15	11:22	11:30	11:40

SATURDAY: Northbound TO: Anaheim

	Pullman & Dyer	Grand & McFadden	The Depot at Santa Ana	Grand & 17th	Orange Transportation Center	Glassell & Lincoln	Kraemer Place & La Palma
	6:16	6:28	6:37	6:42	6:51	7:01	7:06
	7:30	7:42	7:51	7:56	8:05	8:15	8:20
	8:29	8:41	8:50	8:55	9:04	9:14	9:19
	9:34	9:46	9:57	10:04	10:15	10:27	10:32
	10:39	10:51	11:02	11:09	11:20	11:32	11:37
	11:44	11:56	12:07	12:14	12:25	12:37	12:42
	12:49	1:01	1:12	1:19	1:30	1:42	1:47
	1:54	2:06	2:17	2:24	2:35	2:47	2:52
	2:59	3:11	3:22	3:29	3:40	3:52	3:57
	4:07	4:19	4:28	4:34	4:45	4:56	5:01
	5:11	5:24	5:33	5:39	5:50	6:01	6:06
	6:16	6:29	6:38	6:44	6:55	7:06	7:11
	7:21	7:34	7:43	7:49	8:00	8:11	8:16
	8:20	8:33	8:42	8:48	8:59	9:10	9:15

SATURDAY: Southbound TO: Irvine

	Kraemer Place & La Palma	Glassell & Lincoln	Orange Transportation Center	Grand & 17th	The Depot at Santa Ana	Grand & McFadden	Pullman & Dyer
	7:15	7:22	7:34	7:42	7:47	7:55	8:07
	8:26	8:33	8:45	8:53	8:58	9:06	9:18
	9:31	9:38	9:50	9:58	10:03	10:11	10:23
	10:36	10:43	10:55	11:03	11:08	11:16	11:28
	11:41	11:48	12:00	12:12	12:17	12:27	12:40
	12:46	12:53	1:05	1:17	1:22	1:32	1:45
	1:51	1:58	2:10	2:22	2:27	2:37	2:50
	2:56	3:03	3:15	3:27	3:32	3:42	3:55
	4:01	4:08	4:20	4:30	4:34	4:43	4:56
	5:06	5:13	5:25	5:35	5:39	5:48	6:01
	6:11	6:18	6:30	6:40	6:44	6:53	7:06
	7:16	7:23	7:35	7:45	7:49	7:58	8:11
	8:22	8:28	8:40	8:48	8:52	8:59	9:12
	9:27	9:33	9:45	9:53	9:57	10:04	10:17
	10:18	10:24	10:36	10:44	10:48	10:55	11:08

W = Operates Wednesday only when Sierra Intermediate School is in session.

M = Operates Monday, Tuesday, Thursday and Friday when Sierra Intermediate School is in session.

R = Operates on days Century High School is in session.

Anaheim to Irvine
*via Kraemer Blvd / Glassell St /
 Grand Ave / Von Karman Ave*

Route 59

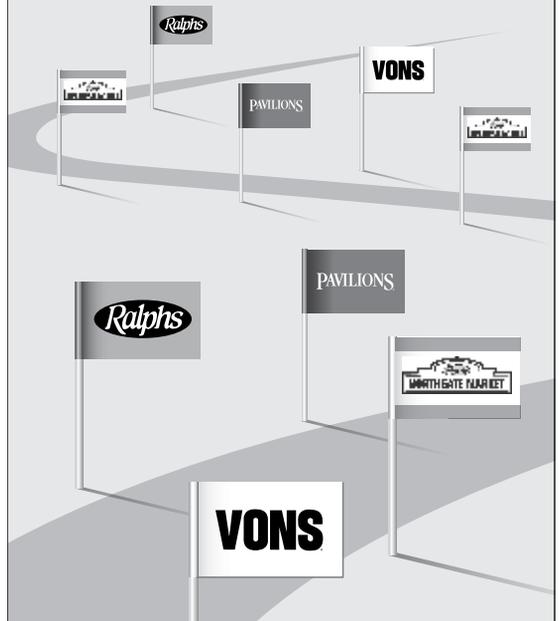
SUNDAY and HOLIDAY: Northbound
TO: Anaheim

Pullman & Dyer	Grand & McFadden	The Depot at Santa Ana	Grand & 17th	Orange Transportation Center	Glassell & Lincoln	Kraemer Place & La Palma
9:10	9:21	9:30	9:36	9:46	9:56	10:01
10:39	10:50	10:59	11:05	11:15	11:25	11:30
11:36	11:48	11:58	12:04	12:16	12:27	12:32
12:41	12:53	1:03	1:09	1:21	1:32	1:37
1:46	1:58	2:08	2:14	2:26	2:37	2:42
2:51	3:03	3:13	3:19	3:31	3:42	3:47
4:02	4:13	4:21	4:27	4:36	4:47	4:52
5:07	5:18	5:26	5:32	5:41	5:52	5:57
6:22	6:33	6:41	6:47	6:56	7:07	7:12
7:42	7:53	8:01	8:07	8:16	8:27	8:32

SUNDAY and HOLIDAY: Southbound
TO: Irvine

Kraemer Place & La Palma	Glassell & Lincoln	Orange Transportation Center	Grand & 17th	The Depot at Santa Ana	Grand & McFadden	Pullman & Dyer
9:38	9:44	9:56	10:05	10:10	10:19	10:32
10:32	10:38	10:50	10:59	11:04	11:13	11:26
11:37	11:43	11:55	12:04	12:09	12:18	12:31
12:42	12:48	1:00	1:09	1:14	1:23	1:36
1:49	1:55	2:05	2:15	2:20	2:28	2:43
2:54	3:00	3:10	3:20	3:25	3:33	3:48
3:59	4:05	4:15	4:25	4:30	4:38	4:53
5:04	5:10	5:20	5:30	5:35	5:43	5:58
6:33	6:39	6:49	6:57	7:01	7:09	7:23
8:10	8:16	8:26	8:34	8:38	8:46	9:00
9:40	9:46	9:56	10:04	10:08	10:16	10:30

**Wherever you
 get groceries
 you can buy
 your bus pass!**



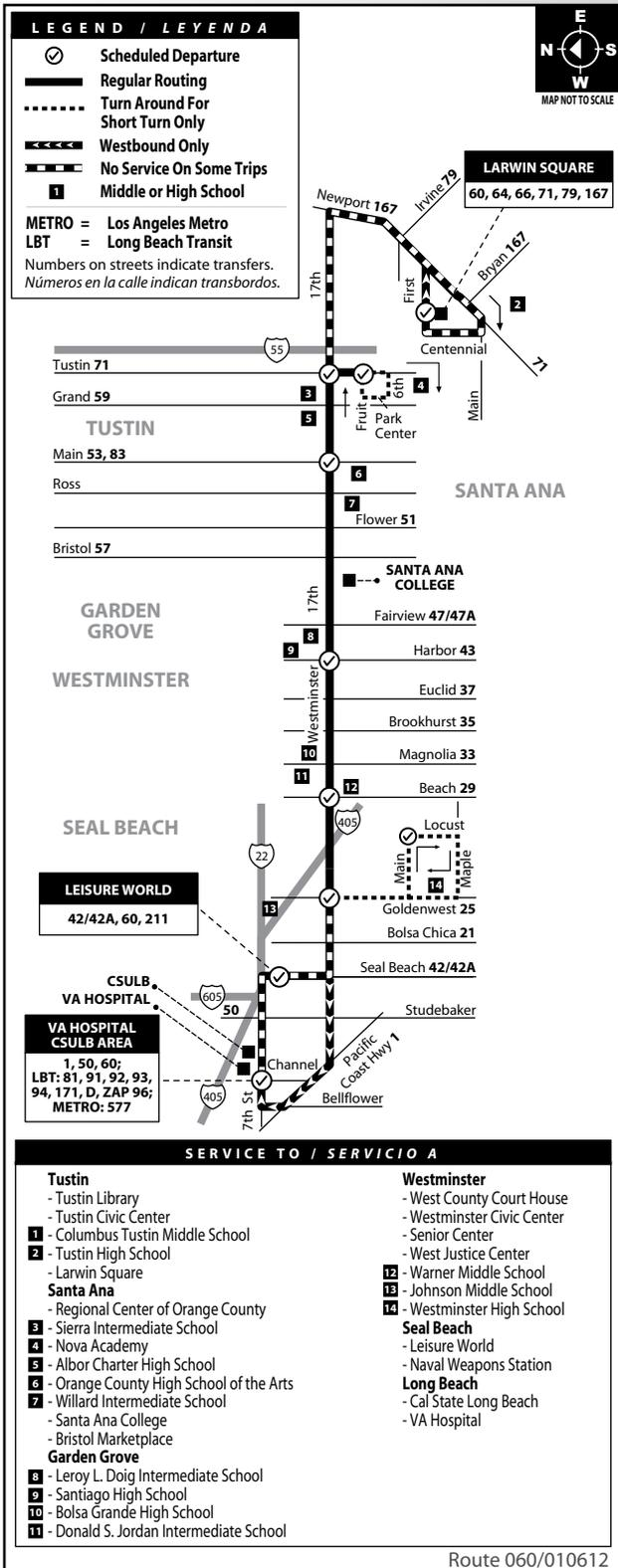
The math is quite simple. When you use a bus pass instead of paying cash you save money. And now you can pick one up wherever you buy groceries. Ralphs. Vons. Pavilions. Northgate Market. There are over 200+ locations. Surely there's one just around the corner from you!

For a list of locations, visit
octa.net/buyapass



Route 60

Long Beach to Tustin via Westminster Ave / 17th St



MONDAY - FRIDAY: Eastbound TO: Santa Ana or Larwin Square

7th & Channel	Leisure World	Main & Locust	Westminster & Goldenwest	Westminster & Beach	Westminster & Harbor	17th & Main	17th & Tustin (F)	Fruit & Tustin	Larwin Square
4:00	4:06	4:17	4:21	4:32	4:40	4:47	4:59
4:25	4:31	4:42	4:46	4:57	5:05	5:12	5:24
4:50	4:56	5:07	5:11	5:22	5:30	5:37	5:49
5:34	5:40	5:54	5:58	6:12	6:23	6:32	6:48
6:02	6:06	6:07	6:10	6:14	6:28	6:39	6:48	6:54	6:46
6:11	6:13	6:11	6:13	6:18	6:36	6:52	7:02	7:08	6:54
6:21	6:26	6:27	6:29	6:34	6:52	7:08	7:18	7:24	7:28
6:37	6:42	6:41	6:45	6:50	7:08	7:24	7:34	7:40	7:44
6:41	6:45	6:41	6:45	6:50	7:08	7:24	7:34	7:40	7:40
6:53	6:58	6:57	7:01	7:06	7:24	7:40	7:50	7:56	8:00
7:09	7:14	7:15	7:19	7:24	7:42	7:58	8:08	8:14	8:17
7:29	7:34	7:29	7:34	7:42	7:58	8:08	8:18	8:24	8:36
7:35	7:39	7:35	7:39	7:44	8:02	8:18	8:28	8:34	8:34
7:45	7:49	7:45	7:49	7:54	8:12	8:28	8:38	8:44	8:56
7:59	8:04	7:59	8:04	8:12	8:28	8:38	8:48	8:54	9:06
8:03	8:07	8:03	8:07	8:13	8:32	8:47	8:57	9:03	9:03
8:13	8:17	8:13	8:17	8:23	8:42	8:57	9:07	9:13	9:13
8:27	8:33	8:27	8:33	8:39	8:52	9:07	9:17	9:23	9:32
8:32	8:37	8:32	8:37	8:43	9:02	9:17	9:27	9:35	9:35
8:42	8:47	8:42	8:47	8:53	9:12	9:27	9:37	9:45	9:45
8:59	9:05	8:59	9:05	9:11	9:24	9:39	9:49	9:55	10:04
9:11	9:17	9:11	9:17	9:23	9:36	9:51	10:01	10:07	10:16
9:23	9:29	9:23	9:29	9:35	9:48	10:03	10:13	10:21	10:21
9:35	9:41	9:35	9:41	9:47	10:00	10:15	10:25	10:33	10:40
9:47	9:53	9:47	9:53	10:00	10:12	10:27	10:37	10:45	10:45
9:59	10:05	9:59	10:05	10:11	10:24	10:39	10:49	10:57	11:04
10:06	10:11	10:06	10:11	10:17	10:36	10:51	11:01	11:09	11:09
10:23	10:29	10:23	10:29	10:35	10:48	11:03	11:13	11:21	11:30
10:30	10:35	10:30	10:35	10:41	11:00	11:15	11:25	11:33	11:33
10:42	10:47	10:42	10:47	10:53	11:12	11:27	11:37	11:45	11:45
10:59	11:05	10:59	11:05	11:11	11:24	11:39	11:49	11:57	12:04
11:06	11:11	11:06	11:11	11:17	11:36	11:51	12:01	12:09	12:09
11:23	11:29	11:23	11:29	11:35	11:48	12:03	12:13	12:21	12:28
11:30	11:35	11:30	11:35	11:41	12:00	12:15	12:25	12:33	12:33
11:42	11:47	11:42	11:47	11:53	12:12	12:27	12:37	12:45	12:45
11:59	12:05	11:59	12:05	12:11	12:24	12:39	12:49	12:57	1:04
12:06	12:11	12:06	12:11	12:17	12:36	12:51	1:01	1:09	1:09

F = Times are approximate for trips terminating at Fruit & Tustin or Main & Locust.

Long Beach to Tustin
via Westminster Ave / 17th St

Route 60

MONDAY - FRIDAY: Eastbound
TO: Santa Ana or Larwin Square (cont)

7th & Channel	Leisure World	Main & Locust	Westminster & Goldenwest	Westminster & Beach	Westminster & Harbor	17th & Main	17th & Tustin (F)	Fruit & Tustin	Larwin Square
12:00	12:07	12:23	12:29	12:48	1:03	1:13	1:28
		12:30	12:35	12:41	1:00	1:15	1:25	1:33	
		12:42	12:47	12:53	1:12	1:27	1:37	1:45	
12:33	12:41	12:58	1:04	1:24	1:42	1:52	2:11
		1:07	1:13	1:18	1:36	1:52	2:02	2:10	
1:00	1:08	1:25	1:30	1:48	2:04	2:14	2:33
		1:31	1:37	1:42	2:00	2:16	2:26	2:34	
		1:43	1:49	1:54	2:12	2:28	2:38	2:46	
1:36	1:44	2:01	2:06	2:24	2:40	2:50	3:09
		2:07	2:13	2:18	2:36	2:52	3:02	3:10	
2:00	2:08	2:25	2:30	2:48	3:04	3:14	3:33
		2:31	2:37	2:42	3:00	3:16	3:26	3:34	
2:24	2:32	2:49	2:54	3:12	3:28	3:38	3:57
		2:55	3:01	3:06	3:24	3:40	3:50	3:58	
2:48	2:56	3:13	3:18	3:36	3:52	4:02	4:21
		3:19	3:25	3:30	3:48	4:04	4:14	4:22	
3:12	3:20	3:37	3:42	4:00	4:16	4:26	4:45
		3:43	3:49	3:54	4:12	4:28	4:38	4:46	
3:35	3:43	4:00	4:05	4:24	4:38	4:47	5:05
		4:07	4:12	4:17	4:36	4:50	4:59	5:07	
3:59	4:07	4:24	4:29	4:48	5:02	5:11	5:29
		4:31	4:36	4:41	5:00	5:18	5:29	5:37	
4:23	4:31	4:48	4:53	5:12	5:26	5:35	5:53
		4:55	5:00	5:05	5:24	5:38	5:47	5:55	
4:47	4:55	5:12	5:17	5:36	5:50	5:59	6:17
		5:19	5:24	5:29	5:48	6:02	6:11	6:19	
5:11	5:19	5:36	5:41	6:00	6:14	6:23	6:41
		5:43	5:48	5:53	6:12	6:26	6:35	6:43	
5:35	5:43	6:00	6:05	6:24	6:38	6:47	7:05
		6:07	6:12	6:17	6:36	6:50	6:59	7:07	
6:02	6:10	6:27	6:32	6:51	7:05	7:14	7:32
		6:37	6:42	6:47	7:06	7:20	7:29	7:37	
6:32	6:40	6:57	7:02	7:21	7:35	7:44	8:02
		7:17	7:22	7:26	7:41	7:52	7:58	8:06	
7:21	7:28	7:42	7:46	8:01	8:12	8:18	8:33
		7:57	8:02	8:06	8:21	8:32	8:38	8:46	
8:10	8:17	8:31	8:35	8:50	9:01	9:07	9:22
8:55	9:02	9:16	9:20	9:35	9:46	9:52	10:07
9:51	9:56	10:06	10:09	10:20	10:30	10:36		
10:31	10:36	10:46	10:49	11:00	11:10	11:16		
11:31	11:36	11:46	11:49	12:00	12:10	12:16		
12:31	12:36	12:46	12:49	1:00	1:10	1:16		

MONDAY - FRIDAY: Westbound
TO: Westminster or Long Beach

Larwin Square	Tustin & 17th	Fruit & Tustin	17th & Tustin	17th & Main	Westminster & Harbor	Westminster & Beach	Westminster & Goldenwest (F)	Main & Locust	Leisure World	7th & Channel
4:00	4:08	4:13	4:26	4:40	4:44	4:55	5:07
			4:38	4:43	4:56	5:10	5:14	5:25	5:37
4:55	5:03	5:08	5:21	5:35	5:39	5:50	6:02
5:20	5:28	5:31	5:46	6:00	6:04	6:15	6:27
5:37	5:48	5:55	6:11	6:29	6:35	6:48	7:00
			6:00	6:07	6:23	6:41	6:47	6:50		
6:01	6:12	6:19	6:35	6:53	6:59	7:12	7:24
		6:20	6:24	6:31	6:47	7:05	7:11	7:14		
6:25	6:36	6:43	6:59	7:17	7:23	7:36	7:48
		6:44	6:48	6:55	7:11	7:29	7:35	7:38		
		6:49	6:53	7:00	7:20	7:38	7:44	7:47		
6:48	7:02	7:09	7:29	7:48	7:55	8:10	8:19
		7:10	7:14	7:21	7:41	7:59	8:06	8:08		
7:12	7:26	7:33	7:53	8:11	8:17	8:31	8:43
		7:34	7:38	7:45	8:05	8:23	8:30	8:32		
7:36	7:50	7:57	8:17	8:35	8:41	8:55	9:07
		7:58	8:02	8:09	8:29	8:47	8:54	8:56		
8:00	8:14	8:21	8:41	8:59	9:05	9:19	9:31
		8:22	8:26	8:33	8:53	9:11	9:18	9:20		
8:24	8:38	8:45	9:05	9:24	9:31	9:46	9:55
		8:46	8:50	8:57	9:17	9:35	9:42	9:44		
8:48	9:02	9:09	9:29	9:47	9:53	10:07	10:19
		9:10	9:14	9:21	9:41	9:59	10:06	10:08		
9:12	9:26	9:33	9:53	10:11	10:17	10:31	10:43
		9:34	9:38	9:45	10:05	10:23	10:30	10:32		
9:36	9:50	9:57	10:17	10:35	10:41	10:55	11:07
		9:58	10:02	10:09	10:29	10:47	10:54	10:56		
10:00	10:14	10:21	10:41	10:59	11:05	11:20	11:31
		10:22	10:26	10:33	10:53	11:11	11:18	11:20		
10:19	10:35	10:43	11:05	11:26	11:31	11:50	12:02
		10:43	10:47	10:55	11:17	11:38	11:45	11:47		
		10:55	10:59	11:07	11:29	11:50	11:57	11:59		
11:00	11:14	11:22	11:41	12:00	12:07	12:24	12:36
		11:22	11:26	11:34	11:53	12:12	12:19	12:21		
11:24	11:38	11:46	12:05	12:24	12:31	12:48	1:00
		11:46	11:50	11:58	12:17	12:36	12:43	12:46		
		11:58	12:02	12:10	12:29	12:48	12:55	12:58		
12:00	12:14	12:22	12:41	1:00	1:07	1:24	1:36
		12:22	12:26	12:34	12:53	1:12	1:19	1:22		
12:24	12:38	12:46	1:05	1:24	1:31	1:48	2:00
		12:46	12:50	12:58	1:17	1:36	1:43	1:46		

S = Operates on days Bolsa Grande High School and Westminster High School are in session.
F = Times are approximate for trips terminating at Fruit & Tustin or Main & Locust.

Route 60

Long Beach to Tustin via Westminster Ave / 17th St

MONDAY - FRIDAY: Westbound TO: Westminster or Long Beach (cont)

Larwin Square	Tustin & 17th	Fruit & Tustin	17th & Tustin	17th & Main	Westminster & Harbor	Westminster & Beach	Westminster & Goldenwest (F)	Main & Locust	Leisure World	7th & Channel
		12:58	1:02	1:10	1:29	1:48	1:55	1:58		
1:00	1:14	1:22	1:41	2:00	2:07	2:24	2:36
		1:22	1:26	1:34	1:53	2:12	2:19	2:22		
1:24	1:38	1:46	2:05	2:24	2:31	2:48	3:00
		1:46	1:50	1:58	2:17	2:36	2:43	2:46		
1:48	2:02	2:10	2:29	2:48	2:55	3:12	3:24
		2:10	2:14	2:22	2:41	3:00	3:07	3:10		
2:12	2:26	2:34	2:53	3:12	3:19	3:36	3:48
		2:34	2:38	2:46	3:05	3:24	3:31	3:34		
2:34	2:48	2:56	3:15	3:34	3:41	3:58	4:10
		2:54	2:58	3:06	3:25	3:44	3:51	3:54		
2:54	3:08	3:16	3:35	3:54	4:01	4:18	4:30
		3:14	3:18	3:26	3:45	4:04	4:11	4:14		
3:12	3:28	3:36	3:55	4:14	4:21	4:38	4:50
		3:32	3:36	3:45	4:05	4:25	4:32	4:35		
3:32	3:46	3:55	4:15	4:35	4:41	4:56	5:08
		3:52	3:56	4:05	4:25	4:45	4:52	4:55		
3:50	4:04	4:13	4:33	4:54	5:01	5:17	5:26
		4:07	4:12	4:21	4:41	5:01	5:07	5:10		
4:14	4:28	4:37	4:57	5:17	5:23	5:38	5:50
		4:31	4:36	4:45	5:05	5:25	5:31	5:34		
4:32	4:46	4:55	5:15	5:35	5:41	5:56	6:08
		4:51	4:56	5:05	5:25	5:45	5:51	5:54		
4:52	5:06	5:15	5:35	5:55	6:01	6:16	6:28
		5:13	5:18	5:27	5:47	6:07	6:13	6:16		
5:16	5:30	5:39	5:59	6:19	6:25	6:40	6:52
		5:37	5:42	5:51	6:11	6:31	6:37	6:40		
5:40	5:54	6:03	6:23	6:43	6:49	7:04	7:16
		6:01	6:06	6:15	6:35	6:55	7:01	7:04		
6:07	6:21	6:30	6:50	7:10	7:16	7:31	7:43
		6:31	6:36	6:45	7:05	7:25	7:31	7:34		
6:37	6:51	7:00	7:20	7:40	7:46	8:01	8:13
7:05	7:17	7:23	7:40	7:56	8:00	8:12	8:24
7:25	7:37	7:43	8:00	8:16	8:20	8:32	8:44
7:45	7:57	8:03	8:20	8:36	8:40	8:52	9:04
8:10	8:22	8:28	8:45	9:01	9:05	9:17	9:29
8:55	9:07	9:13	9:30	9:46	9:50	10:02	10:14
9:42	9:54	10:00	10:15	10:27	10:30	10:38	10:50
10:27	10:39	10:45	11:00	11:12	11:15	11:23	11:35
	11:33	11:40	11:45	12:00	12:11	12:15	12:24	12:36
	12:33	12:40	12:45	1:00	1:11	1:15	1:24	1:36

SATURDAY: Eastbound TO: Santa Ana or Larwin Square

7th & Channel	Leisure World	Main & Locust	Westminster & Goldenwest	Westminster & Beach	Westminster & Harbor	17th & Main	17th & Tustin (F)	Fruit & Tustin	Larwin Square
4:00	4:06	4:18	4:23	4:35	4:43	4:53	5:10
5:00	5:06	5:18	5:23	5:35	5:43	5:53	6:10
5:30	5:36	5:48	5:53	6:05	6:13	6:23	6:41
6:00	6:06	6:18	6:23	6:35	6:44	6:54	7:10
6:30	6:36	6:48	6:53	7:05	7:16	7:24	7:40
6:54	7:00	7:13	7:18	7:35	7:43	7:54	8:17
7:24	7:30	7:43	7:48	8:05	8:13	8:24	8:47
7:54	8:00	8:13	8:18	8:35	8:43	8:54	9:16
8:14	8:20	8:33	8:38	8:55	9:03	9:14	9:37
8:44	8:50	9:03	9:08	9:25	9:33	9:44	10:06
		9:20	9:23	9:28	9:45	9:55	10:06	10:10	
9:28	9:34	9:50	9:56	10:15	10:24	10:37	10:57
		10:02	10:05	10:11	10:30	10:39	10:52	10:57	
9:58	10:04	10:20	10:26	10:45	10:54	11:07	11:27
		10:27	10:30	10:36	10:55	11:04	11:17	11:22	
10:26	10:32	10:47	10:52	11:10	11:20	11:32	11:55
		10:58	11:02	11:07	11:25	11:35	11:47	11:53	
10:56	11:02	11:17	11:22	11:40	11:50	12:02	12:25
		11:28	11:32	11:37	11:55	12:05	12:17	12:23	
11:26	11:32	11:47	11:52	12:10	12:20	12:32	12:55
		11:58	12:02	12:07	12:25	12:35	12:47	12:53	
11:56	12:02	12:17	12:22	12:40	12:50	1:02	1:25
		12:28	12:32	12:37	12:55	1:05	1:17	1:23	
12:26	12:32	12:47	12:52	1:10	1:20	1:32	1:55
		12:58	1:02	1:07	1:25	1:35	1:47	1:53	
12:56	1:02	1:17	1:22	1:40	1:50	2:02	2:25
		1:28	1:32	1:37	1:55	2:05	2:17	2:21	
1:26	1:32	1:47	1:52	2:10	2:20	2:32	2:55
		2:00	2:04	2:10	2:25	2:34	2:45	2:49	
1:58	2:05	2:19	2:25	2:40	2:49	3:00	3:23
		2:30	2:34	2:40	2:55	3:04	3:15	3:19	
2:28	2:35	2:49	2:55	3:10	3:19	3:30	3:53
		3:00	3:04	3:10	3:25	3:34	3:45	3:51	
2:58	3:05	3:19	3:25	3:40	3:49	4:00	4:23
		3:30	3:34	3:40	3:55	4:04	4:15	4:21	
3:28	3:35	3:49	3:55	4:10	4:19	4:30	4:53
		4:00	4:04	4:10	4:25	4:34	4:45	4:51	
3:58	4:05	4:19	4:25	4:40	4:49	5:00	5:23
		4:30	4:34	4:40	4:55	5:04	5:15	5:21	
4:29	4:36	4:50	4:55	5:10	5:19	5:29	5:48
		5:01	5:05	5:10	5:25	5:34	5:44	5:50	
4:59	5:06	5:20	5:25	5:40	5:49	5:59	6:18
		5:36	5:40	5:45	6:00	6:09	6:19	6:25	
5:49	5:56	6:10	6:15	6:30	6:39	6:49	7:08
6:19	6:26	6:40	6:45	7:00	7:09	7:19	7:38
6:49	6:56	7:10	7:15	7:30	7:39	7:49	8:08
7:19	7:26	7:40	7:45	8:00	8:09	8:19	8:38
8:19	8:26	8:40	8:45	9:00	9:09	9:19	9:38
9:20	9:27	9:43	9:48	10:00	10:09	10:15		
10:20	10:27	10:43	10:48	11:00	11:09	11:15		
11:29	11:35	11:45	11:49	12:00	12:12	12:18		
12:29	12:35	12:45	12:49	1:00	1:12	1:18		

F = Times are approximate for trips terminating at Fruit & Tustin or Main & Locust.

Long Beach to Tustin
via Westminster Ave / 17th St

Route 60

SATURDAY: Westbound
TO: Westminster or Long Beach

SUNDAY and HOLIDAY: Eastbound
TO: Santa Ana or Larwin Square

Larwin Square	Tustin & 17th	Fruit & Tustin	17th & Tustin	17th & Main	Westminster & Harbor	Westminster & Beach	Westminster & Goldenwest (F)	Main & Locust	Leisure World	7th & Channel
4:00	****	****	4:09	4:17	4:28	4:41	4:45	****	4:57	5:09
5:00	****	****	5:09	5:17	5:28	5:41	5:45	****	5:57	6:09
5:30	****	****	5:39	5:47	5:58	6:11	6:15	****	6:27	6:35
6:00	****	****	6:09	6:17	6:28	6:41	6:45	****	6:57	7:09
6:23	****	****	6:35	6:43	6:58	7:15	7:22	****	7:35	7:43
6:53	****	****	7:05	7:13	7:28	7:45	7:52	****	8:05	8:16
7:23	****	****	7:35	7:43	7:58	8:15	8:22	****	8:35	8:46
7:53	****	****	8:05	8:13	8:28	8:45	8:52	****	9:05	9:13
8:23	****	****	8:35	8:43	8:58	9:15	9:22	****	9:35	9:46
		8:49	8:52	9:00	9:15	9:32	9:38	9:41		
8:55	****	****	9:07	9:15	9:30	9:47	9:54	****	10:07	10:18
		9:19	9:22	9:30	9:45	10:02	10:08	10:11		
9:25	****	****	9:37	9:45	10:00	10:17	10:24	****	10:37	10:48
		9:49	9:52	10:00	10:15	10:32	10:38	10:41		
9:55	****	****	10:07	10:15	10:30	10:47	10:54	****	11:07	11:18
		10:19	10:22	10:30	10:45	11:02	11:08	11:11		
10:25	****	****	10:37	10:45	11:00	11:17	11:24	****	11:37	11:48
		10:49	10:52	11:00	11:15	11:32	11:38	11:41		
10:55	****	****	11:07	11:15	11:30	11:48	11:54	****	12:07	12:19
		11:19	11:22	11:30	11:45	12:03	12:09	12:12		
11:25	****	****	11:37	11:45	12:00	12:18	12:24	****	12:37	12:49
		11:49	11:52	12:00	12:15	12:33	12:39	12:42		
11:55	****	****	12:07	12:15	12:30	12:48	12:54	****	1:07	1:19
		12:19	12:22	12:30	12:45	1:03	1:09	1:12		
12:25	****	****	12:37	12:45	1:00	1:18	1:24	****	1:37	1:49
		12:49	12:52	1:00	1:15	1:33	1:39	1:42		
12:55	****	****	1:07	1:15	1:30	1:48	1:54	****	2:07	2:19
		1:19	1:22	1:30	1:45	2:03	2:09	2:12		
1:25	****	****	1:37	1:45	2:00	2:18	2:24	****	2:37	2:49
		1:49	1:52	2:00	2:15	2:33	2:39	2:42		
1:54	****	****	2:08	2:16	2:30	2:47	2:54	****	3:07	3:19
		2:20	2:23	2:31	2:45	3:02	3:07	3:10		
2:24	****	****	2:38	2:46	3:00	3:17	3:24	****	3:37	3:49
		2:50	2:53	3:01	3:15	3:32	3:37	3:40		
2:54	****	****	3:08	3:16	3:30	3:47	3:54	****	4:07	4:19
		3:21	3:24	3:32	3:45	4:02	4:07	4:10		
3:26	****	****	3:39	3:47	4:00	4:17	4:23	****	4:36	4:48
		3:51	3:54	4:02	4:15	4:32	4:37	4:40		
3:56	****	****	4:09	4:17	4:30	4:47	4:53	****	5:06	5:18
		4:21	4:24	4:32	4:45	5:02	5:07	5:10		
4:26	****	****	4:38	4:46	5:00	5:20	5:26	****	5:42	5:54
		4:50	4:53	5:01	5:15	5:35	5:40	5:43		
4:56	****	****	5:08	5:16	5:30	5:50	5:56	****	6:12	6:24
		5:20	5:23	5:31	5:45	6:05	6:10	6:13		
5:26	****	****	5:38	5:46	6:00	6:20	6:26	****	6:42	6:54
		6:04	6:07	6:15	6:30	6:48	6:53	6:56		
6:23	****	****	6:37	6:45	7:00	7:18	7:24	****	7:37	7:49
6:58	****	****	7:09	7:17	7:30	7:43	7:48	****	7:59	8:11
7:28	****	****	7:39	7:47	8:00	8:13	8:18	****	8:29	8:41
7:58	****	****	8:09	8:17	8:30	8:43	8:48	****	8:59	9:11
8:28	****	****	8:39	8:47	9:00	9:13	9:18	****	9:29	9:41
9:28	****	****	9:39	9:47	10:00	10:13	10:18	****	10:29	10:41
	10:31	****	10:38	10:46	11:00	11:10	11:13	****	11:21	11:33
	11:31	****	11:38	11:46	12:00	12:10	12:13	****	12:21	12:33
	12:31	****	12:38	12:46	1:00	1:10	1:13	****	1:21	1:33

7th & Channel	Leisure World	Main & Locust	Westminster & Goldenwest	Westminster & Beach	Westminster & Harbor	17th & Main	17th & Tustin (F)	Fruit & Tustin	Larwin Square
4:00	4:06	****	4:17	4:20	4:32	4:40	4:47	****	4:58
4:56	5:02	****	5:13	5:16	5:28	5:36	5:43	****	5:54
5:39	5:45	****	5:57	6:04	6:19	6:26	6:35	****	6:50
6:13	6:19	****	6:31	6:38	6:53	7:00	7:09	****	7:24
6:37	6:43	****	6:55	7:02	7:17	7:24	7:33	****	7:48
7:17	7:23	****	7:35	7:42	7:57	8:04	8:13	****	8:29
7:42	7:49	****	8:03	8:08	8:27	8:36	8:46	****	9:01
8:13	8:20	****	8:35	8:41	8:57	9:06	9:16	9:22	
8:41	8:48	****	9:03	9:09	9:25	9:34	9:44	****	10:02
8:56	9:03	****	9:18	9:24	9:40	9:49	9:59	10:05	
9:11	9:18	****	9:33	9:39	9:55	10:04	10:14	****	10:32
		9:50	9:53	9:59	10:15	10:24	10:34	10:40	
9:44	9:51	****	10:06	10:12	10:28	10:37	10:47	****	11:05
		10:16	10:19	10:25	10:41	10:50	11:00	11:06	
10:12	10:19	****	10:34	10:40	10:56	11:05	11:15	****	11:33
		10:46	10:49	10:55	11:11	11:20	11:30	11:36	
10:42	10:49	****	11:04	11:10	11:26	11:35	11:45	****	12:03
		11:16	11:19	11:25	11:41	11:50	12:00	12:06	
11:12	11:19	****	11:34	11:40	11:56	12:05	12:15	****	12:33
		11:46	11:49	11:55	12:11	12:20	12:30	12:36	
11:42	11:49	****	12:04	12:10	12:26	12:35	12:45	****	1:03
		12:19	12:22	12:28	12:44	12:53	1:03	1:09	
12:15	12:22	****	12:37	12:43	12:59	1:08	1:18	****	1:36
		12:49	12:52	12:58	1:14	1:23	1:33	1:39	
12:44	12:51	****	1:06	1:12	1:29	1:38	1:50	****	2:04
		1:18	1:21	1:27	1:44	1:53	2:05	2:09	
1:14	1:21	****	1:36	1:42	1:59	2:08	2:20	****	2:34
		1:48	1:51	1:57	2:14	2:23	2:35	2:39	
1:44	1:51	****	2:06	2:12	2:29	2:38	2:50	****	3:04
		2:18	2:21	2:27	2:44	2:53	3:05	3:09	
2:14	2:21	****	2:36	2:42	2:59	3:08	3:20	****	3:34
		2:48	2:51	2:57	3:14	3:23	3:35	3:39	
2:44	2:51	****	3:06	3:12	3:29	3:38	3:50	****	4:04
		3:18	3:21	3:27	3:44	3:53	4:05	4:09	
3:14	3:21	****	3:36	3:42	3:59	4:08	4:20	****	4:34
		3:48	3:51	3:57	4:14	4:23	4:35	4:39	
3:44	3:51	****	4:06	4:12	4:29	4:38	4:50	****	5:04
		4:18	4:21	4:27	4:44	4:53	5:05	5:09	
4:14	4:21	****	4:36	4:42	4:59	5:08	5:20	****	5:34
		4:48	4:51	4:57	5:14	5:23	5:35	5:39	
4:43	4:50	****	5:06	5:12	5:29	5:38	5:48	****	6:04
		5:18	5:21	5:27	5:44	5:53	6:03	6:08	
5:13	5:20	****	5:36	5:42	5:59	6:08	6:18	****	6:34
		5:48	5:51	5:57	6:14	6:23	6:33	6:38	
5:44	5:51	****	6:07	6:13	6:30	6:39	6:49	****	7:05
		6:34	6:37	6:43	7:00	7:09	7:19	7:24	
6:44	6:51	****	7:07	7:13	7:30	7:39	7:49	****	8:05
7:22	7:28	****	7:41	7:45	8:00	8:10	8:20	****	8:34
8:22	8:28	****	8:41	8:45	9:00	9:10	9:20	****	9:34
9:22	9:28	****	9:41	9:45	10:00	10:10	10:20	****	10:34
10:29	10:35	****	10:45	10:49	11:00	11:12	11:18		
11:29	11:35	****	11:45	11:49	12:00	12:12	12:18		
12:29	12:35	****	12:45	12:49	1:00	1:12	1:18		

F = Times are approximate for trips terminating at Fruit & Tustin or Main & Locust.

Route 60

Long Beach to Tustin
via Westminster Ave / 17th St


SUNDAY and HOLIDAY: Westbound
TO: Westminster or Long Beach

Larwin Square	Tustin & 17th	Fruit & Tustin	17th & Tustin	17th & Main	Westminster & Harbor	Westminster & Beach	Westminster & Goldenwest (F)	Main & Locust	Leisure World	7th & Channel
4:00	****	****	4:12	4:19	4:32	4:46	4:51	****	5:03	5:13
5:07	****	****	5:19	5:26	5:39	5:53	5:58	****	6:10	6:20
5:30	****	****	5:42	5:49	6:02	6:16	6:21	****	6:33	6:43
6:07	****	****	6:19	6:27	6:39	6:54	6:59	****	7:11	7:21
6:30	****	****	6:42	6:50	7:02	7:17	7:22	****	7:34	7:44
7:02	****	****	7:14	7:22	7:34	7:49	7:54	****	8:06	8:16
7:34	****	****	7:46	7:54	8:06	8:21	8:26	****	8:37	8:47
8:11	****	****	8:22	8:30	8:42	8:59	9:06	****	9:19	9:30
		8:53	8:56	9:04	9:16	9:33	9:39	9:41		
8:58	****	****	9:09	9:17	9:29	9:46	9:53	****	10:06	10:17
		9:22	9:25	9:33	9:45	10:02	10:08	10:10		
9:28	****	****	9:39	9:47	9:59	10:16	10:23	****	10:36	10:47
		9:52	9:55	10:03	10:15	10:32	10:38	10:40		
9:59	****	****	10:10	10:18	10:30	10:47	10:54	****	11:07	11:18
		10:22	10:25	10:33	10:45	11:02	11:08	11:10		
10:29	****	****	10:40	10:48	11:00	11:17	11:24	****	11:37	11:48
		10:53	10:56	11:04	11:16	11:33	11:38	11:40		
10:59	****	****	11:10	11:18	11:30	11:47	11:54	****	12:08	12:19
		11:20	11:23	11:31	11:43	12:00	12:05	12:07		
11:29	****	****	11:40	11:48	12:00	12:17	12:24	****	12:38	12:49
		11:50	11:53	12:01	12:13	12:30	12:35	12:37		
11:59	****	****	12:10	12:18	12:30	12:47	12:54	****	1:08	1:19
		12:22	12:25	12:33	12:45	1:02	1:07	1:09		
12:29	****	****	12:40	12:48	1:00	1:17	1:24	****	1:38	1:49
		12:52	12:55	1:03	1:15	1:32	1:37	1:39		
12:59	****	****	1:10	1:18	1:30	1:47	1:54	****	2:08	2:19
		1:22	1:25	1:33	1:45	2:02	2:07	2:09		
1:29	****	****	1:40	1:48	2:00	2:17	2:24	****	2:38	2:49
		1:52	1:55	2:03	2:15	2:32	2:37	2:39		
1:59	****	****	2:10	2:18	2:30	2:47	2:54	****	3:08	3:19
		2:22	2:25	2:33	2:45	3:02	3:07	3:09		
2:28	****	****	2:39	2:47	2:59	3:16	3:23	****	3:37	3:48
		2:51	2:54	3:02	3:15	3:32	3:37	3:39		
2:56	****	****	3:08	3:16	3:29	3:46	3:53	****	4:07	4:19
		3:21	3:24	3:32	3:45	4:02	4:07	4:09		
3:27	****	****	3:39	3:47	4:00	4:17	4:24	****	4:38	4:50
		3:51	3:54	4:02	4:15	4:32	4:37	4:39		
3:57	****	****	4:09	4:17	4:30	4:47	4:54	****	5:08	5:20
		4:19	4:22	4:30	4:43	5:00	5:05	5:07		
4:27	****	****	4:39	4:47	5:00	5:17	5:24	****	5:38	5:50
		4:49	4:52	5:00	5:13	5:30	5:35	5:37		
4:57	****	****	5:09	5:17	5:30	5:47	5:54	****	6:08	6:20
		5:23	5:26	5:34	5:45	6:00	6:04	6:06		
5:29	****	****	5:41	5:49	6:00	6:15	6:20	****	6:32	6:42
		6:08	6:11	6:19	6:30	6:45	6:49	6:51		
6:26	****	****	6:38	6:46	7:00	7:15	7:20	****	7:32	7:44
6:56	****	****	7:08	7:16	7:30	7:45	7:50	****	8:02	8:14
7:26	****	****	7:38	7:46	8:00	8:15	8:20	****	8:32	8:44
8:26	****	****	8:38	8:46	9:00	9:15	9:20	****	9:32	9:44
9:26	****	****	9:38	9:46	10:00	10:15	10:20	****	10:32	10:44
10:29	****	****	10:38	10:46	11:00	11:10	11:13	****	11:21	11:33
	11:31	****	11:38	11:46	12:00	12:10	12:13	****	12:21	12:31
	12:31	****	12:38	12:46	1:00	1:10	1:13	****	1:21	1:31

F = Times are approximate for trips terminating at Fruit & Tustin or Main & Locust.

All buses.
All trains.
All day.

\$7



**INTRODUCING THE
OCLINK PASS!**

Our new weekday OCLINK pass gives you unlimited rides on Metrolink trains and OCTA buses* to your favorite destinations within Orange County. Use your OCLINK pass to catch an Angels game, go antiques in Orange, have dinner in Fullerton, or ride just about anywhere else in OC.

*Valid on all local fixed-route buses. Not valid on ACCESS and Express bus service.

OCLINK passes can be purchased:

1. Online at octa.net/OCLINK or call 714-560-5932
2. On all OCTA local fixed-route buses
3. At **Ralphs**, **VONS** and **PAVILIONS** supermarkets
4. At the OCTA Store in Orange
5. At Orange County Metrolink station ticket vending machines

If purchasing a prepaid pass, you must validate your ticket at a validating machine, located at all Metrolink stations, before boarding the train.



METROLINK
Expanded Service for Expanded Living



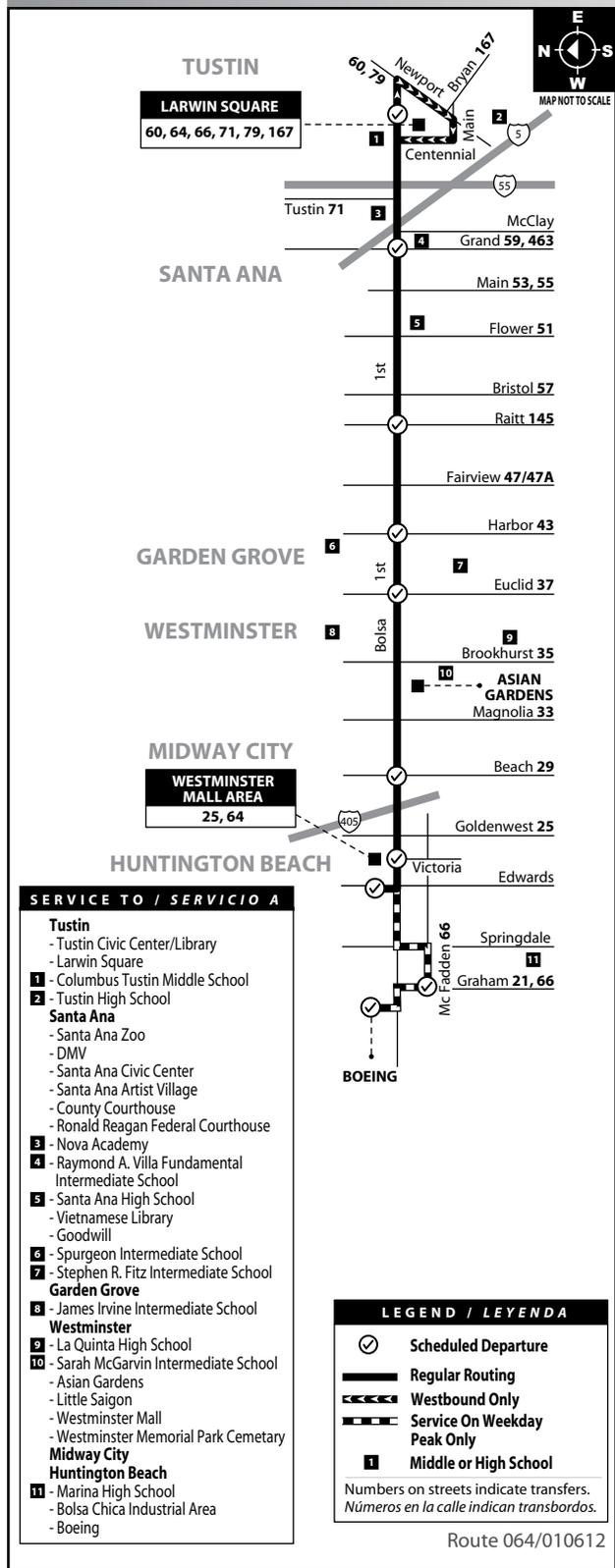
octa.net/OCLINK



Huntington Beach to Tustin via Bolsa Ave / 1st St

Route 64

MONDAY - FRIDAY: Eastbound TO: Larwin Square



Boeing	McFadden & Graham	Edwards & Bolsa *	Bolsa & Victoria	Bolsa & Beach	1st & Euclid	1st & Harbor	1st & Raitt	1st & Grand	Larwin Square
		4:38	4:40	4:43	4:52	4:56	5:01	5:12	5:20
		4:57	4:59	5:03	5:13	5:18	5:25	5:36	5:45
		5:20	5:22	5:26	5:36	5:41	5:48	6:00	6:09
		5:38	5:40	5:44	5:54	5:59	6:06	6:18	6:27
		5:54	5:56	6:00	6:10	6:15	6:22	6:34	6:43
		6:02	6:04	6:09	6:22	6:27	6:35	6:48	6:58
6:07	6:11	6:16	6:21	6:34	6:39	6:47	7:00	7:10
		6:26	6:28	6:33	6:46	6:51	6:59	7:12	7:22
		6:38	6:40	6:45	7:00	7:06	7:16	7:31	7:43
6:45	6:49	6:55	7:00	7:15	7:21	7:31	7:46	7:58
		7:07	7:09	7:14	7:29	7:35	7:45	8:00	8:12
		7:21	7:23	7:28	7:43	7:49	7:59	8:14	8:26
		7:36	7:38	7:43	7:58	8:04	8:14	8:29	8:41
7:43	7:47	7:53	7:58	8:13	8:19	8:29	8:44	8:56
		8:06	8:08	8:13	8:28	8:34	8:44	8:59	9:11
		8:20	8:23	8:29	8:44	8:50	8:58	9:12	9:22
8:28	8:32	8:38	8:44	8:59	9:05	9:13	9:27	9:37
		8:50	8:53	8:59	9:14	9:20	9:28	9:42	9:52
		9:06	9:09	9:13	9:29	9:35	9:43	9:57	10:06
9:14	9:18	9:24	9:28	9:44	9:50	9:58	10:12	10:21
		9:36	9:39	9:43	9:59	10:05	10:13	10:27	10:36
		9:51	9:54	9:58	10:14	10:20	10:28	10:42	10:51
		10:04	10:07	10:12	10:29	10:35	10:43	10:58	11:08
		10:19	10:22	10:27	10:44	10:50	10:58	11:13	11:23
		10:34	10:37	10:42	10:59	11:05	11:13	11:28	11:38
		10:48	10:51	10:56	11:13	11:19	11:27	11:42	11:52
		11:02	11:05	11:10	11:27	11:33	11:41	11:56	12:06
		11:19	11:22	11:27	11:43	11:48	11:56	12:10	12:19
		11:34	11:37	11:42	11:58	12:03	12:11	12:25	12:34
		11:49	11:52	11:57	12:13	12:18	12:26	12:40	12:49
		12:04	12:07	12:12	12:28	12:33	12:41	12:55	1:04
		12:19	12:22	12:27	12:43	12:48	12:56	1:10	1:19
		12:34	12:37	12:42	12:58	1:03	1:11	1:25	1:34

* This stop is 400 ft north of Bolsa on Edwards for both East and West trips.
Esta parada esta a 400 pies al norte de Bolsa en Edwards para los viajes hacia el este y oeste.

Route 64

Huntington Beach to Tustin via Bolsa Ave / 1st St

MONDAY - FRIDAY: Eastbound TO: Larwin Square (cont)

Boeing	McFadden & Graham	Edwards & Bolsa *	Bolsa & Victoria	Bolsa & Beach	1st & Euclid	1st & Harbor	1st & Plaitt	1st & Grand	Larwin Square
		12:49	12:52	12:57	1:13	1:18	1:26	1:40	1:49
		1:04	1:07	1:12	1:28	1:33	1:41	1:55	2:04
		1:21	1:23	1:27	1:43	1:48	1:56	2:11	2:21
		1:36	1:38	1:42	1:58	2:03	2:11	2:26	2:36
		1:51	1:53	1:57	2:13	2:18	2:26	2:41	2:51
		2:02	2:04	2:08	2:24	2:29	2:37	2:52	3:02
		2:13	2:15	2:19	2:35	2:40	2:48	3:03	3:13
		2:24	2:26	2:30	2:46	2:51	2:59	3:14	3:24
		2:31	2:34	2:39	2:56	3:01	3:09	3:23	3:34
		2:41	2:44	2:49	3:06	3:11	3:19	3:33	3:44
		2:51	2:54	2:59	3:16	3:21	3:29	3:43	3:54
		3:02	3:05	3:10	3:27	3:32	3:40	3:54	4:04
3:05	3:08	3:15	3:20	3:37	3:42	3:50	4:04	4:15
		3:22	3:25	3:30	3:47	3:52	4:00	4:14	4:25
		3:37	3:40	3:45	4:02	4:07	4:15	4:29	4:40
3:45	3:48	3:55	4:00	4:17	4:22	4:30	4:44	4:55
		4:07	4:10	4:15	4:32	4:37	4:45	4:59	5:10
		4:22	4:25	4:30	4:47	4:52	5:00	5:14	5:25
4:27	4:30	4:39	4:45	5:01	5:07	5:15	5:29	5:40
		4:51	4:54	5:00	5:16	5:22	5:30	5:44	5:55
		5:06	5:09	5:15	5:31	5:37	5:45	5:59	6:10
5:12	5:15	5:24	5:30	5:46	5:52	6:00	6:14	6:25
		5:36	5:39	5:45	6:01	6:07	6:15	6:29	6:40
		5:51	5:54	6:00	6:16	6:22	6:30	6:44	6:55
6:00	6:03	6:12	6:16	6:31	6:37	6:44	6:58	7:06
		6:25	6:28	6:32	6:47	6:53	7:00	7:14	7:22
		6:55	6:58	7:02	7:17	7:23	7:30	7:44	7:52
		7:30	7:32	7:36	7:49	7:53	8:00	8:12	8:22
		8:02	8:04	8:08	8:21	8:25	8:32	8:44	8:54
		8:37	8:39	8:43	8:56	9:00	9:07	9:19	9:29
		9:41	9:43	9:47	9:57	10:00	10:05	10:15	10:24
		10:47	10:49	10:53	11:03	11:06	11:11	11:21	11:30

MONDAY - FRIDAY: Westbound TO: Westminster or Huntington Beach

Larwin Square	1st & Grand	1st & Plaitt	1st & Harbor	1st & Euclid	Bolsa & Beach	Bolsa & Victoria	Edwards & Bolsa *	Graham & McFadden	Boeing
4:54	5:03	5:16	5:23	5:28	5:39	5:44	5:52	5:56
5:14	5:23	5:36	5:43	5:48	5:59	6:04	6:06		
5:34	5:43	5:56	6:03	6:08	6:19	6:24	6:32	6:36
5:54	6:03	6:16	6:23	6:28	6:39	6:44	6:46		
6:09	6:20	6:33	6:41	6:46	6:58	7:03	7:06		
6:23	6:34	6:47	6:55	7:00	7:12	7:17	7:25	7:29
6:37	6:48	7:01	7:09	7:14	7:26	7:31	7:34		
6:45	6:58	7:12	7:20	7:26	7:41	7:46	7:49		
6:56	7:09	7:23	7:31	7:37	7:52	7:57	8:04	8:08
7:07	7:20	7:34	7:42	7:48	8:03	8:08	8:11		
7:22	7:35	7:49	7:57	8:03	8:18	8:23	8:26		
7:36	7:49	8:05	8:13	8:17	8:30	8:35	8:42	8:46
7:52	8:05	8:21	8:29	8:33	8:46	8:51	8:54		
8:07	8:20	8:36	8:44	8:48	9:01	9:06	9:09		
8:22	8:35	8:51	8:59	9:03	9:16	9:21	9:24		
8:37	8:50	9:06	9:14	9:18	9:31	9:36	9:39		
8:52	9:05	9:21	9:29	9:33	9:46	9:51	9:54		
9:06	9:19	9:35	9:43	9:47	10:00	10:05	10:08		
9:20	9:33	9:49	9:57	10:01	10:14	10:19	10:22		
9:37	9:50	10:03	10:11	10:16	10:29	10:34	10:37		
9:51	10:04	10:17	10:25	10:30	10:43	10:48	10:51		
10:06	10:19	10:32	10:40	10:45	10:58	11:03	11:06		
10:20	10:34	10:47	10:55	11:00	11:15	11:21	11:23		
10:35	10:49	11:02	11:10	11:15	11:30	11:36	11:38		
10:50	11:04	11:17	11:25	11:30	11:45	11:51	11:53		
11:05	11:19	11:32	11:40	11:45	12:00	12:06	12:08		
11:20	11:34	11:47	11:55	12:00	12:15	12:21	12:23		
11:33	11:47	12:02	12:10	12:15	12:31	12:36	12:39		
11:48	12:02	12:17	12:25	12:30	12:46	12:51	12:54		
12:03	12:17	12:32	12:40	12:45	1:01	1:06	1:09		
12:15	12:31	12:46	12:55	12:59	1:15	1:21	1:23		
12:30	12:46	1:01	1:10	1:14	1:30	1:36	1:38		

* This stop is 400 ft north of Bolsa on Edwards for both East and West trips.
Esta parada esta a 400 pies al norte de Bolsa en Edwards para los viajes hacia el este y oeste.

Huntington Beach to Tustin via Bolsa Ave / 1st St

Route 64

MONDAY - FRIDAY: Westbound TO: Westminster or Huntington Beach (cont)

SATURDAY: Eastbound TO: Larwin Square

Larwin Square	1st & Grand	1st & Raitt	1st & Harbor	1st & Euclid	Bolsa & Beach	Bolsa & Victoria	Edwards & Bolsa *	Graham & McFadden	Boeing
12:45	1:01	1:16	1:25	1:29	1:45	1:51	1:53		
1:00	1:16	1:31	1:40	1:44	2:00	2:06	2:08		
1:14	1:30	1:45	1:54	1:58	2:14	2:20	2:22		
1:29	1:45	2:00	2:09	2:13	2:29	2:35	2:42	2:46
1:45	2:00	2:15	2:24	2:29	2:43	2:49	2:53		
1:59	2:14	2:29	2:38	2:43	2:57	3:03	3:07		
2:13	2:28	2:43	2:52	2:57	3:11	3:17	3:21		
2:23	2:38	2:53	3:02	3:07	3:21	3:27	3:32	3:36
2:34	2:49	3:04	3:13	3:18	3:32	3:38	3:42		
2:45	3:00	3:15	3:24	3:29	3:43	3:49	3:53		
2:55	3:10	3:25	3:34	3:39	3:53	3:59	4:03		
3:05	3:20	3:35	3:44	3:49	4:03	4:09	4:14	4:18
3:15	3:30	3:45	3:54	3:59	4:13	4:19	4:23		
3:25	3:40	3:55	4:04	4:09	4:23	4:29	4:33		
3:33	3:50	4:05	4:14	4:19	4:33	4:39	4:43		
3:43	4:00	4:15	4:24	4:29	4:43	4:49	4:54	4:58
3:53	4:10	4:25	4:34	4:39	4:53	4:59	5:03		
4:03	4:20	4:35	4:44	4:49	5:03	5:09	5:13		
4:14	4:31	4:46	4:55	5:00	5:14	5:20	5:24		
4:24	4:41	4:56	5:05	5:10	5:24	5:30	5:34		
4:34	4:51	5:06	5:15	5:20	5:34	5:40	5:44		
4:49	5:06	5:21	5:30	5:35	5:49	5:55	5:59		
5:04	5:21	5:36	5:45	5:50	6:04	6:10	6:14		
5:19	5:36	5:51	6:00	6:05	6:19	6:25	6:29		
5:36	5:51	6:06	6:15	6:20	6:32	6:38	6:41		
5:51	6:06	6:21	6:30	6:35	6:47	6:53	6:56		
6:10	6:25	6:40	6:49	6:54	7:06	7:12	7:15		
6:34	6:47	7:01	7:09	7:13	7:25	7:30	7:33		
6:54	7:07	7:21	7:29	7:33	7:45	7:50	7:53		
7:31	7:42	7:54	8:01	8:05	8:16	8:21	8:24		
8:03	8:14	8:26	8:33	8:37	8:48	8:53	8:56		
8:38	8:49	9:01	9:08	9:12	9:23	9:28	9:31		
9:38	9:49	10:01	10:08	10:12	10:23	10:28	10:31		
10:44	10:53	11:04	11:09	11:11	11:19	11:22	11:25		

Edwards & Bolsa *	Bolsa & Victoria	Bolsa & Beach	1st & Euclid	1st & Harbor	1st & Raitt	1st & Grand	Larwin Square
5:30	5:32	5:36	5:48	5:51	5:58	6:09	6:20
5:48	5:50	5:54	6:08	6:13	6:21	6:33	6:45
6:10	6:12	6:16	6:30	6:35	6:43	6:55	7:06
6:32	6:34	6:38	6:52	6:57	7:05	7:18	7:32
6:54	6:56	7:00	7:14	7:19	7:27	7:40	7:54
7:16	7:18	7:22	7:36	7:41	7:49	8:02	8:16
7:38	7:40	7:44	7:58	8:03	8:11	8:24	8:38
8:00	8:02	8:06	8:20	8:25	8:33	8:46	9:00
8:20	8:22	8:26	8:40	8:45	8:53	9:06	9:20
8:40	8:42	8:46	9:01	9:05	9:13	9:25	9:39
9:00	9:02	9:06	9:21	9:25	9:33	9:45	9:59
9:18	9:20	9:24	9:39	9:43	9:51	10:03	10:17
9:32	9:34	9:38	9:53	9:57	10:05	10:17	10:31
9:46	9:48	9:52	10:07	10:11	10:19	10:31	10:45
10:00	10:02	10:06	10:21	10:25	10:33	10:45	10:59
10:14	10:16	10:20	10:35	10:39	10:47	10:59	11:13
10:27	10:29	10:33	10:49	10:53	11:02	11:14	11:27
10:39	10:41	10:45	11:03	11:07	11:16	11:29	11:43
10:53	10:55	10:59	11:17	11:21	11:30	11:43	11:57
11:07	11:09	11:13	11:31	11:35	11:44	11:57	12:11
11:21	11:23	11:27	11:45	11:49	11:58	12:11	12:25
11:35	11:37	11:41	11:59	12:03	12:12	12:25	12:39
11:49	11:51	11:55	12:13	12:17	12:25	12:38	12:50
12:03	12:05	12:09	12:27	12:31	12:39	12:52	1:04
12:17	12:19	12:23	12:41	12:45	12:53	1:06	1:18
12:31	12:33	12:37	12:55	12:59	1:07	1:20	1:32
12:45	12:47	12:51	1:09	1:13	1:21	1:34	1:46
12:59	1:01	1:05	1:23	1:27	1:35	1:48	2:00
1:13	1:15	1:19	1:37	1:41	1:49	2:02	2:14
1:27	1:29	1:33	1:51	1:55	2:03	2:16	2:28
1:41	1:43	1:47	2:05	2:09	2:17	2:30	2:42
1:55	1:57	2:01	2:19	2:23	2:31	2:44	2:56
2:09	2:11	2:15	2:33	2:37	2:45	2:58	3:10
2:22	2:24	2:28	2:46	2:51	3:00	3:13	3:27
2:36	2:38	2:42	3:00	3:05	3:14	3:27	3:41
2:50	2:52	2:56	3:14	3:19	3:28	3:41	3:55
3:04	3:06	3:10	3:28	3:33	3:42	3:55	4:09
3:21	3:23	3:27	3:43	3:47	3:56	4:09	4:22
3:35	3:37	3:41	3:57	4:01	4:10	4:23	4:36
3:49	3:51	3:55	4:11	4:15	4:24	4:37	4:50
4:03	4:05	4:09	4:25	4:29	4:38	4:51	5:04
4:17	4:19	4:23	4:39	4:43	4:52	5:05	5:18
4:31	4:33	4:37	4:53	4:57	5:06	5:19	5:32
4:46	4:48	4:52	5:07	5:11	5:19	5:31	5:44
5:00	5:02	5:06	5:21	5:25	5:33	5:45	5:58
5:16	5:18	5:22	5:37	5:41	5:49	6:01	6:14
5:36	5:38	5:42	5:57	6:01	6:09	6:21	6:34
6:01	6:03	6:07	6:22	6:26	6:34	6:46	6:59
6:31	6:33	6:37	6:52	6:56	7:04	7:16	7:29
7:02	7:04	7:08	7:22	7:26	7:34	7:45	7:57
7:32	7:34	7:38	7:52	7:56	8:04	8:15	8:27
8:02	8:04	8:08	8:22	8:26	8:34	8:45	8:55
8:33	8:35	8:39	8:53	8:56	9:03	9:13	9:23
9:03	9:05	9:09	9:23	9:26	9:33	9:42	9:52
10:03	10:05	10:09	10:23	10:26	10:33	10:42	10:52

* This stop is 400 ft north of Bolsa on Edwards for both East and West trips.
Esta parada esta a 400 pies al norte de Bolsa en Edwards para los viajes hacia el este y oeste.

Route 64

Huntington Beach to Tustin via Bolsa Ave / 1st St

SATURDAY: Westbound

TO: Westminster or Huntington Beach

Larwin Square	1st & Grand	1st & Ralitt	1st & Harbor	1st & Euclid	Bolsa & Beach	Bolsa & Victoria	Edwards & Bolsa*
5:15	5:23	5:32	5:39	5:43	5:53	5:58	6:03
5:40	5:48	5:57	6:04	6:08	6:18	6:23	6:28
5:56	6:07	6:19	6:26	6:30	6:42	6:47	6:52
6:18	6:29	6:41	6:48	6:52	7:04	7:09	7:14
6:40	6:51	7:03	7:10	7:14	7:26	7:31	7:36
7:02	7:13	7:25	7:32	7:36	7:48	7:53	7:58
7:24	7:35	7:47	7:54	7:58	8:10	8:15	8:20
7:45	7:57	8:09	8:16	8:21	8:37	8:42	8:48
8:07	8:19	8:31	8:38	8:43	8:59	9:04	9:10
8:29	8:41	8:53	9:00	9:05	9:21	9:26	9:32
8:49	9:01	9:13	9:20	9:25	9:41	9:46	9:52
9:07	9:20	9:32	9:40	9:45	10:02	10:08	10:14
9:25	9:38	9:50	9:58	10:03	10:20	10:26	10:32
9:39	9:52	10:04	10:12	10:17	10:34	10:40	10:46
9:53	10:06	10:18	10:26	10:31	10:48	10:54	11:00
10:07	10:20	10:32	10:40	10:45	11:02	11:08	11:14
10:21	10:34	10:46	10:54	10:59	11:16	11:22	11:28
10:35	10:47	11:00	11:08	11:12	11:28	11:34	11:39
10:49	11:01	11:14	11:22	11:26	11:42	11:48	11:53
11:03	11:15	11:28	11:36	11:40	11:56	12:02	12:07
11:17	11:29	11:42	11:50	11:54	12:10	12:16	12:21
11:29	11:42	11:55	12:04	12:08	12:25	12:30	12:36
11:43	11:56	12:09	12:18	12:22	12:39	12:44	12:50
11:57	12:10	12:23	12:32	12:36	12:53	12:58	1:04
12:12	12:25	12:38	12:46	12:50	1:05	1:10	1:15
12:26	12:39	12:52	1:00	1:04	1:19	1:24	1:29
12:40	12:53	1:06	1:14	1:18	1:33	1:38	1:43
12:54	1:07	1:20	1:28	1:32	1:47	1:52	1:57
1:08	1:21	1:34	1:42	1:46	2:01	2:06	2:11
1:22	1:35	1:48	1:56	2:00	2:15	2:20	2:25
1:36	1:49	2:02	2:10	2:14	2:29	2:34	2:39
1:50	2:03	2:16	2:24	2:28	2:43	2:48	2:53
2:04	2:17	2:30	2:38	2:42	2:57	3:02	3:07
2:18	2:31	2:44	2:52	2:56	3:11	3:16	3:21
2:32	2:45	2:58	3:06	3:10	3:25	3:30	3:35
2:46	2:59	3:12	3:20	3:24	3:39	3:44	3:49
3:00	3:13	3:26	3:34	3:38	3:53	3:58	4:03
3:15	3:28	3:41	3:48	3:52	4:06	4:10	4:16
3:29	3:42	3:55	4:02	4:06	4:20	4:24	4:30
3:43	3:56	4:09	4:16	4:20	4:34	4:38	4:44
3:57	4:10	4:23	4:30	4:34	4:48	4:52	4:58
4:11	4:24	4:37	4:44	4:48	5:02	5:06	5:12
4:25	4:38	4:51	4:58	5:02	5:16	5:20	5:26
4:39	4:52	5:05	5:12	5:16	5:30	5:34	5:40
4:54	5:06	5:18	5:26	5:30	5:42	5:47	5:52
5:08	5:20	5:32	5:40	5:44	5:56	6:01	6:06
5:22	5:34	5:46	5:54	5:58	6:10	6:15	6:20
5:39	5:51	6:02	6:10	6:14	6:26	6:31	6:36
5:56	6:08	6:19	6:27	6:31	6:43	6:48	6:53
6:16	6:28	6:39	6:47	6:51	7:03	7:08	7:13
6:36	6:48	6:59	7:07	7:11	7:23	7:28	7:33
6:56	7:08	7:19	7:27	7:31	7:43	7:48	7:53
7:21	7:33	7:44	7:52	7:56	8:08	8:13	8:18
7:53	8:04	8:15	8:22	8:26	8:37	8:41	8:46
8:23	8:34	8:45	8:52	8:56	9:07	9:11	9:16
8:53	9:04	9:15	9:22	9:26	9:37	9:41	9:46
9:58	10:07	10:16	10:22	10:25	10:34	10:37	10:40

SUNDAY and HOLIDAY: Eastbound

TO: Larwin Square

Edwards & Bolsa*	Bolsa & Victoria	Bolsa & Beach	1st & Euclid	1st & Harbor	1st & Ralitt	1st & Grand	Larwin Square
6:11	6:14	6:18	6:31	6:35	6:42	6:54	7:05
6:36	6:39	6:43	6:56	7:00	7:07	7:19	7:30
6:58	7:01	7:05	7:18	7:22	7:29	7:41	7:52
7:20	7:23	7:27	7:40	7:44	7:51	8:03	8:14
7:42	7:45	7:49	8:02	8:06	8:13	8:25	8:36
8:04	8:07	8:11	8:24	8:28	8:35	8:47	8:58
8:23	8:26	8:30	8:44	8:48	8:56	9:09	9:20
8:40	8:43	8:47	9:01	9:05	9:13	9:26	9:37
8:57	9:00	9:04	9:18	9:22	9:30	9:43	9:54
9:12	9:15	9:19	9:33	9:37	9:44	9:56	10:07
9:27	9:30	9:34	9:48	9:52	9:59	10:11	10:22
9:41	9:44	9:48	10:02	10:06	10:13	10:25	10:36
9:55	9:58	10:02	10:16	10:20	10:27	10:39	10:50
10:09	10:12	10:16	10:30	10:34	10:41	10:53	11:04
10:21	10:24	10:28	10:44	10:48	10:55	11:07	11:19
10:35	10:38	10:42	10:58	11:02	11:09	11:21	11:33
10:49	10:52	10:56	11:12	11:16	11:23	11:35	11:47
11:03	11:06	11:10	11:26	11:30	11:37	11:49	12:01
11:17	11:20	11:24	11:40	11:44	11:51	12:03	12:15
11:31	11:34	11:38	11:54	11:58	12:05	12:17	12:29
11:45	11:48	11:52	12:08	12:12	12:19	12:31	12:43
11:59	12:02	12:06	12:22	12:26	12:33	12:45	12:57
12:13	12:16	12:20	12:36	12:40	12:47	12:59	1:11
12:27	12:30	12:34	12:50	12:54	1:01	1:13	1:25
12:41	12:44	12:48	1:04	1:08	1:15	1:27	1:39
12:58	1:01	1:04	1:19	1:22	1:29	1:41	1:53
1:12	1:15	1:18	1:33	1:36	1:43	1:55	2:07
1:26	1:29	1:32	1:47	1:50	1:57	2:09	2:21
1:40	1:43	1:46	2:01	2:04	2:11	2:23	2:35
1:54	1:57	2:00	2:15	2:18	2:25	2:37	2:49
2:05	2:07	2:12	2:28	2:32	2:40	2:53	3:06
2:19	2:21	2:26	2:42	2:46	2:54	3:07	3:20
2:33	2:35	2:40	2:56	3:00	3:08	3:21	3:34
2:47	2:49	2:54	3:10	3:14	3:22	3:35	3:48
3:01	3:03	3:08	3:24	3:28	3:36	3:49	4:02
3:17	3:19	3:24	3:39	3:42	3:50	4:03	4:16
3:31	3:33	3:38	3:53	3:56	4:04	4:17	4:30
3:45	3:47	3:52	4:07	4:10	4:18	4:31	4:44
3:59	4:01	4:06	4:21	4:24	4:32	4:45	4:58
4:13	4:15	4:20	4:35	4:38	4:46	4:59	5:12
4:27	4:29	4:34	4:49	4:52	5:00	5:13	5:26
4:46	4:48	4:52	5:06	5:09	5:17	5:29	5:42
5:03	5:05	5:09	5:23	5:26	5:34	5:46	5:59
5:23	5:25	5:29	5:43	5:46	5:54	6:06	6:19
5:43	5:45	5:49	6:03	6:06	6:14	6:26	6:39
6:05	6:07	6:11	6:25	6:28	6:36	6:48	7:01
6:31	6:33	6:37	6:50	6:53	7:00	7:11	7:23
6:56	6:58	7:02	7:15	7:18	7:25	7:36	7:48
7:27	7:29	7:33	7:45	7:48	7:55	8:05	8:16
7:57	7:59	8:03	8:15	8:18	8:25	8:35	8:46
8:29	8:31	8:35	8:46	8:48	8:55	9:04	9:15
9:29	9:31	9:35	9:46	9:48	9:55	10:04	10:15

* This stop is 400 ft north of Bolsa on Edwards for both East and West trips.
Esta parada esta a 400 pies al norte de Bolsa en Edwards para los viajes hacia el este y oeste.

Huntington Beach to Tustin
via Bolsa Ave / 1st St

Route 64

SUNDAY and HOLIDAY: Westbound
TO: Westminster or Huntington Beach

Larwin Square	1st & Grand	1st & Haiti	1st & Harbor	1st & Euclid	Bolsa & Beach	Bolsa & Victoria	Edwards & Bolsa*
5:36	5:44	5:53	5:59	6:03	6:12	6:16	6:21
6:01	6:09	6:18	6:24	6:28	6:37	6:41	6:46
6:24	6:33	6:43	6:49	6:54	7:04	7:09	7:15
6:49	6:58	7:08	7:14	7:19	7:29	7:34	7:40
7:07	7:18	7:29	7:36	7:40	7:51	7:56	8:03
7:29	7:40	7:51	7:58	8:02	8:13	8:18	8:25
7:50	8:01	8:13	8:20	8:24	8:37	8:42	8:49
8:12	8:23	8:35	8:42	8:46	8:59	9:04	9:11
8:32	8:43	8:55	9:02	9:06	9:19	9:24	9:31
8:52	9:03	9:15	9:22	9:26	9:39	9:44	9:51
9:09	9:20	9:32	9:39	9:43	9:56	10:01	10:08
9:25	9:36	9:48	9:55	9:59	10:12	10:17	10:24
9:41	9:52	10:04	10:11	10:15	10:28	10:33	10:40
9:57	10:08	10:20	10:27	10:31	10:44	10:49	10:56
10:11	10:22	10:34	10:41	10:45	10:58	11:03	11:10
10:25	10:36	10:48	10:55	10:59	11:12	11:17	11:24
10:39	10:50	11:02	11:09	11:13	11:26	11:31	11:38
10:53	11:04	11:16	11:23	11:27	11:40	11:45	11:52
11:07	11:18	11:30	11:37	11:41	11:54	11:59	12:06
11:21	11:32	11:44	11:51	11:55	12:08	12:13	12:20
11:33	11:44	11:57	12:05	12:09	12:23	12:28	12:36
11:47	11:58	12:11	12:19	12:23	12:37	12:42	12:50
12:01	12:12	12:25	12:33	12:37	12:51	12:56	1:04
12:15	12:26	12:39	12:47	12:51	1:05	1:10	1:18
12:29	12:40	12:53	1:01	1:05	1:19	1:24	1:32
12:43	12:54	1:07	1:15	1:19	1:33	1:38	1:46
12:57	1:08	1:21	1:29	1:33	1:47	1:52	2:00
1:11	1:22	1:35	1:43	1:47	2:01	2:06	2:14
1:25	1:36	1:49	1:57	2:01	2:15	2:20	2:28
1:39	1:50	2:03	2:11	2:15	2:29	2:34	2:42
1:53	2:04	2:17	2:25	2:29	2:43	2:48	2:56
2:07	2:18	2:31	2:39	2:43	2:57	3:02	3:10
2:21	2:32	2:45	2:53	2:57	3:11	3:16	3:24
2:35	2:46	2:59	3:07	3:11	3:25	3:30	3:38
2:49	3:00	3:13	3:21	3:25	3:39	3:44	3:52
3:03	3:14	3:27	3:35	3:39	3:53	3:58	4:06
3:17	3:28	3:41	3:49	3:53	4:07	4:12	4:20
3:33	3:44	3:56	4:03	4:07	4:20	4:24	4:31
3:47	3:58	4:10	4:17	4:21	4:34	4:38	4:45
4:01	4:12	4:24	4:31	4:35	4:48	4:52	4:59
4:15	4:26	4:38	4:45	4:49	5:02	5:06	5:13
4:29	4:40	4:52	4:59	5:03	5:16	5:20	5:27
4:43	4:54	5:06	5:13	5:17	5:30	5:34	5:41
4:57	5:08	5:20	5:27	5:31	5:44	5:48	5:55
5:11	5:22	5:34	5:41	5:45	5:58	6:02	6:09
5:28	5:39	5:51	5:58	6:02	6:15	6:19	6:26
5:46	5:57	6:08	6:15	6:19	6:31	6:35	6:43
6:06	6:17	6:28	6:35	6:39	6:51	6:55	7:03
6:26	6:37	6:48	6:55	6:59	7:11	7:15	7:23
6:53	7:03	7:13	7:20	7:24	7:35	7:39	7:46
7:23	7:33	7:43	7:50	7:54	8:05	8:09	8:16
7:54	8:04	8:13	8:20	8:24	8:34	8:38	8:44
8:24	8:34	8:43	8:50	8:54	9:04	9:08	9:14
8:54	9:04	9:13	9:20	9:24	9:34	9:38	9:44
9:54	10:04	10:13	10:20	10:24	10:34	10:38	10:44

* This stop is 400 ft north of Bolsa on Edwards for both East and West trips.
Esta parada esta a 400 pies al norte de Bolsa en Edwards para los viajes hacia el este y oeste.

When's
your next
bus?
OCTAGO
knows.

¿Cuándo
llegará
el siguiente
autobús?
OCTAGO
sabe.



OCTAGO (628246)



bus (space) stop # (space) route #
(example: bus 2912 33)

bus (espacio) stop # (espacio) # de ruta
(por ejemplo: bus 2912 33)



The next three scheduled arrival
times at your stop.

Los próximos tres tiempos
programados que el autobús
llegará a su parada.



For more details,
visit www.octa.net/octago.
Para más información,
visite www.octa.net/octago.

Times provided are scheduled
and are not "real time".

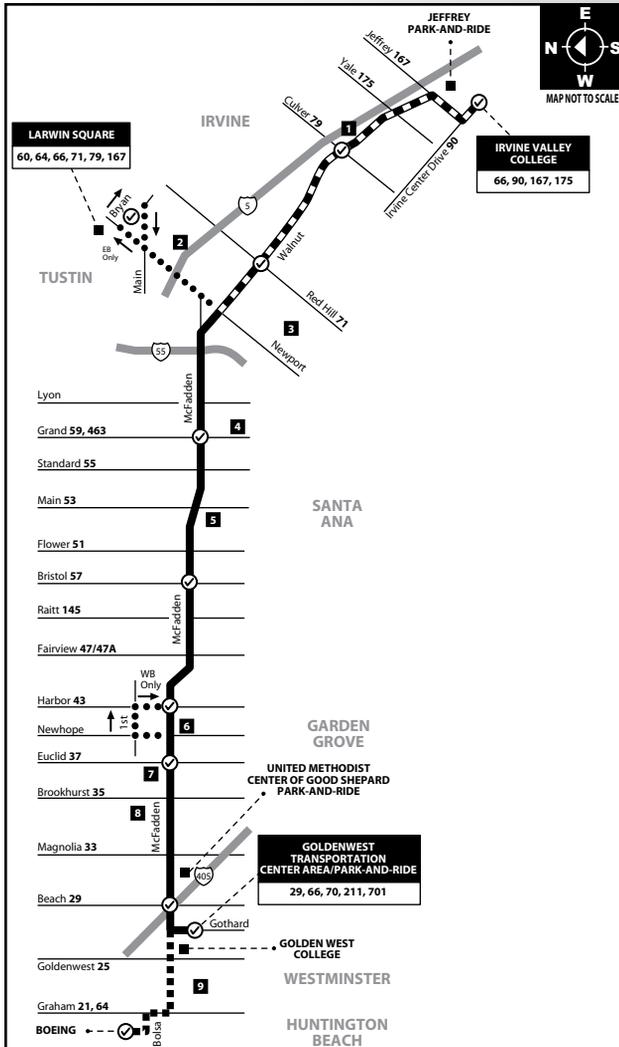
Los horarios proporcionados son
los que son programados y no son
en "tiempo real".

Msg & data rates may apply.
Tarifas de mensajería de texto
pueden aplicarse.



Route 66

Huntington Beach to Irvine
via McFadden Ave / Walnut Ave



MONDAY - FRIDAY: Eastbound TO: Tustin or Irvine Valley College

Boeing	Golden West Transportation Center	McFadden & Beach	McFadden & Euclid	McFadden & Harbor	McFadden & Bristol	McFadden & Grand	Newport & Bryan	Walnut & Red Hill	Walnut & Culver	Irvine Valley College
	4:11	4:15	4:22	4:25	4:31	4:41	4:49	4:56	5:06
	4:41	4:45	4:52	4:55	5:01	5:11	5:19	5:26	5:36
	4:51	4:55	5:03	5:07	5:15	5:25	5:34			
	5:03	5:07	5:15	5:19	5:27	5:37	5:47	5:55	6:05
				5:31	5:39	5:49	5:58			
	5:26	5:30	5:39	5:43	5:52	6:05	6:16			
	5:38	5:42	5:51	5:55	6:04	6:17	6:28	6:38	6:48
	6:02	6:06	6:15	6:19	6:28	6:41	6:52			
6:05	6:14	6:18	6:27	6:31	6:40	6:53	7:04	7:14	7:24
				6:38	6:46	6:59	7:10			
	6:33	6:37	6:49	6:55	7:07	7:21	7:35			
6:35	6:45	6:49	7:01	7:07	7:19	7:33	7:44	7:54	8:04
				7:16	7:28	7:42	7:56			
	7:09	7:13	7:25	7:31	7:43	7:57	8:11			
7:09	7:20	7:24	7:36	7:43	7:53	8:05	8:15	8:27	8:38
				7:55	8:05	8:17	8:27			
	7:44	7:48	8:00	8:07	8:17	8:29	8:39			
				8:19	8:29	8:41	8:51	9:03	9:14
7:57	8:08	8:12	8:24	8:31	8:41	8:53	9:03			
	8:20	8:24	8:36	8:43	8:53	9:05	9:15			
	8:35	8:39	8:50	8:55	9:05	9:17	9:29			
				9:10	9:20	9:32	9:44			
	9:05	9:09	9:20	9:25	9:35	9:47	9:57	10:05	10:16
	9:20	9:24	9:35	9:40	9:50	10:02	10:14			
	9:35	9:39	9:50	9:55	10:05	10:17	10:29			
				10:10	10:20	10:32	10:44			
	10:05	10:09	10:20	10:25	10:35	10:47	10:57	11:05	11:16
	10:20	10:24	10:35	10:40	10:50	11:02	11:14			
	10:35	10:39	10:50	10:55	11:05	11:17	11:29			
				11:10	11:20	11:32	11:44			
	11:05	11:09	11:20	11:25	11:35	11:47	11:57	12:05	12:16
	11:20	11:24	11:35	11:40	11:50	12:02	12:14			
	11:35	11:39	11:50	11:55	12:05	12:17	12:29			
				12:10	12:20	12:32	12:44			
12:05	12:09	12:20	12:25	12:35	12:47	12:57	1:05	1:16
12:20	12:24	12:35	12:40	12:50	1:02	1:14			

SERVICE TO / SERVICIO A

- Irvine**
- Irvine Valley College
 - Heritage Park and Library
- 1** - Irvine High School
- Jeffrey Park-and-Ride
- Tustin**
- Tustin Hospital and Medical Center
- 2** - Tustin High School
- 3** - A.G. Currie Middle School
- Santa Ana**
- McFadden Learning and Tech Center
- 4** - Century High School
- 5** - Julia C. Lathrop Intermediate School
- 6** - Stephan R. Fitz Intermediate School
- Garden Grove**
- Westminister**
- La Quinta High School
- 7** - Sarah McGarvin Intermediate School
- Huntington Beach**
- Goldenwest Transportation Center
 - Golden West College
- 8** - Marina High School
- Coastline College
 - Bolsa Chica Industrial Center
 - Boeing

Route 066/010612

Huntington Beach to Irvine
via McFadden Ave / Walnut Ave

Route 66

MONDAY - FRIDAY: Eastbound
TO: Tustin or Irvine Valley College (cont)

MONDAY - FRIDAY: Westbound
TO: Huntington Beach

Boeing	Golden West Transportation Center	McFadden & Beach	McFadden & Euclid	McFadden & Harbor	McFadden & Bristol	McFadden & Grand	Newport & Bryan	Walnut & Red Hill	Walnut & Culver	Irvine Valley College
	12:35	12:39	12:50	12:55	1:05	1:17	1:29			
				1:07	1:17	1:29	1:41			
	12:59	1:03	1:14	1:19	1:29	1:41	1:51	1:59	2:10
	1:11	1:15	1:26	1:31	1:41	1:53	2:05			
	1:23	1:27	1:38	1:43	1:53	2:05	2:17			
				1:55	2:05	2:17	2:27	2:35	2:46
	1:47	1:51	2:02	2:07	2:17	2:29	2:41			
	1:59	2:03	2:14	2:19	2:29	2:41	2:53			
	2:10	2:14	2:26	2:31	2:42	2:55	3:05	3:13	3:25
				2:43	2:54	3:07	3:20			
2:22	2:34	2:38	2:50	2:55	3:06	3:19	3:32			
	2:46	2:50	3:02	3:07	3:18	3:31	3:41	3:49	4:01
	2:58	3:02	3:14	3:19	3:30	3:43	3:56			
	3:10	3:14	3:26	3:31	3:42	3:55	4:08			
				3:43	3:54	4:07	4:17	4:25	4:37
3:22	3:34	3:38	3:50	3:55	4:06	4:19	4:32			
	3:46	3:50	4:02	4:07	4:18	4:31	4:44			
	3:58	4:02	4:14	4:19	4:30	4:43	4:53	5:01	5:13
	4:10	4:14	4:26	4:31	4:42	4:55	5:08			
				4:43	4:54	5:07	5:20			
4:22	4:34	4:38	4:50	4:55	5:06	5:19	5:29	5:37	5:49
	4:46	4:50	5:02	5:07	5:18	5:31	5:44			
	5:01	5:05	5:17	5:22	5:33	5:46	5:59			
				5:37	5:48	6:01	6:11	6:19	6:31
5:19	5:31	5:35	5:47	5:52	6:03	6:16	6:29			
	5:48	5:52	6:02	6:07	6:17	6:27	6:37			
				6:22	6:32	6:42	6:51	6:58	7:08
	6:18	6:22	6:32	6:37	6:47	6:57	7:07			
6:22	6:33	6:37	6:47	6:52	7:02	7:12	7:22			
	6:53	6:57	7:07	7:12	7:22	7:32	7:41	7:48	7:58
				7:32	7:42	7:52	8:02			
7:22	7:33	7:37	7:47	7:52	8:02	8:12	8:22			
	7:53	7:57	8:07	8:12	8:22	8:32	8:41	8:48	8:58
8:12	8:23	8:27	8:37	8:42	8:52	9:02	9:12			
	8:53	8:57	9:07	9:12	9:22	9:32	9:42			
	9:32	9:35	9:42	9:45	9:51	10:00	10:07	10:14	10:23
	10:32	10:35	10:42	10:45	10:51	11:00	11:07	11:14	11:23

Irvine Valley College	Walnut & Culver	Walnut & Red Hill	Newport & Bryan	McFadden & Grand	McFadden & Bristol	McFadden & Harbor	McFadden & Euclid	McFadden & Beach	Golden West Transportation Center	Boeing
			4:37	4:50	5:00	5:08	5:12	5:21	5:25	
			4:52	5:05	5:15	5:23	5:27	5:36	5:40	5:50
			5:04	5:17	5:27	5:35	5:39	5:48	5:52	
5:02	5:11	5:18	5:29	5:39	5:47	5:51	6:00	6:04	
			5:28	5:41	5:51	5:59	6:03	6:12	6:16	6:26
			5:40	5:53	6:03	6:19				
5:38	5:47	5:54	6:05	6:15	6:23	6:27	6:36	6:40	
			6:05	6:16	6:27	6:36	6:41	6:50	6:54	7:04
			6:17	6:28	6:39	6:57				
6:12	6:22	6:28	6:40	6:51	7:00	7:05	7:14	7:18	
			6:36	6:51	7:03	7:13	7:17	7:28	7:32	7:45
			6:48	7:03	7:15	7:34				
6:43	6:54	7:02	7:15	7:27	7:37	7:41	7:52	7:56	
			7:12	7:27	7:39	7:58				
			7:24	7:39	7:51	8:01	8:05	8:16	8:20	
7:19	7:30	7:38	7:51	8:03	8:13	8:17	8:28	8:32	
			7:50	8:04	8:15	8:32				
			8:02	8:16	8:27	8:36	8:41	8:51	8:55	
7:54	8:07	8:16	8:28	8:39	8:48	8:53	9:03	9:07	
			8:26	8:40	8:51	9:08				
			8:38	8:52	9:03	9:12	9:17	9:27	9:31	
8:33	8:46	8:55	9:07	9:18	9:27	9:32	9:42	9:46	
			9:08	9:22	9:33	9:50				
9:03	9:16	9:25	9:37	9:48	9:57	10:02	10:12	10:16	
			9:38	9:52	10:03	10:12	10:17	10:27	10:31	
			9:53	10:07	10:18	10:27	10:32	10:42	10:46	
			10:08	10:22	10:33	10:50				
10:03	10:16	10:25	10:37	10:48	10:57	11:02	11:12	11:16	
			10:37	10:51	11:03	11:12	11:17	11:28	11:32	
			10:52	11:06	11:18	11:27	11:32	11:43	11:47	
			11:07	11:21	11:33	11:51				
11:04	11:16	11:25	11:36	11:48	11:57	12:02	12:13	12:17	
			11:37	11:51	12:03	12:12	12:17	12:28	12:32	
			11:52	12:06	12:18	12:27	12:32	12:43	12:47	
			12:07	12:21	12:33	12:51				
12:04	12:16	12:25	12:36	12:48	12:57	1:02	1:13	1:17	
			12:34	12:48	1:00	1:09	1:14	1:25	1:29	

Route 66

Huntington Beach to Irvine via McFadden Ave / Walnut Ave

MONDAY - FRIDAY: Westbound TO: Huntington Beach (cont)

Irvine Valley College	Walnut & Culver	Walnut & Red Hill	Newport & Bryan	McFadden & Grand	McFadden & Bristol	McFadden & Harbor	McFadden & Euclid	McFadden & Beach	Golden West Transportation Center	Boeing
			12:46	1:00	1:12	1:30				
			12:58	1:12	1:24	1:33	1:38	1:49	1:53	2:04
			1:10	1:24	1:36	1:54				
1:04	1:16	1:25	1:36	1:48	2:06				
			1:34	1:48	2:00	2:09	2:14	2:25	2:29	
			1:46	2:00	2:12	2:21	2:26	2:37	2:41	
			1:58	2:12	2:24	2:33	2:38	2:49	2:53	3:04
			2:10	2:24	2:36	2:54				
1:59	2:11	2:20	2:35	2:48	2:59	3:04	3:14	3:18	
			2:32	2:47	3:00	3:11	3:16	3:26	3:30	
			2:44	2:59	3:12	3:23	3:28	3:38	3:42	
			2:56	3:11	3:24	3:35	3:40	3:50	3:54	4:07
			3:05	3:23	3:36	3:54				
3:02	3:15	3:24	3:35	3:48	3:59	4:04	4:14	4:18	
			3:29	3:47	4:00	4:11	4:16	4:26	4:30	
			3:41	3:59	4:12	4:23	4:28	4:38	4:42	
3:34	3:47	3:57	4:09	4:24	4:35	4:41	4:52	4:57	5:07
			4:03	4:21	4:36	4:54				
			4:17	4:33	4:48	4:59	5:05	5:16	5:21	
4:10	4:23	4:33	4:45	5:00	5:11	5:17	5:28	5:33	
			4:41	4:57	5:12	5:23	5:29	5:40	5:45	
			4:53	5:09	5:24	5:35	5:41	5:52	5:57	6:07
4:46	4:59	5:09	5:21	5:36	5:54				
			5:17	5:33	5:48	5:59	6:05	6:16	6:21	
5:13	5:26	5:36	5:48	6:03	6:21				
			5:47	6:03	6:18	6:29	6:35	6:46	6:51	7:01
5:43	5:56	6:06	6:18	6:33	6:51				
			6:25	6:36	6:48	6:56	7:01	7:12	7:16	
			6:40	6:51	7:03	7:11	7:16	7:27	7:31	
			6:55	7:06	7:18	7:26	7:31	7:39	7:43	7:53
6:50	7:03	7:12	7:21	7:33	7:49				
			7:30	7:41	7:53	8:01	8:06	8:14	8:18	
			7:50	8:01	8:13	8:21	8:26	8:34	8:38	
7:50	8:03	8:12	8:21	8:33	8:49				
			8:42	8:53	9:05	9:13	9:18	9:26	9:30	
9:22	9:32	9:38	9:47	9:55	10:01	10:05	10:12	10:16	
10:12	10:22	10:28	10:37	10:45	10:51	10:55	11:02	11:06	

SAT, SUN and HOLIDAY: Eastbound TO: Tustin or Irvine Valley College

Golden West Transportation Center	McFadden & Beach	McFadden & Euclid	McFadden & Harbor	McFadden & Bristol	McFadden & Grand	Bryan & Newport	Walnut & Red Hill	Walnut & Culver	Irvine Valley College
5:13	5:17	5:26	5:30	5:37	5:47	5:55	6:03	6:13
5:53	5:57	6:06	6:10	6:17	6:27	6:35	6:43	6:53
			6:40	6:47	6:57	7:05	7:13	7:23
6:53	6:57	7:06	7:10	7:17	7:27	7:35	7:43	7:53
			7:40	7:47	7:57	8:05	8:13	8:23
7:53	7:57	8:06	8:10	8:17	8:27	8:38			
			8:25	8:32	8:42	8:50	8:58	9:08
8:20	8:24	8:33	8:37	8:44	8:54	9:05			
			8:55	9:02	9:12	9:20	9:28	9:38
8:52	8:56	9:06	9:10	9:19	9:31	9:42			
			9:25	9:34	9:46	9:55	10:02	10:12
9:22	9:26	9:36	9:40	9:49	10:01	10:12			
			9:55	10:04	10:16	10:27			
9:51	9:55	10:05	10:09	10:18	10:30	10:41			
			10:23	10:32	10:44	10:53	11:00	11:10
10:19	10:23	10:33	10:37	10:46	10:58	11:09			
			10:51	11:00	11:12	11:23			
10:47	10:51	11:01	11:05	11:14	11:26	11:37			
			11:19	11:28	11:40	11:49	11:56	12:06
11:15	11:19	11:29	11:33	11:42	11:54	12:05			
			11:47	11:56	12:08	12:19			
11:43	11:47	11:57	12:01	12:10	12:22	12:33			
			12:15	12:24	12:36	12:45	12:52	1:02
12:11	12:15	12:25	12:29	12:38	12:50	1:01			
			12:43	12:52	1:04	1:15			
12:39	12:43	12:53	12:57	1:06	1:18	1:29			
			1:11	1:20	1:32	1:41	1:48	1:58

Huntington Beach to Irvine
via McFadden Ave / Walnut Ave

Route 66

SAT, SUN and HOLIDAY: Eastbound
TO: Tustin or Irvine Valley College (cont)

Goldenwest Transportation Center	McFadden & Beach	McFadden & Euclid	McFadden & Harbor	McFadden & Bristol	McFadden & Grand	Bryan & Newport	Walnut & Red Hill	Walnut & Culver	Irvine Valley College
1:07	1:11	1:21	1:25	1:34	1:46	1:57			
			1:39	1:48	2:00	2:11			
1:35	1:39	1:49	1:53	2:02	2:14	2:25			
			2:07	2:16	2:28	2:37	2:44	2:54
2:03	2:07	2:17	2:21	2:30	2:42	2:53			
			2:35	2:44	2:56	3:07			
2:31	2:35	2:45	2:49	2:58	3:10	3:21			
			3:03	3:12	3:24	3:33	3:40	3:50
2:59	3:03	3:13	3:17	3:26	3:38	3:49			
			3:31	3:40	3:52	4:03			
3:27	3:31	3:41	3:45	3:54	4:06	4:17			
			3:59	4:08	4:20	4:29	4:36	4:46
3:52	3:56	4:06	4:10	4:19	4:31	4:42			
			4:28	4:37	4:49	5:00			
4:25	4:29	4:39	4:43	4:52	5:04	5:15			
			4:58	5:07	5:19	5:28	5:35	5:45
4:55	4:59	5:09	5:13	5:22	5:34	5:45			
			5:28	5:37	5:49	6:00			
5:25	5:29	5:39	5:43	5:52	6:04	6:15			
			5:58	6:07	6:19	6:28	6:35	6:45
5:55	5:59	6:09	6:13	6:22	6:34	6:45			
6:25	6:29	6:39	6:43	6:52	7:04	7:13	7:20	7:30
			7:13	7:22	7:35	7:47			
7:27	7:31	7:39	7:43	7:52	8:05	8:17			
			8:16	8:25	8:38	8:48	8:57	9:07
8:39	8:43	8:51	8:55	9:04	9:17	9:29			
9:39	9:43	9:51	9:55	10:04	10:17	10:29			

SAT, SUN and HOLIDAY: Westbound
TO: Huntington Beach

Irvine Valley College	Walnut & Culver	Walnut & Red Hill	Bryan & Newport	McFadden & Grand	McFadden & Bristol	McFadden & Harbor	McFadden & Euclid	McFadden & Beach	Goldenwest Transportation Center
5:09	5:16	5:22	5:32	5:40	5:56			
			5:47	5:57	6:05	6:13	6:17	6:25	6:32
6:04	6:11	6:17	6:27	6:35	6:51			
			6:47	6:57	7:05	7:13	7:17	7:25	7:32
7:04	7:11	7:17	7:27	7:35	7:51			
			7:47	7:57	8:05	8:13	8:17	8:25	8:32
			8:02	8:12	8:20	8:36			
			8:14	8:25	8:35	8:45	8:50	8:59	9:06
8:14	8:24	8:30	8:40	8:50	9:08			
			8:47	8:58	9:08	9:18	9:23	9:32	9:39
			8:59	9:10	9:20	9:38			
			9:14	9:25	9:35	9:45	9:50	9:59	10:06
9:17	9:27	9:33	9:43	9:53	10:11			
			9:42	9:53	10:03	10:13	10:18	10:27	10:34
			9:56	10:07	10:17	10:35			
			10:10	10:21	10:31	10:41	10:46	10:55	11:02
10:09	10:19	10:25	10:35	10:45	11:03			
			10:38	10:49	10:59	11:09	11:14	11:23	11:30
			10:51	11:03	11:13	11:33			
			11:05	11:17	11:27	11:39	11:44	11:54	12:01
11:04	11:15	11:22	11:31	11:41	12:01			
			11:33	11:45	11:55	12:07	12:12	12:22	12:29
			11:47	11:59	12:09	12:29			
			12:01	12:13	12:23	12:35	12:40	12:50	12:57
			12:15	12:27	12:37	12:57			
12:14	12:25	12:32	12:41	12:51	1:03	1:08	1:18	1:25
			12:43	12:55	1:05	1:25			

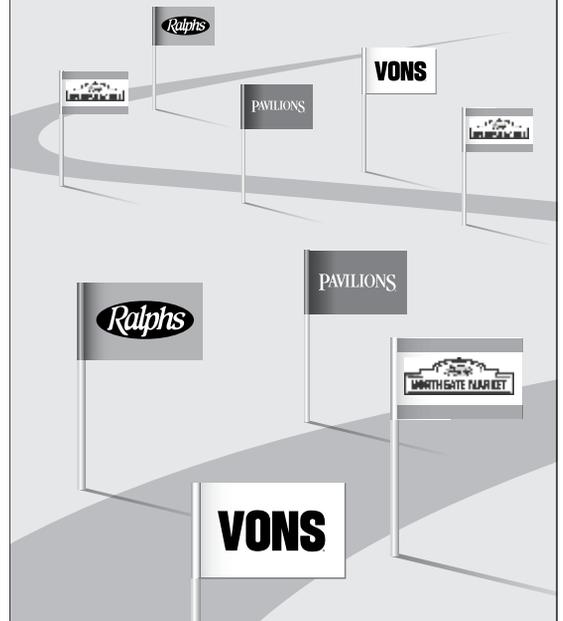
Route 66

Huntington Beach to Irvine
via McFadden Ave / Walnut Ave

SAT, SUN and HOLIDAY: Westbound
TO: Huntington Beach (cont)

Irvine Valley College	Walnut & Culver	Walnut & Red Hill	Bryan & Newport	McFadden & Grand	McFadden & Bristol	McFadden & Harbor	McFadden & Euclid	McFadden & Beach	Goldenwest Transportation Center
			12:57	1:09	1:19	1:31	1:36	1:46	1:53
			1:11	1:23	1:33	1:53			
1:10	1:21	1:28	1:37	1:47	1:59	2:04	2:14	2:21
			1:39	1:51	2:01	2:21			
			1:53	2:05	2:15	2:27	2:32	2:42	2:49
			2:07	2:19	2:29	2:49			
2:06	2:17	2:24	2:33	2:43	2:55	3:00	3:10	3:17
			2:35	2:47	2:57	3:17			
			2:49	3:01	3:11	3:23	3:28	3:37	3:44
			3:03	3:15	3:25	3:45			
3:03	3:14	3:21	3:30	3:40	3:52	3:57	4:06	4:13
			3:33	3:45	3:55	4:15			
			3:48	4:00	4:10	4:22	4:27	4:36	4:43
			4:03	4:15	4:25	4:45			
4:03	4:14	4:21	4:30	4:40	4:52	4:57	5:06	5:13
			4:33	4:45	4:55	5:15			
			4:51	5:03	5:13	5:25	5:30	5:39	5:46
4:54	5:04	5:11	5:19	5:29	5:47			
			5:24	5:36	5:46	5:56	6:01	6:10	6:17
			5:44	5:56	6:06	6:16			
6:01	6:11	6:18	6:26	6:36	6:46	6:51	7:00	7:07
			6:47	6:59	7:09	7:27			
7:05	7:15	7:22	7:30	7:40	7:50	7:55	8:04	8:11
			7:52	8:04	8:14	8:24	8:29	8:38	8:45
8:15	8:25	8:32	8:40	8:50	9:08			
			9:28	9:40	9:50	10:00	10:05	10:14	10:21

Wherever you get groceries you can buy your bus pass!



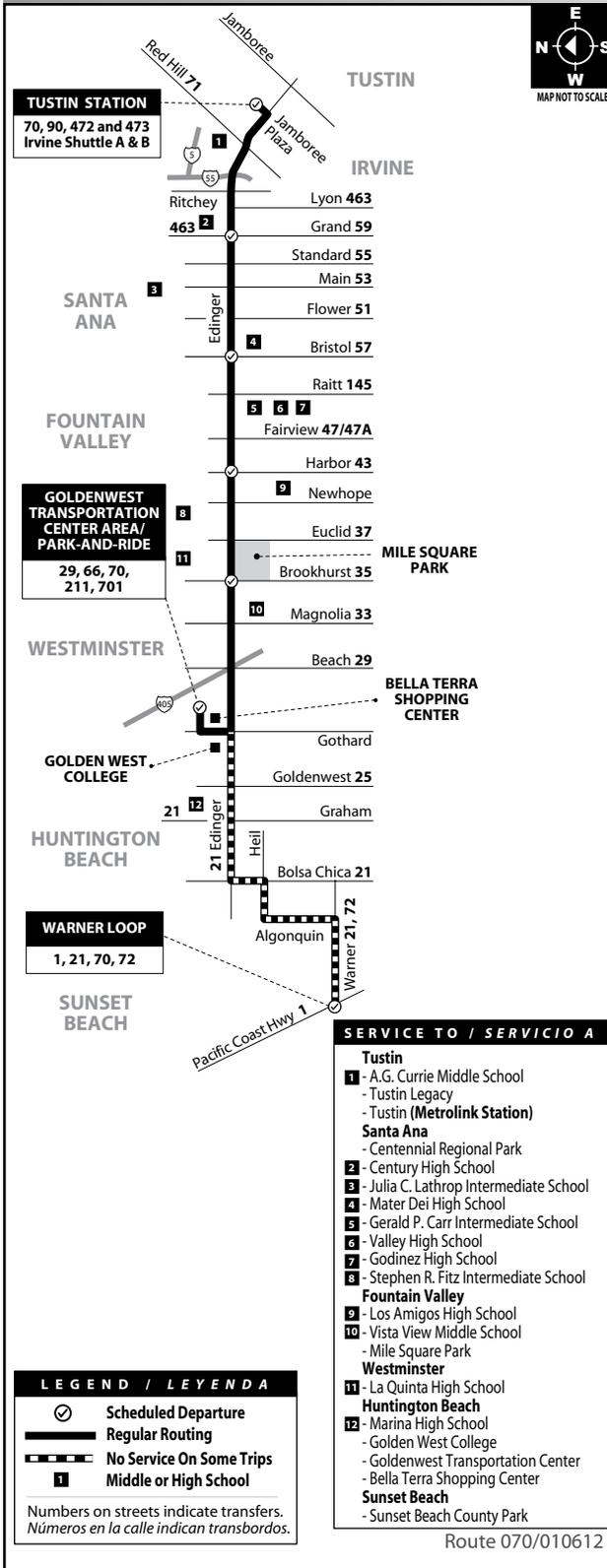
The math is quite simple. When you use a bus pass instead of paying cash you save money. And now you can pick one up wherever you buy groceries. Ralphs. Vons. Pavilions. Northgate Market. There are over 200+ locations. Surely there's one just around the corner from you!

For a list of locations, visit octa.net/buyapass



Sunset Beach to Tustin via Edinger Ave

Route 70



MONDAY - FRIDAY: Eastbound TO: Tustin

Warner & Pacific Coast Hwy	Goldenwest Transportation Center	Edinger & Brookhurst	Edinger & Harbor	Edinger & Bristol	Edinger & Grand	Tustin Metrolink Station
4:46	4:29	4:38	4:45	4:53	5:02	5:12
5:01	5:14	5:23	5:30	5:38	5:47	5:57
	5:29	5:38	5:45	5:53	6:02	6:12
5:18	5:35	5:47	5:55	6:05	6:15	6:27
	5:50	6:02	6:10	6:20	6:30	6:42
6:00	6:05	6:17	6:25	6:35	6:45	6:57
	6:20	6:32	6:40	6:50	7:00	7:12
	6:35	6:47	6:55	7:05	7:15	7:27
	6:50	7:02	7:10	7:20	7:30	7:42
6:45	7:05	7:17	7:25	7:35	7:45	7:57
	7:20	7:32	7:40	7:50	8:00	8:12
	7:35	7:49	7:56	8:05	8:15	8:27
	7:50	8:04	8:11	8:20	8:30	8:42
7:43	8:05	8:19	8:26	8:35	8:45	8:57
	8:20	8:34	8:41	8:50	9:00	9:12
8:27	8:49	9:03	9:10	9:19	9:29	9:41
	9:08	9:20	9:27	9:37	9:46	9:58
9:08	9:28	9:40	9:47	9:57	10:06	10:18
	9:48	10:00	10:07	10:17	10:26	10:38
	10:08	10:20	10:27	10:37	10:46	10:58
10:08	10:28	10:40	10:47	10:57	11:06	11:18
	10:48	11:00	11:07	11:17	11:26	11:38
	11:08	11:20	11:27	11:37	11:46	11:58
11:05	11:27	11:41	11:48	11:58	12:07	12:18
	11:47	12:01	12:08	12:18	12:27	12:38
	12:07	12:21	12:28	12:38	12:47	12:58
12:05	12:27	12:41	12:48	12:58	1:07	1:18
	12:47	1:01	1:08	1:18	1:27	1:38
	1:08	1:22	1:29	1:39	1:48	1:59
1:06	1:47	2:01	2:08	2:18	2:27	2:38
	2:07	2:21	2:28	2:38	2:47	2:58
2:00	2:22	2:36	2:43	2:53	3:02	3:13
	2:31	2:45	2:52	3:02	3:11	3:22
S			3:00	3:14	3:24	3:31
	2:22	2:43	2:57	3:05	3:16	3:27
	2:58	3:12	3:20	3:31	3:41	3:52
	3:13	3:27	3:35	3:46	3:56	4:07
3:07	3:28	3:42	3:50	4:01	4:11	4:22
	3:43	3:57	4:05	4:16	4:26	4:37
	3:58	4:12	4:20	4:31	4:41	4:52
3:52	4:13	4:30	4:36	4:46	4:56	5:07
	4:28	4:45	4:51	5:01	5:11	5:22
	4:43	5:00	5:06	5:16	5:26	5:37
4:37	4:58	5:15	5:21	5:31	5:41	5:52
	5:15	5:29	5:37	5:47	5:57	6:07
5:25	5:45	5:59	6:07	6:17	6:27	6:37
	6:15	6:29	6:37	6:47	6:57	7:07
6:35	6:51	7:03	7:11	7:20	7:28	7:37
	7:25	7:37	7:43	7:52	8:00	8:09
7:37	7:53	8:05	8:11	8:20	8:28	8:37
	8:23	8:35	8:41	8:50	8:58	9:07
8:47	9:01	9:11	9:16	9:22	9:29	9:37
9:26	9:40	9:50	9:55	10:01	10:08	10:16
	10:40	10:50	10:55	11:01	11:08	11:16

S = Operates on days Godinez High School is in session.

Route 70

Sunset Beach to Tustin
via Edinger Ave

MONDAY - FRIDAY: Westbound

TO: Huntington Beach or Sunset Beach

Tustin Metrolink Station	Edinger & Grand	Edinger & Bristol	Edinger & Harbor	Edinger & Brookhurst	Goldenwest Transportation Center	Warner & Pacific Coast Hwy
4:25	4:32	4:40	4:47	4:53	5:02	5:17
4:42	4:49	4:57	5:04	5:10	5:19	
4:57	5:04	5:12	5:19	5:25	5:34	5:49
5:12	5:19	5:27	5:34	5:40	5:49	
5:27	5:34	5:42	5:49	5:55	6:04	
5:42	5:49	5:57	6:04	6:10	6:19	6:34
5:57	6:05	6:16	6:24	6:31	6:42	
6:12	6:20	6:31	6:39	6:46	6:57	
6:27	6:35	6:46	6:54	7:01	7:12	7:31
S	6:45	6:56	7:04			
6:42	6:50	7:01	7:09	7:16	7:27	
6:57	7:05	7:18	7:29	7:35	7:46	
7:12	7:20	7:33	7:44	7:50	8:01	8:19
7:27	7:35	7:48	7:59	8:05	8:16	
7:42	7:50	8:03	8:14	8:20	8:31	
7:57	8:05	8:15	8:25	8:32	8:43	9:01
8:12	8:20	8:30	8:40	8:47	8:58	
8:36	8:44	8:54	9:04	9:11	9:22	
8:52	9:00	9:10	9:20	9:27	9:38	9:56
9:12	9:21	9:33	9:41	9:48	10:01	
9:32	9:41	9:53	10:01	10:08	10:21	
9:50	9:59	10:11	10:19	10:26	10:39	10:57
10:12	10:21	10:33	10:41	10:48	11:01	
10:32	10:41	10:53	11:01	11:08	11:21	
10:52	11:01	11:11	11:20	11:27	11:40	11:56
11:12	11:21	11:31	11:40	11:47	12:00	
11:32	11:41	11:51	12:00	12:07	12:20	
11:52	12:01	12:11	12:20	12:27	12:40	12:56
12:12	12:21	12:31	12:40	12:47	1:00	
12:32	12:41	12:51	1:00	1:07	1:20	
12:52	1:01	1:11	1:20	1:27	1:40	1:56
1:12	1:21	1:31	1:40	1:47	2:00	
1:34	1:43	1:53	2:02	2:09	2:22	
1:54	2:03	2:13	2:22	2:29	2:42	2:58
2:14	2:23	2:33	2:42	2:49	3:02	
2:34	2:44	2:56	3:06	3:14	3:27	3:48
2:54	3:04	3:16	3:26	3:34	3:47	
3:13	3:23	3:35	3:45	3:53	4:06	
3:31	3:41	3:53	4:03	4:11	4:24	4:45
3:40	3:50	4:02	4:12	4:20	4:33	
3:55	4:05	4:17	4:27	4:35	4:48	
4:10	4:20	4:32	4:42	4:50	5:03	5:24
4:25	4:35	4:47	4:57	5:05	5:18	
4:40	4:50	5:02	5:12	5:20	5:33	
4:55	5:05	5:17	5:27	5:35	5:48	
5:10	5:20	5:32	5:42	5:50	6:03	6:24
5:25	5:36	5:47	5:57	6:05	6:17	
5:40	5:51	6:02	6:12	6:20	6:32	
5:55	6:06	6:17	6:27	6:35	6:47	7:07
6:10	6:21	6:32	6:42	6:50	7:02	
6:25	6:36	6:47	6:57	7:05	7:17	
6:45	6:56	7:07	7:17	7:25	7:37	7:57
7:10	7:19	7:29	7:38	7:45	7:56	
7:35	7:44	7:54	8:03	8:10	8:21	
8:05	8:14	8:24	8:33	8:40	8:51	9:07
8:35	8:44	8:54	9:03	9:10	9:21	
9:15	9:24	9:34	9:43	9:50	10:01	10:17
9:55	10:02	10:09	10:16	10:22	10:30	
10:51	10:58	11:05	11:12	11:18	11:26	11:41

SATURDAY: Eastbound

TO: Tustin

Warner & Pacific Coast Hwy	Goldenwest Transportation Center	Edinger & Brookhurst	Edinger & Harbor	Edinger & Bristol	Edinger & Grand	Tustin Metrolink Station
	5:29	5:40	5:46	5:53	6:02	6:12
5:32	5:49	6:00	6:06	6:13	6:22	6:32
	6:09	6:20	6:26	6:33	6:42	6:52
6:12	6:29	6:40	6:46	6:53	7:02	7:12
	6:49	7:00	7:06	7:13	7:22	7:32
6:52	7:09	7:20	7:26	7:33	7:42	7:52
	7:29	7:40	7:46	7:53	8:02	8:12
7:32	7:49	8:00	8:06	8:13	8:22	8:32
	8:09	8:20	8:26	8:33	8:42	8:52
8:03	8:23	8:37	8:44	8:52	9:02	9:12
	8:43	9:03	9:17	9:24	9:32	9:42
8:43	9:03	9:17	9:24	9:32	9:42	9:52
	9:23	9:37	9:44	9:52	10:02	10:12
9:23	9:43	9:57	10:04	10:12	10:22	10:32
	10:03	10:17	10:24	10:32	10:42	10:52
10:03	10:23	10:37	10:44	10:52	11:02	11:12
	10:43	10:57	11:04	11:12	11:22	11:32
10:43	11:03	11:17	11:24	11:32	11:42	11:52
	11:23	11:37	11:44	11:52	12:02	12:12
11:23	11:43	11:57	12:04	12:12	12:22	12:32
	12:03	12:17	12:24	12:32	12:42	12:52
12:03	12:23	12:37	12:44	12:52	1:02	1:12
	12:43	1:03	1:17	1:24	1:32	1:42
12:43	1:03	1:17	1:24	1:32	1:42	1:52
	1:23	1:37	1:44	1:52	2:02	2:12
1:23	1:43	1:57	2:04	2:12	2:22	2:32
	2:03	2:17	2:24	2:32	2:42	2:52
2:03	2:23	2:37	2:44	2:52	3:02	3:12
	2:43	2:57	3:04	3:12	3:22	3:32
2:43	3:03	3:17	3:24	3:32	3:42	3:52
	3:23	3:37	3:44	3:52	4:02	4:12
3:23	3:43	3:57	4:04	4:12	4:22	4:32
	4:03	4:17	4:24	4:32	4:42	4:52
4:03	4:23	4:37	4:44	4:52	5:02	5:12
	4:43	4:57	5:04	5:12	5:22	5:32
4:50	5:08	5:21	5:27	5:34	5:43	5:53
	5:28	5:41	5:47	5:54	6:03	6:12
5:30	5:48	6:01	6:07	6:14	6:23	6:32
	6:08	6:21	6:27	6:34	6:43	6:52
6:10	6:28	6:41	6:47	6:54	7:03	7:12
	6:53	7:06	7:12	7:19	7:28	7:37
7:10	7:28	7:41	7:47	7:54	8:03	8:12
	7:58	8:11	8:17	8:24	8:33	8:42
8:09	8:27	8:40	8:46	8:53	9:02	9:11
	9:37	9:50	9:56	10:03	10:12	10:21

S = Operates on days Godinez High School is in session.

Sunset Beach to Tustin
via Edinger Ave

Route 70

SATURDAY: Westbound
TO: Huntington Beach or Sunset Beach

Tustin Metrolink Station	Edinger & Grand	Edinger & Bristol	Edinger & Harbor	Edinger & Brookhurst	Goldenwest Transportation Center	Warner & Pacific Coast Hwy
4:48	4:57	5:06	5:15	5:21	5:32	5:51
5:18	5:27	5:36	5:45	5:51	6:02	
5:48	5:57	6:06	6:15	6:21	6:32	6:51
6:23	6:32	6:41	6:50	6:56	7:07	
6:48	6:57	7:06	7:15	7:21	7:32	7:51
7:08	7:17	7:26	7:35	7:41	7:52	
7:28	7:37	7:46	7:55	8:01	8:12	8:31
7:48	7:57	8:07	8:17	8:24	8:36	
8:08	8:17	8:27	8:37	8:44	8:56	9:16
8:28	8:37	8:47	8:57	9:04	9:16	
8:48	8:57	9:07	9:17	9:24	9:36	9:56
9:08	9:17	9:27	9:37	9:44	9:56	
9:28	9:37	9:47	9:57	10:04	10:16	10:36
9:48	9:57	10:07	10:16	10:23	10:35	
10:08	10:17	10:27	10:36	10:43	10:55	11:15
10:28	10:37	10:47	10:56	11:03	11:15	
10:48	10:57	11:07	11:16	11:23	11:35	11:55
11:08	11:17	11:27	11:36	11:43	11:55	
11:28	11:37	11:47	11:56	12:03	12:15	12:35
11:48	11:57	12:07	12:16	12:23	12:35	
12:08	12:17	12:27	12:36	12:43	12:55	1:15
12:28	12:37	12:47	12:56	1:03	1:15	
12:48	12:57	1:07	1:16	1:23	1:35	1:55
1:08	1:17	1:27	1:36	1:43	1:55	
1:28	1:37	1:47	1:56	2:03	2:15	2:35
1:48	1:57	2:07	2:16	2:23	2:35	
2:08	2:17	2:27	2:36	2:43	2:55	3:15
2:28	2:37	2:47	2:56	3:03	3:15	
2:48	2:57	3:07	3:16	3:23	3:35	3:55
3:08	3:17	3:27	3:36	3:43	3:55	
3:28	3:37	3:47	3:56	4:03	4:15	4:35
3:48	3:56	4:04	4:12	4:19	4:30	
4:08	4:16	4:24	4:32	4:39	4:50	5:07
4:28	4:36	4:44	4:52	4:59	5:10	
4:48	4:56	5:04	5:12	5:19	5:30	5:47
5:08	5:16	5:24	5:32	5:39	5:50	
5:28	5:36	5:44	5:52	5:59	6:10	6:27
5:48	5:56	6:04	6:12	6:19	6:30	
6:08	6:16	6:24	6:32	6:39	6:50	7:07
6:28	6:36	6:44	6:52	6:59	7:10	
6:58	7:06	7:14	7:22	7:29	7:40	7:57
7:28	7:36	7:44	7:52	7:59	8:10	
7:58	8:06	8:14	8:22	8:29	8:40	8:57
8:28	8:36	8:44	8:52	8:59	9:10	
8:58	9:06	9:14	9:22	9:29	9:40	9:57
9:58	10:04	10:10	10:16	10:21	10:30	

SUNDAY and HOLIDAY: Eastbound
TO: Tustin

Warner & Pacific Coast Hwy	Goldenwest Transportation Center	Edinger & Brookhurst	Edinger & Harbor	Edinger & Bristol	Edinger & Grand	Tustin Metrolink Station
5:50	6:06	6:14	6:20	6:27	6:37	6:46
6:15	6:31	6:43	6:50	6:58	7:08	7:17
7:18	7:12	7:24	7:31	7:39	7:49	7:58
	7:34	7:46	7:53	8:01	8:11	8:20
	8:04	8:16	8:23	8:31	8:41	8:50
8:18	8:34	8:46	8:53	9:01	9:11	9:20
	9:04	9:16	9:23	9:31	9:41	9:50
9:27	9:43	9:55	10:02	10:10	10:20	10:29
	10:04	10:17	10:24	10:32	10:42	10:50
10:17	10:39	10:52	10:59	11:07	11:17	11:25
	11:04	11:17	11:24	11:32	11:42	11:50
11:17	11:39	11:52	11:59	12:07	12:17	12:25
	12:04	12:17	12:24	12:32	12:42	12:50
12:20	12:42	12:55	1:02	1:10	1:20	1:28
	1:04	1:17	1:24	1:32	1:42	1:50
1:21	1:43	1:56	2:03	2:11	2:21	2:29
	2:01	2:16	2:24	2:31	2:42	2:50
2:20	2:40	2:55	3:03	3:10	3:21	3:29
	3:01	3:16	3:24	3:31	3:42	3:50
3:20	3:40	3:55	4:03	4:10	4:21	4:29
	4:01	4:16	4:24	4:31	4:42	4:50
4:21	4:39	4:50	4:57	5:04	5:13	5:21
	5:09	5:20	5:27	5:34	5:43	5:50
5:21	5:39	5:50	5:57	6:04	6:13	6:20
	6:09	6:20	6:27	6:34	6:43	6:50
6:21	6:39	6:50	6:57	7:04	7:13	7:20
	7:09	7:20	7:27	7:34	7:43	7:50
7:29	7:47	7:58	8:05	8:12	8:21	8:28

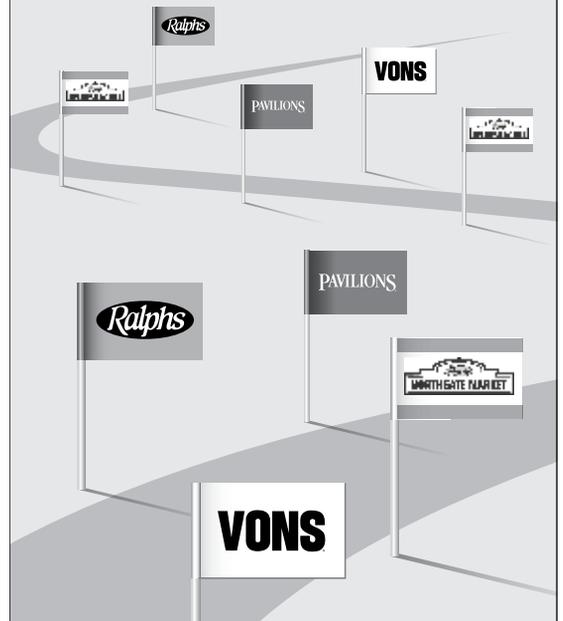
Route 70

Sunset Beach to Tustin
via Edinger Ave

SUNDAY and HOLIDAY: Westbound
TO: Huntington Beach or Sunset Beach

Tustin Metrolink Station	Edinger & Grand	Edinger & Bristol	Edinger & Harbor	Edinger & Brookhurst	Goldenwest Transportation Center	Warner & Pacific Coast Hwy
6:20	6:28	6:36	6:45	6:52	7:03	
7:05	7:13	7:21	7:30	7:37	7:48	8:08
7:35	7:43	7:51	8:00	8:07	8:18	
8:14	8:22	8:30	8:39	8:46	8:57	9:17
8:35	8:43	8:51	9:00	9:07	9:18	
9:05	9:13	9:21	9:30	9:37	9:48	10:08
9:35	9:43	9:51	10:00	10:07	10:18	
10:05	10:13	10:21	10:30	10:37	10:48	11:08
10:44	10:52	11:00	11:09	11:16	11:27	
11:05	11:13	11:21	11:31	11:38	11:49	12:11
11:40	11:48	11:56	12:06	12:13	12:24	
12:05	12:13	12:21	12:31	12:38	12:49	1:11
12:40	12:48	12:56	1:06	1:13	1:24	
1:05	1:13	1:21	1:31	1:38	1:49	2:11
1:43	1:51	1:59	2:09	2:16	2:27	
2:05	2:13	2:21	2:31	2:38	2:49	3:11
2:44	2:52	3:00	3:10	3:17	3:28	
3:05	3:13	3:21	3:31	3:38	3:49	4:11
3:44	3:52	4:00	4:10	4:17	4:28	
4:05	4:13	4:21	4:31	4:38	4:49	5:11
4:44	4:51	5:00	5:08	5:15	5:25	
5:05	5:12	5:21	5:29	5:36	5:46	6:03
5:35	5:42	5:51	5:59	6:06	6:16	
6:05	6:12	6:21	6:29	6:36	6:46	7:03
6:35	6:42	6:51	6:59	7:06	7:16	
7:05	7:12	7:21	7:29	7:36	7:46	8:03
7:35	7:42	7:51	7:59	8:06	8:16	
8:06	8:13	8:22	8:30	8:37	8:47	9:04
8:43	8:50	8:59	9:07	9:14	9:24	

Wherever you get groceries you can buy your bus pass!



The math is quite simple. When you use a bus pass instead of paying cash you save money. And now you can pick one up wherever you buy groceries. Ralphs. Vons. Pavilions. Northgate Market. There are over 200+ locations. Surely there's one just around the corner from you!

For a list of locations, visit octa.net/buyapass



Yorba Linda to Balboa via Tustin Ave / Red Hill Ave / Newport Blvd

Route 71



MONDAY - FRIDAY: Northbound TO: Yorba Linda

Ocean Front & Palm	Balboa & 23rd	Newport & 19th	Red Hill & Bristol	Red Hill & Edinger	1st & Newport	Tustin & 17th	Tustin & Chapman	The Village at Orange	Rose & Yorba Linda
					4:45	4:51	4:58	5:08	5:25
					5:45	5:51	5:58	6:08	6:25
5:35	5:43	5:56	6:07	6:21	6:30	6:40	6:50	7:03	7:24
6:15	6:22	6:37	6:47	7:03	7:15	7:25	7:34	7:46	8:04
7:00	7:07	7:22	7:32	7:48	8:00	8:10	8:19	8:31	8:49
7:45	7:52	8:07	8:17	8:33	8:45	8:55	9:04	9:16	9:34
8:30	8:37	8:52	9:02	9:18	9:30	9:40	9:49	10:01	10:19
9:15	9:22	9:37	9:47	10:03	10:15	10:25	10:34	10:46	11:04
10:00	10:08	10:23	10:32	10:48	11:00	11:12	11:22	11:35	11:54
10:45	10:53	11:08	11:17	11:33	11:45	11:57	12:07	12:20	12:39
11:30	11:38	11:53	12:02	12:18	12:30	12:42	12:52	1:05	1:24
12:15	12:23	12:38	12:47	1:03	1:15	1:27	1:37	1:50	2:09
12:57	1:05	1:22	1:32	1:48	2:00	2:11	2:21	2:36	2:55
1:42	1:50	2:07	2:17	2:33	2:45	2:56	3:06	3:21	3:40
2:27	2:35	2:52	3:02	3:18	3:30	3:41	3:51	4:06	4:25
3:03	3:12	3:29	3:39	4:01	4:15	4:26	4:38	4:52	5:14
3:53	4:02	4:19	4:28	4:47	5:00	5:11	5:21	5:36	5:55
4:38	4:47	5:04	5:13	5:32	5:45	5:56	6:06	6:21	6:40
5:24	5:32	5:51	6:01	6:18	6:30	6:39	6:48	6:59	7:16
6:09	6:17	6:36	6:46	7:03	7:15	7:24	7:33	7:44	8:01
6:57	7:05	7:22	7:32	7:47	8:00	8:10	8:18	8:29	8:47
7:42	7:50	8:07	8:17	8:32	8:45	8:55	9:03	9:14	9:32
8:31	8:39	8:55	9:05	9:19	9:30	9:38	9:45	9:54	10:09
9:41	9:49	10:05	10:15	10:29	10:40	10:48	10:55	11:04	11:19

MONDAY - FRIDAY: Southbound TO: Balboa

Rose & Yorba Linda	The Village at Orange	Tustin & Chapman	Tustin & 17th	Newport & 1st	Red Hill & Edinger	Bristol & Red Hill	Newport & 19th	Newport & 23rd	Ocean Front & Palm
				5:30	5:41	5:56	6:06	6:18	6:24
5:31	5:46	5:56	6:04	6:12	6:25	6:43	6:55	7:08	7:15
6:16	6:31	6:41	6:49	6:57	7:10	7:28	7:40	7:53	8:00
6:53	7:11	7:24	7:32	7:42	7:56	8:13	8:24	8:38	8:44
7:38	7:56	8:09	8:17	8:27	8:41	8:58	9:09	9:23	9:29
8:23	8:41	8:54	9:02	9:12	9:26	9:43	9:54	10:08	10:14
9:08	9:26	9:39	9:47	9:57	10:11	10:28	10:39	10:53	10:59
9:53	10:11	10:24	10:32	10:42	10:56	11:13	11:24	11:38	11:44
10:38	10:56	11:09	11:17	11:27	11:41	11:58	12:09	12:23	12:29
11:21	11:39	11:53	12:02	12:12	12:26	12:44	12:56	1:10	1:17
12:06	12:24	12:38	12:47	12:57	1:11	1:29	1:41	1:55	2:02
12:51	1:09	1:23	1:32	1:42	1:56	2:14	2:26	2:40	2:47
1:36	1:54	2:08	2:17	2:27	2:41	2:59	3:11	3:25	3:32
2:21	2:39	2:53	3:02	3:12	3:26	3:44	3:56	4:10	4:17
3:06	3:24	3:38	3:47	3:57	4:11	4:29	4:41	4:55	5:02
3:51	4:09	4:23	4:32	4:42	4:56	5:14	5:26	5:40	5:47
4:36	4:54	5:08	5:17	5:27	5:41	5:59	6:11	6:25	6:32
5:24	5:42	5:55	6:04	6:13	6:26	6:42	6:53	7:06	7:14
6:09	6:27	6:40	6:49	6:58	7:11	7:27	7:38	7:51	7:59
6:50	7:08	7:21	7:30	7:39	7:52	8:08	8:19	8:32	8:40
7:42	8:00	8:13	8:19	8:28	8:40	8:56	9:08	9:22	9:28
8:33	8:49	8:58	9:05	9:13	9:22	9:34	9:43	9:53	10:00
9:47	10:03	10:13	10:20	10:28	10:36	10:47	10:56	11:06	11:12

Route 71

Yorba Linda to Balboa

via Tustin Ave / Red Hill Ave / Newport Blvd

SATURDAY: Northbound TO: Yorba Linda

Ocean Front & Palm	Balboa & 23rd	Newport & 19th	Red Hill & Bristol	Red Hill & Edinger	1st & Newport	Tustin & 17th	Tustin & Chapman	The Village at Orange	Rose & Yorba Linda
					6:15	6:23	6:31	6:42	6:59
6:14	6:21	6:31	6:41	6:52	7:00	7:08	7:16	7:27	7:44
6:59	7:06	7:16	7:26	7:37	7:45	7:53	8:01	8:12	8:29
7:37	7:45	7:58	8:07	8:20	8:30	8:37	8:43	8:54	9:13
8:22	8:30	8:43	8:52	9:05	9:15	9:22	9:28	9:39	9:58
9:07	9:15	9:28	9:37	9:50	10:00	10:07	10:13	10:24	10:43
9:48	9:57	10:13	10:23	10:34	10:45	10:53	11:01	11:14	11:32
10:33	10:42	10:58	11:08	11:19	11:30	11:38	11:46	11:59	12:17
11:18	11:27	11:43	11:53	12:04	12:15	12:23	12:31	12:44	1:02
12:03	12:12	12:28	12:38	12:49	1:00	1:08	1:16	1:29	1:47
12:48	12:57	1:13	1:23	1:34	1:45	1:53	2:01	2:14	2:32
1:33	1:42	1:58	2:08	2:19	2:30	2:38	2:46	2:59	3:17
2:18	2:27	2:43	2:53	3:04	3:15	3:23	3:31	3:44	4:02
2:56	3:08	3:29	3:39	3:49	4:00	4:07	4:14	4:25	4:41
3:41	3:53	4:14	4:24	4:34	4:45	4:52	4:59	5:10	5:26
4:26	4:38	4:59	5:09	5:19	5:30	5:37	5:44	5:55	6:11
5:11	5:23	5:44	5:54	6:04	6:15	6:22	6:29	6:40	6:56
6:04	6:13	6:29	6:40	6:51	7:00	7:07	7:13	7:23	7:39
6:49	6:58	7:14	7:25	7:36	7:45	7:52	7:58	8:08	8:24
7:44	7:53	8:09	8:20	8:31	8:40	8:47	8:53	9:03	9:19

SATURDAY: Southbound TO: Balboa

Rose & Yorba Linda	The Village at Orange	Tustin & Chapman	Tustin & 17th	Newport & 1st	Red Hill & Edinger	Bristol & Red Hill	Newport & 19th	Newport & 23rd	Ocean Front & Palm
				6:25	6:34	6:47	6:58	7:10	7:17
6:33	6:46	6:55	7:02	7:10	7:19	7:32	7:43	7:55	8:02
7:18	7:31	7:40	7:47	7:55	8:04	8:17	8:28	8:40	8:47
8:03	8:16	8:25	8:32	8:40	8:49	9:02	9:13	9:25	9:32
8:48	9:01	9:10	9:17	9:25	9:34	9:47	9:58	10:10	10:17
9:27	9:42	9:54	10:02	10:10	10:21	10:36	10:49	11:09	11:13
10:12	10:27	10:39	10:47	10:55	11:06	11:20	11:32	11:48	11:58
10:57	11:12	11:24	11:32	11:40	11:51	12:05	12:17	12:33	12:43
11:42	11:57	12:09	12:17	12:25	12:36	12:50	1:02	1:18	1:28
12:27	12:42	12:54	1:02	1:10	1:21	1:35	1:47	2:03	2:13
1:12	1:27	1:39	1:47	1:55	2:06	2:20	2:32	2:48	2:58
1:57	2:12	2:24	2:32	2:40	2:51	3:05	3:17	3:33	3:43
2:42	2:57	3:09	3:17	3:25	3:36	3:50	4:02	4:18	4:28
3:29	3:42	3:55	4:02	4:10	4:20	4:32	4:42	4:55	5:03
4:14	4:27	4:40	4:47	4:55	5:05	5:17	5:27	5:40	5:48
4:59	5:12	5:25	5:32	5:40	5:50	6:02	6:12	6:25	6:33
5:44	5:57	6:10	6:17	6:25	6:35	6:47	6:57	7:08	7:18
6:29	6:42	6:55	7:02	7:10	7:20	7:30	7:38	7:48	8:03
7:14	7:27	7:40	7:47	7:55	8:05	8:17	8:27	8:40	8:48

SUNDAY and HOLIDAY: Northbound TO: Yorba Linda

Ocean Front & Palm	Balboa & 23rd	Newport & 19th	Red Hill & Bristol	Red Hill & Edinger	1st & Newport	Tustin & 17th	Tustin & Chapman	The Village at Orange	Rose & Yorba Linda
6:05	6:12	6:22	6:31	6:42	6:50	6:56	7:02	7:11	7:27
7:05	7:12	7:22	7:31	7:42	7:50	7:56	8:02	8:11	8:27
7:47	7:54	8:04	8:13	8:24	8:32	8:38	8:44	8:53	9:09
8:47	8:56	9:09	9:18	9:29	9:38	9:46	9:54	10:06	10:25
9:47	9:56	10:09	10:18	10:29	10:38	10:46	10:54	11:06	11:25
10:47	10:56	11:09	11:18	11:29	11:38	11:46	11:54	12:06	12:25
11:47	11:56	12:09	12:18	12:29	12:38	12:46	12:54	1:06	1:25
12:47	12:56	1:09	1:18	1:29	1:38	1:46	1:54	2:06	2:25
1:49	1:58	2:11	2:20	2:31	2:40	2:48	2:56	3:08	3:27
2:44	2:53	3:06	3:15	3:26	3:35	3:43	3:51	4:03	4:22
3:44	3:53	4:06	4:15	4:26	4:35	4:43	4:51	5:03	5:22
4:44	4:58	5:16	5:25	5:36	5:45	5:53	6:01	6:12	6:30
5:39	5:53	6:11	6:20	6:31	6:40	6:48	6:56	7:07	7:25
6:49	7:03	7:21	7:30	7:41	7:50	7:58	8:06	8:17	8:35

SUNDAY and HOLIDAY: Southbound TO: Balboa

Rose & Yorba Linda	The Village at Orange	Tustin & Chapman	Tustin & 17th	Newport & 1st	Red Hill & Edinger	Bristol & Red Hill	Newport & 19th	Newport & 23rd	Ocean Front & Palm
6:36	6:48	6:56	7:02	7:09	7:19	7:31	7:42	7:54	8:01
7:42	7:54	8:03	8:09	8:16	8:26	8:39	8:51	9:04	9:13
8:43	8:55	9:03	9:10	9:17	9:27	9:40	9:52	10:05	10:14
9:35	9:49	10:01	10:09	10:17	10:28	10:40	10:52	11:08	11:18
10:43	10:57	11:11	11:18	11:25	11:36	11:48	12:00	12:16	12:26
11:43	11:57	12:09	12:17	12:25	12:36	12:48	1:00	1:16	1:26
12:44	12:58	1:10	1:17	1:25	1:36	1:49	2:00	2:17	2:31
1:43	1:57	2:09	2:16	2:24	2:35	2:48	2:59	3:16	3:30
2:43	2:57	3:09	3:16	3:24	3:35	3:49	3:59	4:17	4:30
3:41	3:56	4:08	4:15	4:24	4:33	4:45	4:55	5:06	5:15
4:43	4:58	5:10	5:17	5:26	5:35	5:47	5:57	6:08	6:17
5:43	5:58	6:10	6:17	6:26	6:35	6:47	6:57	7:08	7:17
6:43	6:58	7:10	7:17	7:26	7:35	7:47	7:57	8:02	8:17
7:35	7:50	8:03	8:10	8:18	8:27	8:39	8:49	9:00	9:09

Sunset Beach to Tustin via Warner Ave

Route 72

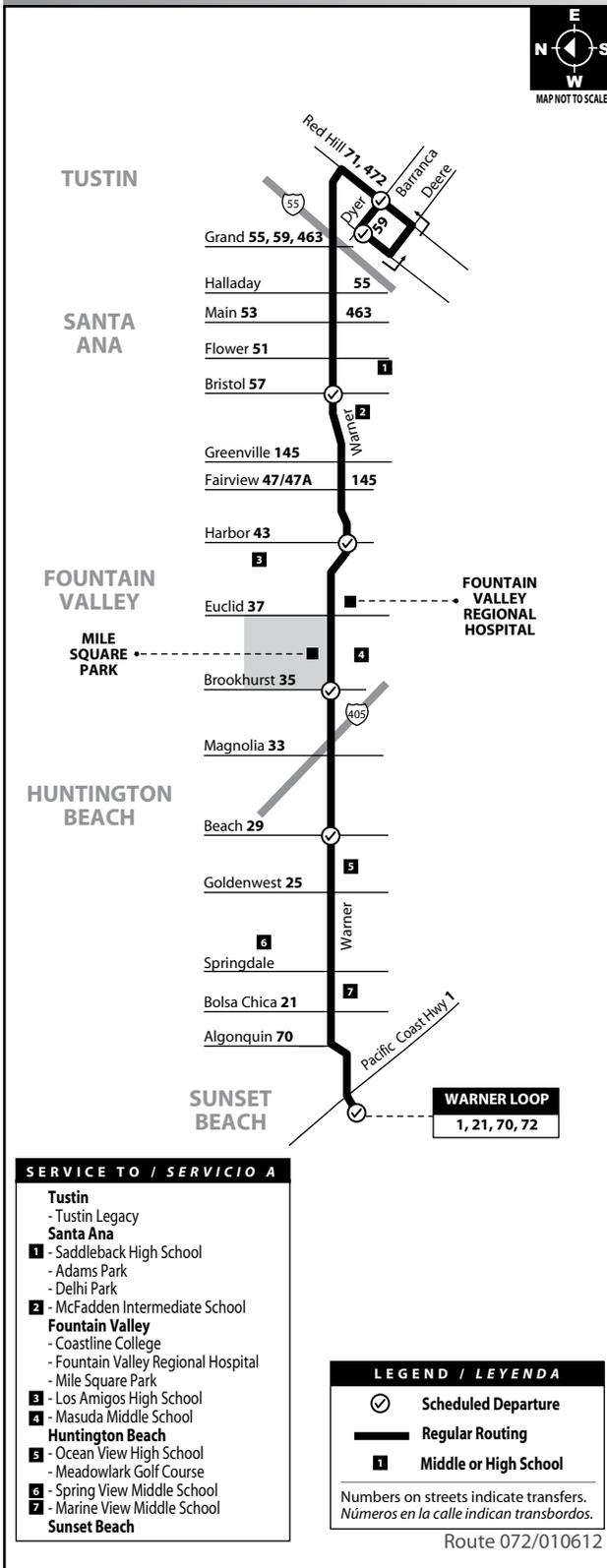


MONDAY - FRIDAY: Eastbound TO: Tustin

Warner & Pacific Coast Hwy	Warner & Beach	Warner & Brookhurst	Warner & Harbor	Warner & Bristol	Dyer & Red Hill	Pullman & Dyer
5:07	5:18	5:24	5:30	5:39	5:52	5:54
5:39	5:53	6:01	6:10	6:19	6:32	6:34
6:20	6:37	6:47	6:56	7:05	7:18	7:20
7:06	7:23	7:33	7:42	7:51	8:04	8:06
7:53	8:10	8:20	8:29	8:38	8:51	8:53
8:42	8:57	9:06	9:14	9:22	9:35	9:37
9:47	10:02	10:11	10:19	10:27	10:40	10:42
10:52	11:07	11:16	11:24	11:32	11:45	11:47
11:56	12:12	12:21	12:30	12:39	12:52	12:55
1:10	1:26	1:35	1:44	1:53	2:06	2:09
1:53	2:09	2:18	2:27	2:36	2:49	2:52
2:35	2:51	3:00	3:09	3:18	3:31	3:34
3:27	3:43	3:52	4:01	4:10	4:23	4:26
4:10	4:26	4:35	4:44	4:53	5:06	5:09
4:54	5:11	5:19	5:27	5:35	5:48	5:51
5:54	6:11	6:19	6:27	6:35	6:48	6:51
6:59	7:13	7:20	7:27	7:34	7:45	7:47
8:17	8:31	8:38	8:45	8:52	9:03	9:05

MONDAY - FRIDAY: Westbound TO: Sunset Beach

Pullman & Dyer	Red Hill & Barranca	Warner & Bristol	Warner & Harbor	Warner & Brookhurst	Warner & Beach	Warner & Pacific Coast Hwy
5:13	5:16	5:28	5:35	5:42	5:47	5:59
6:02	6:05	6:19	6:28	6:35	6:42	6:55
6:44	6:47	7:04	7:13	7:21	7:29	7:44
7:29	7:32	7:49	7:58	8:06	8:14	8:29
8:17	8:20	8:35	8:43	8:51	8:59	9:13
9:02	9:05	9:20	9:28	9:36	9:44	9:58
9:47	9:50	10:05	10:13	10:21	10:29	10:43
10:51	10:54	11:09	11:17	11:25	11:33	11:47
11:59	12:02	12:17	12:25	12:35	12:44	1:01
1:09	1:12	1:27	1:35	1:43	1:51	2:05
2:18	2:21	2:36	2:45	2:54	3:02	3:18
3:01	3:04	3:19	3:28	3:37	3:45	4:01
3:45	3:48	4:03	4:12	4:21	4:29	4:45
4:35	4:39	4:58	5:08	5:17	5:25	5:40
5:18	5:23	5:43	5:53	6:00	6:08	6:22
6:08	6:13	6:29	6:38	6:45	6:53	7:06
7:05	7:09	7:24	7:32	7:39	7:46	7:58
7:59	8:03	8:18	8:26	8:33	8:40	8:52



Route 72

Sunset Beach to Tustin via Warner Ave

SATURDAY: Eastbound TO: Tustin

Warner & Pacific Coast Hwy	Warner & Beach	Warner & Brookhurst	Warner & Harbor	Warner & Bristol	Dyer & Red Hill	Pullman & Dyer
6:51	7:05	7:13	7:20	7:26	7:36	7:39
7:51	8:05	8:13	8:20	8:26	8:37	8:38
8:51	9:05	9:13	9:20	9:26	9:37	9:38
9:56	10:10	10:19	10:25	10:32	10:42	10:43
10:56	11:10	11:19	11:25	11:32	11:42	11:43
12:05	12:20	12:29	12:35	12:42	12:54	12:55
1:09	1:25	1:34	1:40	1:48	1:59	2:00
2:14	2:30	2:39	2:45	2:53	3:04	3:05
3:14	3:30	3:39	3:45	3:53	4:04	4:05
4:21	4:35	4:44	4:50	4:58	5:07	5:10
5:21	5:35	5:44	5:50	5:58	6:07	6:10
6:21	6:35	6:43	6:50	6:58	7:08	7:09
7:21	7:35	7:43	7:50	7:58	8:08	8:09

SATURDAY: Westbound TO: Sunset Beach

Pullman & Dyer	Red Hill & Barranca	Warner & Bristol	Warner & Harbor	Warner & Brookhurst	Warner & Beach	Warner & Pacific Coast Hwy
6:51	6:55	7:06	7:14	7:20	7:25	7:40
7:51	7:55	8:06	8:14	8:20	8:25	8:40
8:53	8:56	9:08	9:15	9:20	9:27	9:41
9:53	9:56	10:08	10:15	10:20	10:27	10:41
10:58	11:01	11:15	11:22	11:28	11:36	11:49
12:01	12:04	12:18	12:25	12:31	12:39	12:52
1:08	1:11	1:25	1:32	1:38	1:46	1:59
2:11	2:16	2:29	2:36	2:43	2:50	3:03
3:16	3:21	3:34	3:41	3:48	3:55	4:08
4:17	4:20	4:33	4:40	4:47	4:52	5:07
5:21	5:23	5:35	5:43	5:50	5:56	6:10
6:21	6:23	6:35	6:43	6:50	6:56	7:10
7:21	7:23	7:35	7:43	7:50	7:56	8:10

SUNDAY and HOLIDAY: Eastbound TO: Tustin

Warner & Pacific Coast Hwy	Warner & Beach	Warner & Brookhurst	Warner & Harbor	Warner & Bristol	Dyer & Red Hill	Pullman & Dyer
8:10	8:24	8:32	8:38	8:44	8:54	8:57
9:10	9:24	9:32	9:38	9:44	9:54	9:57
10:10	10:24	10:32	10:38	10:44	10:54	10:57
11:10	11:24	11:32	11:38	11:44	11:55	11:58
12:08	12:23	12:32	12:38	12:45	12:56	12:59
1:08	1:23	1:32	1:38	1:45	1:56	1:59
2:08	2:23	2:32	2:38	2:45	2:56	2:59
3:08	3:23	3:32	3:38	3:45	3:56	3:59
4:08	4:23	4:32	4:38	4:45	4:55	4:58
5:10	5:24	5:32	5:38	5:45	5:55	5:58
6:10	6:24	6:32	6:38	6:45	6:55	6:58

SUNDAY and HOLIDAY: Westbound TO: Sunset Beach

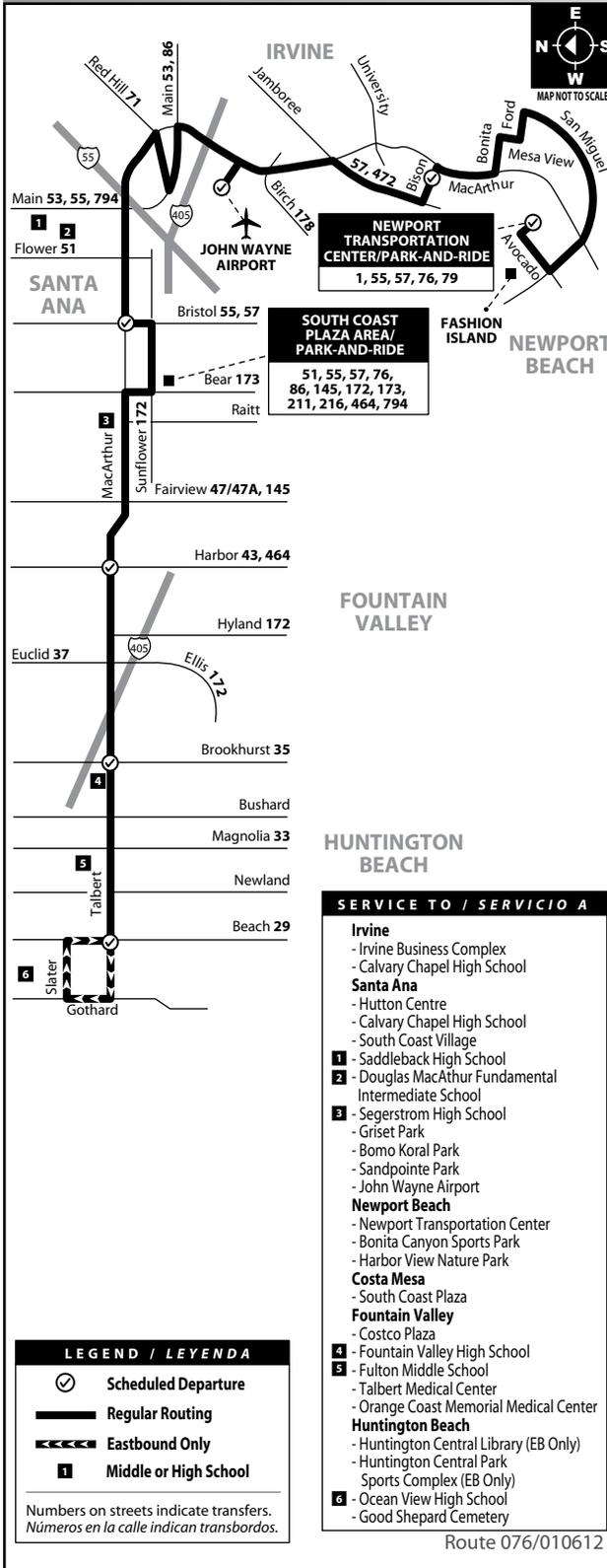
Pullman & Dyer	Red Hill & Barranca	Warner & Bristol	Warner & Harbor	Warner & Brookhurst	Warner & Beach	Warner & Pacific Coast Hwy
8:07	8:11	8:22	8:29	8:35	8:41	8:56
9:07	9:11	9:22	9:29	9:35	9:41	9:56
10:07	10:11	10:22	10:29	10:36	10:43	10:57
11:05	11:09	11:22	11:29	11:36	11:43	11:57
12:05	12:09	12:22	12:29	12:36	12:43	12:57
1:05	1:09	1:22	1:29	1:36	1:43	1:57
2:05	2:09	2:22	2:29	2:36	2:43	2:57
3:05	3:09	3:22	3:29	3:36	3:43	3:57
4:05	4:09	4:22	4:29	4:36	4:42	4:57
5:07	5:10	5:22	5:29	5:36	5:42	5:57
6:07	6:10	6:22	6:29	6:36	6:42	6:57

NOTE: No weekend service.

NOTA: No hay servicio los fines de semana.

Huntington Beach to Newport Beach via Talbert Ave / MacArthur Blvd

Route 76



MONDAY - FRIDAY: Eastbound TO: Newport Transportation Center

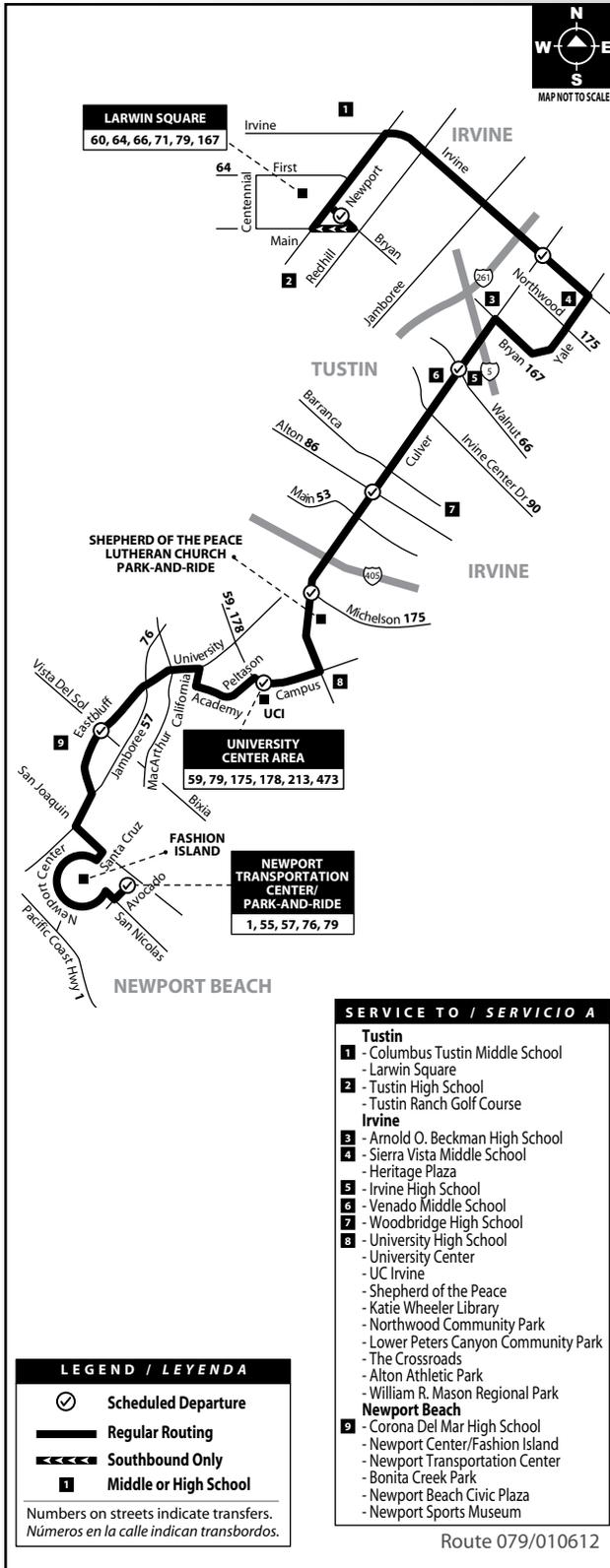
Talbert & Beach	Talbert & Brookhurst	MacArthur & Hyland	MacArthur & Harbor	MacArthur & Bristol	John Wayne Airport (Lower Level)	Bison & MacArthur	Newport Transportation Center
5:08	5:21	5:25	5:26	5:36	5:50	5:58	6:10
6:05	6:20	6:25	6:26	6:37	6:54	7:06	7:19
6:50	7:05	7:11	7:12	7:25	7:43	7:54	8:11
7:30	7:52	7:58	7:59	8:12	8:30	8:43	8:56
8:22	8:39	8:44	8:45	8:57	9:14	9:24	9:39
9:09	9:26	9:31	9:32	9:44	10:01	10:11	10:26
10:09	10:26	10:31	10:32	10:44	11:01	11:11	11:26
11:08	11:24	11:31	11:32	11:46	12:02	12:13	12:29
12:02	12:18	12:25	12:26	12:40	12:56	1:07	1:23
1:09	1:25	1:31	1:32	1:47	2:05	2:17	2:33
2:09	2:25	2:31	2:32	2:47	3:05	3:17	3:33
3:01	3:17	3:23	3:24	3:39	3:57	4:09	4:25
3:51	4:07	4:13	4:14	4:29	4:47	4:59	5:15
4:34	4:52	4:58	4:59	5:16	5:35	5:48	6:05
5:22	5:40	5:45	5:46	6:02	6:21	6:31	6:47
6:14	6:31	6:35	6:36	6:49	7:05	7:13	7:28
7:00	7:16	7:20	7:21	7:32	7:46	7:53	8:07
7:48	8:04	8:08	8:09	8:20	8:34	8:41	8:55
9:03	9:15	9:19	9:20	9:30	9:43	9:49	10:02
10:14	10:26	10:30	10:31	10:41	10:54	11:00	11:13

MONDAY - FRIDAY: Westbound TO: Huntington Beach

Newport Transportation Center	Bison & MacArthur	John Wayne Airport (Lower Level)	Bristol & MacArthur	MacArthur & Harbor	MacArthur & Hyland	Talbert & Brookhurst	Talbert & Beach
4:55	5:03	5:14	5:28	5:38	5:39	5:44	5:53
5:40	5:48	5:59	6:13	6:23	6:24	6:29	6:38
6:19	6:28	6:40	6:55	7:05	7:06	7:11	7:21
6:51	7:03	7:18	7:35	7:47	7:48	7:53	8:03
7:39	7:53	8:08	8:25	8:37	8:38	8:43	8:53
8:42	8:54	9:09	9:26	9:38	9:39	9:44	9:54
9:48	9:59	10:13	10:29	10:39	10:40	10:45	10:54
10:46	10:57	11:11	11:27	11:37	11:38	11:43	11:52
11:43	11:54	12:08	12:26	12:37	12:38	12:43	12:54
12:38	12:51	1:06	1:25	1:37	1:38	1:43	1:54
1:34	1:47	2:02	2:21	2:33	2:34	2:39	2:50
2:17	2:30	2:46	3:06	3:19	3:20	3:26	3:37
3:03	3:16	3:32	3:52	4:05	4:06	4:12	4:23
3:51	4:04	4:20	4:40	4:53	4:54	5:00	5:11
4:35	4:48	5:06	5:28	5:42	5:43	5:49	6:01
5:29	5:43	6:00	6:21	6:32	6:33	6:38	6:49
6:27	6:39	6:54	7:12	7:22	7:23	7:28	7:38
7:49	7:58	8:11	8:26	8:35	8:36	8:40	8:49
9:04	9:13	9:26	9:41	9:50	9:51	9:55	10:04

Route 79

Tustin to Newport Beach
via Irvine Blvd / Culver Dr / University Ave



MONDAY - FRIDAY: Northbound
TO: Tustin

Newport Transportation Center	Eastbluff & Bixia	University Center	Culver & Michelson	Culver & Alton	Culver & Walnut	Culver & Irvine	Newport & Bryan
6:00	6:07	6:14	6:20	6:23	6:28	6:37	6:48
6:35	6:44	6:53	7:00	7:05	7:12	7:22	7:32
6:58	7:08	7:17	7:26	7:31	7:40	7:51	8:03
7:30	7:44	7:53	8:02	8:07	8:14	8:26	8:38
8:00	8:10	8:20	8:29	8:34	8:42	8:52	9:03
8:25	8:35	8:45	8:54	8:59	9:07	9:17	9:28
9:00	9:10	9:20	9:29	9:34	9:42	9:52	10:03
9:45	9:55	10:05	10:14	10:20	10:29	10:41	10:52
10:30	10:40	10:50	10:59	11:05	11:14	11:26	11:37
11:15	11:25	11:35	11:44	11:50	11:59	12:11	12:22
12:00	12:10	12:22	12:32	12:38	12:47	12:59	1:15
12:45	12:56	1:06	1:16	1:23	1:33	1:46	2:02
1:30	1:41	1:51	2:01	2:08	2:18	2:31	2:47
2:15	2:26	2:36	2:46	2:53	3:03	3:16	3:32
2:58	3:08	3:16	3:28	3:35	3:45	3:58	4:14
3:30	3:40	3:48	4:00	4:07	4:17	4:30	4:46
3:55	4:06	4:17	4:28	4:35	4:46	4:59	5:14
4:24	4:35	4:46	4:57	5:04	5:15	5:28	5:43
5:04	5:15	5:26	5:37	5:44	5:55	6:08	6:23
5:40	5:51	6:02	6:13	6:20	6:31	6:44	6:59
6:30	6:40	6:48	6:56	7:01	7:09	7:19	7:30
7:08	7:18	7:26	7:34	7:39	7:47	7:57	8:08
8:15	8:25	8:33	8:41	8:46	8:54	9:04	9:15
9:14	9:24	9:32	9:38	9:43	9:48	9:57	10:07
10:20	10:30	10:38	10:44	10:49	10:54	11:03	11:13

Tustin to Newport Beach
via Irvine Blvd / Culver Dr / University Ave

Route 79

MONDAY - FRIDAY: Southbound
TO: Newport Transportation Center

Newport & Bryan	Culver & Irvine	Culver & Walnut	Culver & Alton	Culver & Michelson	University Center	Eastbluff & Vista Del Sol	Newport Transportation Center
5:06	5:14	5:21	5:25	5:28	5:33	5:41	5:49
5:36	5:47	5:55	5:59	6:03	6:09	6:18	6:26
5:59	6:10	6:18	6:22	6:26	6:32	6:41	6:49
6:21	6:32	6:40	6:44	6:48	6:54	7:03	7:11
6:44	6:57	7:07	7:14	7:19	7:28	7:39	7:51
7:00	7:13	7:23	7:30	7:35	7:44	7:55	8:07
7:35	7:51	8:02	8:11	8:17	8:26	8:36	8:46
7:57	8:13	8:24	8:33	8:39	8:48	8:58	9:08
8:12	8:28	8:39	8:48	8:54	9:03	9:13	9:23
8:57	9:13	9:24	9:33	9:39	9:48	9:58	10:08
9:41	9:57	10:07	10:15	10:21	10:30	10:39	10:50
10:26	10:42	10:52	11:00	11:06	11:15	11:24	11:35
11:11	11:27	11:37	11:45	11:51	12:00	12:09	12:20
11:56	12:12	12:22	12:30	12:36	12:45	12:54	1:05
12:41	12:57	1:07	1:15	1:21	1:30	1:39	1:50
1:26	1:42	1:52	2:00	2:06	2:15	2:24	2:35
1:58	2:14	2:24	2:32	2:38	2:47	2:56	3:07
2:25	2:41	2:51	2:59	3:05	3:14	3:23	3:34
2:58	3:14	3:24	3:32	3:38	3:47	3:56	4:07
3:42	3:58	4:08	4:17	4:22	4:32	4:42	4:54
4:23	4:37	4:48	4:56	5:01	5:10	5:21	5:31
5:12	5:26	5:37	5:45	5:50	5:59	6:10	6:20
5:52	6:06	6:17	6:25	6:30	6:39	6:50	7:00
7:07	7:21	7:29	7:35	7:39	7:48	7:57	8:06
8:14	8:27	8:34	8:38	8:42	8:49	8:57	9:05
9:22	9:34	9:42	9:47	9:50	9:57	10:05	10:14
10:17	10:29	10:37	10:42	10:45	10:52	11:00	11:09

SATURDAY, SUNDAY and HOLIDAY: Northbound
TO: Tustin

Newport Transportation Center	Eastbluff & Bixia	University Center	Culver & Michelson	Culver & Alton	Culver & Walnut	Culver & Irvine	Newport & Bryan
6:00	6:08	6:14	6:20	6:24	6:30	6:37	6:45
7:15	7:23	7:30	7:37	7:42	7:49	7:58	8:09
8:30	8:38	8:45	8:52	8:57	9:04	9:13	9:24
9:45	9:53	10:00	10:07	10:12	10:19	10:28	10:39
11:00	11:09	11:17	11:25	11:29	11:37	11:48	12:00
12:10	12:20	12:28	12:38	12:43	12:52	1:04	1:17
1:25	1:35	1:43	1:53	1:58	2:07	2:19	2:32
2:45	2:54	3:00	3:08	3:13	3:21	3:31	3:43
4:00	4:09	4:15	4:23	4:28	4:36	4:46	4:58
5:15	5:25	5:32	5:41	5:47	5:55	6:05	6:17
6:30	6:40	6:47	6:56	7:02	7:11	7:22	7:35
7:45	7:55	8:01	8:10	8:15	8:23	8:32	8:42

SATURDAY, SUNDAY and HOLIDAY: Southbound
TO: Newport Transportation Center

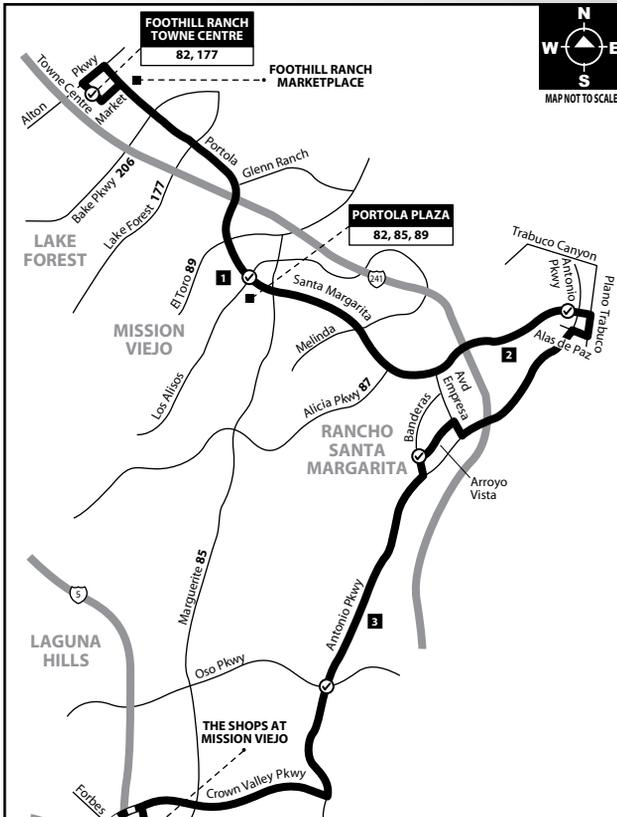
Newport & Bryan	Culver & Irvine	Culver & Walnut	Culver & Alton	Culver & Michelson	University Center	Eastbluff & Vista Del Sol	Newport Transportation Center
6:11	6:21	6:29	6:35	6:38	6:44	6:51	6:59
7:14	7:26	7:35	7:41	7:45	7:52	8:00	8:08
8:35	8:47	8:56	9:02	9:06	9:13	9:21	9:29
9:40	9:55	10:06	10:15	10:19	10:28	10:36	10:44
11:00	11:12	11:22	11:29	11:34	11:42	11:50	11:59
12:15	12:27	12:37	12:44	12:49	12:57	1:05	1:14
1:28	1:42	1:54	2:01	2:06	2:15	2:24	2:34
2:43	2:57	3:09	3:16	3:21	3:30	3:39	3:49
3:53	4:07	4:19	4:26	4:31	4:40	4:49	4:59
5:08	5:22	5:34	5:41	5:46	5:55	6:04	6:14
6:28	6:43	6:52	6:59	7:03	7:11	7:19	7:29
7:51	8:02	8:10	8:17	8:21	8:28	8:35	8:44

Route 82

Foothill Ranch to Laguna Niguel
via Portola Pkwy / Santa Margarita Pkwy /
Antonio Pkwy / Crown Valley Pkwy

NOTE: No Sunday service.

NOTA: No hay servicio los domingos.



**LAGUNA NIGUEL/
MISSION VIEJO
METROLINK STATION**
82, 490

**SADDEBACK
COLLEGE**
82, 85, 91, 191/191A

SERVICE TO / SERVICIO A

- Foothill Ranch**
- Foothill Ranch Marketplace and Towne Centre
- Saddleback Church Park-and-Ride
- Mission Viejo**
- The Shops at Mission Viejo
- Saddleback College
- Saddleback College Medical Center
- 1** - Trabuco Hills High School
- Portola Plaza
- Mission Viejo Church of Christ Park-and-Ride
- Pinecrest Park
- Melinda Park
- Mission Hospital Regional Medical Center
- Children's Hospital at Mission
- Rancho Santa Margarita**
- Rancho Santa Margarita Towne Centre and Marketplace
- City Hall and Civic Plaza
- Plaza Empresa
- 2** - Rancho Santa Margarita Intermediate School
- Plaza Antonio
- Brookhollow Business Park
- O'Neill Regional Park
- Tijeras Creek Park
- Arroyo Vista Park
- Los Flores**
3 - Los Flores Middle School
- Ladera Ranch**
- Ladera Ranch County Sports Park
- Laguna Niguel**
- Laguna Niguel/Mission Viejo Metrolink Station (**Metrolink**)

LEGEND / LEYENDA

- ⊙ Scheduled Departure
- Regular Routing
- Weekdays Selected Trips Only
- 1 Middle or High School

Numbers on streets indicate transfers.
Números en la calle indican transbordos.

Route 082/010612

MONDAY - FRIDAY: Eastbound
TO: Laguna Niguel

	Towne Centre & Alton	Santa Margarita & Los Alisos	Santa Margarita & Antonio	Antonio & Banderas	Antonio & Oso	Saddleback College	Laguna Niguel Metrolink Station	Saddleback College
	5:00	5:08	5:17	5:26	5:31	5:42	5:48	5:55
	6:13	6:22	6:32	6:43	6:49	7:01	7:07	7:15
	7:20	7:30	7:46	7:59	8:06	8:19	8:27	8:37
	8:23	8:32	8:46	8:56	9:02	9:13		
	9:29	9:38	9:52	10:02	10:08	10:19		
	10:29	10:38	10:52	11:02	11:08	11:19		
	11:32	11:41	11:55	12:05	12:11	12:22		
	12:32	12:43	12:57	1:07	1:12	1:25		
	1:36	1:47	2:01	2:11	2:16	2:29		
	2:42	2:52	3:08	3:20	3:26	3:41		
S		3:23	3:43	4:00				
	3:46	3:58	4:13	4:26	4:33	4:48		
	4:37	4:47	5:03	5:14	5:20	5:34		
	5:37	5:47	6:03	6:14	6:20	6:34		
	6:36	6:46	6:59	7:10	7:15	7:28		
	7:30	7:39	7:51	8:01	8:06	8:17		

S = Operates on days Trabuco Hills High School is in session

NOTE: No Sunday service.

NOTA: No hay servicio los domingos.

Foothill Ranch to Laguna Niguel
via Portola Pkwy / Santa Margarita Pkwy / Antonio Pkwy / Crown Valley Pkwy

Route 82

MONDAY - FRIDAY: Westbound
TO: Foothill Ranch

Saddleback College	Laguna Niguel Metrolink Station	Saddleback College	Antonio & Oso	Banderas & Antonio	Santa Margarita & Antonio	Santa Margarita & Los Allisos	Towne Centre & Alton
		5:16	5:27	5:33	5:46	5:58	6:08
		6:00	6:12	6:18	6:31	6:47	6:55
		6:54	7:07	7:15	7:31	7:45	7:55
		8:10	8:23	8:29	8:41	8:52	8:59
		9:18	9:33	9:38	9:49	10:01	10:11
		10:24	10:39	10:44	10:55	11:07	11:17
		11:24	11:39	11:44	11:55	12:07	12:17
		12:28	12:43	12:48	12:59	1:11	1:21
		1:30	1:44	1:50	2:02	2:16	2:27
		2:34	2:48	2:54	3:06	3:20	3:31
		3:25	3:40	3:46	3:59	4:13	4:25
3:58	4:06	4:15	4:30	4:35	4:49	5:02	5:14
5:08	5:16	5:25	5:40	5:46	5:59	6:10	6:21
6:10	6:18	6:26	6:41	6:47	6:59	7:09	7:18

SATURDAY: Eastbound
TO: Mission Viejo

Towne Centre & Alton	Santa Margarita & Los Allisos	Santa Margarita & Antonio	Antonio & Banderas	Antonio & Oso	Saddleback College
7:00	7:08	7:19	7:28	7:35	7:46
8:34	8:42	8:53	9:02	9:09	9:20
10:14	10:22	10:33	10:42	10:49	11:00
11:57	12:06	12:19	12:29	12:35	12:47
1:37	1:46	1:59	2:09	2:15	2:27
3:16	3:26	3:37	3:47	3:53	4:05
4:56	5:06	5:17	5:27	5:33	5:45

SATURDAY: Westbound
TO: Foothill Ranch

Saddleback College	Antonio & Oso	Banderas & Antonio	Santa Margarita & Antonio	Santa Margarita & Los Allisos	Towne Centre & Alton
8:02	8:13	8:20	8:31	8:42	8:50
9:42	9:55	10:01	10:13	10:26	10:34
11:22	11:35	11:41	11:53	12:06	12:14
1:02	1:15	1:21	1:33	1:46	1:54
2:42	2:55	3:01	3:13	3:26	3:34
4:22	4:35	4:41	4:53	5:06	5:14
6:02	6:15	6:20	6:31	6:40	6:46

NOTE:

During weekday morning hours there are no direct westbound route 82 buses serving the Laguna Niguel Metrolink Station. Passengers who arrive at the station, and are travelling west to locations in Rancho Santa Margarita and Mission Viejo, should board the eastbound route 82 buses bound for Saddleback College. When these buses depart Saddleback College, they become westbound route 82 buses travelling to Towne Centre and Alton in the Foothill Ranch area. Service is being operated in a one way loop style at this time of day.

Anaheim to Laguna Hills via 5 Fwy / Main St

Route 83

SATURDAY: Northbound TO: Anaheim Resort

Laguna Hills Transportation Center	Santa Ana & Santiago (*F)	The Depot at Santa Ana	Flower & 6th	Katella & Harbor (F)	Manchester & Harbor (F)
		5:54	6:05	6:25	6:44
		6:34	6:44	7:09	7:29
7:00	7:19	7:28	7:53	8:13
7:30	7:49	7:58	8:23	8:43
8:00	8:19	8:28	8:53	9:13
8:30	8:49	8:58	9:23	9:43
9:00	9:19	9:28	9:53	10:13
9:30	9:49	9:58	10:23	10:43
10:00	10:19	10:28	10:53	11:13
10:30	10:52	11:01	11:25	11:46
11:00	11:22	11:31	11:55	12:16
11:30	11:52	12:01	12:25	12:46
12:00	12:22	12:31	12:55	1:16
12:30	12:52	1:01	1:25	1:46
1:00	1:22	1:31	1:55	2:16
1:30	1:52	2:01	2:25	2:46
2:00	2:22	2:31	2:55	3:16
2:30	2:52	3:01	3:25	3:46
3:00	3:22	3:31	3:55	4:16
3:30	3:52	4:01	4:25	4:46
4:00	4:22	4:31	4:54	5:14
4:30	4:52	5:01	5:24	5:44
5:00	5:22	5:31	5:54	6:14
5:30	5:52	6:01	6:24	6:44
6:00	6:22	6:31	6:54	7:14
7:00	7:18	7:26	7:48	8:06
8:00	8:18	8:26	8:48	9:05
9:00	9:18	9:26	9:48	10:05
9:50	10:08	10:15	10:34	10:55
10:50	11:08	11:15	11:34	11:55

SATURDAY: Southbound TO: Laguna Hills Transportation Center

Manchester & Harbor	Katella & Harbor	Flower & 6th	Santa Ana & Santiago	The Depot at Santa Ana	Laguna Hills Transportation Center
		5:39	5:46	6:14
		5:59	6:06	6:34
		6:19	6:26	6:54
		6:39	6:46	7:14
		6:59	7:06	7:34
6:57	7:01	7:19	7:26	7:54
7:27	7:31	7:50	7:57	8:19
7:57	8:01	8:20	8:27	8:49
8:27	8:31	8:50	8:57	9:19
8:57	9:01	9:20	9:27	9:49
9:27	9:31	9:50	9:57	10:19
9:57	10:01	10:20	10:27	10:49
10:27	10:31	10:50	10:57	11:19
10:57	11:01	11:20	11:27	11:49
11:27	11:31	11:50	11:57	12:19
11:57	12:01	12:20	12:27	12:49
12:27	12:31	12:50	12:57	1:19
12:57	1:01	1:20	1:27	1:49
1:27	1:31	1:50	1:57	2:19
1:57	2:01	2:20	2:27	2:49
2:27	2:31	2:50	2:57	3:19
2:57	3:01	3:20	3:27	3:49
3:27	3:31	3:50	3:57	4:19
3:57	4:01	4:20	4:27	4:49
4:27	4:31	4:50	4:57	5:19
4:57	5:01	5:20	5:27	5:49
5:27	5:31	5:50	5:57	6:19
5:57	6:01	6:20	6:27	6:49
6:27	6:31	6:50	6:57	7:19
7:27	7:31	7:50	7:57	8:19
8:27	8:31	8:49	8:54	9:22
9:27	9:31	9:49	9:54	10:22
10:27	10:31	10:49	10:56	

SUN and HOLIDAY: Northbound TO: Santa Ana or Anaheim Resort

Laguna Hills Transportation Center	Santa Ana & Santiago (*F)	The Depot at Santa Ana	Flower & 6th	Katella & Harbor (F)	Manchester & Harbor (F)
		5:30	5:39	6:01	6:19
		7:30	7:40	8:02	8:20
8:00	8:20	8:27	8:49	9:07
9:00	9:20	9:27	9:49	10:07
9:45	10:06	10:14	10:37	10:57
10:30	10:51	10:59	11:22	11:42
11:15	11:36	11:44	12:07	12:27
12:00	12:21	12:29	12:52	1:12
12:45	1:06	1:14	1:37	1:57
1:30	1:51	1:59	2:22	2:42
2:15	2:36	2:44	3:07	3:27
3:00	3:21	3:29	3:52	4:12
3:45	4:06	4:14	4:37	4:57
4:30	4:51	5:00	5:23	5:43
5:06	5:27	5:36	5:59	6:19
6:00	6:22	6:31	6:54	7:14
7:00	7:18	7:26	7:48	8:05
8:00	8:18	8:26	8:48	9:05
9:00	9:18	9:26	9:48	10:05
9:50	10:08	10:15	10:34	10:55

SUN and HOLIDAY: Southbound TO: Laguna Hills Transportation Center

Manchester & Harbor	Katella & Harbor	Flower & 6th	Santa Ana & Santiago	Laguna Hills Transportation Center
6:53	6:57	7:15	7:24	7:53
7:53	7:57	8:15	8:24	8:53
8:55	8:59	9:17	9:26	9:55
9:40	9:46	10:04	10:12	10:40
10:25	10:31	10:49	10:57	11:25
11:10	11:16	11:34	11:42	12:10
11:55	12:01	12:19	12:27	12:55
12:40	12:46	1:04	1:12	1:40
1:25	1:31	1:49	1:57	2:25
2:10	2:16	2:34	2:42	3:10
2:55	3:01	3:19	3:27	3:55
3:40	3:47	4:06	4:15	4:43
4:25	4:32	4:51	5:00	5:28
5:10	5:17	5:36	5:45	6:13
5:57	6:04	6:23	6:32	7:00
6:30	6:37	6:56	7:05	7:33
7:27	7:31	7:50	7:57	8:19
8:27	8:31	8:49	8:54	9:22
9:27	9:31	9:49	9:54	10:22

F = Times are approximate

Los horas son aproximadas

* = Trips terminating at Flower & 6th may pass this location earlier than shown

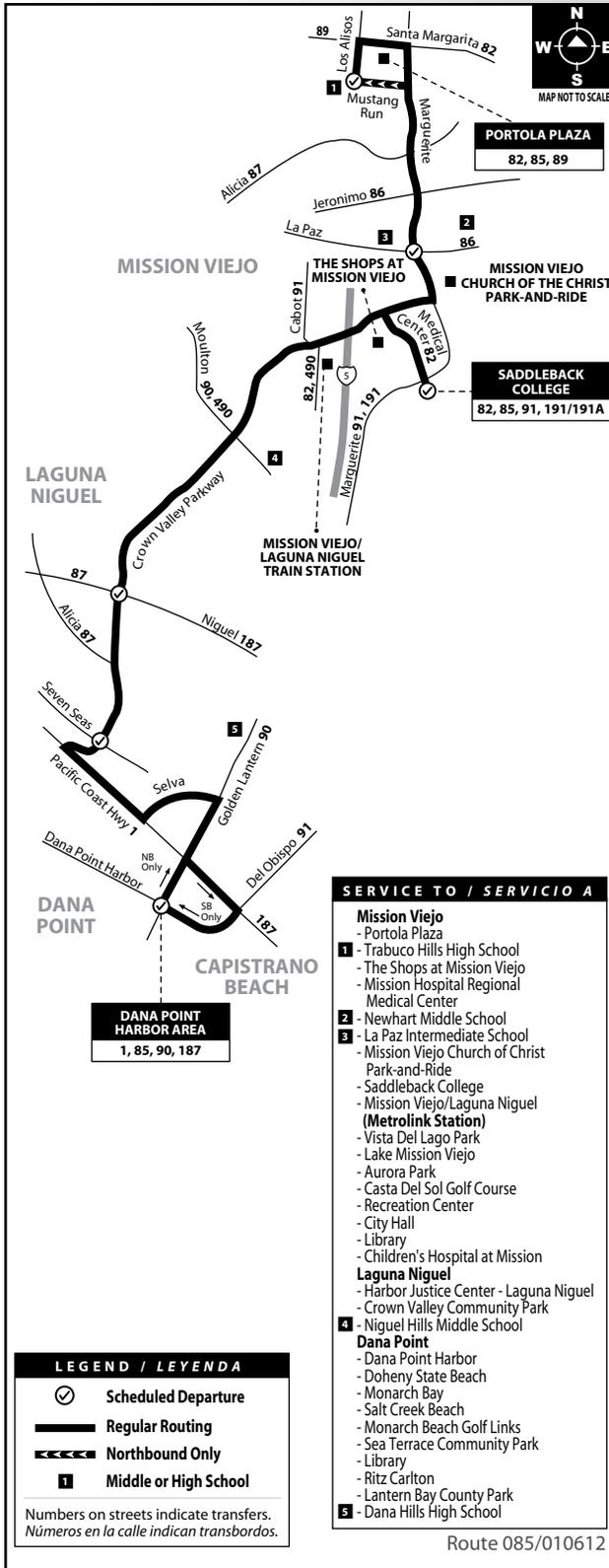
Viajes que terminan en Flower y 6th pueden pasar en esta ubicación antes de lo que se muestra.

Route 85

Mission Viejo to Dana Point via Marguerite Pkwy / Crown Valley Pkwy

NOTE: No Sunday service.

NOTA: No hay servicio los domingos.



MONDAY - FRIDAY: Northbound TO: Mission Viejo

Golden Lantern & Dana Point Harbor	Crown Valley & Seven Seas	Crown Valley & Niguel	Saddleback College	Marguerite & La Paz	Los Alisos & Mustang Run
5:41	5:49	5:54	6:05	6:16	6:28
6:08	6:18	6:25	6:40	6:56	7:08
6:43	6:53	7:00	7:15	7:31	7:43
7:18	7:28	7:35	7:50	8:06	8:18
7:51	8:02	8:09	8:25	8:38	8:53
8:26	8:37	8:44	9:00	9:13	9:28
9:01	9:12	9:19	9:35	9:48	10:03
9:36	9:47	9:54	10:10	10:23	10:38
10:11	10:22	10:29	10:45	10:58	11:13
10:48	10:57	11:04	11:20	11:33	11:47
11:23	11:32	11:39	11:55	12:08	12:22
11:58	12:07	12:14	12:30	12:43	12:57
12:29	12:40	12:48	1:05	1:18	1:32
1:04	1:15	1:23	1:40	1:53	2:07
1:39	1:50	1:58	2:15	2:28	2:42
2:12	2:25	2:33	2:50	3:06	3:20
2:47	3:00	3:08	3:25	3:41	3:55
3:22	3:35	3:43	4:00	4:16	4:30
4:02	4:14	4:21	4:35	4:51	5:06
4:37	4:49	4:56	5:10	5:26	5:41
5:12	5:24	5:31	5:45	6:01	6:17
6:00	6:09	6:16	6:30	6:41	6:55
7:00	7:09	7:16	7:30	7:41	7:55
8:00	8:09	8:16	8:30	8:41	8:55

NOTE: No Sunday service.

NOTA: No hay servicio los domingos.

Mission Viejo to Dana Point
via Marguerite Pkwy / Crown Valley Pkwy

Route 85

MONDAY - FRIDAY: Southbound
TO: Dana Point

Los Alisos & Mustang Run	Marguerite & La Paz	Saddleback College	Crown Valley & Niguel	Crown Valley & Seven Seas	Golden Lantern & Dana Point Harbor
5:44	5:52	6:01	6:14	6:21	6:35
6:16	6:29	6:41	6:57	7:04	7:19
6:51	7:04	7:16	7:32	7:39	7:54
7:26	7:39	7:51	8:07	8:14	8:29
8:01	8:14	8:26	8:42	8:49	9:04
8:36	8:49	9:01	9:17	9:24	9:39
9:11	9:21	9:36	9:52	9:59	10:12
9:46	9:56	10:11	10:27	10:34	10:47
10:21	10:31	10:46	11:02	11:09	11:22
10:59	11:09	11:21	11:38	11:44	11:59
11:34	11:44	11:56	12:13	12:19	12:34
12:09	12:19	12:31	12:48	12:54	1:09
12:44	12:54	1:06	1:23	1:29	1:44
1:19	1:29	1:41	1:58	2:04	2:19
1:54	2:04	2:16	2:33	2:39	2:54
2:29	2:39	2:51	3:08	3:14	3:29
3:01	3:13	3:26	3:43	3:49	4:04
3:36	3:48	4:01	4:18	4:24	4:39
4:11	4:23	4:36	4:53	4:59	5:14
4:46	4:58	5:11	5:28	5:34	5:49
5:25	5:35	5:46	6:03	6:09	6:25
6:00	6:10	6:21	6:38	6:44	7:00
6:35	6:45	6:56	7:13	7:19	7:35
7:16	7:26	7:36	7:50	7:57	8:15
8:19	8:27	8:36	8:47	8:53	9:06
9:19	9:27	9:36	9:47	9:53	10:06

SATURDAY: Northbound
TO: Mission Viejo

Golden Lantern & Dana Point Harbor	Crown Valley & Seven Seas	Crown Valley & Niguel	Saddleback College	Marguerite & La Paz	Los Alisos & Mustang Run
7:01	7:10	7:17	7:30	7:41	7:51
8:31	8:40	8:47	9:00	9:11	9:21
9:58	10:09	10:16	10:30	10:42	10:53
11:28	11:39	11:46	12:00	12:12	12:23
12:58	1:09	1:16	1:30	1:42	1:53
2:28	2:39	2:46	3:00	3:12	3:23
3:58	4:09	4:16	4:30	4:42	4:53
5:28	5:39	5:46	6:00	6:12	6:23
7:03	7:14	7:21	7:35	7:47	7:58

SATURDAY: Southbound
TO: Dana Point

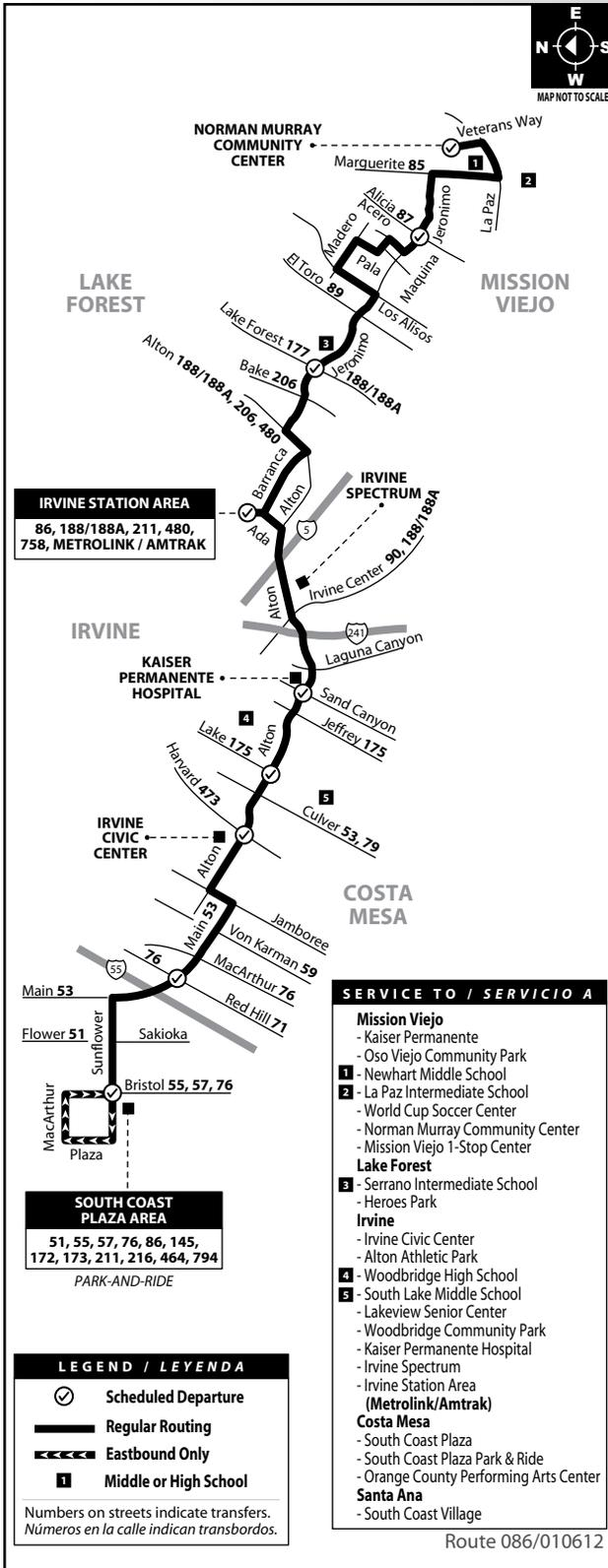
Los Alisos & Mustang Run	Marguerite & La Paz	Saddleback College	Crown Valley & Niguel	Crown Valley & Seven Seas	Golden Lantern & Dana Point Harbor
6:54	7:05	7:15	7:28	7:35	7:50
8:24	8:35	8:45	8:58	9:05	9:20
9:54	10:05	10:15	10:28	10:35	10:50
11:24	11:35	11:45	11:58	12:05	12:20
12:54	1:05	1:15	1:28	1:35	1:50
2:24	2:35	2:45	2:58	3:05	3:20
3:54	4:05	4:15	4:28	4:35	4:50
5:24	5:35	5:45	5:58	6:05	6:20
6:54	7:05	7:15	7:28	7:35	7:50

Route 86

Costa Mesa to Mission Viejo
via Alton Pkwy / Jeronimo Rd

NOTE: No weekend service.

NOTA: No hay servicio los fines de semana.



MONDAY - FRIDAY: Eastbound TO: Mission Viejo

Sunflower & Bristol	Main & Red Hill	Alton & Harvard	Alton & Lake	Alton & Sand Canyon	Irvine Station	Jeronimo & Lake Forest	Jeronimo & Alicia	Murray Community Center
5:50	5:59	6:07	6:11	6:17	6:27	6:38	6:48	6:56
6:43	6:53	7:03	7:07	7:15	7:27	7:37	7:50	8:00
7:41	7:53	8:06	8:11	8:18	8:30	8:40	8:52	9:02
8:41	8:53	9:06	9:11	9:18	9:30	9:40	9:52	10:02
9:47	9:58	10:08	10:12	10:20	10:30	10:39	10:52	11:02
10:47	10:58	11:08	11:12	11:20	11:30	11:39	11:52	12:02
11:47	11:58	12:08	12:12	12:20	12:30	12:39	12:52	1:02
12:42	12:54	1:05	1:10	1:18	1:30	1:39	1:52	2:03
1:42	1:54	2:05	2:10	2:18	2:30	2:39	2:52	3:03
2:42	2:54	3:05	3:10	3:18	3:30	3:39	3:52	4:03
3:42	3:54	4:05	4:10	4:18	4:30	4:39	4:52	5:03
4:42	4:54	5:05	5:10	5:18	5:30	5:39	5:52	6:03
5:42	5:54	6:05	6:10	6:18	6:30	6:39	6:52	7:03
6:51	7:02	7:12	7:17	7:23	7:34	7:43	7:56	8:07

MONDAY - FRIDAY: Westbound TO: Costa Mesa

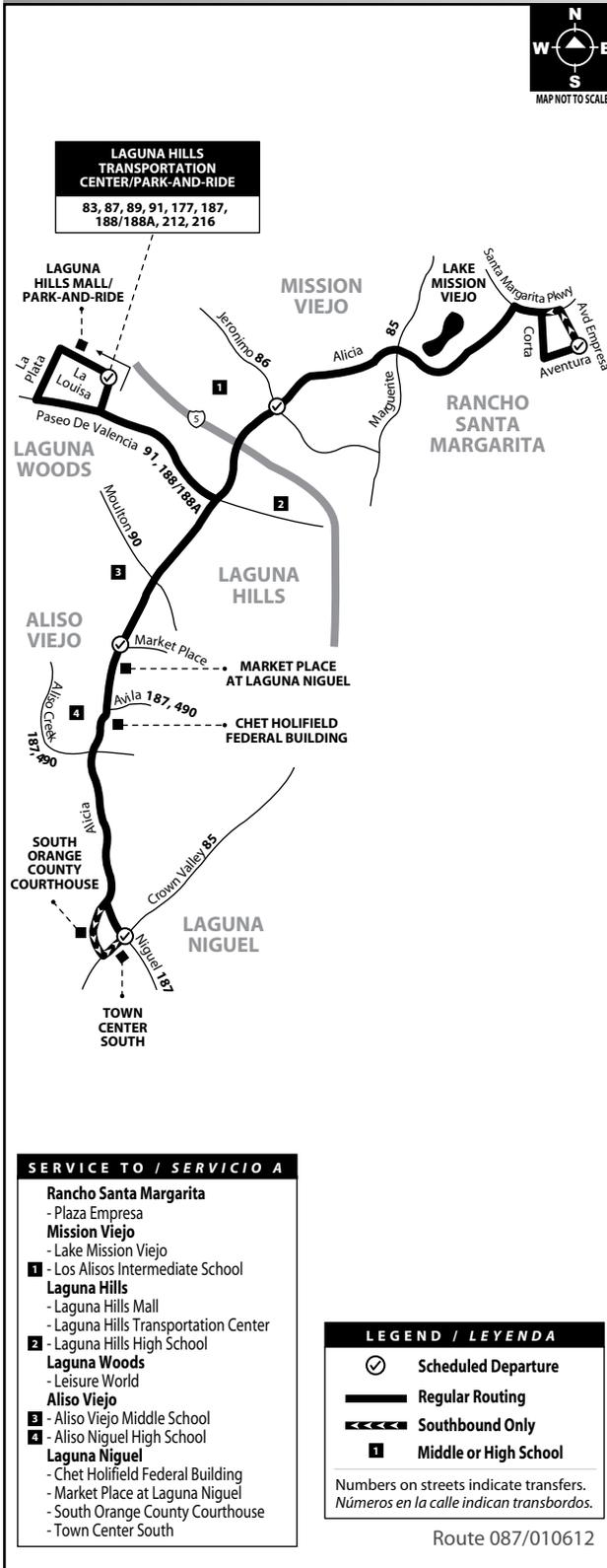
Murray Community Center	Jeronimo & Alicia	Jeronimo & Lake Forest	Irvine Station	Alton & Sand Canyon	Alton & Lake	Alton & Harvard	Main & Red Hill	Sunflower & Bristol
6:10	6:19	6:30	6:38	6:48	6:55	7:00	7:10	7:16
7:11	7:22	7:37	7:45	7:56	8:05	8:11	8:22	8:27
8:13	8:24	8:36	8:45	8:56	9:03	9:08	9:20	9:25
9:14	9:25	9:37	9:45	9:56	10:03	10:09	10:20	10:24
10:14	10:25	10:37	10:45	10:56	11:03	11:09	11:20	11:24
11:13	11:24	11:36	11:45	11:56	12:03	12:09	12:21	12:28
12:13	12:24	12:36	12:45	12:56	1:03	1:09	1:21	1:28
1:13	1:24	1:36	1:45	1:56	2:03	2:09	2:21	2:28
2:13	2:24	2:36	2:45	2:56	3:03	3:09	3:21	3:28
3:12	3:24	3:36	3:45	3:56	4:04	4:11	4:24	4:32
4:12	4:24	4:36	4:45	4:56	5:04	5:11	5:24	5:32
5:12	5:24	5:35	5:45	5:55	6:04	6:12	6:26	6:33
6:15	6:26	6:36	6:45	6:56	7:04	7:13	7:23	7:29
7:16	7:27	7:36	7:45	7:54	7:59	8:05	8:15	8:21
8:16	8:26	8:36	8:45	8:53	9:00	9:05	9:14	9:21

NOTE: No Sunday service.

NOTA: No hay servicio los domingos.

Rancho Santa Margarita to Laguna Niguel via Alicia Pkwy

Route 87



MONDAY - FRIDAY:
Northbound
TO: Rancho Santa Margarita

Niguel & Crown Valley	Alicia & Market Place	Laguna Hills Transportation Center	Alicia & Jeronimo	Avd Empresa & Aventura
6:03	6:09	6:20	6:36	6:48
6:59	7:06	7:20	7:39	7:53
7:59	8:06	8:20	8:39	8:53
9:04	9:11	9:22	9:40	9:53
10:04	10:11	10:22	10:40	10:53
11:00	11:07	11:18	11:36	11:49
12:05	12:12	12:23	12:41	12:54
1:01	1:08	1:19	1:37	1:50
2:06	2:15	2:27	2:46	3:00
3:06	3:14	3:26	3:43	3:57
4:16	4:24	4:36	4:53	5:07
5:07	5:15	5:27	5:44	5:58
6:16	6:24	6:36	6:53	7:07

MONDAY - FRIDAY:
Southbound
TO: Laguna Niguel

Avd Empresa & Aventura	Alicia & Jeronimo	Laguna Hills Transportation Center	Alicia & Market Place	Niguel & Crown Valley
5:59	6:13	6:25	6:40	6:50
6:58	7:12	7:24	7:39	7:49
8:03	8:17	8:29	8:44	8:54
9:03	9:17	9:29	9:44	9:54
10:03	10:17	10:27	10:43	10:50
11:03	11:18	11:28	11:45	11:55
11:59	12:14	12:24	12:41	12:51
1:04	1:20	1:30	1:46	1:56
2:00	2:17	2:30	2:45	2:56
3:10	3:27	3:40	3:55	4:06
4:07	4:22	4:34	4:49	4:57
5:17	5:32	5:44	5:59	6:07
6:11	6:26	6:38	6:53	7:01

SATURDAY:
Northbound
TO: Rancho Santa Margarita

Niguel & Crown Valley	Alicia & Market Place	Laguna Hills Transportation Center	Alicia & Jeronimo	Avd Empresa & Aventura
7:30	7:38	7:50	8:07	8:21
8:30	8:38	8:50	9:07	9:21
9:30	9:38	9:50	10:07	10:21
10:30	10:38	10:50	11:07	11:21
11:30	11:38	11:50	12:07	12:21
12:30	12:38	12:50	1:07	1:21
1:30	1:38	1:50	2:07	2:21
2:30	2:38	2:50	3:07	3:21
3:30	3:38	3:50	4:07	4:21
4:30	4:38	4:50	5:07	5:21
5:30	5:38	5:50	6:07	6:21

SATURDAY:
Southbound
TO: Laguna Niguel

Avd Empresa & Aventura	Alicia & Jeronimo	Laguna Hills Transportation Center	Alicia & Market Place	Niguel & Crown Valley
8:31	8:44	8:55	9:10	9:20
9:31	9:44	9:55	10:10	10:20
10:31	10:44	10:55	11:10	11:20
11:31	11:44	11:55	12:10	12:20
12:31	12:44	12:55	1:10	1:20
1:31	1:44	1:55	2:10	2:20
2:31	2:44	2:55	3:10	3:20
3:31	3:44	3:55	4:10	4:20
4:31	4:44	4:55	5:10	5:20
5:31	5:44	5:55	6:10	6:20
6:31	6:44	6:55	7:10	7:20

Route 89

Mission Viejo to Laguna Beach
via El Toro Rd / Laguna Canyon Rd



SERVICE TO / SERVICIO A

- Mission Viejo**
 - 1 - Trabuco Hills High School
 - Portola Plaza
- Lake Forest**
 - 2 - El Toro High School
 - 3 - Serrano Intermediate School
 - The Arbor
- Laguna Woods**
 - Leisure World
- Laguna Hills**
 - Saddleback Hospital
 - Laguna Hills City Hall
 - Laguna Hills Mall
 - Laguna Hills Transportation Center
- Laguna Beach**
 - 4 - Laguna Beach High School
 - Main Beach
 - Laguna Beach Bus Station

LEGEND / LEYENDA

- Scheduled Departure
- Regular Routing
- Northbound Only
- Middle or High School

LB MTL = Laguna Beach Municipal Transit Lines

Numbers on streets indicate transfers.
Números en la calle indican transbordos.

Route 089/010612

MONDAY - FRIDAY: Northbound
TO: Mission Viejo

Laguna Beach Bus Station	El Toro & Moulton	Laguna Hills Transportation Center	El Toro & Jeronimo	Los Alisos & Mustang Run
5:24	5:37	5:43	5:56	6:09
5:55	6:10	6:18	6:32	6:47
6:30	6:45	6:53	7:07	7:22
7:03	7:20	7:28	7:42	7:55
7:38	7:55	8:03	8:17	8:30
8:13	8:30	8:38	8:52	9:05
8:48	9:05	9:13	9:27	9:40
9:23	9:40	9:48	10:02	10:15
9:59	10:14	10:23	10:38	10:50
10:34	10:49	10:58	11:13	11:25
11:09	11:24	11:33	11:48	12:00
11:44	11:59	12:08	12:23	12:35
12:17	12:33	12:43	1:01	1:16
12:52	1:08	1:18	1:36	1:51
1:27	1:43	1:53	2:11	2:26
2:02	2:18	2:28	2:46	3:01
2:39	2:56	3:03	3:19	3:33
3:10	3:29	3:38	3:56	4:10
3:45	4:04	4:13	4:31	4:45
4:20	4:39	4:48	5:06	5:20
4:55	5:14	5:23	5:41	5:55
5:39	6:00	6:08	6:27	6:45
6:24	6:45	6:53	7:12	7:30
7:26	7:42	7:48	8:05	8:19
8:29	8:42	8:48	9:01	9:13
9:29	9:42	9:48	10:01	10:13
10:27	10:40	10:46	10:59	11:11

Mission Viejo to Laguna Beach
via El Toro Rd / Laguna Canyon Rd

Route 89

MONDAY - FRIDAY: Southbound
TO: Laguna Beach

Los Alisos & Mustang Run	El Toro & Jeronimo	Laguna Hills Transportation Center	El Toro & Moulton	Laguna Beach Bus Station
4:50	4:59	5:10	5:18	5:32
5:25	5:34	5:45	5:54	6:09
6:00	6:09	6:20	6:29	6:44
6:35	6:44	6:55	7:04	7:19
7:06	7:18	7:30	7:41	7:59
7:37	7:51	8:05	8:15	8:37
8:12	8:26	8:40	8:50	9:12
8:47	8:59	9:15	9:25	9:44
9:22	9:34	9:50	10:00	10:19
9:59	10:10	10:25	10:35	10:51
10:34	10:45	11:00	11:10	11:26
11:09	11:20	11:35	11:45	12:01
11:44	11:55	12:10	12:20	12:36
12:19	12:30	12:45	12:55	1:11
12:54	1:05	1:20	1:30	1:46
1:29	1:40	1:55	2:05	2:21
2:04	2:15	2:30	2:40	2:56
2:37	2:49	3:05	3:14	3:32
3:12	3:24	3:40	3:49	4:07
3:47	3:59	4:15	4:24	4:42
4:22	4:34	4:50	5:01	5:21
5:02	5:14	5:30	5:41	6:01
5:42	5:54	6:10	6:21	6:41
6:17	6:29	6:45	6:56	7:16
7:17	7:29	7:45	7:56	8:16
8:27	8:36	8:47	8:55	9:08
9:30	9:39	9:50	9:58	10:11
10:32	10:41	10:52	11:00	11:13

SAT, SUN and HOLIDAY:
Northbound
TO: Mission Viejo

Laguna Beach Bus Station	El Toro & Moulton	Laguna Hills Transportation Center	El Toro & Jeronimo	Los Alisos & Mustang Run
6:12	6:27	6:32	6:45	6:56
7:22	7:37	7:42	7:55	8:06
8:28	8:44	8:52	9:07	9:20
9:38	9:54	10:02	10:17	10:30
10:45	11:04	11:12	11:31	11:44
11:55	12:14	12:22	12:41	12:54
1:05	1:24	1:32	1:51	2:04
2:15	2:34	2:42	3:01	3:14
3:25	3:44	3:52	4:11	4:24
4:35	4:54	5:02	5:21	5:34
5:50	6:09	6:17	6:36	6:49
7:09	7:25	7:32	7:43	7:58
8:38	8:54	9:01	9:12	9:27

SAT, SUN and HOLIDAY:
Southbound
TO: Laguna Beach

Los Alisos & Mustang Run	El Toro & Jeronimo	Laguna Hills Transportation Center	El Toro & Moulton	Laguna Beach Bus Station
4:57	5:06	5:18	5:26	5:44
6:07	6:16	6:28	6:36	6:54
7:17	7:26	7:38	7:46	8:04
8:18	8:31	8:48	8:59	9:17
9:28	9:41	9:58	10:09	10:27
10:39	10:52	11:08	11:19	11:36
11:49	12:02	12:18	12:29	12:46
12:59	1:12	1:28	1:39	1:56
2:09	2:22	2:38	2:49	3:06
3:19	3:32	3:48	3:59	4:16
4:31	4:44	4:58	5:08	5:24
6:01	6:14	6:28	6:38	6:54
7:37	7:48	8:00	8:09	8:25

Route 90

Tustin to Dana Point
via Irvine Center / Moulton / Golden Lantern



MONDAY - FRIDAY: Eastbound
TO: Dana Point

	Tustin Metrolink Station	Irvine Valley College	Moulton & El Toro	Moulton & Crown Valley	Golden Lantern & Dana Point Harbor
T	5:18	5:27	5:43	5:57	6:20
	6:10	6:18	6:37	6:54	7:17
	6:25	6:33	6:54	7:11	7:34
	6:40	6:49	7:09	7:27	7:53
	7:10	7:20	7:42		
M	7:40	7:52	8:14	8:35	9:04
	8:10	8:22	8:44		
	8:40	8:50	9:11	9:28	9:51
	9:50	10:00	10:21	10:38	11:01
	10:50	11:00	11:21	11:38	12:01
	11:50	12:00	12:21	12:38	1:01
	12:50	1:00	1:21	1:38	2:01
	1:50	2:00	2:21	2:38	3:01
	2:50	3:02	3:23	3:42	4:11
	3:50	4:02	4:23	4:42	5:11
	4:50	5:02	5:24	5:40	6:02
	5:50	6:02	6:24	6:40	7:02
	6:48	7:00	7:22	7:38	8:00
7:48	7:56	8:12	8:25	8:45	
9:18	9:26	9:42	9:55	10:15	
10:27	10:34	10:47	10:59	11:18	
11:27	11:34	11:47	11:59	12:18	

MONDAY - FRIDAY: Westbound
TO: Tustin

	Golden Lantern & Dana Point Harbor	Moulton & Crown Valley	Moulton & El Toro	Irvine Valley College	Tustin Metrolink Station
T	5:37	5:54	6:07	6:19	6:27
	6:09	6:29	6:45	7:02	7:10
	7:11	7:32	7:51	8:11	8:22
	8:10	8:30	8:47	9:08	9:19
	9:10	9:30	9:47	10:08	10:19
	10:10	10:30	10:47	11:08	11:19
	11:10	11:30	11:47	12:08	12:19
	12:11	12:32	12:51	1:11	1:22
	1:11	1:32	1:51	2:11	2:22
	1:54	2:15	2:34	2:54	3:09
S	2:54	3:15	3:34	3:54	4:09
	2:56	3:17	3:36	3:56	4:11
			3:51	4:11	4:26
	3:50	4:13	4:32	4:57	5:12
			5:02	5:27	5:41
	5:08	5:31	5:50	6:15	6:29
	6:19	6:36	6:51	7:08	7:22
	7:19	7:36	7:51	8:08	8:19
8:42	8:59	9:14	9:31	9:42	
9:43	10:00	10:15	10:32	10:43	

T = Operates Tuesday, Wednesday, Thursday and Friday when Dana Hills High School is in session.

M = Operates Monday only when Dana Hills High School is in session.

S = Operates on days Dana Hills High School is in session.

Tustin to Dana Point
via Irvine Center / Moulton / Golden Lantern

Route 90

SATURDAY: Eastbound
TO: Dana Point

Tustin Metrolink Station	Irvine Valley College	Moulton & ElToro	Moulton & Crown Valley	Golden Lantern & Dana Point Harbor
6:23	6:32	6:49	7:04	7:26
7:43	7:52	8:09	8:24	8:46
9:03	9:11	9:28	9:43	10:07
10:23	10:31	10:48	11:03	11:27
11:43	11:51	12:08	12:23	12:47
1:03	1:11	1:28	1:43	2:07
2:23	2:31	2:48	3:03	3:27
3:43	3:51	4:08	4:23	4:47
5:03	5:11	5:28	5:43	6:07
6:23	6:32	6:47	7:01	7:21
7:44	7:53	8:08	8:22	8:42
9:23	9:32	9:47	10:01	10:21
10:32	10:41	10:56	11:10	11:30

SATURDAY: Westbound
TO: Tustin

Golden Lantern & Dana Point Harbor	Moulton & Crown Valley	Moulton & ElToro	Irvine Valley College	Tustin Metrolink Station
6:18	6:33	6:49	7:04	7:13
7:40	7:58	8:14	8:30	8:40
9:03	9:21	9:37	9:53	10:03
10:23	10:41	10:57	11:13	11:23
11:43	12:01	12:17	12:33	12:43
1:03	1:21	1:37	1:53	2:03
2:23	2:41	2:57	3:13	3:23
3:43	4:02	4:19	4:34	4:43
5:03	5:22	5:39	5:54	6:03
6:23	6:42	6:59	7:14	7:23
7:43	8:02	8:19	8:34	8:43
8:51	9:10	9:27	9:42	9:51

SUNDAY and HOLIDAY: Eastbound
TO: Dana Point

Tustin Metrolink Station	Irvine Valley College	Moulton & ElToro	Moulton & Crown Valley	Golden Lantern & Dana Point Harbor
7:27	7:36	7:53	8:09	8:30
8:45	8:54	9:11	9:27	9:48
10:05	10:14	10:31	10:47	11:08
11:25	11:35	11:52	12:07	12:27
12:45	12:55	1:12	1:27	1:47
2:05	2:15	2:32	2:47	3:07
3:25	3:36	3:54	4:10	4:30
4:45	4:56	5:14	5:30	5:50
6:05	6:14	6:30	6:44	7:03
7:58	8:07	8:23	8:37	8:56

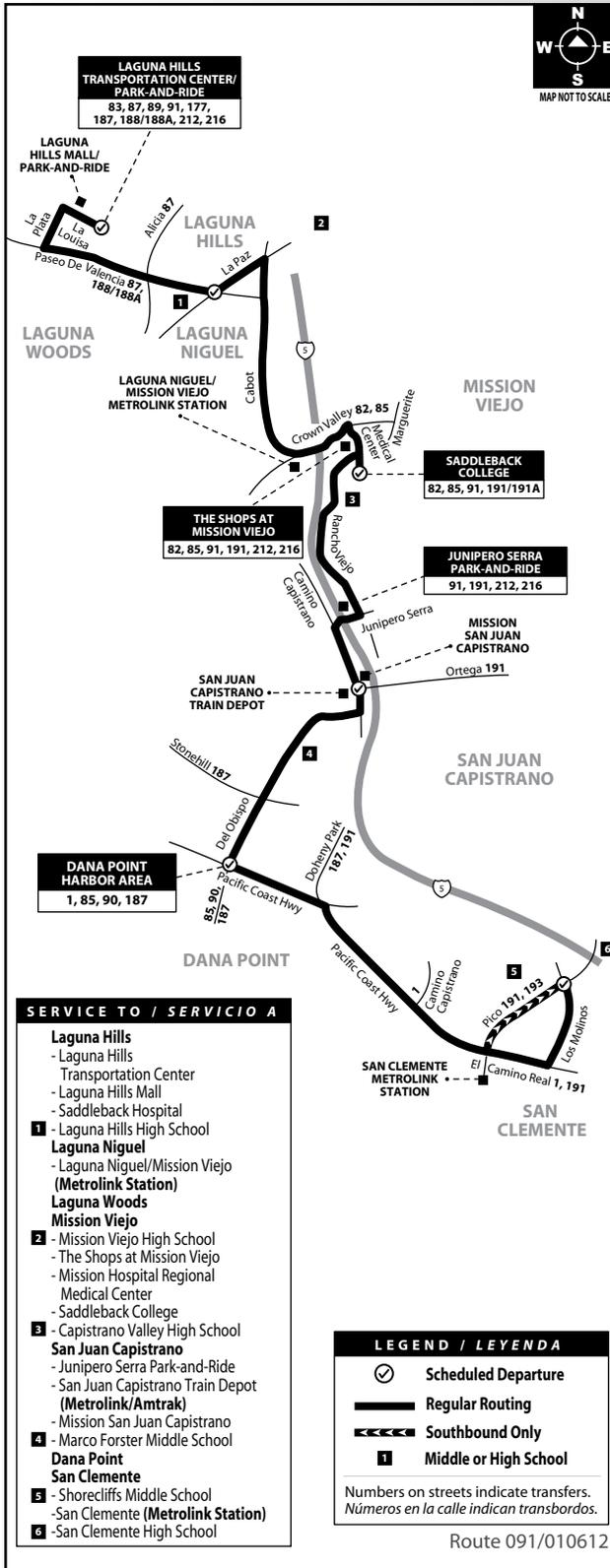
SUNDAY and HOLIDAY: Westbound
TO: Tustin

Golden Lantern & Dana Point Harbor	Moulton & Crown Valley	Moulton & ElToro	Irvine Valley College	Tustin Metrolink Station
6:05	6:23	6:40	6:56	7:06
7:25	7:43	8:00	8:16	8:26
8:45	9:03	9:20	9:36	9:46
10:04	10:22	10:39	10:55	11:05
11:25	11:44	12:00	12:16	12:26
12:42	1:01	1:17	1:33	1:43
2:04	2:23	2:39	2:55	3:05
3:25	3:44	4:00	4:16	4:26
4:45	5:04	5:21	5:38	5:48
6:02	6:21	6:38	6:55	7:05
7:33	7:52	8:09	8:26	8:36

Route 91

Laguna Hills to San Clemente

via Paseo De Valencia / Camino Capistrano / Del Obispo St



MONDAY - FRIDAY: Northbound TO: Laguna Hills Transportation Center

Los Molinos & Pico	Pacific Coast Hwy & Del Obispo	Camino Capistrano & Ortega	Saddleback College	Paseo De Valencia & La Paz	Laguna Hills Transportation Center
4:57	5:06	5:15	5:30	5:42	5:53
5:32	5:41	5:50	6:05	6:21	6:34
6:07	6:16	6:25	6:40	6:56	7:09
6:30	6:41	6:56	7:15	7:31	7:44
7:05	7:16	7:31	7:50	8:06	8:19
7:40	7:51	8:06	8:25	8:41	8:54
8:20	8:31	8:43	9:00	9:17	9:30
8:55	9:06	9:18	9:35	9:52	10:05
9:30	9:41	9:53	10:10	10:27	10:40
10:05	10:16	10:28	10:45	11:02	11:15
10:40	10:51	11:03	11:20	11:37	11:50
11:15	11:26	11:38	11:55	12:12	12:25
11:50	12:01	12:13	12:30	12:47	1:00
12:25	12:36	12:48	1:05	1:22	1:35
1:00	1:11	1:23	1:40	1:57	2:10
1:35	1:46	1:58	2:15	2:32	2:45
2:10	2:21	2:33	2:50	3:07	3:20
2:45	2:56	3:08	3:25	3:42	3:55
3:11	3:22	3:43	4:00	4:20	4:33
S	3:24	3:45	4:02		
3:50	4:02	4:16	4:35	4:53	5:06
4:25	4:37	4:51	5:10	5:28	5:41
5:00	5:12	5:26	5:45	6:03	6:16
5:45	5:57	6:11	6:30	6:48	7:01
6:57	7:06	7:16	7:30	7:45	7:55
7:57	8:06	8:16	8:30	8:45	8:55
8:57	9:06	9:16	9:30	9:45	9:55
10:03	10:12	10:19	10:30	10:42	10:52

S = Operates on days when Dana Hills High School and Marco Forster Middle School are in session.

Laguna Hills to San Clemente
via Paseo De Valencia / Camino Capistrano / Del Obispo St

Route 91

MONDAY - FRIDAY: Southbound
TO: San Clemente

	Laguna Hills Transportation Center	La Paz & Paseo De Valencia	Saddleback College	Camino Capistrano & Ortega	Pacific Coast Hwy & Dana Point Harbor	Los Molinos & Pico
	5:34	5:46	6:01	6:18	6:32	6:43
	6:14	6:26	6:41	6:58	7:12	7:23
	6:45	6:58	7:16	7:33	7:47	7:59
C			7:30	7:49	8:03	
	7:20	7:33	7:51	8:08	8:22	8:34
	7:55	8:08	8:26	8:43	8:57	9:09
	8:30	8:43	9:01	9:18	9:32	9:44
	9:05	9:18	9:36	9:53	10:07	10:19
	9:40	9:53	10:11	10:28	10:42	10:54
	10:15	10:28	10:46	11:03	11:17	11:29
	10:50	11:03	11:21	11:38	11:52	12:04
	11:25	11:38	11:56	12:13	12:27	12:39
	12:00	12:13	12:31	12:48	1:02	1:14
	12:35	12:48	1:06	1:23	1:37	1:49
	1:10	1:23	1:41	1:58	2:12	2:24
	1:45	1:58	2:16	2:33	2:47	2:59
	2:20	2:33	2:51	3:08	3:22	3:34
	2:55	3:08	3:26	3:43	3:57	4:09
	3:30	3:43	4:01	4:18	4:32	4:44
	4:05	4:18	4:36	4:53	5:07	5:19
	4:40	4:53	5:11	5:28	5:42	5:54
	5:15	5:28	5:46	6:03	6:17	6:29
	5:50	6:03	6:21	6:37	6:50	7:01
	6:25	6:38	6:56	7:12	7:25	7:36
	7:18	7:29	7:46	8:00	8:11	8:21
	8:26	8:37	8:50	9:02	9:12	9:23
	9:26	9:37	9:50	10:02	10:12	10:23
	10:22	10:31	10:46	10:58	11:06	11:16

C = Operates on days Capistrano Valley High School is in session.

SAT, SUN and HOLIDAY: Northbound
TO: Mission Viejo

Los Molinos & Pico	Pacific Coast Hwy & Del Obispo	Camino Capistrano & Ortega	Saddleback College	Paseo De Valencia & La Paz	Laguna Hills Transportation Center
6:56	7:07	7:16	7:30	7:45	7:57
7:37	7:48	7:59	8:15	8:31	8:43
8:22	8:33	8:44	9:00	9:16	9:28
9:07	9:18	9:29	9:45	10:01	10:13
9:51	10:02	10:14	10:30	10:46	10:59
10:36	10:47	10:59	11:15	11:31	11:44
11:21	11:32	11:44	12:00	12:16	12:29
12:06	12:17	12:29	12:45	1:01	1:14
12:51	1:02	1:14	1:30	1:46	1:59
1:36	1:47	1:59	2:15	2:31	2:44
2:21	2:32	2:44	3:00	3:16	3:29
3:06	3:17	3:29	3:45	4:01	4:14
3:51	4:02	4:14	4:30	4:46	4:59
4:36	4:47	4:59	5:15	5:31	5:44
5:21	5:32	5:44	6:00	6:16	6:29
7:02	7:12	7:22	7:35	7:49	8:00

SAT, SUN and HOLIDAY: Southbound
TO: San Clemente

Laguna Hills Transportation Center	La Paz & Paseo De Valencia	Saddleback College	Camino Capistrano & Ortega	Pacific Coast Hwy & Dana Point Harbor	Los Molinos & Pico
6:50	7:01	7:15	7:29	7:41	7:54
7:35	7:46	8:00	8:14	8:26	8:39
8:18	8:30	8:45	9:00	9:12	9:26
9:03	9:15	9:30	9:45	9:57	10:11
9:48	10:00	10:15	10:30	10:42	10:56
10:33	10:45	11:00	11:15	11:27	11:41
11:18	11:30	11:45	12:00	12:12	12:26
12:03	12:15	12:30	12:45	12:57	1:11
12:48	1:00	1:15	1:30	1:42	1:56
1:31	1:44	2:00	2:15	2:27	2:41
2:16	2:29	2:45	3:00	3:12	3:26
3:01	3:14	3:30	3:45	3:57	4:11
3:46	3:59	4:15	4:30	4:42	4:56
4:32	4:44	5:00	5:15	5:27	5:39
5:17	5:29	5:45	6:00	6:12	6:25
7:17	7:29	7:45	8:00	8:12	8:24

Route 129

La Habra to Anaheim

via La Habra Blvd / Brea Blvd / Birch St / Kraemer Blvd



BREA MALL AREA
20, 57, 129, 143, 153, 213, 757, 758; FT: 286

SERVICE TO / SERVICIO A

La Habra

- 1 - La Habra High School
- 2 - Washington Middle School
- 3 - Sonora High School
- La Habra Market Place
- Whittier Christian High School

Brea

- Brea Mall
- 4 - Brea Junior High School
- Brea Civic Center
- Brea Promenade
- Birch Hills Golf Course
- Union Plaza

Placentia

- 5 - Valencia High School
- 6 - El Dorado High School
- 7 - Col. J.K. Tuffree Middle School
- 8 - Kraemer Middle School
- Tri City Park
- Placentia Civic Center
- Placentia Library

Anaheim

- Anaheim Canyon Business Center

LEGEND / LEYENDA

- Scheduled Departure
- Regular Routing
- Middle or High School

METRO = Los Angeles Metro
NT = Norwalk Transit
FT = Foothill Transit
Numbers on streets indicate transfers.
Números en la calle indican transbordos.

Route 129/010612

MONDAY - FRIDAY: Eastbound TO: Anaheim

Beach & La Habra	La Habra & Euclid	Brea Mall	Kraemer & Orangethorpe	Kraemer Place & La Palma
5:28	5:37	4:53	5:10	5:14
6:23	6:32	5:54	6:11	6:16
7:29	7:38	6:55	7:15	7:21
8:34	8:43	7:59	8:18	8:24
9:38	9:47	9:03	9:22	9:28
10:42	10:51	10:07	10:26	10:32
11:45	11:54	11:11	11:29	11:34
12:49	12:58	12:15	12:33	12:38
1:52	2:01	1:19	1:37	1:42
2:55	3:04	2:22	2:40	2:45
3:58	4:07	3:25	3:43	3:48
4:58	5:08	4:28	4:46	4:51
6:03	6:11	5:30	5:49	5:53
7:04	7:11	6:30	6:48	6:53
8:00	8:07	7:29	7:45	7:50
8:56	9:03	8:25	8:41	8:46
9:52	9:59	9:21	9:37	9:42
10:52	10:59	10:17	10:33	10:38
11:49	11:56	11:13	11:25	11:29

MONDAY - FRIDAY: Westbound TO: La Habra

Kraemer Place & La Palma	Kraemer & Orangethorpe	Brea Mall	La Habra & Euclid	Beach & La Habra
5:30	5:33	4:47	5:06	5:11
6:31	6:34	5:49	6:08	6:13
7:30	7:34	6:52	7:13	7:19
8:34	8:38	7:55	8:17	8:23
9:38	9:42	8:59	9:21	9:27
10:43	10:47	10:03	10:25	10:31
11:46	11:50	11:07	11:28	11:34
12:49	12:53	12:10	12:31	12:37
1:52	1:56	1:13	1:34	1:40
2:55	2:59	2:16	2:37	2:43
3:58	4:02	3:19	3:40	3:49
5:01	5:05	4:22	4:43	4:49
6:02	6:06	5:25	5:47	5:53
7:03	7:07	6:27	6:50	6:55
8:00	8:04	7:25	7:43	7:48
8:56	9:00	8:22	8:40	8:45
9:52	9:56	9:18	9:36	9:41
10:48	10:51	10:14	10:32	10:37
11:38	11:41	11:04	11:21	11:26
		11:54		

La Habra to Anaheim
via La Habra Blvd / Brea Blvd / Birch St / Kraemer Blvd

Route 129

**SATURDAY: Eastbound
TO: Anaheim**

Beach & La Habra	La Habra & Euclid	Brea Mall	Kraemer & Orangethorpe	Kraemer Place & La Palma
5:14	5:21	5:37		
6:19	6:26	6:42	6:58	7:01
7:28	7:37	7:56	8:14	8:18
8:29	8:38	8:57	9:15	9:19
9:34	9:43	10:02	10:20	10:24
10:39	10:49	11:13	11:29	11:33
11:44	11:54	12:18	12:34	12:38
12:49	12:59	1:23	1:39	1:43
1:54	2:04	2:28	2:44	2:48
2:59	3:09	3:33	3:49	3:53
4:04	4:10	4:34	4:53	4:57
5:09	5:15	5:39	5:58	6:02
6:19	6:25	6:49	7:08	7:12
7:24	7:30	7:49	8:05	8:08
8:29	8:35	8:54	9:10	9:13
9:34	9:40	9:59	10:15	10:18
10:38	10:44	11:03	11:19	11:22

**SATURDAY: Westbound
TO: La Habra**

Kraemer Place & La Palma	Kraemer & Orangethorpe	Brea Mall	La Habra & Euclid	Beach & La Habra
		4:14	4:27	4:31
		5:42	5:55	5:59
6:17	6:21	6:43	6:56	7:00
7:13	7:16	7:34	7:55	8:01
8:28	8:31	8:49	9:10	9:16
9:33	9:36	9:54	10:15	10:21
10:39	10:42	11:00	11:21	11:27
11:42	11:45	12:04	12:27	12:33
12:48	12:51	1:10	1:33	1:39
1:54	1:57	2:16	2:39	2:45
2:57	3:02	3:20	3:44	3:50
4:02	4:07	4:25	4:49	4:55
5:07	5:12	5:30	5:54	6:00
6:18	6:21	6:39	7:00	7:05
7:23	7:26	7:44	8:05	8:10
8:17	8:20	8:38	8:59	9:04
9:22	9:25	9:43	10:04	10:09
10:27	10:30	10:48	11:09	11:14

**SUNDAY and HOLIDAY: Eastbound
TO: Anaheim**

Beach & La Habra	La Habra & Euclid	Brea Mall	Kraemer & Orangethorpe	Kraemer Place & La Palma
6:46	6:52	7:09		
7:24	7:33	7:52	8:10	8:14
8:29	8:38	8:57	9:15	9:19
9:34	9:43	10:02	10:20	10:24
10:39	10:49	11:13	11:29	11:33
11:44	11:54	12:18	12:34	12:38
12:49	12:59	1:23	1:39	1:43
1:54	2:04	2:28	2:44	2:48
2:59	3:09	3:33	3:49	3:53
4:04	4:10	4:34	4:53	4:57
5:09	5:15	5:39	5:58	6:02
6:19	6:25	6:49	7:08	7:12
7:24	7:30	7:49	8:05	8:08
8:29	8:35	8:54	9:10	9:13
9:34	9:40	9:59	10:15	10:18
10:38	10:44	11:03		
11:37	11:43	12:02		

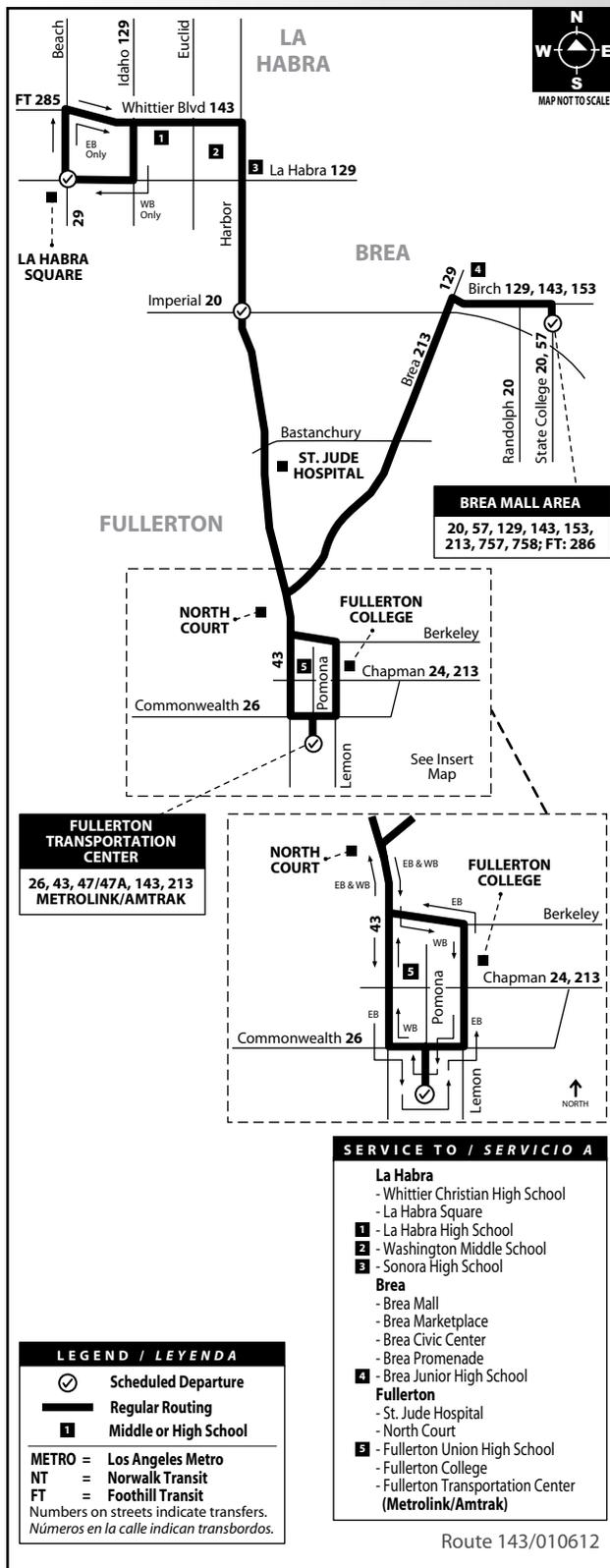
**SUNDAY and HOLIDAY: Westbound
TO: La Habra**

Kraemer Place & La Palma	Kraemer & Orangethorpe	Brea Mall	La Habra & Euclid	Beach & La Habra
		4:43	4:56	5:00
		5:48	6:01	6:05
		6:43	7:04	7:10
		7:48	8:09	8:15
8:28	8:31	8:49	9:10	9:16
9:33	9:36	9:54	10:15	10:21
10:39	10:42	11:00	11:21	11:27
11:42	11:45	12:04	12:27	12:33
12:48	12:51	1:10	1:33	1:39
1:54	1:57	2:16	2:39	2:45
2:57	3:02	3:20	3:44	3:50
4:02	4:07	4:25	4:49	4:55
5:07	5:11	5:30	5:54	6:00
6:18	6:21	6:39	7:00	7:05
7:23	7:26	7:44	8:05	8:10
8:17	8:20	8:38	8:59	9:04
		9:37	9:58	10:03

Route 143

La Habra to Brea

via Whittier Blvd / Harbor Blvd / Brea Blvd / Birch St



MONDAY - FRIDAY: Eastbound TO: Brea

Beach & La Habra	Harbor & Imperial	Fullerton Transportation Center	Brea Mall
3:34	3:46	3:56	4:19
4:32	4:49	5:03	5:26
5:49	6:06	6:20	6:43
7:03	7:21	7:36	8:00
8:18	8:36	8:51	9:15
9:33	9:51	10:06	10:30
10:48	11:06	11:21	11:45
12:03	12:21	12:36	1:00
1:18	1:36	1:51	2:15
2:33	2:51	3:06	3:30
3:48	4:06	4:21	4:45
5:03	5:21	5:36	6:00
6:18	6:36	6:51	7:15
7:33	7:51	8:06	8:30
8:47	9:04	9:18	9:41
10:01	10:18	10:32	10:55
11:06	11:23	11:37	12:00

MONDAY - FRIDAY: Westbound TO: La Habra

Brea Mall	Fullerton Transportation Center	Harbor & Imperial	Beach & La Habra
4:38	5:01	5:11	5:24
5:53	6:16	6:33	6:50
7:07	7:31	7:49	8:07
8:22	8:46	9:04	9:22
9:37	10:01	10:19	10:37
10:52	11:16	11:34	11:52
12:07	12:31	12:49	1:07
1:22	1:46	2:04	2:22
2:37	3:01	3:19	3:37
3:51	4:15	4:33	4:51
5:06	5:30	5:48	6:06
6:20	6:44	7:02	7:20
7:34	7:58	8:16	8:34
8:51	9:15	9:33	9:51
9:56	10:20	10:38	10:56
11:02	11:31	11:41	11:56

La Habra to Brea
via Whittier Blvd / Harbor Blvd / Brea Blvd / Birch St

Route 143

SATURDAY: Eastbound
TO: Brea

Beach & La Habra	Harbor & Imperial	Fullerton Transportation Center	Brea Mall
5:12	5:27	5:41	6:03
6:14	6:30	6:44	7:08
7:19	7:35	7:49	8:13
8:24	8:40	8:54	9:18
9:29	9:45	9:59	10:23
10:34	10:50	11:04	11:28
11:39	11:55	12:09	12:33
12:44	1:00	1:14	1:38
1:49	2:05	2:19	2:43
2:54	3:10	3:24	3:48
3:59	4:15	4:29	4:53
5:04	5:20	5:34	5:58
6:09	6:25	6:39	7:03
7:14	7:29	7:42	8:05
8:29	8:44	8:57	9:20
9:51	10:06	10:18	10:41

SATURDAY: Westbound
TO: La Habra

Brea Mall	Fullerton Transportation Center	Harbor & Imperial	Beach & La Habra
5:11	5:33	5:48	6:04
6:18	6:41	6:57	7:14
7:23	7:46	8:02	8:19
8:28	8:51	9:07	9:24
9:33	9:56	10:12	10:29
10:38	11:01	11:17	11:34
11:43	12:06	12:22	12:39
12:48	1:11	1:27	1:44
1:53	2:16	2:32	2:49
2:58	3:21	3:37	3:54
4:03	4:26	4:42	4:59
5:08	5:31	5:47	6:04
6:13	6:36	6:52	7:09
7:21	7:43	7:58	8:14
8:26	8:48	9:03	9:19
9:36	9:58	10:13	10:29
10:56	11:18	11:33	11:49

SUNDAY and HOLIDAY: Eastbound
TO: Brea

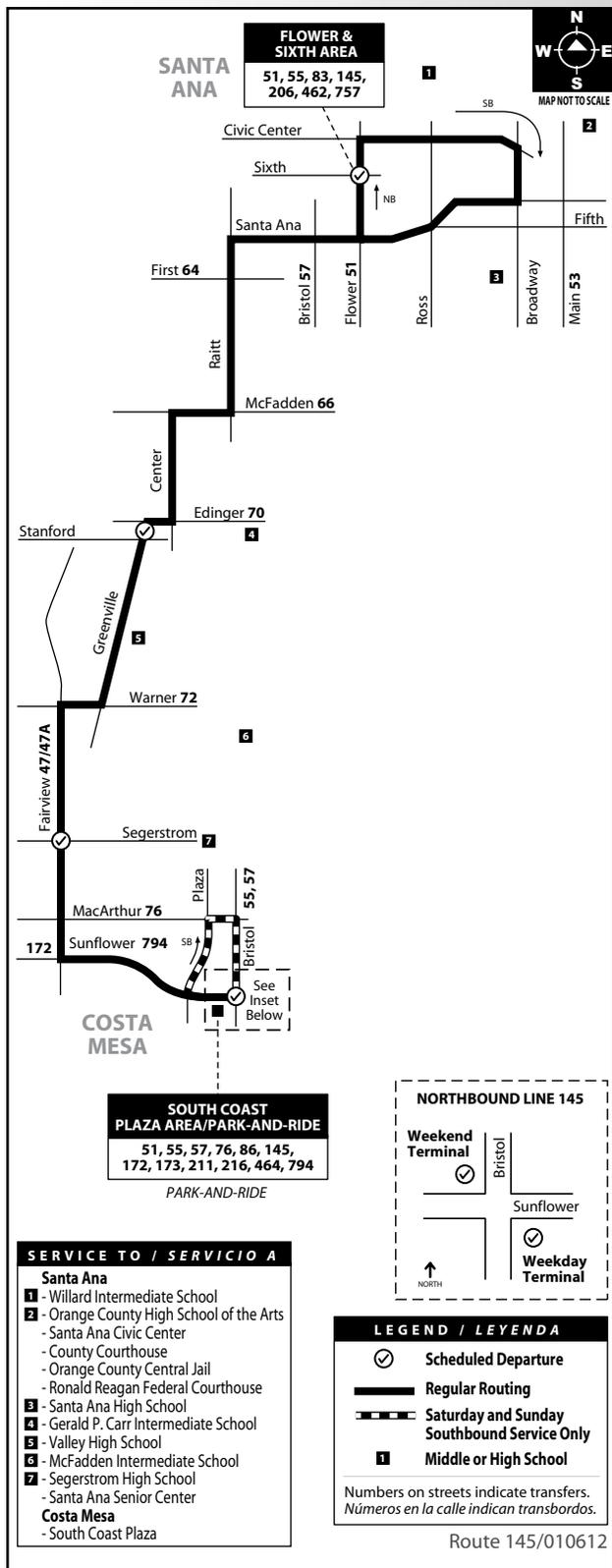
Beach & La Habra	Harbor & Imperial	Fullerton Transportation Center	Brea Mall
		5:46	6:08
6:14	6:30	6:44	7:08
7:19	7:35	7:49	8:13
8:24	8:40	8:54	9:18
9:29	9:45	9:59	10:23
10:34	10:50	11:04	11:28
11:39	11:55	12:09	12:33
12:44	1:00	1:14	1:38
1:49	2:05	2:19	2:43
2:54	3:10	3:24	3:48
3:59	4:15	4:29	4:53
5:04	5:20	5:34	5:58
6:09	6:25	6:39	7:03
7:14	7:29	7:42	8:05
8:52	9:07	9:20	9:43

SUNDAY and HOLIDAY: Westbound
TO: La Habra

Brea Mall	Fullerton Transportation Center	Harbor & Imperial	Beach & La Habra
5:26	5:49	6:05	6:22
6:18	6:41	6:57	7:14
7:23	7:46	8:02	8:19
8:28	8:51	9:07	9:24
9:33	9:56	10:12	10:29
10:38	11:01	11:17	11:34
11:43	12:06	12:22	12:39
12:48	1:11	1:27	1:44
1:53	2:16	2:32	2:49
2:58	3:21	3:37	3:54
4:03	4:26	4:42	4:59
5:08	5:31	5:47	6:04
6:13	6:36	6:52	7:09
7:21	7:43	7:58	8:14
8:19	8:41	8:56	9:12
9:45	10:06	10:20	10:37

Route 145

Santa Ana to Costa Mesa
via Raitt St / Greenville St / Fairview St



MONDAY - FRIDAY: Northbound TO: Santa Ana

Sunflower & Bristol	Fairview & Segerstrom	Edinger & Greenville	Flower & 6th
4:55	5:02	5:09	5:21
5:40	5:47	5:54	6:06
6:25	6:32	6:39	6:51
7:10	7:17	7:24	7:36
7:55	8:02	8:11	8:25
8:40	8:48	8:54	9:11
9:25	9:33	9:39	9:56
10:10	10:18	10:25	10:40
10:55	11:03	11:10	11:25
11:40	11:48	11:55	12:10
12:25	12:34	12:42	12:59
1:10	1:19	1:27	1:44
1:55	2:04	2:12	2:29
2:40	2:49	2:57	3:14
3:20	3:29	3:39	3:54
4:10	4:19	4:29	4:44
4:55	5:05	5:13	5:30
5:40	5:50	5:58	6:15
6:25	6:33	6:41	6:54
7:20	7:28	7:36	7:49
8:20	8:28	8:33	8:45
9:20	9:28	9:33	9:45

MONDAY - FRIDAY: Southbound TO: South Coast Plaza

Flower & 6th	Greenville & Stanford	Fairview & Segerstrom	Sunflower & Park Center
5:30	5:50	5:56	6:05
6:15	6:36	6:43	6:54
7:00	7:21	7:28	7:39
7:45	8:06	8:13	8:24
8:30	8:51	8:58	9:09
9:19	9:39	9:45	9:54
10:04	10:24	10:30	10:39
10:49	11:09	11:15	11:24
11:34	11:54	12:00	12:09
12:19	12:39	12:45	12:54
1:04	1:24	1:30	1:39
1:49	2:09	2:15	2:24
2:32	2:52	3:00	3:10
3:21	3:41	3:49	3:59
4:01	4:21	4:29	4:39
4:51	5:12	5:20	5:29
5:55	6:16	6:24	6:33
7:03	7:21	7:26	7:34
8:08	8:26	8:31	8:39
9:09	9:27	9:32	9:40

Santa Ana to Costa Mesa
via Raitt St / Greenville St / Fairview St

Route 145

SATURDAY: Northbound
TO: Santa Ana

Sunflower & Bristol	Fairview & Segerstrom	Edinger & Greenville	Flower & 6th
7:36	7:45	7:51	8:04
8:21	8:30	8:36	8:49
9:06	9:15	9:21	9:34
9:47	9:58	10:05	10:19
10:32	10:43	10:50	11:04
11:17	11:28	11:35	11:49
12:02	12:13	12:20	12:34
12:47	12:58	1:05	1:19
1:32	1:43	1:50	2:04
2:17	2:28	2:35	2:49
3:02	3:13	3:20	3:34
3:47	3:58	4:05	4:19
4:32	4:43	4:50	5:04
5:17	5:28	5:35	5:49
6:02	6:13	6:20	6:34

SATURDAY: Southbound
TO: South Coast Plaza

Flower & 6th	Greenville & Stanford	Fairview & Segerstrom	Sunflower & Bristol
8:15	8:31	8:38	8:49
9:00	9:16	9:23	9:34
9:45	10:05	10:12	10:24
10:30	10:50	10:57	11:09
11:15	11:35	11:42	11:54
12:00	12:20	12:27	12:39
12:45	1:05	1:12	1:24
1:30	1:50	1:57	2:09
2:15	2:35	2:42	2:54
3:00	3:20	3:27	3:39
3:45	4:05	4:12	4:24
4:30	4:50	4:57	5:09
5:15	5:35	5:42	5:54
6:00	6:17	6:23	6:32
6:45	7:02	7:08	7:17

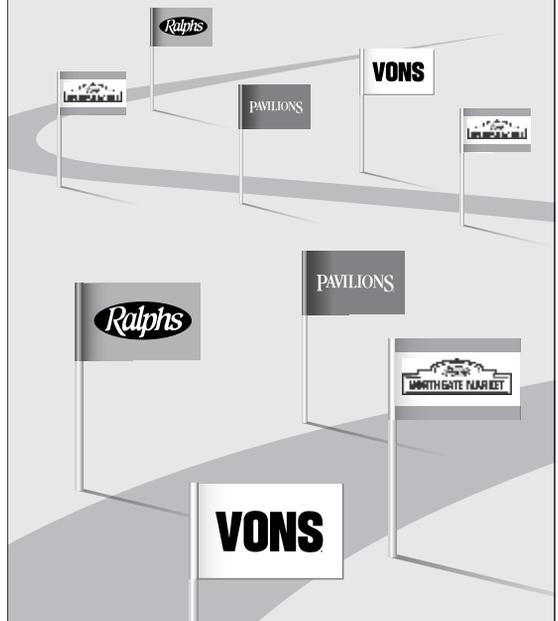
SUNDAY and HOLIDAY:
Northbound
TO: Santa Ana

Sunflower & Bristol	Fairview & Segerstrom	Edinger & Greenville	Flower & 6th
8:35	8:42	8:48	9:01
9:25	9:32	9:38	9:51
10:15	10:23	10:30	10:44
11:05	11:13	11:20	11:34
11:55	12:03	12:10	12:24
12:45	12:53	1:00	1:14
1:35	1:43	1:50	2:04
2:25	2:33	2:40	2:54
3:15	3:23	3:30	3:44
4:05	4:13	4:20	4:34
4:55	5:03	5:10	5:24

SUNDAY and HOLIDAY:
Southbound
TO: South Coast Plaza

Flower & 6th	Greenville & Stanford	Fairview & Segerstrom	Sunflower & Bristol
9:15	9:31	9:38	9:47
10:15	10:35	10:42	10:52
11:05	11:25	11:32	11:42
11:55	12:15	12:22	12:32
12:45	1:05	1:12	1:22
1:35	1:55	2:02	2:12
2:25	2:45	2:52	3:02
3:15	3:35	3:42	3:52
4:05	4:25	4:32	4:42
4:55	5:15	5:22	5:32
6:15	6:32	6:38	6:48

**Wherever you
get groceries
you can buy
your bus pass!**



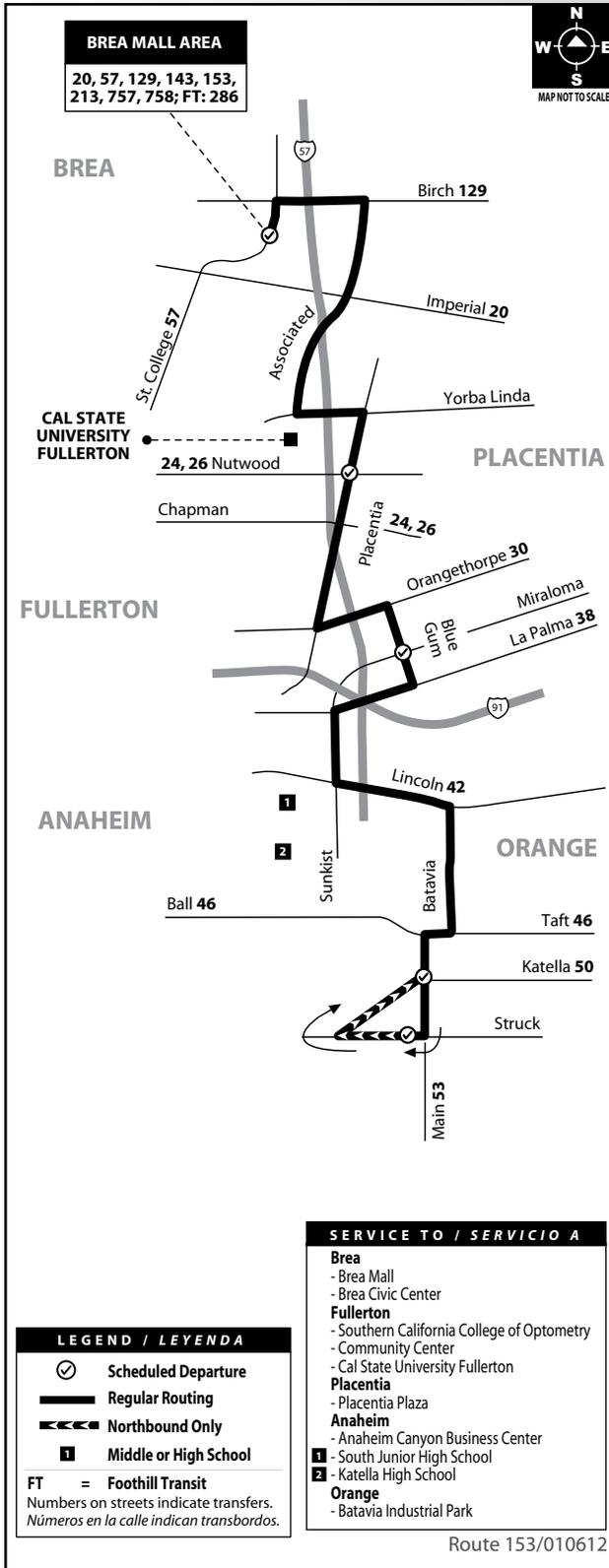
The math is quite simple. When you use a bus pass instead of paying cash you save money. And now you can pick one up wherever you buy groceries. Ralphs. Vons. Pavilions. Northgate Market. There are over 200+ locations. Surely there's one just around the corner from you!

For a list of locations, visit
octa.net/buyapass



Route 153

Brea to Orange via Placentia Ave



MONDAY - FRIDAY: Northbound TO: Brea

Struck & Main	Main & Katella	Blue Gum & Miraloma	Placentia & Nutwood	Brea Mall
5:13	5:15	5:32	5:41	6:02
6:25	6:28	6:46	6:55	7:17
7:26	7:30	7:48	7:58	8:20
8:30	8:34	8:51	9:00	9:23
9:30	9:33	9:49	9:58	10:21
10:30	10:33	10:49	10:59	11:21
11:30	11:33	11:50	12:01	12:23
12:30	12:33	12:48	12:59	1:21
1:28	1:31	1:48	2:01	2:25
2:29	2:33	2:50	3:02	3:25
3:31	3:35	3:52	4:04	4:27
4:33	4:37	4:54	5:06	5:29
5:39	5:43	5:58	6:08	6:30
6:39	6:42	6:55	7:04	7:25
7:39	7:41	7:54	8:02	8:22
8:43	8:45	8:58	9:06	9:26
9:43	9:45	9:58	10:06	10:26
10:34	10:36	10:48	10:55	11:12
11:36	11:38	11:50	11:57	12:14

MONDAY - FRIDAY: Southbound TO: Orange

Brea Mall	Placentia & Nutwood	Blue Gum & Miraloma	Main & Katella	Struck & Main
3:56	4:09	4:18	4:33	4:34
4:26	4:39	4:48	5:03	5:04
5:22	5:37	5:47	6:05	6:06
6:22	6:37	6:47	7:06	7:08
7:24	7:39	7:49	8:08	8:10
8:28	8:44	8:53	9:09	9:10
9:28	9:46	9:55	10:11	10:12
10:29	10:46	10:55	11:11	11:12
11:27	11:44	11:54	12:12	12:13
12:28	12:45	12:55	1:13	1:14
1:28	1:45	1:55	2:13	2:14
2:31	2:48	2:58	3:16	3:17
3:30	3:49	3:58	4:16	4:18
4:32	4:51	5:00	5:18	5:20
5:34	5:53	6:02	6:19	6:21
6:35	6:52	7:02	7:18	7:19
7:35	7:52	8:02	8:18	8:19
8:40	8:55	9:03	9:17	9:18
9:39	9:53	10:00	10:14	10:15
10:39	10:53	11:00	11:14	11:15
11:36	11:50	11:57	12:11	12:12

Route 153/010612

Brea to Orange
via Placentia Ave

Route 153

SATURDAY: Northbound
TO: Brea

Struck & Main	Main & Katella	Blue Gum & Miraloma	Placentia & Nutwood	Brea Mall
6:47	6:49	7:04	7:13	7:31
7:44	7:47	8:01	8:11	8:30
8:44	8:47	9:01	9:11	9:31
9:44	9:47	10:01	10:11	10:31
10:44	10:47	11:01	11:11	11:31
11:44	11:47	12:02	12:11	12:31
12:44	12:47	1:02	1:11	1:31
1:44	1:47	2:02	2:11	2:31
2:44	2:47	3:02	3:11	3:31
3:44	3:47	4:02	4:11	4:31
4:44	4:47	5:02	5:11	5:31
5:44	5:47	6:02	6:11	6:31
6:44	6:47	7:02	7:11	7:31
7:54	7:57	8:10	8:17	8:35
9:14	9:16	9:29	9:36	9:54

SATURDAY: Southbound
TO: Orange

Brea Mall	Placentia & Nutwood	Blue Gum & Miraloma	Main & Katella	Struck & Main
5:46	6:01	6:08	6:23	6:24
6:46	7:01	7:08	7:23	7:24
7:46	8:01	8:08	8:23	8:24
8:41	8:57	9:07	9:23	9:24
9:41	9:57	10:07	10:23	10:24
10:41	10:57	11:07	11:23	11:24
11:40	11:57	12:07	12:23	12:24
12:40	12:57	1:07	1:23	1:24
1:40	1:57	2:07	2:23	2:24
2:40	2:57	3:07	3:23	3:24
3:40	3:57	4:07	4:23	4:24
4:40	4:57	5:07	5:23	5:24
5:41	5:58	6:07	6:23	6:24
6:43	6:59	7:08	7:23	7:24
7:43	7:59	8:08	8:23	8:24
8:41	8:57	9:06	9:21	9:22

SUNDAY and HOLIDAY: Northbound
TO: Brea

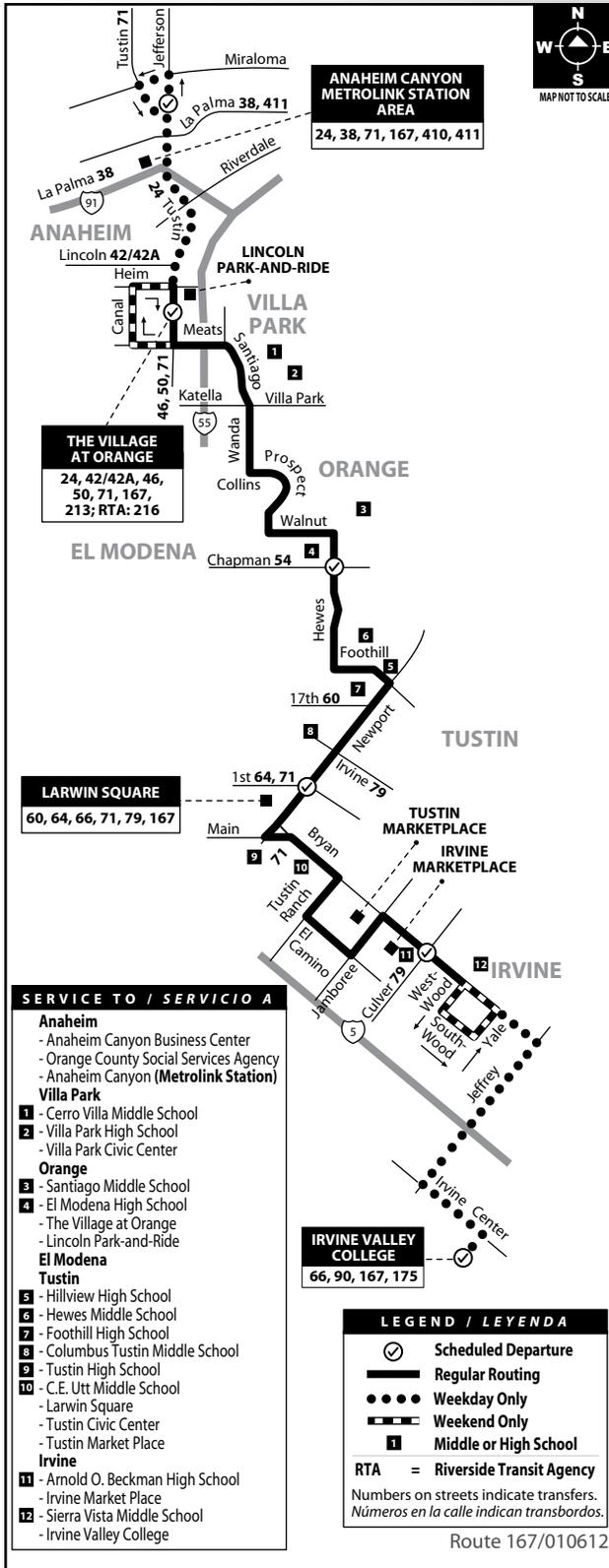
Struck & Main	Main & Katella	Blue Gum & Miraloma	Placentia & Nutwood	Brea Mall
6:26	6:28	6:42	6:51	7:09
7:36	7:38	7:52	8:01	8:19
8:38	8:41	8:56	9:06	9:26
9:38	9:41	9:56	10:06	10:28
10:38	10:41	10:56	11:06	11:28
11:38	11:41	11:56	12:06	12:28
12:38	12:41	12:56	1:06	1:28
1:38	1:41	1:56	2:06	2:28
2:38	2:41	2:56	3:06	3:28
3:38	3:41	3:56	4:06	4:28
4:38	4:41	4:56	5:06	5:28
5:38	5:41	5:56	6:05	6:25
6:38	6:40	6:54	7:02	7:19
7:41	7:43	7:57	8:05	8:22

SUNDAY and HOLIDAY: Southbound
TO: Orange

Brea Mall	Placentia & Nutwood	Blue Gum & Miraloma	Main & Katella	Struck & Main
7:30	7:46	7:55	8:12	8:13
8:37	8:53	9:02	9:19	9:20
9:37	9:53	10:02	10:19	10:20
10:37	10:53	11:02	11:19	11:20
11:37	11:54	12:03	12:19	12:20
12:37	12:54	1:03	1:19	1:20
1:37	1:54	2:03	2:19	2:20
2:37	2:54	3:03	3:19	3:20
3:37	3:54	4:03	4:19	4:20
4:37	4:54	5:03	5:19	5:20
5:39	5:56	6:04	6:19	6:20
6:41	6:57	7:05	7:19	7:20
7:46	8:02	8:10	8:24	8:25
9:00	9:18	9:25	9:39	9:40

Route 167

Anaheim to Irvine
via Tustin Ave / Hewes St / Bryan Ave



MONDAY - FRIDAY:
Northbound
TO: Larwin Square or Anaheim

Irvine Valley College	Bryan & Culver	Newport & 1st	Hewes & Chapman	The Village at Orange	Jefferson & Tustin
5:26	5:40	5:50	6:00	6:16	6:23
6:16	6:30	6:44	6:57	7:15	7:22
7:07	7:21	7:35	7:48	8:06	8:13
8:04	8:18	8:32	8:45	9:03	9:10
9:06	9:20	9:34	9:45	10:00	10:08
10:06	10:20	10:34	10:45	11:00	11:08
11:09	11:23	11:37	11:48	12:03	12:11
12:06	12:20	12:35	12:48	1:05	1:13
1:03	1:17	1:32	1:45	2:02	2:10
2:03	2:17	2:32	2:45	3:02	3:10
3:03	3:17	3:32	3:45	4:02	4:10
3:58	4:12	4:27	4:40	4:57	5:05
4:58	5:12	5:27	5:40	5:57	6:05
6:07	6:21	6:34	6:45	6:58	7:03
7:07	7:21	7:34	7:45	7:58	8:03

SAT, SUN AND HOLIDAY:
Northbound
TO: Orange

Bryan & Culver	Newport & 1st	Hewes & Chapman	The Village at Orange
9:07	9:20	9:32	9:49
10:06	10:19	10:31	10:48
11:05	11:18	11:30	11:47
12:04	12:17	12:29	12:46
1:03	1:21	1:32	1:51
2:03	2:21	2:32	2:51
3:03	3:21	3:32	3:51
4:05	4:21	4:31	4:50
5:06	5:22	5:32	5:51
6:12	6:27	6:37	6:54

MONDAY - FRIDAY:
Southbound
TO: Irvine

Jefferson & Tustin	The Village at Orange	Hewes & Chapman	Newport & 1st	Bryan & Culver	Irvine Valley College
5:57	6:07	6:22	6:32	6:46	6:57
6:42	6:55	7:15	7:27	7:46	7:55
7:49	7:59	8:15	8:28	8:44	8:53
8:49	8:59	9:15	9:28	9:44	9:53
9:55	10:05	10:21	10:34	10:50	10:59
10:49	10:59	11:15	11:28	11:44	11:53
11:52	12:02	12:18	12:28	12:43	12:52
12:52	1:02	1:18	1:28	1:43	1:52
1:45	1:57	2:13	2:26	2:42	2:51
2:41	2:53	3:09	3:22	3:38	3:47
3:42	3:54	4:10	4:23	4:39	4:48
4:47	4:59	5:15	5:28	5:44	5:53
5:47	5:59	6:15	6:28	6:44	6:53
6:51	7:02	7:15	7:25	7:37	7:46
7:51	8:02	8:15	8:25	8:37	8:46

SAT, SUN AND HOLIDAY:
Southbound
TO: Irvine

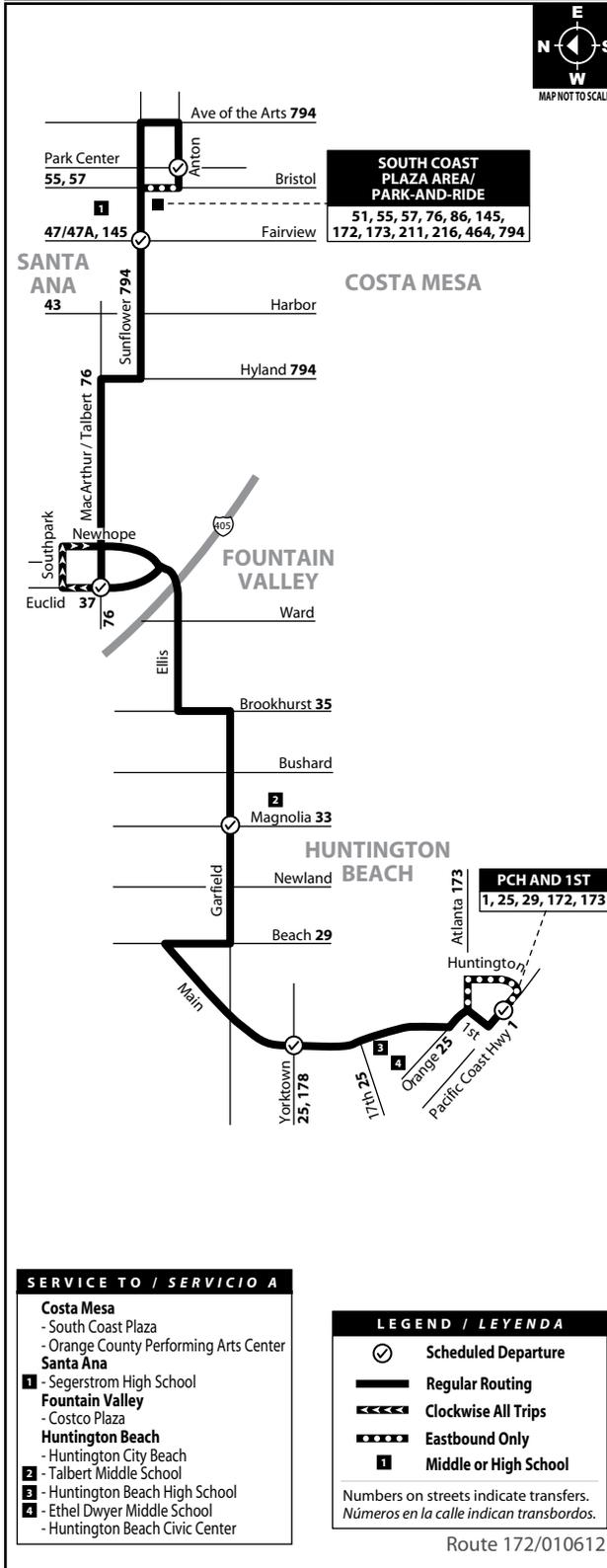
The Village at Orange	Hewes & Chapman	Newport & 1st	Bryan & Culver
9:00	9:15	9:26	9:45
10:00	10:15	10:26	10:45
11:00	11:15	11:26	11:45
12:00	12:16	12:27	12:48
1:00	1:16	1:27	1:48
2:00	2:16	2:27	2:48
3:00	3:16	3:27	3:48
4:00	4:16	4:27	4:48
5:00	5:16	5:27	5:48
6:05	6:21	6:32	6:53

NOTE: No weekend service.

NOTA: No hay servicio los fines de semana.

Huntington Beach to Costa Mesa via Main St / Garfield Ave / Ellis Ave / MacArthur Blvd / Sunflower St

Route 172



SERVICE TO / SERVICIO A

- Costa Mesa**
- South Coast Plaza
- Orange County Performing Arts Center
- Santa Ana**
1 - Segerstrom High School
- Fountain Valley**
- Costco Plaza
- Huntington Beach**
- Huntington City Beach
2 - Talbert Middle School
3 - Huntington Beach High School
4 - Ethel Dwyer Middle School
- Huntington Beach Civic Center

**MONDAY - FRIDAY: Eastbound
TO: Costa Mesa**

Pacific Coast Hwy & 1st	Main & Yorktown	Garfield & Magnolia	Euclid & Talbert ①	Sunflower & Fairview	Anton & Park Center
6:05	6:10	6:19	6:29	6:40	6:50
7:10	7:15	7:24	7:34	7:45	7:55
8:08	8:15	8:25	8:37	8:47	8:55
9:08	9:15	9:25	9:37	9:47	9:55
10:08	10:15	10:25	10:37	10:47	10:55
11:08	11:15	11:25	11:37	11:47	11:55
12:08	12:15	12:25	12:37	12:47	12:55
1:08	1:15	1:25	1:37	1:47	1:55
2:06	2:15	2:26	2:37	2:47	2:55
3:06	3:15	3:26	3:37	3:47	3:55
4:06	4:15	4:26	4:37	4:47	4:55
5:08	5:16	5:27	5:37	5:47	5:55
6:08	6:16	6:27	6:37	6:47	6:55
7:08	7:16	7:27	7:37	7:47	7:55

**MONDAY - FRIDAY: Westbound
TO: Huntington Beach**

Anton & Park Center	Sunflower & Fairview	Euclid & Talbert ①	Garfield & Magnolia	Main & Yorktown	Pacific Coast Hwy & 1st
7:05	7:14	7:21	7:35	7:47	7:57
8:05	8:14	8:21	8:35	8:47	8:57
9:05	9:14	9:21	9:35	9:47	9:57
10:05	10:14	10:21	10:35	10:47	10:57
11:05	11:14	11:22	11:39	11:50	12:00
12:05	12:14	12:22	12:39	12:50	1:00
1:05	1:14	1:22	1:39	1:50	2:00
2:05	2:14	2:22	2:39	2:50	3:00
3:05	3:14	3:22	3:39	3:50	4:00
4:05	4:16	4:26	4:40	4:50	5:02
5:05	5:16	5:26	5:40	5:50	6:02
6:05	6:14	6:21	6:32	6:40	6:50
7:05	7:14	7:21	7:32	7:40	7:50
8:05	8:14	8:21	8:32	8:40	8:50

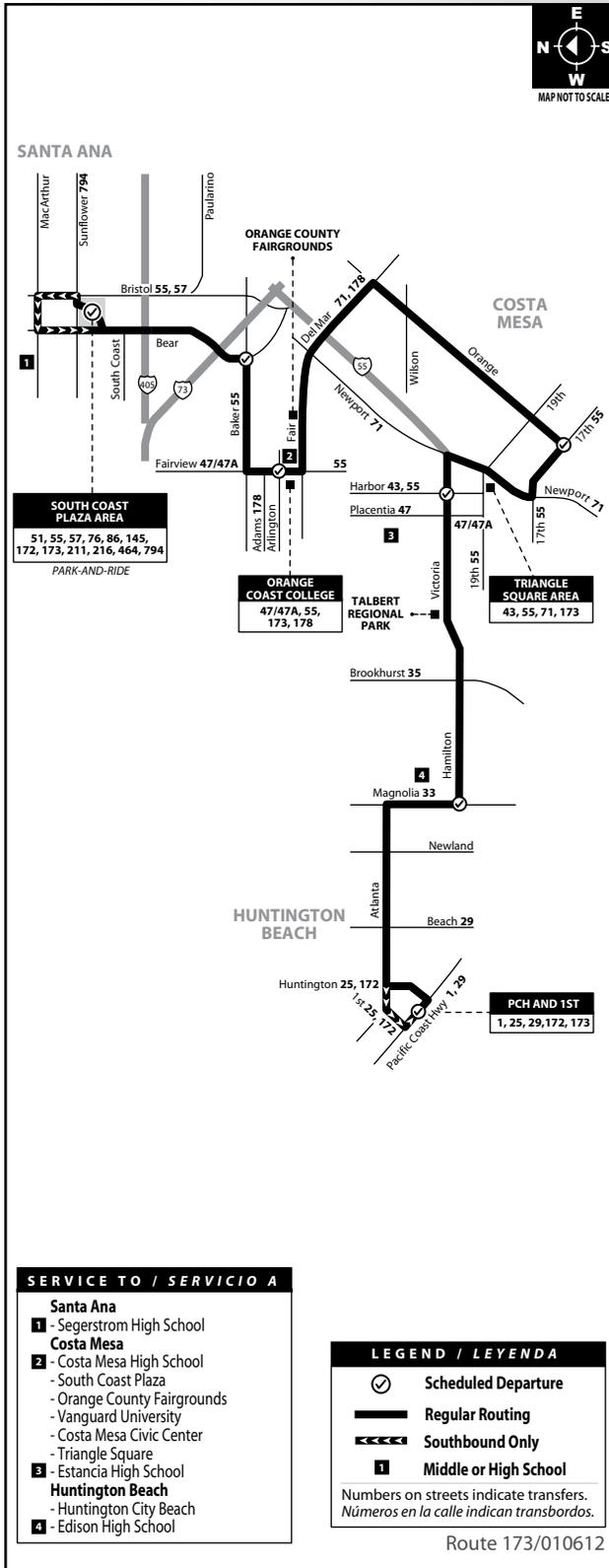
① Passengers heading to destinations north along Euclid should transfer to Route 37 at Euclid and Talbert.

Route 173

Huntington Beach to Costa Mesa
via Atlanta Ave / Hamilton Ave /
Victoria St / Orange Ave / Fair Dr / Bear St

NOTE: No weekend service.

NOTA: No hay servicio los
fines de semana.



MONDAY - FRIDAY: Northbound TO: South Coast Plaza

Pacific Coast Hwy & 1st	Hamilton & Magnolia	Victoria & Harbor	Orange & 17th	Fairview & Arlington	Bear & Baker	South Coast Plaza
5:57	6:04	6:14	6:21	6:34	6:39	6:45
6:42	6:49	6:59	7:06	7:19	7:24	7:30
7:23	7:31	7:41	7:51	8:04	8:09	8:15
8:08	8:16	8:26	8:36	8:49	8:54	9:00
8:53	9:01	9:11	9:21	9:34	9:39	9:45
9:38	9:46	9:56	10:06	10:19	10:24	10:30
10:25	10:33	10:41	10:51	11:06	11:13	11:19
11:10	11:18	11:26	11:36	11:51	11:58	12:04
11:55	12:03	12:11	12:21	12:36	12:43	12:49
12:40	12:48	12:56	1:06	1:21	1:28	1:34
1:25	1:33	1:41	1:51	2:06	2:13	2:19
2:10	2:18	2:26	2:36	2:51	2:58	3:04
2:55	3:03	3:11	3:21	3:36	3:43	3:49
3:43	3:49	3:57	4:06	4:21	4:28	4:34
4:28	4:34	4:42	4:51	5:06	5:13	5:19
5:13	5:19	5:27	5:36	5:51	5:58	6:04
5:58	6:04	6:12	6:21	6:33	6:37	6:43
6:43	6:49	6:57	7:06	7:18	7:22	7:28
7:28	7:34	7:42	7:51	8:03	8:07	8:13

MONDAY - FRIDAY: Southbound TO: Huntington Beach

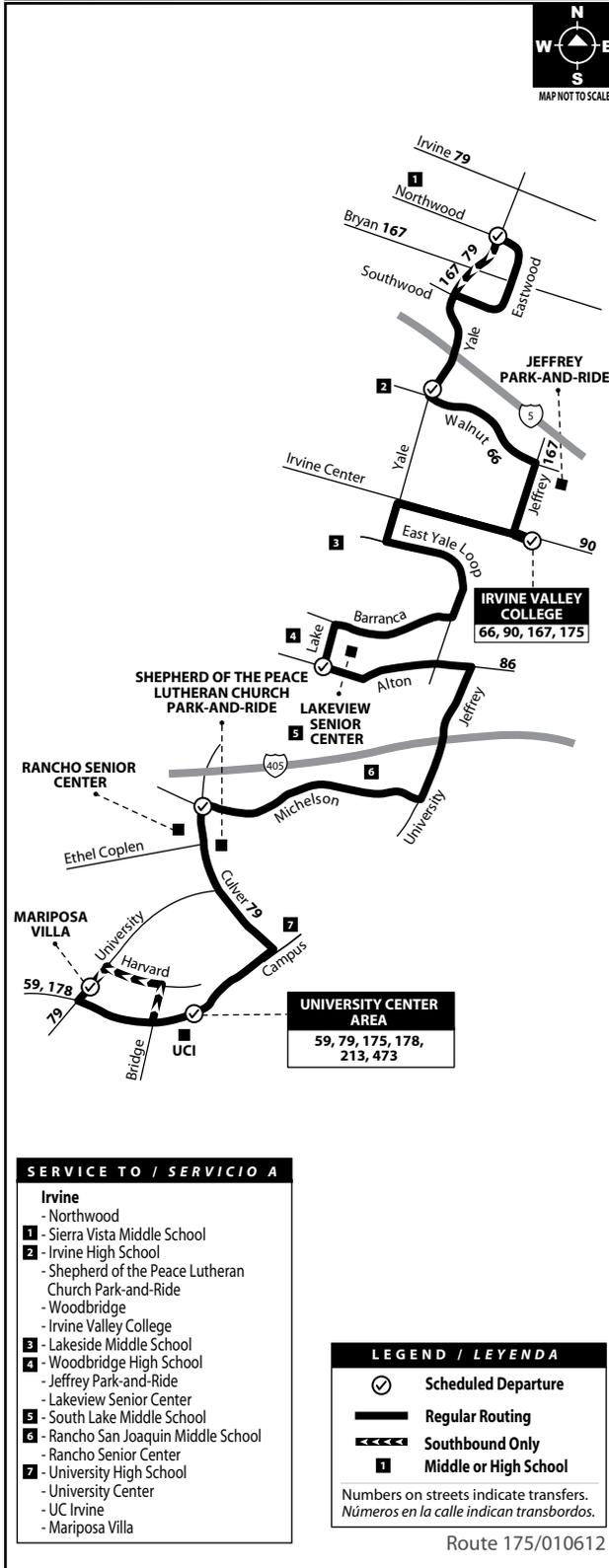
South Coast Plaza	Bear & Baker	Fairview & Arlington	Orange & 17th	Victoria & Harbor	Hamilton & Magnolia	Pacific Coast Hwy & 1st
5:30	5:40	5:45	5:59	6:09	6:17	6:27
6:15	6:25	6:30	6:44	6:54	7:02	7:12
7:00	7:10	7:15	7:29	7:39	7:47	7:57
7:45	7:55	8:00	8:14	8:24	8:32	8:42
8:30	8:40	8:45	8:59	9:09	9:17	9:27
9:15	9:25	9:30	9:44	9:54	10:02	10:12
10:00	10:10	10:15	10:29	10:39	10:47	10:57
10:45	10:55	11:00	11:14	11:24	11:33	11:43
11:28	11:40	11:45	11:59	12:09	12:18	12:28
12:13	12:25	12:30	12:44	12:54	1:03	1:13
12:58	1:10	1:15	1:29	1:39	1:48	1:58
1:41	1:53	2:00	2:14	2:24	2:33	2:43
2:26	2:38	2:45	2:59	3:09	3:18	3:28
3:11	3:23	3:30	3:44	3:54	4:03	4:13
3:56	4:08	4:15	4:29	4:39	4:48	4:58
4:44	4:57	5:02	5:14	5:23	5:31	5:40
5:29	5:42	5:47	5:59	6:08	6:16	6:25
6:14	6:27	6:32	6:44	6:53	7:01	7:10
6:59	7:12	7:17	7:29	7:38	7:46	7:55

NOTE: No weekend service.

NOTA: No hay servicio los fines de semana.

Irvine
via Yale Ave / Campus Dr

Route 175



MONDAY - FRIDAY: Northbound
TO: Northwood and Yale

Mariposa Villa	University Center	Culver & Michelson	Alton & Lake	Irvine Valley College	Yale & Sacramento	Northwood & Yale
7:05	7:08	7:20	7:33	7:46	7:54	8:02
8:10	8:13	8:25	8:38	8:51	8:59	9:07
9:20	9:23	9:35	9:48	10:01	10:09	10:17
10:30	10:33	10:45	10:58	11:11	11:19	11:27
11:40	11:44	11:58	12:11	12:24	12:33	12:42
12:50	12:54	1:06	1:19	1:33	1:41	1:49
2:00	2:04	2:16	2:29	2:43	2:51	2:59
2:41	2:44	3:03	3:19	3:30	3:39	3:47
3:10	3:14	3:27	3:40	3:54	4:03	4:11
4:20	4:24	4:37	4:50	5:04	5:13	5:21
5:30	5:34	5:47	6:00	6:14	6:23	6:31
6:40	6:45	6:58	7:10	7:22	7:29	7:37
7:50	7:53	8:04	8:14	8:25	8:32	8:40
8:48	8:51	9:02	9:12	9:23	9:30	9:38
9:48	9:50	9:59	10:08	10:18	10:24	10:31

MONDAY - FRIDAY: Southbound
TO: Mariposa Villa

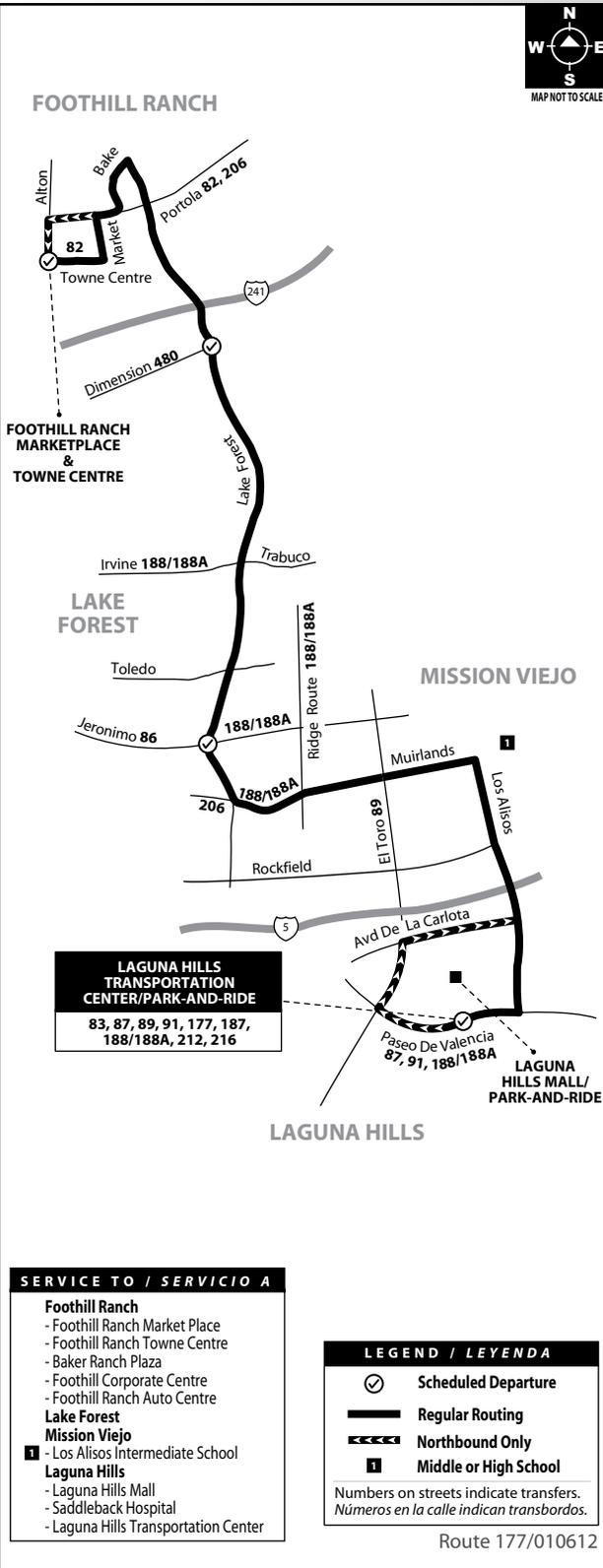
Northwood & Yale	Walnut & Yale	Irvine Valley College	Alton & Lake	Culver & Michelson	University Center	Mariposa Villa
6:02	6:09	6:15	6:28	6:39	6:50	6:55
7:00	7:08	7:16	7:31	7:44	7:53	8:00
8:10	8:18	8:26	8:41	8:54	9:03	9:10
9:20	9:28	9:36	9:51	10:04	10:13	10:20
10:34	10:41	10:49	11:03	11:14	11:23	11:30
11:44	11:51	11:59	12:13	12:24	12:33	12:40
12:52	12:58	1:06	1:21	1:34	1:43	1:50
2:02	2:08	2:16	2:31	2:44	2:53	3:00
3:06	3:13	3:22	3:38	3:52	4:03	4:10
4:16	4:23	4:32	4:48	5:02	5:13	5:20
5:35	5:42	5:49	6:03	6:15	6:24	6:30
6:45	6:52	6:59	7:13	7:25	7:34	7:40
7:50	7:57	8:04	8:16	8:27	8:34	8:40
8:56	9:01	9:08	9:18	9:27	9:34	9:40

S = Operates on school days only.

Route 177

Foothill Ranch to Laguna Hills

via Lake Forest Dr / Muirlands Blvd / Los Alisos Blvd



MONDAY - FRIDAY: Northbound TO: Foothill Ranch

Laguna Hills Transportation Center	Lake Forest & Jeronimo	Lake Forest & Dimension	Towne Centre & Alton
5:51	6:06	6:14	6:22
6:30	6:47	6:54	7:05
7:13	7:31	7:40	7:53
7:58	8:16	8:25	8:38
8:45	9:03	9:10	9:20
9:30	9:48	9:55	10:05
10:15	10:33	10:40	10:50
11:00	11:18	11:25	11:35
11:45	12:04	12:12	12:23
12:30	12:47	12:54	1:05
1:17	1:34	1:41	1:52
1:59	2:19	2:28	2:39
2:44	3:04	3:13	3:24
3:29	3:49	3:58	4:09
4:14	4:34	4:43	4:54
5:02	5:22	5:31	5:42
5:59	6:16	6:24	6:35

MONDAY - FRIDAY: Southbound TO: Laguna Hills Transportation Center

Towne Centre & Alton	Lake Forest & Dimension	Lake Forest & Jeronimo	Laguna Hills Transportation Center
5:52	5:59	6:05	6:16
6:35	6:45	6:52	7:05
7:20	7:29	7:38	7:53
8:06	8:15	8:24	8:39
8:51	9:00	9:07	9:18
9:36	9:45	9:53	10:06
10:21	10:30	10:38	10:51
11:06	11:15	11:23	11:36
11:51	12:00	12:08	12:21
12:36	12:47	12:56	1:12
1:21	1:32	1:40	1:54
2:06	2:17	2:25	2:39
2:51	3:02	3:10	3:24
3:36	3:47	3:55	4:09
4:20	4:32	4:42	4:57
5:05	5:17	5:27	5:42
5:51	6:01	6:08	6:23
6:37	6:47	6:54	7:09

Foothill Ranch to Laguna Hills
via Lake Forest Dr / Muirlands Blvd / Los Alisos Blvd

Route 177

SATURDAY:
Northbound
TO: Foothill Ranch


Laguna Hills Transportation Center	Lake Forest & Jeronimo	Lake Forest & Dimension	Towme Centre & Alton
8:00	8:16	8:23	8:31
9:40	9:56	10:03	10:11
11:20	11:39	11:46	11:54
1:00	1:19	1:26	1:34
2:40	2:58	3:05	3:14
4:20	4:38	4:45	4:53
6:00	6:18	6:25	6:33

SATURDAY:
Southbound
TO: Laguna Hills Transportation Center

Towme Centre & Alton	Lake Forest & Dimension	Lake Forest & Jeronimo	Laguna Hills Transportation Center
7:23	7:31	7:38	7:49
8:53	9:01	9:08	9:19
10:37	10:46	10:55	11:07
12:17	12:26	12:35	12:47
1:57	2:06	2:15	2:27
3:37	3:48	3:56	4:07
5:17	5:28	5:36	5:48
6:49	7:00	7:08	7:20

All buses.
All trains.
All day.

\$7



INTRODUCING THE OCLINK PASS!

Our new weekday OCLINK pass gives you unlimited rides on Metrolink trains and OCTA buses* to your favorite destinations within Orange County. Use your OCLINK pass to catch an Angels game, go antiquing in Orange, have dinner in Fullerton, or ride just about anywhere else in OC.

*Valid on all local fixed-route buses. Not valid on ACCESS and Express bus service.

OCLINK passes can be purchased:

1. Online at octa.net/OCLINK or call 714-560-5932
2. On all OCTA local fixed-route buses
3. At **Ralphs**, **VONS** and **PAVILIONS** supermarkets
4. At the OCTA Store in Orange
5. At Orange County Metrolink station ticket vending machines

If purchasing a prepaid pass, you must validate your ticket at a validating machine, located at all Metrolink stations, before boarding the train.



METROLINK
Expanded Service for Expanded Living



octa.net/OCLINK



SUNDAY and HOLIDAY:
Northbound
TO: Foothill Ranch

Laguna Hills Transportation Center	Lake Forest & Jeronimo	Lake Forest & Dimension	Towme Centre & Alton
8:00	8:16	8:23	8:31
9:41	9:57	10:04	10:12
10:58	11:17	11:24	11:32
12:18	12:37	12:44	12:52
1:38	1:57	2:04	2:12
2:59	3:17	3:24	3:32
4:19	4:37	4:44	4:52
6:00	6:18	6:25	6:33

SUNDAY and HOLIDAY:
Southbound
TO: Laguna Hills Transportation Center

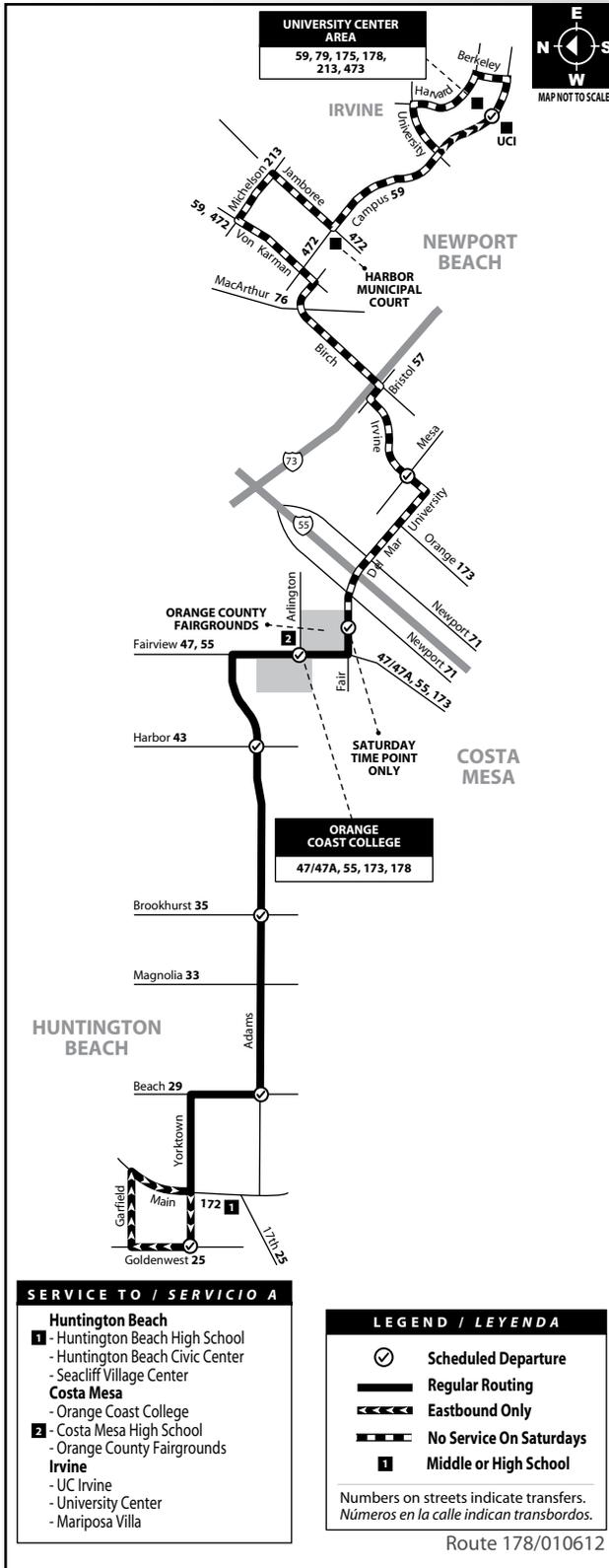
Towme Centre & Alton	Lake Forest & Dimension	Lake Forest & Jeronimo	Laguna Hills Transportation Center
7:23	7:31	7:38	7:49
9:06	9:14	9:21	9:32
10:26	10:35	10:44	10:56
11:46	11:55	12:04	12:16
1:06	1:15	1:24	1:36
2:26	2:37	2:45	2:57
3:46	3:57	4:05	4:17
5:06	5:17	5:25	5:37
6:49	7:00	7:08	7:20

Route 178

Huntington Beach to Irvine
via Adams Ave / Birch St /
Campus Dr

NOTE: This route operates short turn trips on Saturdays only. No Sunday service.

NOTA: Esta ruta opera a su vez los viajes cortos únicamente los sábados. No hay servicio los domingos.



MONDAY - FRIDAY: Eastbound TO: Irvine

Yorktown & Goldenwest	Adams & Beach	Adams & Brookhurst	Adams & Harbor	Fairview & Arlington	Irvine & Mesa	University Center
6:05	6:15	6:19	6:26	6:30	6:36	6:53
6:48	7:01	7:07	7:15	7:19	7:28	7:49
7:33	7:46	7:52	8:00	8:04	8:13	8:34
8:18	8:31	8:37	8:45	8:49	8:58	9:16
9:05	9:17	9:22	9:30	9:34	9:42	10:03
9:50	10:02	10:07	10:15	10:19	10:27	10:45
10:40	10:52	10:57	11:05	11:09	11:17	11:35
11:45	11:57	12:02	12:10	12:14	12:22	12:40
12:50	1:02	1:07	1:15	1:19	1:27	1:45
1:55	2:07	2:12	2:20	2:24	2:32	2:50
3:00	3:12	3:18	3:25	3:28	3:37	3:58
3:45	3:57	4:03	4:10	4:13	4:22	4:43
4:33	4:45	4:51	4:58	5:01	5:10	5:31
5:21	5:33	5:39	5:46	5:49	5:58	6:19
6:09	6:21	6:26	6:32	6:36	6:43	7:01
7:10	7:21	7:26	7:31	7:35	7:42	7:58
8:15	8:24	8:29	8:34	8:38	8:45	8:59
9:11	9:20	9:25	9:30	9:34	9:41	9:55
10:06	10:14	10:18	10:23	10:26	10:31	10:43

MONDAY - FRIDAY: Westbound TO: Huntington Beach

University Center	Irvine & Mesa	Fairview & Arlington	Adams & Harbor	Adams & Brookhurst	Adams & Beach	Yorktown & Goldenwest
5:50	6:07	6:14	6:19	6:25	6:29	6:34
6:31	6:52	6:59	7:04	7:10	7:17	7:23
7:16	7:37	7:44	7:49	7:55	8:02	8:08
7:58	8:21	8:29	8:34	8:41	8:47	8:53
8:43	9:06	9:14	9:19	9:26	9:32	9:38
9:36	9:59	10:07	10:12	10:19	10:25	10:31
10:40	11:03	11:11	11:16	11:23	11:29	11:35
11:44	12:07	12:15	12:20	12:27	12:33	12:39
12:49	1:12	1:20	1:25	1:32	1:38	1:44
1:54	2:17	2:25	2:30	2:37	2:43	2:49
2:34	2:59	3:08	3:14	3:21	3:29	3:36
3:22	3:47	3:56	4:02	4:09	4:17	4:24
4:10	4:35	4:44	4:50	4:57	5:05	5:12
4:52	5:24	5:33	5:38	5:45	5:53	6:00
6:06	6:29	6:37	6:42	6:49	6:55	7:01
7:10	7:33	7:41	7:46	7:53	7:59	8:05
8:07	8:30	8:38	8:43	8:50	8:56	9:02
9:12	9:32	9:38	9:41	9:46	9:51	9:56
10:08	10:28	10:34	10:37	10:42	10:47	10:52

NOTE: This route operates short turn trips on Saturdays only. No Sunday service.

NOTA: Esta ruta opera a su vez los viajes cortos únicamente los sábados. No hay servicio los domingos.

Huntington Beach to Irvine
via Adams Ave / Birch St /
Campus Dr

Route 178

SATURDAY: Eastbound
TO: Costa Mesa

Yorktown & Goldenwest	Adams & Beach	Adams & Brookhurst	Adams & Harbor	Fairview & Arlington	Fair Drive & Fairground Entrance
8:20	8:29	8:35	8:40	8:43	8:49
9:01	9:12	9:19	9:25	9:28	9:35
9:43	9:55	10:03	10:10	10:13	10:22
10:28	10:40	10:48	10:55	10:58	11:07
11:13	11:25	11:33	11:40	11:43	11:52
11:58	12:10	12:18	12:25	12:28	12:37
12:43	12:55	1:03	1:10	1:13	1:22
1:28	1:40	1:48	1:55	1:58	2:07
2:13	2:25	2:33	2:40	2:43	2:52
2:58	3:10	3:18	3:25	3:28	3:37
3:47	3:59	4:05	4:10	4:13	4:22

SATURDAY: Westbound
TO: Huntington Beach

Fair Drive & Fairground Entrance	Fairview & Arlington	Adams & Harbor	Adams & Brookhurst	Adams & Beach	Yorktown & Goldenwest
9:05	9:07	9:12	9:19	9:24	9:30
9:48	9:51	9:57	10:03	10:11	10:17
10:33	10:36	10:42	10:48	10:56	11:02
11:18	11:21	11:27	11:33	11:41	11:47
12:03	12:06	12:12	12:18	12:26	12:32
12:48	12:51	12:57	1:03	1:11	1:17
1:33	1:36	1:42	1:48	1:56	2:02
2:18	2:21	2:27	2:33	2:41	2:47
3:03	3:06	3:12	3:18	3:26	3:32
3:48	3:51	3:57	4:03	4:11	4:17

When's
your next
bus?

OCTAGO
knows.

*¿ Cuando
llegará
el siguiente
autobús?*

OCTAGO
sabe.



OCTAGO (628246)



bus (space) stop # (space) route #
(example: bus 2912 33)

bus (espacio) stop # (espacio) # de ruta
(por ejemplo: bus 2912 33)



The next three scheduled arrival times at your stop.

Los próximos tres tiempos programados que el autobús llegará a su parada.



For more details, visit www.octa.net/octago.
Para más información, visite www.octa.net/octago.

Times provided are scheduled and are not "real time".

Los horarios proporcionados son los que son programados y no son en "tiempo real".

Msg & data rates may apply.
Tarifas de mensajería de texto pueden aplicarse.

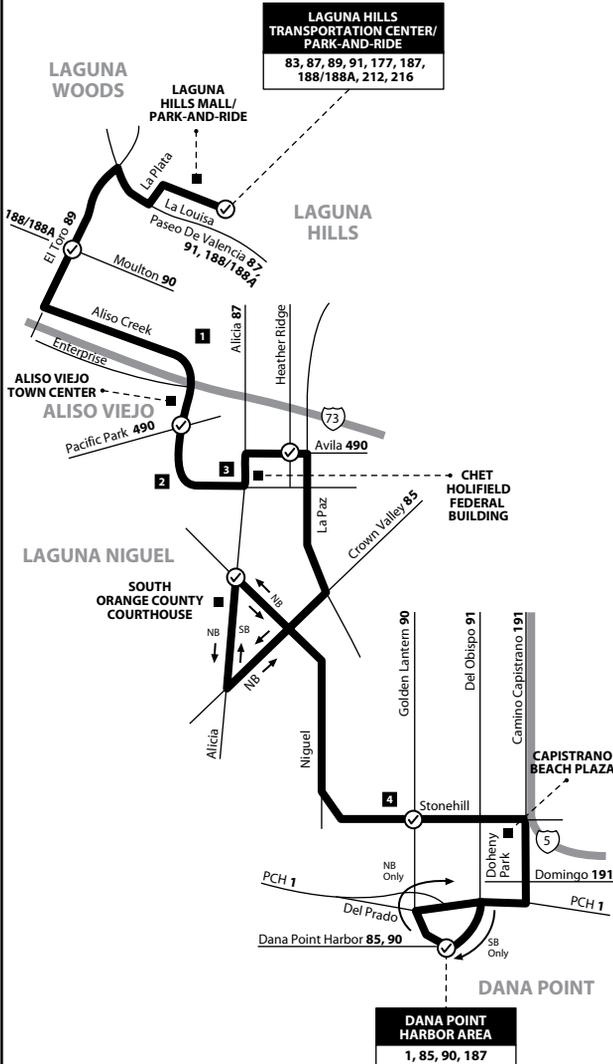


Route 187

Laguna Hills to Dana Point via El Toro Rd / Aliso Creek Rd / Niguel Rd

NOTE: No weekend service.

NOTA: No hay servicio los fines de semana.



- SERVICE TO / SERVICIO A**
- Laguna Hills**
 - Laguna Hills Mall
 - Laguna Hills Transportation Center
 - Laguna Woods**
 - Aliso Viejo**
 - Aliso Viejo Town Center
 - Pacific Park Business Park
 - 1** - Aliso Viejo Middle School
 - 2** - Don Juan Avila Middle School
 - 3** - Aliso Niguel High School
 - Laguna Niguel**
 - Marketplace at Laguna Niguel
 - Chet Holifield Federal Building
 - South Orange County Courthouse
 - Dana Point**
 - Dana Hills High School
 - Capistrano Beach Plaza

LEGEND / LEYENDA

- Scheduled Departure
- Regular Routing
- Middle or High School

Numbers on streets indicate transfers.
Números en la calle indican transbordos.

Route 187/010612

MONDAY - FRIDAY: Northbound TO: Laguna Hills Transportation Center

Golden Lantern & Dana Point Harbor	Stonehill & Golden Lantern	Alicia & Niguel	Avila & Heather Ridge	Aliso Creek & Pacific Park	El Toro & Moulton	Laguna Hills Transportation Center
5:40	5:50	6:01	6:10	6:16	6:29	6:35
6:18	6:28	6:40	6:51	6:57	7:10	7:17
7:00	7:10	7:22	7:33	7:39	7:52	7:59
8:00	8:10	8:22	8:33	8:39	8:52	8:59
2:06	2:19	2:33	2:47	2:54	3:09	3:18
2:46	2:59	3:13	3:27	3:34	3:49	3:58
3:14	3:26	3:40	3:53	3:59	4:13	4:20
4:17	4:31	4:41	4:54	5:00	5:13	5:20
5:17	5:31	5:41	5:54	6:00	6:13	6:20

MONDAY - FRIDAY: Southbound TO: Dana Point

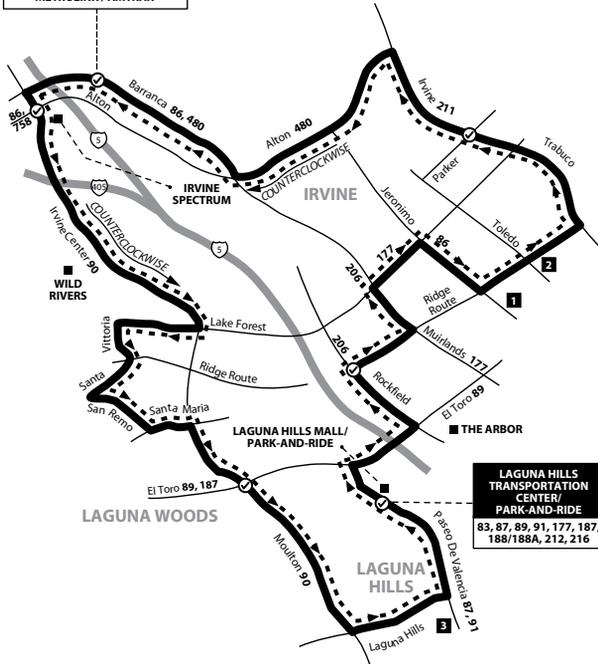
Laguna Hills Transportation Center	El Toro & Moulton	Aliso Creek & Pacific Park	Avila & Heather Ridge	Alicia & Niguel	Stonehill & Golden Lantern	Golden Lantern & Dana Point Harbor
6:15	6:22	6:35	6:41	6:54	7:06	7:16
6:45	6:52	7:05	7:11	7:24	7:36	7:46
7:27	7:35	7:49	7:56	8:07	8:21	8:30
8:09	8:17	8:31	8:38	8:49	9:03	9:12
2:55	3:05	3:19	3:26	3:38	3:50	4:00
3:27	3:37	3:51	3:58	4:10	4:22	4:32
4:03	4:13	4:27	4:34	4:46	4:58	5:08
4:29	4:39	4:53	5:00	5:12	5:24	5:34
5:30	5:40	5:56	6:04	6:15	6:24	6:34

Laguna Hills to Irvine
via Moulton Pkwy / Irvine Center Dr /
Alton Pkwy / Ridge Route

Route 188/188A



IRVINE STATION AREA
86, 188/188A, 211, 480, 758,
IRVINE SHUTTLE C & D,
METROLINK / AMTRAK



LAGUNA HILLS TRANSPORTATION CENTER/ PARK-AND-RIDE
83, 87, 89, 91, 177, 187,
188/188A, 212, 216

- SERVICE TO / SERVICIO A**
- Irvine
 - Irvine Station Area (Metrolink/Amtrak)
 - Irvine Spectrum
 - 1 - Serrano Intermediate School
 - 2 - El Toro High School
 - The Arbor
 - Laguna Hills
 - Laguna Hills Mall
 - Laguna Hills Transportation Center
 - 3 - Laguna Hills High School
 - Saddleback Hospital
 - Laguna Woods
 - Leisure World

- LEGEND / LEYENDA**
- Scheduled Departure
 - Regular Routing
 - Alternate Routing
 - Middle or High School
- Numbers on streets indicate transfers.
Números en la calle indican transbordos.

Route 188/010612

MONDAY - FRIDAY: Clockwise - 188
TO: Laguna Hills Transportation Center

Laguna Hills Transportation Center	Moulton & El Toro	Irvine Center & Alton	Irvine Station	Irvine & Parker	Rockfield & Ridge Route	Laguna Hills Transportation Center
5:25	5:36	5:49	5:53	6:01	6:14	6:25
6:10	6:21	6:34	6:39	6:49	7:05	7:14
6:58	7:09	7:22	7:29	7:39	7:55	8:04
7:40	7:51	8:04	8:09	8:19	8:35	8:44
8:30	8:45	9:04	9:10	9:18	9:32	9:41
3:10	3:26	3:45	3:51	3:59	4:13	4:22
3:55	4:07	4:22	4:27	4:38	4:55	5:06
4:40	4:52	5:07	5:12	5:23	5:40	5:51
5:30	5:42	5:57	6:02	6:13	6:30	6:41
6:30	6:42	6:56	7:02	7:09	7:23	7:34

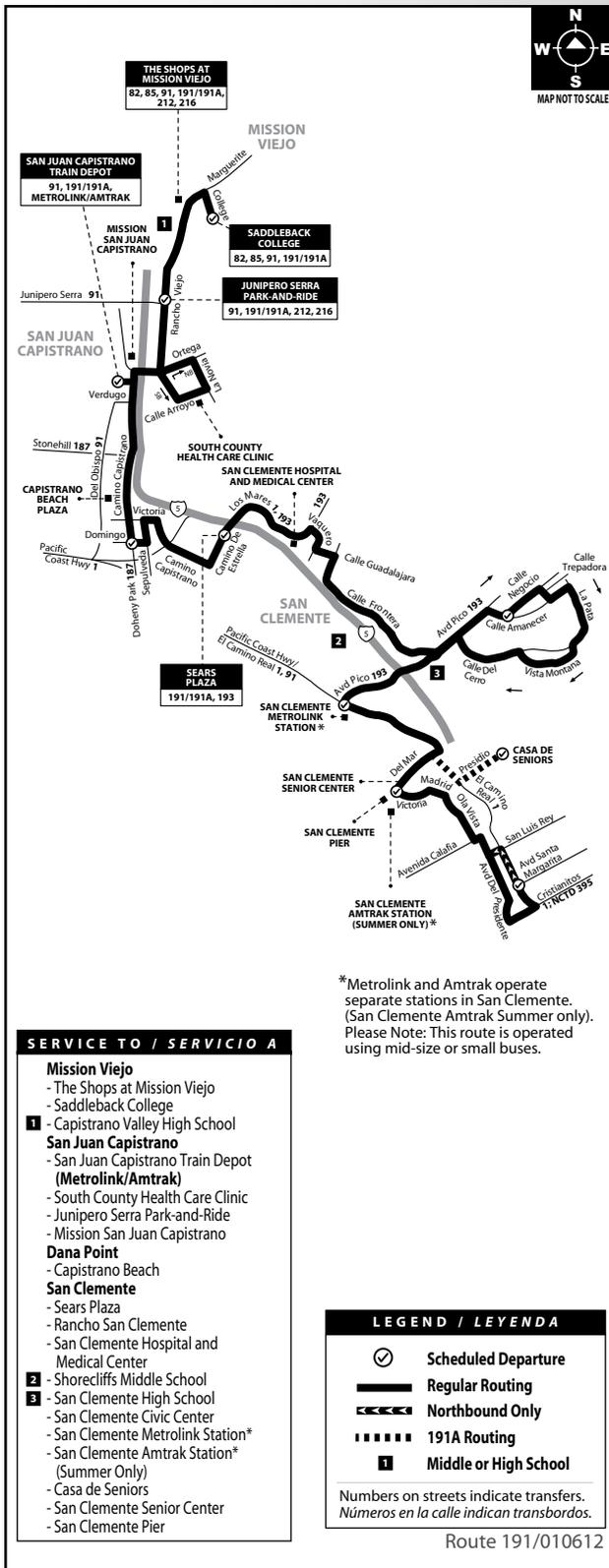
MONDAY - FRIDAY: Counterclockwise - 188A
TO: Laguna Hills Transportation Center

Laguna Hills Transportation Center	Rockfield & Ridge Route	Irvine & Parker	Irvine Station	Irvine Center & Alton	Moulton & El Toro	Laguna Hills Transportation Center
A 5:55	6:03	6:16	6:23	6:28	6:43	6:53
A 6:35	6:44	7:01	7:08	7:15	7:31	7:45
A 7:25	7:34	7:51	7:58	8:05	8:21	8:35
A 8:15	8:24	8:41	8:48	8:55	9:11	9:25
A 2:50	3:02	3:17	3:23	3:29	3:47	3:55
A 3:35	3:46	4:01	4:09	4:16	4:32	4:45
A 4:10	4:21	4:36	4:44	4:51	5:07	5:20
A 5:05	5:16	5:31	5:39	5:46	6:02	6:15
A 5:50	6:01	6:16	6:24	6:31	6:47	7:00
A 6:35	6:46	6:59	7:07	7:14	7:28	7:38

NOTE: No weekend service.
NOTA: No hay servicio los fines de semana.

Route 191/191A

Mission Viejo to San Clemente
via Rancho Viejo Rd / Camino Capistrano /
El Camino Real



MONDAY - FRIDAY: Northbound TO: Mission Viejo

El Camino Real & Avd Santa Margarita	San Clemente Pier	Casa de Seniors	San Clemente Metrolink Station	Calle Negocio & Calle Amanecer	Sears Plaza	Doheny Park & Domingo	San Juan Capistrano Train Station	Rancho Viejo & Junipero Serra	Saddleback College
6:00	6:09	6:19	6:24	6:47	6:55	7:05	7:17	7:28
6:30	6:39	6:49	6:59	7:22	7:30	7:40	7:51	8:02
7:00	7:09	7:19	7:29	7:52	8:00	8:10	8:21	8:32
7:25	7:34	7:44	7:54	8:17	8:25	8:35	8:46	8:57
8:00	8:09	8:18	8:26	8:36	8:59	9:07	9:17	9:28	9:39
9:00	9:10	9:19	9:27	9:49	9:56	10:06	10:19	10:30
9:52	10:02	10:11	10:19	10:27	10:49	10:56	11:06	11:19	11:30
11:00	11:10	11:19	11:27	11:49	11:56	12:06	12:19	12:30
11:52	12:02	12:11	12:19	12:26	12:49	12:56	1:06	1:19	1:30
1:00	1:09	1:17	1:26	1:49	1:56	2:07	2:20	2:31
1:52	2:01	2:10	2:17	2:26	2:49	2:56	3:07	3:20	3:31
S			2:50	3:00	3:24				
2:35	2:44	2:52	3:01	3:24	3:31	3:42	3:55	4:06
3:00	3:09	3:19	3:29	3:53	4:01	4:11	4:22	4:33
3:30	3:39	3:49	3:59	4:23	4:31	4:41	4:52	5:03
4:00	4:09	4:19	4:29	4:53	5:01	5:11	5:22	5:33
4:35	4:44	4:54	5:04	5:28	5:36	5:46	5:57	6:08
5:05	5:14	5:24	5:32	5:53	6:01	6:11	6:21	6:32
6:00	6:09	6:19	6:27	6:48	6:55	7:05	7:15	7:26

A = Trips operate via El Camino Real and Avenida Presidio serving the Casa de Seniors.
S = Operates on days San Clemente High School is in session.

*Metrolink and Amtrak operate separate stations in San Clemente. (San Clemente Amtrak Summer only). Please Note: This route is operated using mid-size or small buses.

SERVICE TO / SERVICIO A

Mission Viejo

- The Shops at Mission Viejo
- Saddleback College

1 - Capistrano Valley High School

- San Juan Capistrano Train Depot (Metrolink/Amtrak)
- South County Health Care Clinic
- Junipero Serra Park-and-Ride
- Mission San Juan Capistrano

Dana Point

- Capistrano Beach

San Clemente

- Sears Plaza
- Rancho San Clemente
- San Clemente Hospital and Medical Center

2 - Shorecliffs Middle School

- San Clemente High School
- San Clemente Civic Center
- San Clemente Metrolink Station*
- San Clemente Amtrak Station* (Summer Only)
- Casa de Seniors
- San Clemente Senior Center
- San Clemente Pier

LEGEND / LEYENDA

- ☑ Scheduled Departure
- Regular Routing
- ←←←← Northbound Only
- 191A Routing
- 1 Middle or High School

Numbers on streets indicate transfers.
Números en la calle indican transbordos.

Route 191/010612

Mission Viejo to San Clemente
*via Rancho Viejo Rd / Camino Capistrano /
 El Camino Real*

Route 191/191A

MONDAY - FRIDAY: Southbound
TO: San Clemente

SAT, SUN and HOLIDAY: Northbound
TO: Mission Viejo

	Saddleback College	Rancho Viejo & Junipero Serra	San Juan Capistrano Train Station	Domingo & Doherty Park	Sears Plaza	Calle Negocio & Calle Amanecer	San Clemente Metrolink Station	Casa de Seniors	San Clemente Pier	El Camino Real & Avd Santa Margarita
S	6:05	6:14	6:24	6:35	6:42	6:57	7:13	7:23	7:34
			6:45	6:56	7:03	7:18	7:34			
	6:40	6:49	6:59	7:10	7:17	7:32	7:48	7:58	8:09
	7:10	7:21	7:31	7:43	7:50	8:05	8:22	8:31	8:42
	7:40	7:51	8:01	8:13	8:20	8:35	8:52	9:01	9:12
A	8:10	8:21	8:31	8:43	8:50	9:05	9:22	9:31	9:42
	9:10	9:21	9:31	9:42	9:49	10:05	10:21	10:31	10:38	10:49
	10:10	10:21	10:31	10:42	10:49	11:05	11:21	11:29	11:40
A	11:10	11:21	11:31	11:42	11:49	12:05	12:21	12:31	12:38	12:49
	12:10	12:21	12:31	12:42	12:49	1:05	1:21	1:29	1:40
A	1:15	1:26	1:36	1:47	1:54	2:10	2:26	2:36	2:43	2:54
	2:00	2:10	2:21	2:33	2:40	2:57	3:14	3:25	3:36
	2:50	3:00	3:11	3:23	3:30	3:47	4:04	4:15	4:26
	3:20	3:30	3:41	3:53	4:00	4:17	4:34	4:45	4:56
	3:50	4:00	4:11	4:23	4:30	4:47	5:04	5:15	5:26
	4:20	4:32	4:43	4:55	5:02	5:17	5:32	5:41	5:52
	4:50	5:02	5:13	5:25	5:32	5:47	6:02	6:11	6:22
	5:20	5:31	5:41	5:52	5:59	6:12	6:27	6:36	6:47
	6:25	6:36	6:46	6:57	7:04	7:17	7:32	7:41	7:52

	El Camino Real & Avd Santa Margarita	San Clemente Pier	San Clemente Metrolink Station	Calle Negocio & Calle Amanecer	Sears Plaza	Doherty Park & Domingo	San Juan Capistrano Train Station	Rancho Viejo & Junipero Serra	Saddleback College
	6:06	6:15	6:24	6:32	6:53	7:00	7:08	7:19	7:29
	7:06	7:15	7:24	7:32	7:53	8:00	8:08	8:19	8:29
	8:06	8:15	8:24	8:32	8:53	9:00	9:08	9:19	9:29
	9:06	9:16	9:27	9:34	9:55	10:03	10:13	10:25	10:35
	10:06	10:16	10:27	10:34	10:55	11:03	11:13	11:25	11:35
	11:06	11:16	11:27	11:34	11:55	12:03	12:13	12:25	12:35
	12:06	12:16	12:27	12:34	12:55	1:03	1:13	1:25	1:35
	1:06	1:16	1:27	1:34	1:55	2:03	2:13	2:25	2:35
	2:06	2:16	2:27	2:34	2:55	3:03	3:13	3:25	3:35
	3:06	3:16	3:27	3:34	3:55	4:03	4:13	4:25	4:35
	4:06	4:15	4:25	4:32	4:52	5:00	5:10	5:21	5:30
	5:06	5:15	5:25	5:32	5:52	6:00	6:10	6:21	6:30
	6:06	6:15	6:25	6:32	6:52	7:00	7:10	7:21	7:30

 Operates Saturday Only.
 Unicamente Los Sabados.

A = Trips operate via El Camino Real and Avenida Presidio serving the Casa de Seniors.
S = Operates on days San Clemente High School is in session.

SAT, SUN and HOLIDAY: Southbound
TO: San Clemente

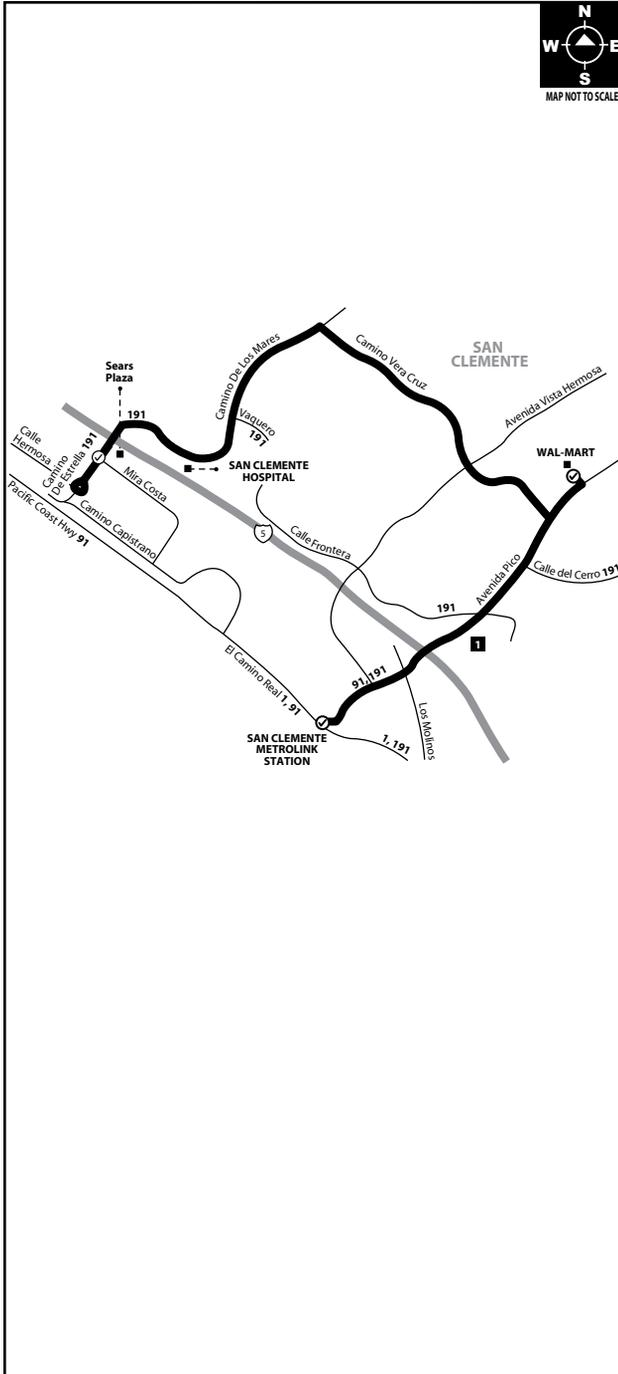
	Saddleback College	Rancho Viejo & Junipero Serra	San Juan Capistrano Train Station	Domingo & Doherty Park	Sears Plaza	Calle Negocio & Calle Amanecer	San Clemente Metrolink Station	San Clemente Pier	El Camino Real & Avd Santa Margarita
	6:20	6:29	6:39	6:48	6:56	7:09	7:23	7:32	7:42
	7:20	7:29	7:39	7:48	7:56	8:09	8:23	8:32	8:42
	8:20	8:30	8:41	8:52	8:59	9:14	9:28	9:38	9:49
	9:20	9:30	9:41	9:52	9:59	10:14	10:28	10:38	10:49
	10:20	10:30	10:41	10:52	10:59	11:14	11:28	11:38	11:49
	11:20	11:30	11:41	11:52	11:59	12:14	12:28	12:38	12:49
	12:20	12:30	12:41	12:52	12:59	1:14	1:28	1:38	1:49
	1:20	1:30	1:41	1:52	1:59	2:14	2:28	2:38	2:49
	2:20	2:30	2:41	2:52	2:59	3:14	3:28	3:38	3:49
	3:20	3:30	3:41	3:52	3:59	4:14	4:28	4:38	4:49
	4:20	4:30	4:41	4:52	4:59	5:14	5:28	5:38	5:49
	5:20	5:29	5:39	5:48	5:55	6:08	6:21	6:31	6:42
	6:20	6:29	6:39	6:48	6:55	7:08	7:21	7:31	7:42

Route 193

San Clemente
 via Camino de los mares /
 Camino Vera Cruz / Avenida Pico

NOTE: No weekend service.

NOTA: No hay servicio los
 fines de semana.



MONDAY - FRIDAY:
Northbound
TO: Sears Plaza

San Clemente Metrolink Station	Wal-Mart San Clemente	Sears Plaza
5:53	6:00	6:12
6:53	7:00	7:14
7:49	8:00	8:14
8:49	9:00	9:14
9:49	10:00	10:14
10:49	11:00	11:14
11:49	12:00	12:14
12:49	1:00	1:14
1:50	2:00	2:14
2:50	3:00	3:14
3:50	4:00	4:14
4:50	5:00	5:14
5:50	6:00	6:14
6:50	7:00	7:14

MONDAY - FRIDAY:
Southbound
TO: San Clemente Metrolink Station

Sears Plaza	Wal-Mart San Clemente	San Clemente Metrolink Station
6:18	6:30	6:37
7:18	7:30	7:37
8:18	8:30	8:37
9:15	9:30	9:39
10:15	10:30	10:39
11:15	11:30	11:39
12:15	12:30	12:39
1:15	1:30	1:39
2:15	2:30	2:39
3:15	3:30	3:39
4:15	4:30	4:39
5:15	5:30	5:39
6:15	6:30	6:39

SERVICE TO / SERVICIO A

San Clemente
 - Sears Plaza
 - San Clemente Hospital and Medical Center
 - Walmart/Plaza Pacifica
 1 - San Clemente High School
 - San Clemente Metrolink

LEGEND / LEYENDA

☑ Scheduled Departure
 — Regular Routing
 1 Middle or High School

Numbers on streets indicate transfers.
 Números en la calle indican transbordos.

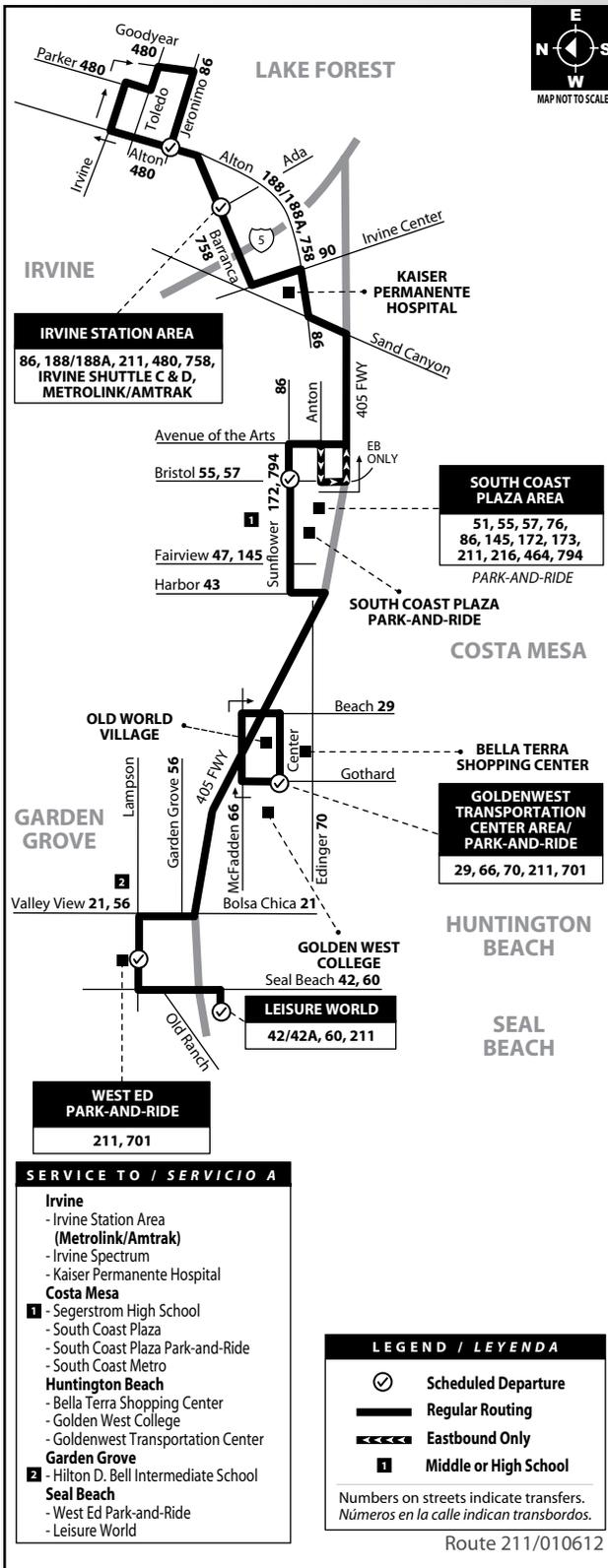
Route 193/010612

Route 211

Seal Beach to Irvine Express via 405 Fwy

NOTE: No weekend service.

NOTA: No hay servicio los fines de semana.



MONDAY - FRIDAY: Eastbound TO: Irvine

Leisure World	Lampson & West Ed Park-and-Ride	Goldenwest Transportation Center	Sunflower & Plaza	Barranca & Ada (F)	Jeromimo & Alton (F)
5:45	5:51	6:03	6:20	6:41	6:54
6:05	6:12	6:25	6:46	7:10	7:25
6:30	6:37	6:56	7:19	7:46	8:03

AM

F = Times are approximate.

MONDAY - FRIDAY: Westbound TO: Seal Beach

Jeromimo & Alton	Barranca & Ada	Sunflower & Plaza	Goldenwest Transportation Center (F)	Lampson & West Ed Park-and-Ride (F)	Leisure World (F)
4:05	4:17	4:45	5:13	5:33	5:42
4:35	4:48	5:18	5:53	6:07	6:24
5:05	5:18	5:48	6:19	6:38	6:50
5:35	5:47	6:13	6:37	6:53	7:03

PM

F = Times are approximate.

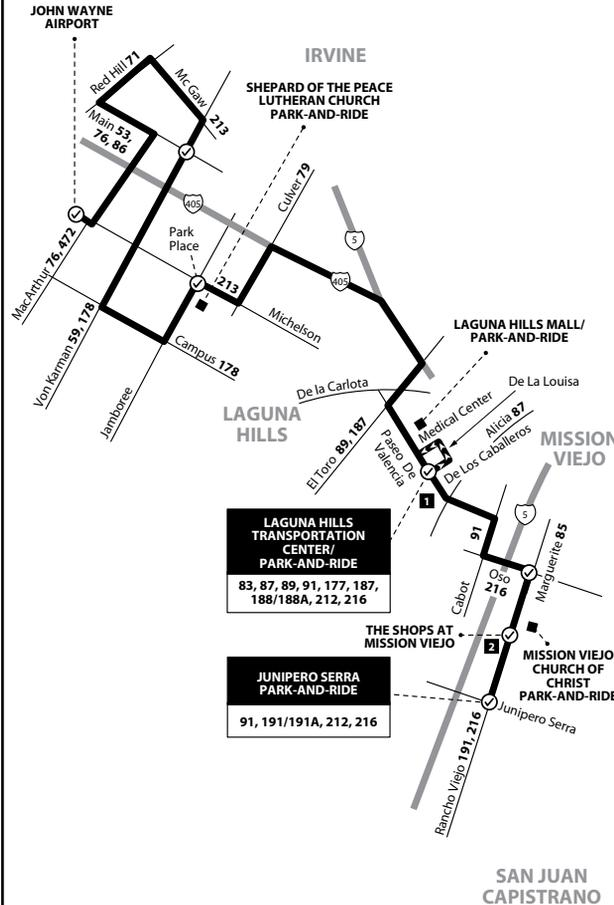
NOTE: No weekend service.

NOTA: No hay servicio los fines de semana.

Irvine to San Juan Capistrano Express

via 405 Fwy

Route 212



LAGUNA HILLS TRANSPORTATION CENTER/ PARK-AND-RIDE
83, 87, 89, 91, 177, 187, 188/188A, 212, 216

JUNIPERO SERRA PARK-AND-RIDE
91, 191/191A, 212, 216

SERVICE TO / SERVICIO A

- Irvine**
- Irvine Business Complex
 - Shepard of the Peace Lutheran Church Park-and-Ride
 - John Wayne Airport
- Laguna Hills**
- 1 - Laguna Hills High School
 - Laguna Hills Mall
 - Laguna Hills Transportation Center
- Mission Viejo**
- The Shops at Mission Viejo
 - Saddleback College
 - Mission Viejo Church of Christ Park-and-Ride
- 2 - Capistrano Valley High School
- San Juan Capistrano**
- Junipero Serra Park-and-Ride

LEGEND / LEYENDA

- Scheduled Departure
- Regular Routing
- Southbound Only
- Middle or High School

Numbers on streets indicate transfers.
Números en la calle indican transbordos.

Route 212/010612

MONDAY - FRIDAY: Northbound
TO: John Wayne Airport

Rancho Viejo & Junipero Serra	Shops at Mission Viejo	Oso & Marguerite	Laguna Hills Transportation Center	Park Place (F)	Von Karman & Main (F)	John Wayne Airport (Lower Level) (F)
5:51	6:00	6:04	6:15	6:35	6:44	6:55
6:26	6:35	6:42	6:50	7:10	7:19	7:30

AM

F = Times are approximate.

MONDAY - FRIDAY: Southbound
TO: San Juan Capistrano

John Wayne Airport (Lower Level)	Von Karman & Main	Park Place	Laguna Hills Transportation Center (F)	Marguerite & Oso (F)	Shops at Mission Viejo (F)	Rancho Viejo & Junipero Serra (F)
4:00	4:12	4:23	4:50	5:01	5:08	5:16
5:14	5:26	5:37	6:04	6:15	6:22	6:30

PM

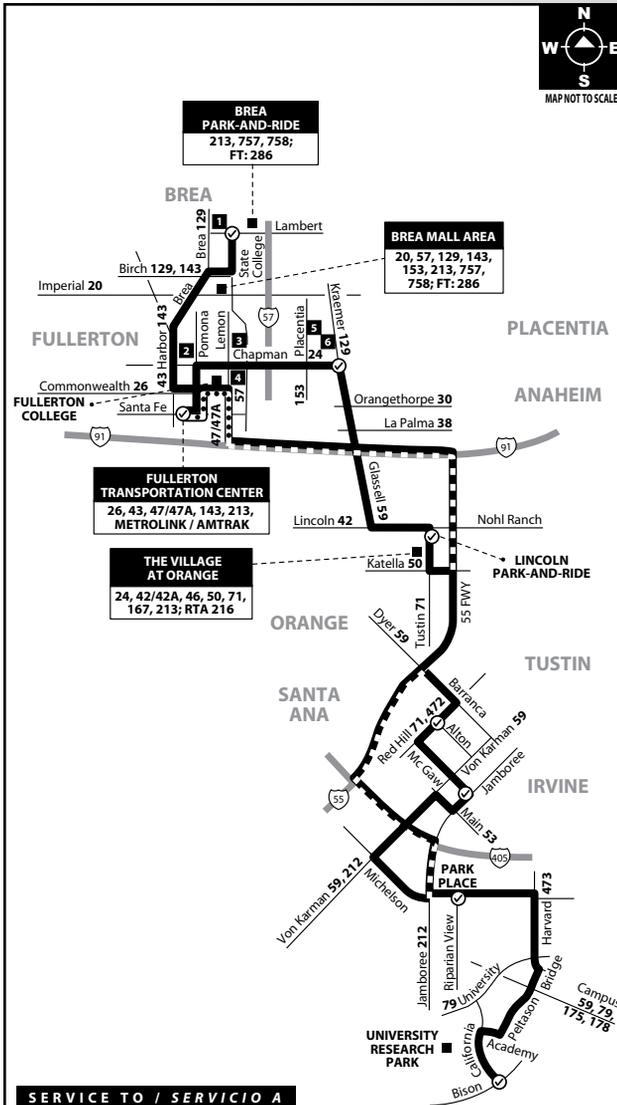
F = Times are approximate.

Route 213/213A

Brea to Irvine Express
via 55 Fwy

NOTE: No weekend service.

NOTA: No hay servicio los fines de semana.



- SERVICE TO / SERVICIO A**
- Brea**
 - Brea Park-and-Ride
 - 1 - Brea Junior High School
 - Brea Mall
 - Fullerton**
 - Fullerton College
 - 2 - Fullerton Union High School
 - 3 - Troy High School
 - 4 - Ladera Vista Junior High School
 - Fullerton Transportation Center (Metrolink/Amtrak)
 - Placentia**
 - 5 - Valencia High School
 - 6 - Kraemer Middle School
 - Anaheim**
 - Anaheim Canyon Business Center
 - Orange**
 - Lincoln Park-and-Ride
 - The Village at Orange
 - Irvine**
 - Irvine Business Complex
 - Park Place
 - UC Irvine
 - University Research Park

Route 213/010612

MONDAY - FRIDAY: Southbound TO: Irvine

State College & Lambert	Fullerton Transportation Center	Kraemer & Chapman	Tustin & Lincoln	Red Hill & Alton (F)	Jamboree & McGaw (F)	Park Place (F)	California & Bison (F)
5:22	5:39	5:49	6:04	6:27	6:35	6:47	6:59
5:50	6:07	6:18	6:33	6:56	7:04	7:16	7:28
6:13	6:30	7:10	7:22
6:20	6:37	6:48	7:03	7:26	7:34	7:46	7:58

AM

F = Times are approximate.

A = Operates alternate routing.

MONDAY - FRIDAY: Northbound TO: Brea

California & Bison	Park Place	McGaw & Jamboree	Red Hill & Alton	Lincoln & Tustin	Chapman & Kraemer	Fullerton Transportation Center (F)	State College & Lambert (F)
4:03	4:13	4:23	4:31	4:58	5:12	5:30	5:50
4:13	4:21	5:01	5:19
4:33	4:41	4:50	4:57	5:24	5:38	5:51	6:09
5:08	5:16	5:31	5:36	6:12	6:27	6:41	6:58

PM

F = Times are approximate.

A = Operates alternate routing.

**NOTE: Limited Stop Service.
No service on weekends.**

**NOTA: Servicio de paradas limitadas.
No hay servicio los fines de semana.**

San Juan Capistrano Express to Costa Mesa via 405 Fwy

Route 216



MONDAY - FRIDAY: Northbound TO: Costa Mesa

Rancho Viejo & Junipero Serra	Shops at Mission Viejo	Oso & Marguerite	Laguna Hills Transportation Center	Bristol & Anton (F)	Sunflower & Fairview (F)	Hyland & Scenic (F)	AM
6:36	6:42	6:49	7:00	7:20	7:24	7:38	

F = Times are approximate.

MONDAY - FRIDAY: Southbound TO: San Juan Capistrano

Hyland & Scenic	Sunflower & Fairview	Bristol & Town Center	Laguna Hills Transportation Center (F)	Marguerite & Oso (F)	Shops at Mission Viejo (F)	Rancho Viejo & Junipero Serra (F)	PM
4:35	4:42	4:47	5:13	5:28	5:35	5:46	

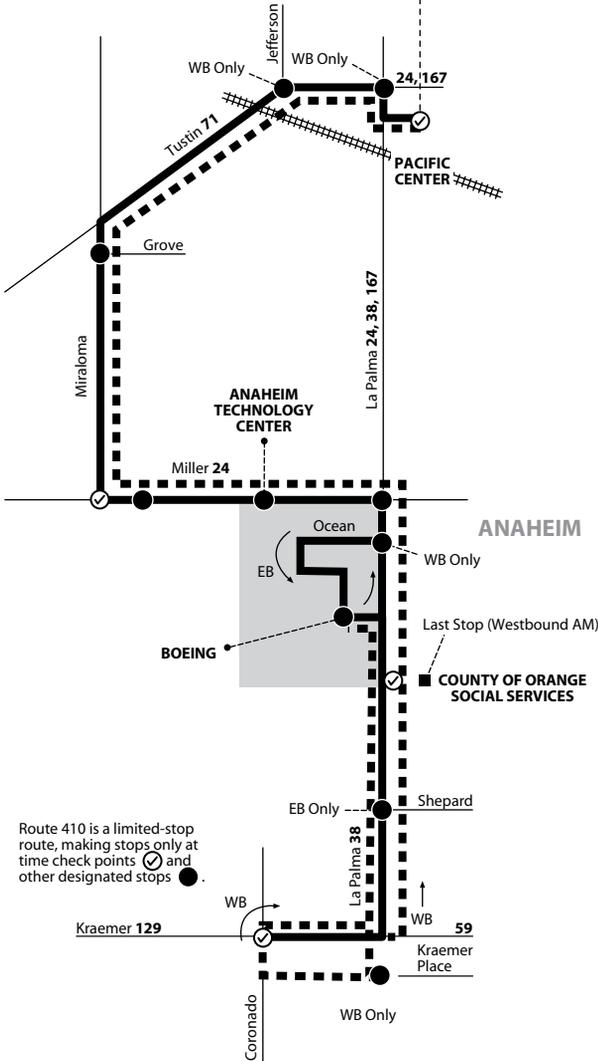
F = Times are approximate.

Route 410

Anaheim Canyon Metrolink Station to Anaheim
via Tustin Ave / La Palma Ave



ANAHEIM CANYON METROLINK STATION AREA
24, 38, 71, 167, 410, 411



SERVICIO TO / SERVICIO A
Anaheim
- Anaheim Canyon (Metrolink Station)
- Boeing
- Disc Manufacturing
- County of Orange Social Services
- SPM

LEGEND / LEYENDA
 Scheduled Departure
 Eastbound (PM Routing)
 Westbound (AM Routing)
 Numbers on streets indicate transfers.
 Números en la calle indican transbordos.

Route 410/010612

MONDAY - FRIDAY: Westbound
TO: Anaheim

Anaheim Canyon Metrolink Station	Miller & Miraloma (F)	Kraemer Place & La Palma (F)	Orange County Social Services (F)	
5:50	5:57	6:03	6:09	AM
6:22	6:29	6:35	6:41	
6:58	7:05	7:11	7:17	
8:09	8:16	8:22	8:28	

F = Times are approximate.

MONDAY - FRIDAY: Eastbound
TO: Anaheim Canyon Metrolink Station

Kraemer & Coronado	Orange County Social Services	Miller & Miraloma	Anaheim Canyon Metrolink Station	
4:13	4:17	4:22	4:28	PM
4:57	5:01	5:06	5:12	
5:32	5:36	5:41	5:47	

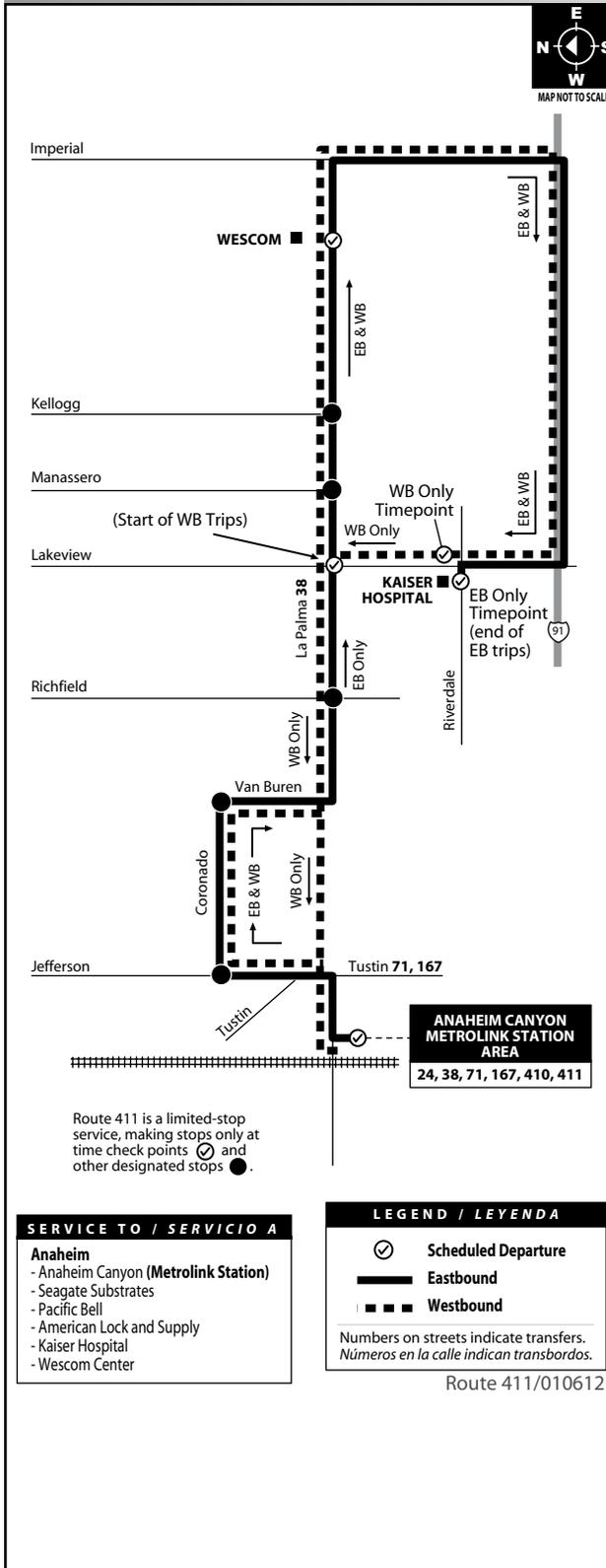
NOTE: Limited Stop Service. No service on weekends. No service on Memorial Day, Independence Day, Labor Day, Thanksgiving Day, Christmas Day or New Years Day.

NOTA: Servicio de paradas limitadas. No hay servicio los fines de semana. No hay servicio en Memorial Day, Independence Day, Labor Day, Thanksgiving Day, Christmas Day or New Years Day.

NOTE:
Stationlink buses are scheduled to meet selected trains, and can be boarded at selected stops along the route. In the morning, Stationlink buses are scheduled to depart when all passengers from the arriving train are on board. When meeting more than one train, Stationlink buses must wait for the last train's arrival before departing. In the afternoon, buses are scheduled to arrive a few minutes before the departing train to allow passengers adequate walking time to the platform. Stationlink passengers must present fare media to the coach operator each time they board the bus.

Anaheim Canyon Metrolink Station to Canyon Corporate Center via Coronado St / La Palma Ave

Route 411



MONDAY - FRIDAY: Eastbound TO: Canyon Corporate Center

Anaheim Canyon Metrolink Station	La Palma & Lakeview (F)	La Palma at Wescom Center (F)	Kaiser Hospital (F)	
6:22	6:31	6:36	6:45	AM
6:58	7:07	7:11	7:19	
8:09	8:18	8:22	8:30	

F = Times are approximate.

MONDAY - FRIDAY: Westbound TO: Anaheim Canyon Metrolink Station

La Palma & Lakeview	La Palma at Wescom Center	Kaiser Hospital	Anaheim Canyon Metrolink Station	
4:04	4:08	4:17	4:28	PM
4:48	4:52	5:01	5:12	
5:23	5:27	5:36	5:47	

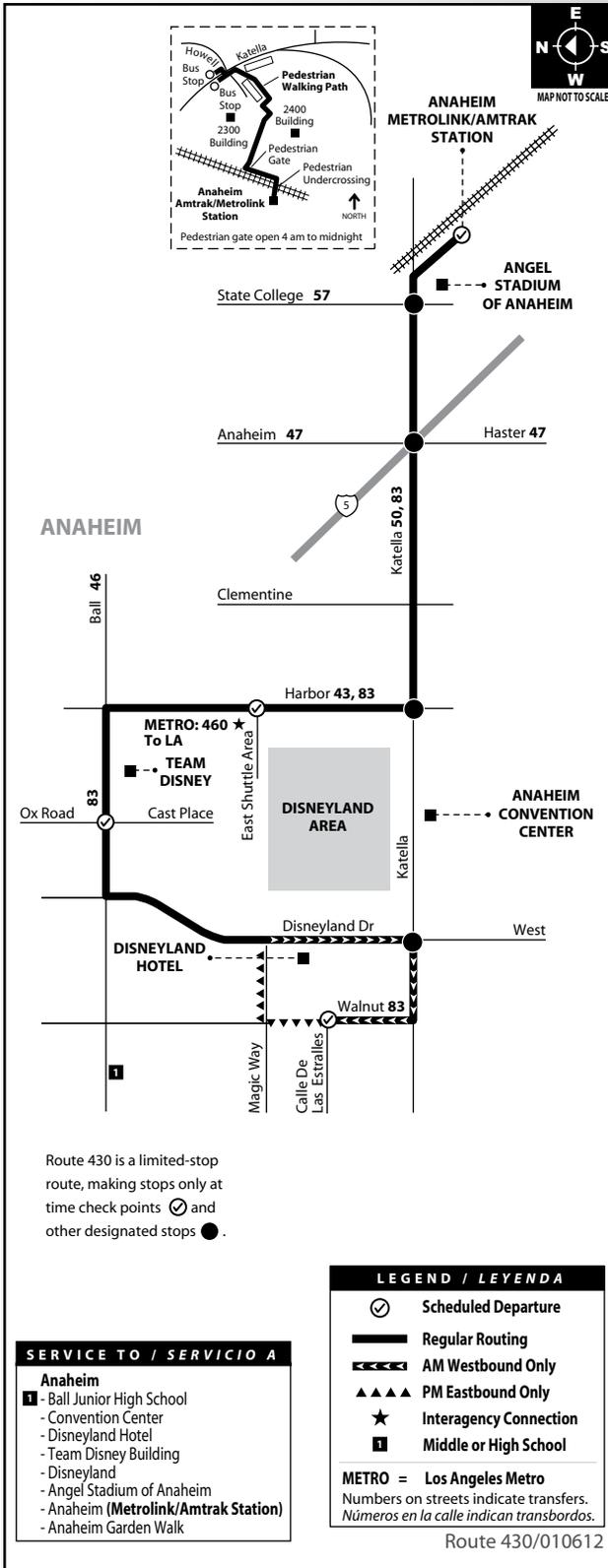
NOTE: Limited Stop Service. No service on weekends. No service on Memorial Day, Independence Day, Labor Day, Thanksgiving Day, Christmas Day or New Years Day.

NOTA: Servicio de paradas limitadas. No hay servicio los fines de semana. No hay servicio en Memorial Day, Independence Day, Labor Day, Thanksgiving Day, Christmas Day or New Years Day.

NOTE: Stationlink buses are scheduled to meet selected trains, and can be boarded at selected stops along the route. In the morning, Stationlink buses are scheduled to depart when all passengers from the arriving train are on board. When meeting more than one train, Stationlink buses must wait for the last train's arrival before departing. In the afternoon, buses are scheduled to arrive a few minutes before the departing train to allow passengers adequate walking time to the platform. Stationlink passengers must present fare media to the coach operator each time they board the bus.

Route 430

Anaheim Metrolink/Amtrak Station to
 Anaheim Resort Area
 via Katella Ave / Harbor Blvd / Ball Rd



MONDAY - FRIDAY: Westbound
TO: Anaheim Resort Area

Anaheim Amtrak/Metrolink Station	Harbor & East Shuttle Area (F)	Ball & Cast Place (F)	Walnut & Calle De Las Estrellas (F)	
6:26	6:36	6:40	6:48	AM
6:56	7:06	7:10	7:18	
7:28	7:38	7:42	7:50	
7:46	7:56	8:00	8:08	
8:27	8:37	8:41	8:49	
8:43	8:53	8:57	9:05	

F = Times are approximate.

MONDAY - FRIDAY: Eastbound
TO: Anaheim Metrolink/Amtrak Station

Walnut & Calle De Las Estrellas	Ball & Cast Place	Harbor & East Shuttle Area	Anaheim Amtrak/Metrolink Station	
3:35	3:40	3:44	3:58	PM
4:10	4:15	4:19	4:33	
4:45	4:50	4:54	5:08	
5:01	5:06	5:10	5:24	
5:55	6:00	6:04	6:18	

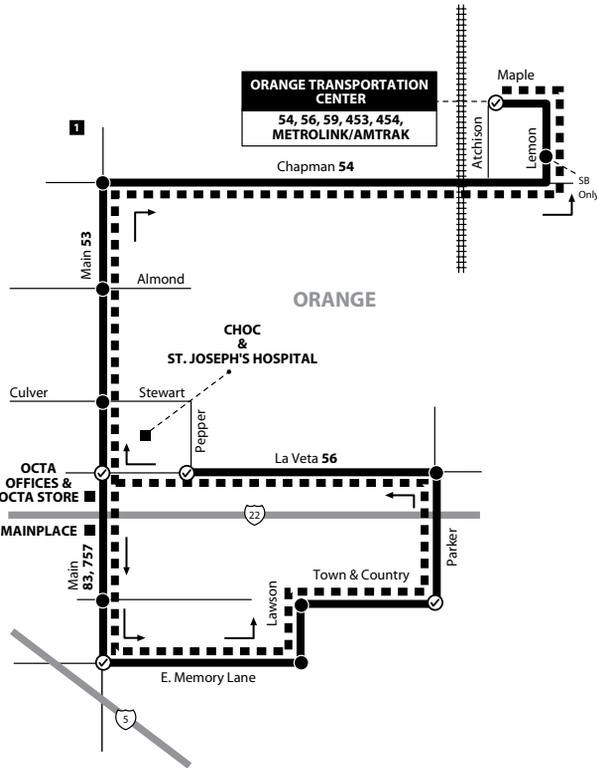
NOTE: Limited Stop Service. No service on weekends. No service on Memorial Day, Independence Day, Labor Day, Thanksgiving Day, Christmas Day or New Years Day.

NOTA: Servicio de paradas limitadas. No hay servicio los fines de semana. No hay servicio en Memorial Day, Independence Day, Labor Day, Thanksgiving Day, Christmas Day or New Years Day.

NOTE: Stationlink buses are scheduled to meet selected trains, and can be boarded at selected stops along the route. In the morning, Stationlink buses are scheduled to depart when all passengers from the arriving train are on board. When meeting more than one train, Stationlink buses must wait for the last train's arrival before departing. In the afternoon, buses are scheduled to arrive a few minutes before the departing train to allow passengers adequate walking time to the platform. Stationlink passengers must present fare media to the coach operator each time they board the bus.

**Orange Transportation Center to
St. Joseph's Hospital**
via Chapman Ave / Main St / La Veta Ave

Route 453



Route 453 is a limited-stop route, making stops only at time check points (⊙) and other designated stops (●).

SERVICE TO / SERVICIO A
Orange
1 - Portola Middle School
- Orange Transportation Center (Metrolink)
- Children's Hospital (CHOC)
- St. Joseph's Hospital
- OCTA Offices & OCTA Store
Santa Ana
- Main Place

LEGEND / LEYENDA
⊙ Scheduled Departure
— AM Routing
--- PM Routing
1 Middle or High School
Numbers on streets indicate transfers. Números en la calle indican transbordos.

Route 453/010612

MONDAY - FRIDAY: Southbound
TO: St. Joseph's Hospital

Orange Transportation Center	Main & La Veta (F)	E. Memory Lane & Main (F)	Parker & Town & Country (F)	La Veta & Pepper (F)	
5:57	6:05	6:08	6:11	6:14	AM
6:29	6:37	6:40	6:43	6:46	
7:05	7:13	7:16	7:19	7:22	
7:33	7:41	7:44	7:47	7:50	
7:42	7:53	7:56	7:59	8:02	
8:23	8:34	8:37	8:40	8:43	
8:48	8:59	9:02	9:05	9:08	

F = Times are approximate.

MONDAY - FRIDAY: Northbound
TO: Orange Transportation Center

Main & La Veta	E. Memory Lane & Main	Parker & Town & Country	La Veta & Pepper	Orange Transportation Center	
4:01	4:04	4:07	4:09	4:21	PM
4:09	4:12	4:15	4:17	4:29	
4:45	4:48	4:51	4:53	5:05	
4:59	5:02	5:05	5:07	5:19	
5:20	5:23	5:26	5:28	5:40	

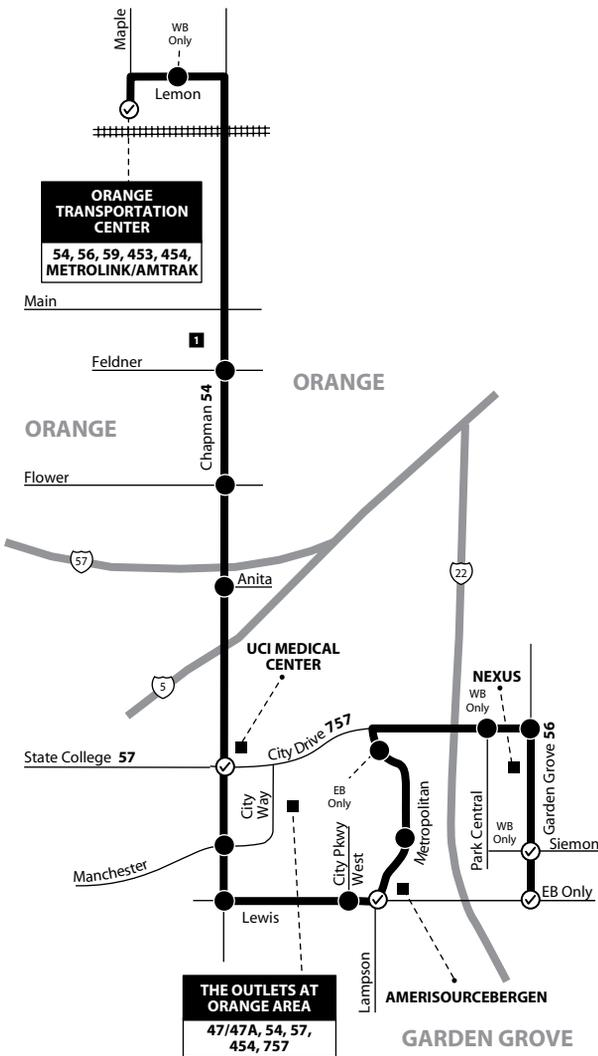
NOTE: Limited Stop Service. No service on weekends. No service on Memorial Day, Independence Day, Labor Day, Thanksgiving Day, Christmas Day or New Years Day.

NOTA: Servicio de paradas limitadas. No hay servicio los fines de semana. No hay servicio en Memorial Day, Independence Day, Labor Day, Thanksgiving Day, Christmas Day or New Years Day.

NOTE: Stationlink buses are scheduled to meet selected trains, and can be boarded at selected stops along the route. In the morning, Stationlink buses are scheduled to depart when all passengers from the arriving train are on board. When meeting more than one train, Stationlink buses must wait for the last train's arrival before departing. In the afternoon, buses are scheduled to arrive a few minutes before the departing train to allow passengers adequate walking time to the platform. Stationlink passengers must present fare media to the coach operator each time they board the bus.

Route 454

Orange Transportation Center to Garden Grove
via Chapman Ave / Metropolitan Dr



Route 454 is a limited-stop route, making stops only at time check points (✓) and other designated stops (●).

- SERVICE TO / SERVICIO A**
- Orange**
- Orange Transportation Center (Metrolink)
 - 1 - Portola Middle School
 - UCI Medical Center
 - The Outlets at Orange
 - AmerisourceBergen
 - Nexus
- Garden Grove**
- Crystal Cathedral

- LEGEND / LEYENDA**
- ✓ Scheduled Departure
 - Regular Routing
 - 1 Middle or High School
- Numbers on streets indicate transfers.
Números en la calle indican transbordos.

Route 454/010612

**MONDAY - FRIDAY: Westbound
TO: Garden Grove**

Orange Transportation Center	Chapman & The City (F)	Metropolitan & Lewis (F)	Garden Grove & Siemon (F)	
5:57	6:04	6:09	6:13	AM
6:29	6:36	6:41	6:45	
7:05	7:15	7:20	7:25	
7:33	7:43	7:48	7:53	
7:42	7:52	7:57	8:02	
8:23	8:34	8:39	8:43	
8:48	8:59	9:04	9:08	

F = Times are approximate.

**MONDAY - FRIDAY: Eastbound
TO: Orange Transportation Center**

Garden Grove & Lewis	Metropolitan & Lewis	Chapman & The City	Orange Transportation Center	
3:39	3:45	3:50	4:02	PM
3:58	4:04	4:09	4:21	
4:42	4:48	4:53	5:05	
4:49	4:55	5:00	5:12	
4:58	5:04	5:09	5:19	
6:01	6:07	6:12	6:22	

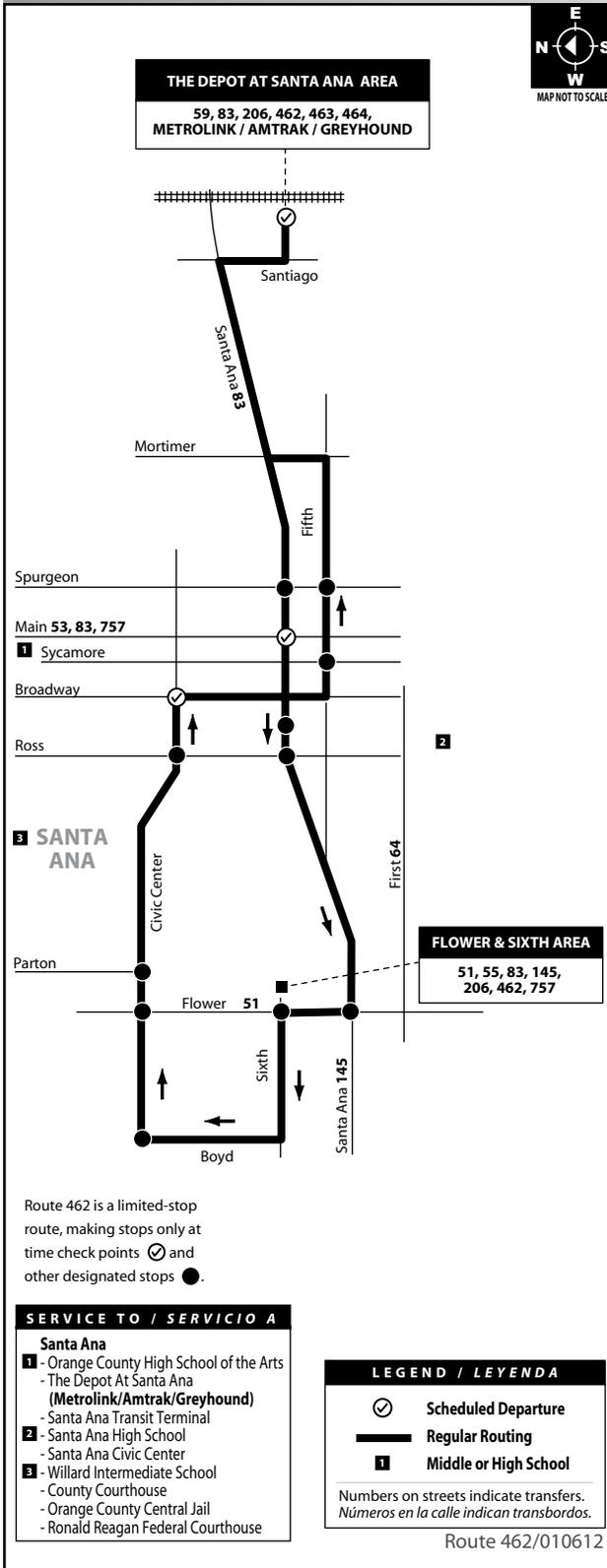
NOTE: Limited Stop Service. No service on weekends. No service on Memorial Day, Independence Day, Labor Day, Thanksgiving Day, Christmas Day or New Years Day.

NOTA: Servicio de paradas limitadas. No hay servicio los fines de semana. No hay servicio en Memorial Day, Independence Day, Labor Day, Thanksgiving Day, Christmas Day or New Years Day.

NOTE: Stationlink buses are scheduled to meet selected trains, and can be boarded at selected stops along the route. In the morning, Stationlink buses are scheduled to depart when all passengers from the arriving train are on board. When meeting more than one train, Stationlink buses must wait for the last train's arrival before departing. In the afternoon, buses are scheduled to arrive a few minutes before the departing train to allow passengers adequate walking time to the platform. Stationlink passengers must present fare media to the coach operator each time they board the bus.

The Depot At Santa Ana to Civic Center
via Santa Ana Blvd / Civic Center Dr

Route 462



MONDAY - FRIDAY: Clockwise
TO: The Depot At Santa Ana - Civic Center

The Depot at Santa Ana	Santa Ana & Main	Broadway & Civic Center	The Depot at Santa Ana	
6:03	6:07	6:16	6:21	AM
6:17	6:21	6:30	6:35	
6:35	6:40	6:50	6:55	
6:47	6:52	7:02	7:07	
7:11	7:16	7:26	7:31	
7:37	7:42	7:52	7:57	
7:39	7:44	7:54	7:59	
8:22	8:27	8:37	8:42	
8:53	8:58	9:08	9:13	
3:46	3:50	3:59	4:06	PM
4:38	4:42	4:51	4:58	
4:52	4:56	5:05	5:12	
5:13	5:17	5:26	5:33	

F = AM Times are approximate.

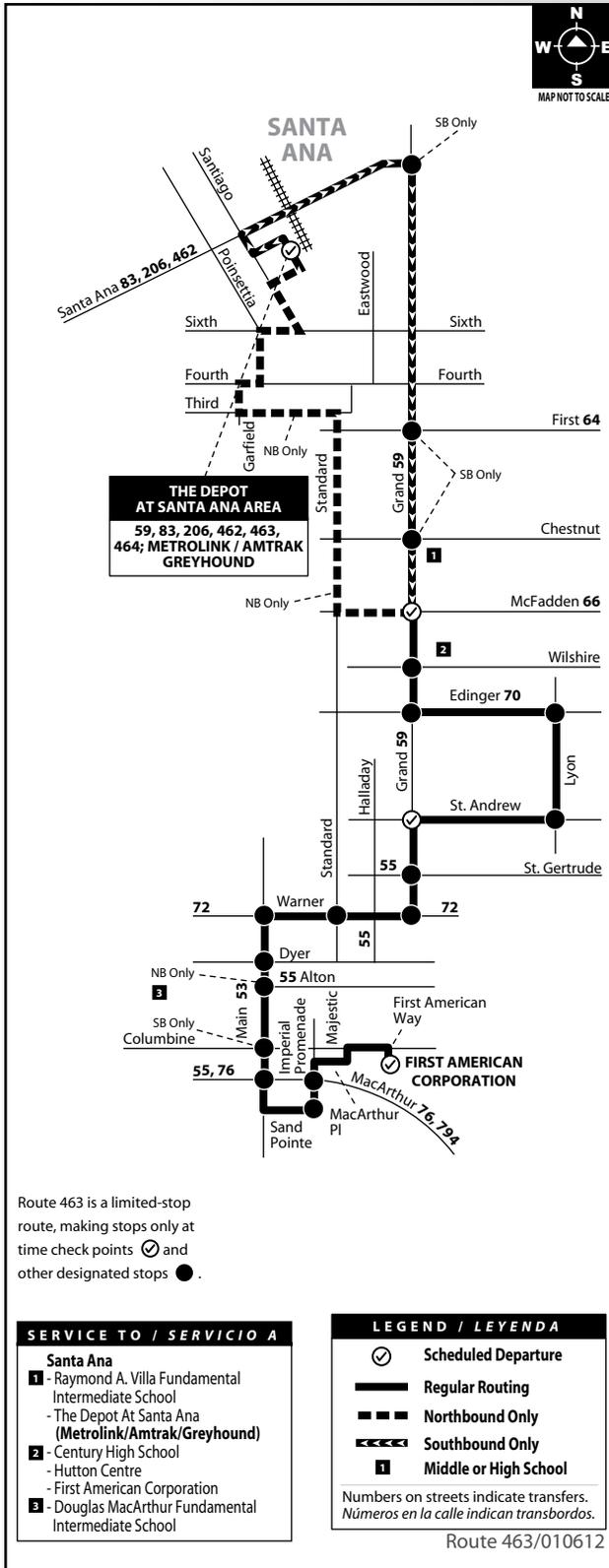
NOTE: Limited Stop Service. No service on weekends. No service on Memorial Day, Independence Day, Labor Day, Thanksgiving Day, Christmas Day or New Years Day.

NOTA: Servicio de paradas limitadas. No hay servicio los fines de semana. No hay servicio en Memorial Day, Independence Day, Labor Day, Thanksgiving Day, Christmas Day or New Years Day.

NOTE: Stationlink buses are scheduled to meet selected trains, and can be boarded at selected stops along the route. In the morning, Stationlink buses are scheduled to depart when all passengers from the arriving train are on board. When meeting more than one train, Stationlink buses must wait for the last train's arrival before departing. In the afternoon, buses are scheduled to arrive a few minutes before the departing train to allow passengers adequate walking time to the platform. Stationlink passengers must present fare media to the coach operator each time they board the bus.

Route 463

The Depot At Santa Ana to Hutton Centre
via Grand Ave



MONDAY - FRIDAY: Southbound TO: Hutton Centre

The Depot at Santa Ana	Grand & McFadden (F)	Saint Andrew & Grand (F)	First American (F)	
6:03	6:09	6:16	6:33	AM
6:17	6:23	6:30	6:47	
6:35	6:43	6:49	7:07	
7:11	7:19	7:25	7:43	
7:37	7:45	7:51	8:09	
7:39	7:47	7:53	8:11	
8:22	8:30	8:36	8:54	

F = Times are approximate.

MONDAY - FRIDAY: Northbound TO: The Depot At Santa Ana

First American	Saint Andrew & Grand	McFadden & Grand	The Depot at Santa Ana	
3:31	3:48	3:56	4:06	PM
3:47	4:04	4:12	4:22	
4:23	4:40	4:48	4:58	
4:37	4:54	5:02	5:12	
4:58	5:15	5:23	5:33	

NOTE: Limited Stop Service. No service on weekends. No service on Memorial Day, Independence Day, Labor Day, Thanksgiving Day, Christmas Day or New Years Day.

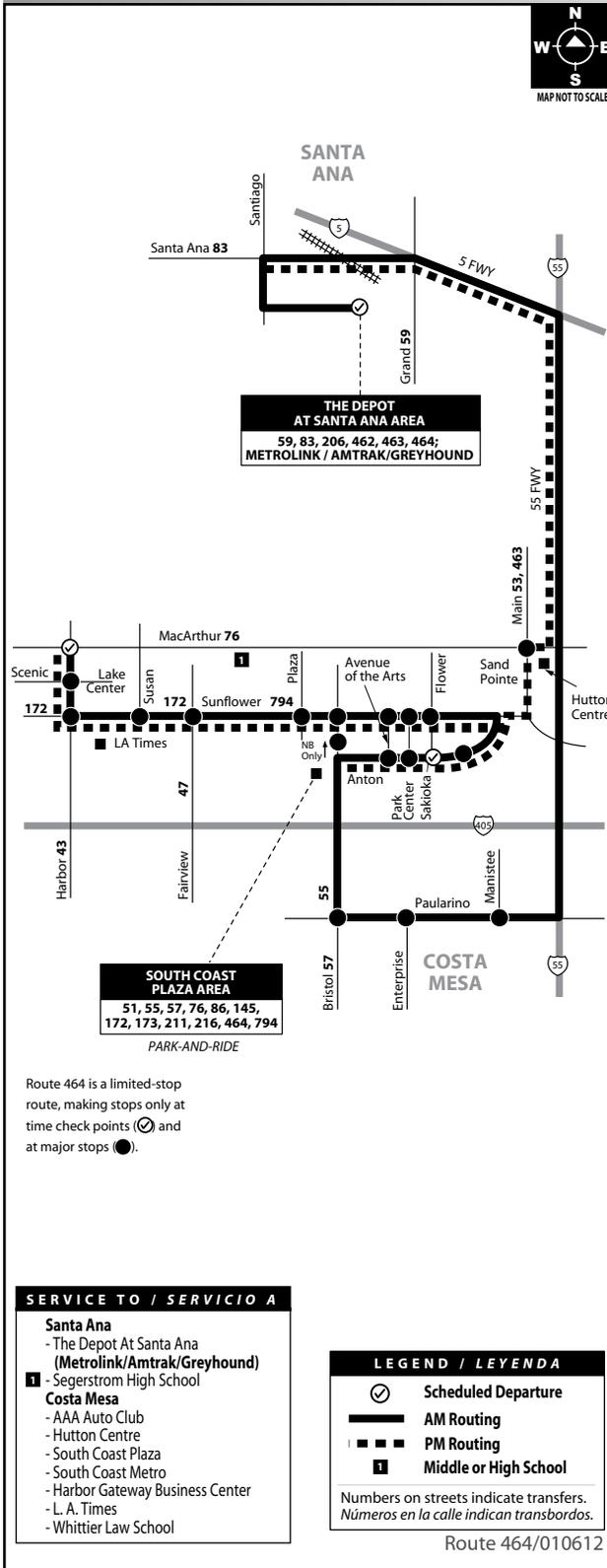
NOTA: Servicio de paradas limitadas. No hay servicio los fines de semana. No hay servicio en Memorial Day, Independence Day, Labor Day, Thanksgiving Day, Christmas Day or New Years Day.

NOTE:

Stationlink buses are scheduled to meet selected trains, and can be boarded at selected stops along the route. In the morning, Stationlink buses are scheduled to depart when all passengers from the arriving train are on board. When meeting more than one train, Stationlink buses must wait for the last train's arrival before departing. In the afternoon, buses are scheduled to arrive a few minutes before the departing train to allow passengers adequate walking time to the platform. Stationlink passengers must present fare media to the coach operator each time they board the bus.

The Depot At Santa Ana to Costa Mesa
via 5 Fwy / 55 Fwy / Sunflower Ave

Route 464



MONDAY - FRIDAY: Southbound
TO: Costa Mesa

The Depot at Santa Ana	Anton & Sakioka (F)	Harbor & MacArthur (F)	
6:03	6:19	6:33	AM
6:17	6:33	6:47	
6:35	6:51	7:05	
6:47	7:03	7:17	
7:11	7:27	7:44	
7:37	7:59	8:16	
7:39	7:55	8:12	
8:22	8:44	9:01	
8:53	9:15	9:32	

F = Times are approximate.

MONDAY - FRIDAY: Northbound
TO: The Depot At Santa Ana

Harbor & MacArthur	Anton & Sakioka	The Depot at Santa Ana	
3:25	3:39	4:06	PM
3:41	3:55	4:22	
4:12	4:26	4:58	
4:26	4:40	5:12	
4:51	5:05	5:33	
5:44	5:58	6:26	
6:01	6:15	6:43	

NOTE: Limited Stop Service. No service on weekends. No service on Memorial Day, Independence Day, Labor Day, Thanksgiving Day, Christmas Day or New Years Day.

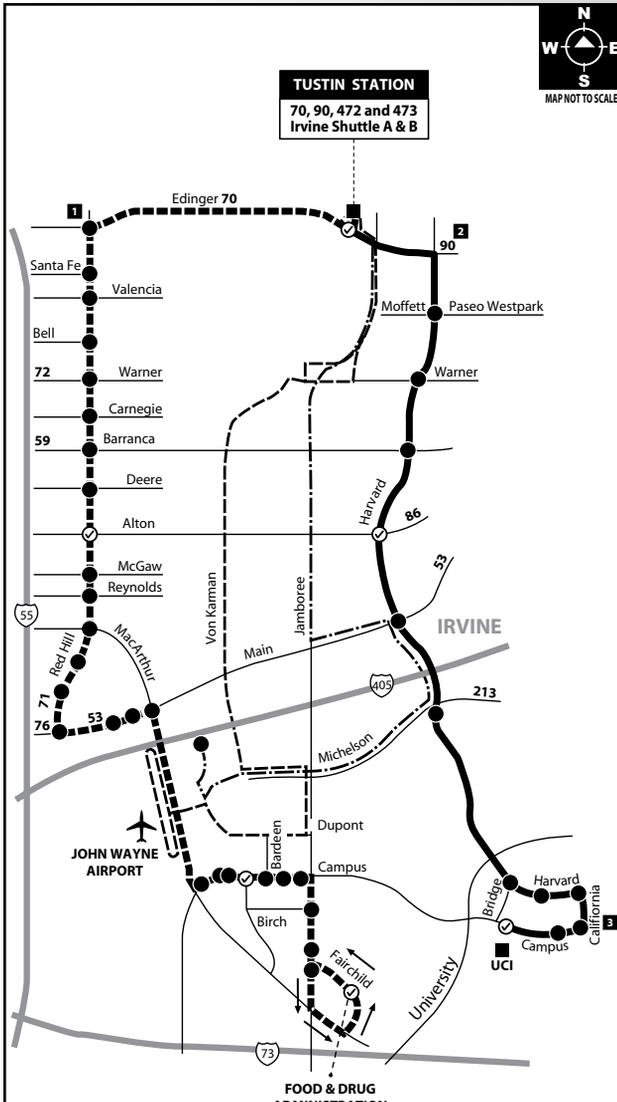
NOTA: Servicio de paradas limitadas. No hay servicio los fines de semana. No hay servicio en Memorial Day, Independence Day, Labor Day, Thanksgiving Day, Christmas Day or New Years Day.

NOTE:

Stationlink buses are scheduled to meet selected trains, and can be boarded at selected stops along the route. In the morning, Stationlink buses are scheduled to depart when all passengers from the arriving train are on board. When meeting more than one train, Stationlink buses must wait for the last train's arrival before departing. In the afternoon, buses are scheduled to arrive a few minutes before the departing train to allow passengers adequate walking time to the platform. Stationlink passengers must present fare media to the coach operator each time they board the bus.

Route 472/473

Tustin Station to
Irvine Business Complex/U.C.I.
via Harvard Ave / Red Hill Ave



TUSTIN STATION
70, 90, 472 and 473
Irvine Shuttle A & B



For schedule and fares information for Irvine Shuttle A and B please visit: www.irvineshuttle.net

- SERVICE TO / SERVICIO A**
- 1 - Tustin**
 - A.G. Currie Middle School
 - Tustin Station (Metrolink)
 - Irvine**
 - 2 - Venado Middle School**
 - Irvine Civic Center
 - Park Place
 - 3 - University High School**
 - UC Irvine
 - University Center
 - John Wayne Airport
 - Irvine Business Complex
 - Food and Drug Administration

- LEGEND / LEYENDA**
- Scheduled Departure
 - Route 472
 - Route 473
 - Irvine Shuttle A
 - Irvine Shuttle B
 - OCTA Bus Stop Locations
 - Middle or High School
- Numbers on streets indicate transfers.
Números en la calle indican transbordos.

Route 472/473/010612

ROUTE 472

MONDAY - FRIDAY:
Southbound
TO: Newport Beach

Tustin Metrolink Station	Red Hill & Alton (F)	Campus & Von Karman (F)	Food and Drug Administrations (F)	
6:10	6:23	6:31	6:39	AM
6:41	6:54	7:02	7:10	
7:17	7:30	7:38	7:46	
7:31	7:44	7:52	8:00	
7:45	7:56	8:04	8:14	
8:30	8:41	8:49	8:59	

F = Times are approximate.

MONDAY - FRIDAY:
Northbound
TO: Tustin Station

Food and Drug Administrations	Campus & Von Karman	Red Hill & Alton	Tustin Metrolink Station	
3:34	3:41	3:50	4:05	PM
3:44	3:51	4:00	4:15	
4:10	4:17	4:26	4:41	
4:33	4:41	4:51	5:05	
4:47	4:53	5:06	5:20	

ROUTE 473

MONDAY - FRIDAY:
Southbound
TO: U.C.I.

Tustin Metrolink Station	Havard & Alton (F)	University Center (F)	
6:10	6:17	6:27	AM
6:41	6:48	6:58	
7:17	7:24	7:34	
7:31	7:40	7:54	
7:45	7:54	8:08	
8:30	8:38	8:48	
8:59	9:07	9:17	

F = Times are approximate.

MONDAY - FRIDAY:
Northbound
TO: Tustin Station

University Center	Havard & Alton	Tustin Metrolink Station	
3:46	3:57	4:05	PM
4:22	4:33	4:41	
4:43	4:56	5:05	
4:58	5:11	5:20	
6:08	6:21	6:30	

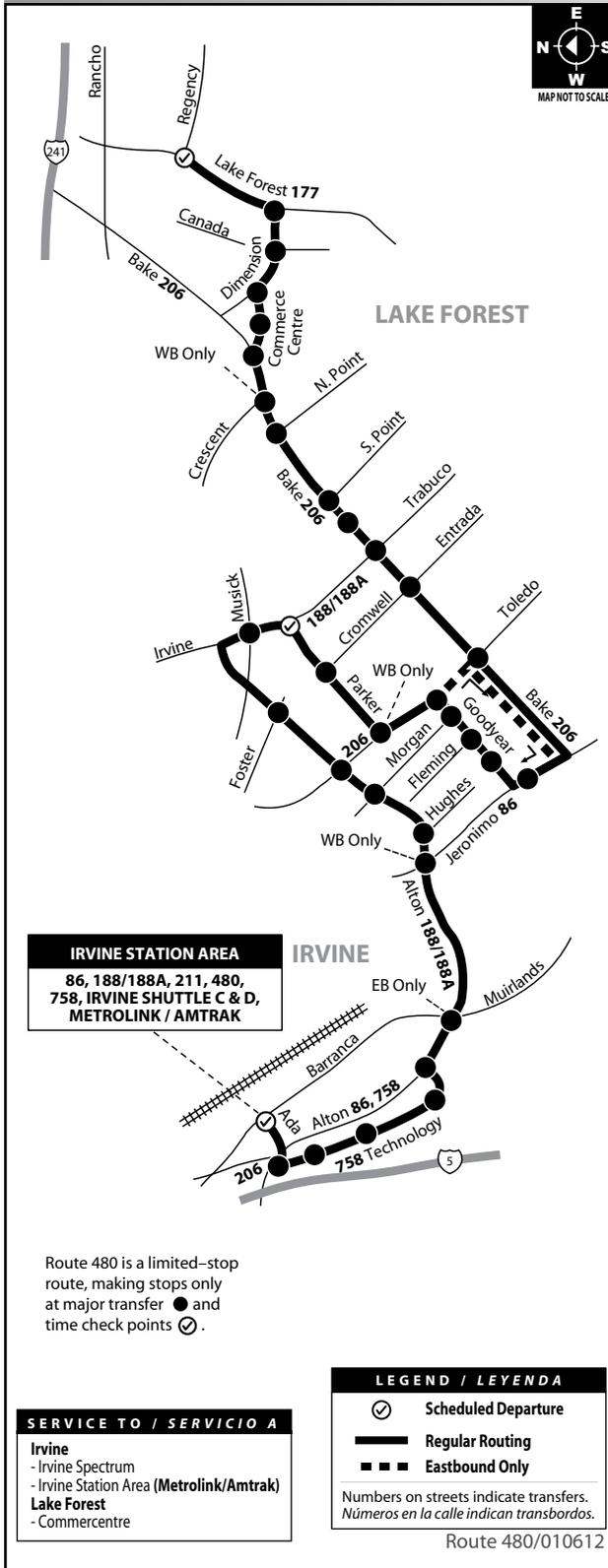
NOTE: Limited Stop Service. No service on weekends. No service on Memorial Day, Independence Day, Labor Day, Thanksgiving Day, Christmas Day or New Years Day.

NOTA: Servicio de paradas limitadas. No hay servicio los fines de semana. No hay servicio en Memorial Day, Independence Day, Labor Day, Thanksgiving Day, Christmas Day or New Years Day.

NOTE:
Stationlink buses are scheduled to meet selected trains, and can be boarded at selected stops along the route. In the morning, Stationlink buses are scheduled to depart when all passengers from the arriving train are on board. When meeting more than one train, Stationlink buses must wait for the last train's arrival before departing. In the afternoon, buses are scheduled to arrive a few minutes before the departing train to allow passengers adequate walking time to the platform. Stationlink passengers must present fare media to the coach operator each time they board the bus.

Irvine Station to Lake Forest
via Alton Pkwy / Bake Pkwy / Lake Forest Dr

Route 480



MONDAY - FRIDAY: Eastbound
TO: Lake Forest

Irvine Station	Parker & Irvine (F)	Lake Forest & Regency (F)
6:18	6:30	6:44
6:33	6:45	6:59
6:53	7:05	7:19
7:23	7:35	7:49
7:26	7:38	7:52
7:54	8:06	8:22
8:37	8:49	9:05

F = Times are approximate.

MONDAY - FRIDAY: Westbound
TO: Irvine Station

Lake Forest & Regency	Irvine & Parker	Irvine Station
3:29	3:44	4:00
4:14	4:29	4:45
4:48	5:03	5:19

NOTE: Limited Stop Service. No service on weekends. No service on Memorial Day, Independence Day, Labor Day, Thanksgiving Day, Christmas Day or New Years Day.

NOTA: Servicio de paradas limitadas. No hay servicio los fines de semana. No hay servicio en Memorial Day, Independence Day, Labor Day, Thanksgiving Day, Christmas Day or New Years Day.

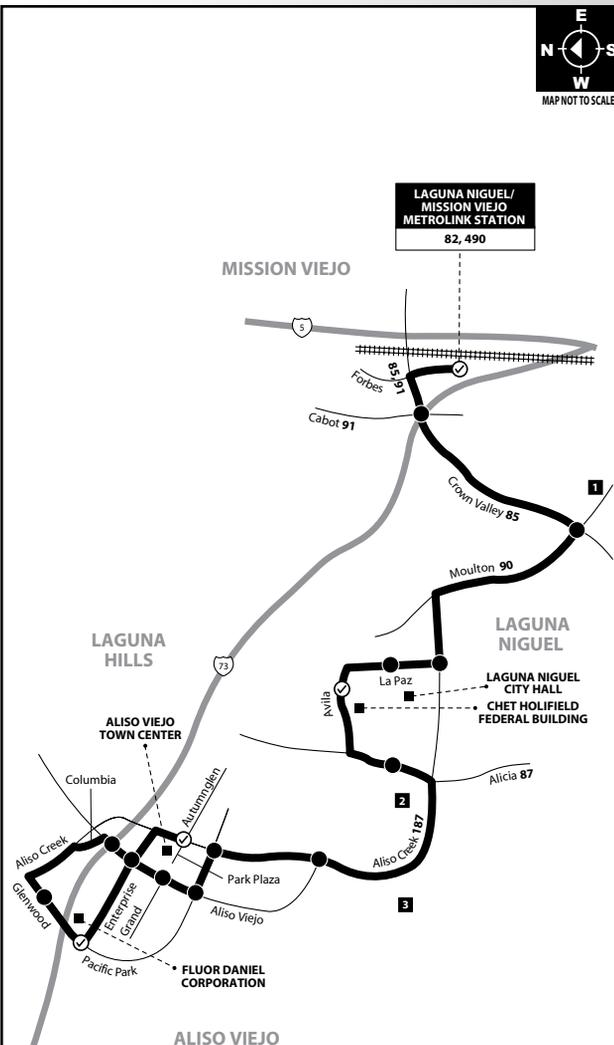
NOTE:

Stationlink buses are scheduled to meet selected trains, and can be boarded at selected stops along the route. In the morning, Stationlink buses are scheduled to depart when all passengers from the arriving train are on board. When meeting more than one train, Stationlink buses must wait for the last train's arrival before departing. In the afternoon, buses are scheduled to arrive a few minutes before the departing train to allow passengers adequate walking time to the platform. Stationlink passengers must present fare media to the coach operator each time they board the bus.

Route 490

Laguna Niguel/Mission Viejo Metrolink Station to Aliso Viejo

via Crown Valley Pkwy / Moulton Pkwy / Aliso Creek Rd



Route 490 is a limited-stop route, making stops only at major transfer points and time check points.

SERVICE TO / SERVICIO A

Laguna Niguel
 - Chet Holifield Federal Building
 - Laguna Niguel City Hall
 - Laguna Niguel/Mission Viejo (Metrolink Station)

1 - Niguel Hills Middle School

Aliso Viejo
 - Aliso Viejo City Hall
 - Aliso Viejo Technology Center
 - Aliso Viejo Town Center
 - Fluor Daniel Corp
 - Towne Centre Corporate Park

2 - Aliso Niguel High School

3 - Don Juan Avila Middle School

LEGEND / LEYENDA

☑ Scheduled Departure

— Regular Routing

1 Middle or High School

Numbers on streets indicate transfers.
 Números en la calle indican transbordos.

Route 490/010612

MONDAY - FRIDAY: Northbound TO: Pacific Park and Enterprise

Laguna Niguel Metrolink Station	Avila & Heather Ridge (F)	Enterprise & Pacific Park (F)	Aliso Creek & Park Plaza (F)
6:26	6:38	6:53	6:57
7:14	7:26	7:41	7:45
7:40	7:52	8:07	8:11
8:50	9:02	9:17	9:21

AM

F = Times are approximate.

MONDAY - FRIDAY: Southbound TO: Laguna Niguel Metrolink Station

Aliso Creek & Autumn Glen	Enterprise & Pacific Park	Avila & Heather Ridge	Laguna Niguel Metrolink Station
3:16	3:20	3:35	3:50
3:52	3:56	4:11	4:26
4:36	4:40	4:55	5:10
5:03	5:07	5:24	5:39
5:46	5:50	6:05	6:20

PM

NOTE: Limited Stop Service. No service on weekends. No service on Memorial Day, Independence Day, Labor Day, Thanksgiving Day, Christmas Day or New Years Day.

NOTA: Servicio de paradas limitadas. No hay servicio los fines de semana. No hay servicio en Memorial Day, Independence Day, Labor Day, Thanksgiving Day, Christmas Day or New Years Day.

NOTE:

Stationlink buses are scheduled to meet selected trains, and can be boarded at selected stops along the route. In the morning, Stationlink buses are scheduled to depart when all passengers from the arriving train are on board. When meeting more than one train, Stationlink buses must wait for the last train's arrival before departing. In the afternoon, buses are scheduled to arrive a few minutes before the departing train to allow passengers adequate walking time to the platform. Stationlink passengers must present fare media to the coach operator each time they board the bus.

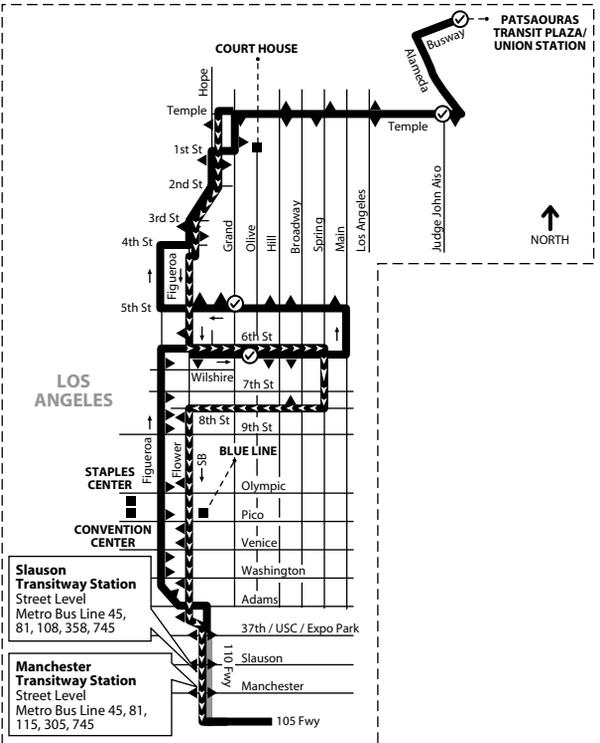
NOTE: No weekend service.

NOTA: No hay servicio los fines de semana.

Huntington Beach to Los Angeles Express

via 405 Fwy / 605 Fwy / 105 Fwy / 110 Fwy

Route 701



SERVICIO TO / SERVICIO A

Downtown Los Angeles
 - Courthouse
 - Patsaouras Transit Plaza/Union Station (MetroLink/Amtrak)

Seal Beach
 Los Alamitos/Seal Beach Area
 1 - Oak Middle School
 - West Ed Park-and-Ride

Garden Grove
 2 - Hilton D. Bell Intermediate School

Huntington Beach
 - Goldenwest Transportation Center
 - Bella Terra Shopping Center

LEGEND / LEYENDA

- Scheduled Departure
- Regular Routing
- PM Routing Only
- Bus Stop Locations/ Transitway Stop Locations
- Middle or High School

Numbers on streets indicate transfers.
 Números en la calle indican transbordos.

Route 701/010612

MONDAY - FRIDAY: Northbound
TO: Los Angeles

Goldenwest Transportation Center	Valley View & Cerulean	Lampson & West Ed Park-and-Ride	5th & Grand (F)	Temple & Judge John Aiso (F)	Patsaouras Transit Plaza (F)
5:30	5:39	5:44	6:39	6:49	6:54
5:50	5:59	6:04	7:00	7:11	7:17
6:20	6:29	6:34	7:36	7:47	7:53

AM

F = Times are approximate.

MONDAY - FRIDAY: Southbound
TO: Huntington Beach

Patsaouras Transit Plaza	Temple & Los Angeles	6th & Hill	Lampson & West Ed Park-and-Ride (F)	Valley View & Cerulean (F)	Goldenwest Transportation Center (F)
4:14	4:19	4:31	5:32	5:37	5:52
5:04	5:09	5:24	6:20	6:24	6:36

PM

F = Times are approximate.

MAP NOTES:

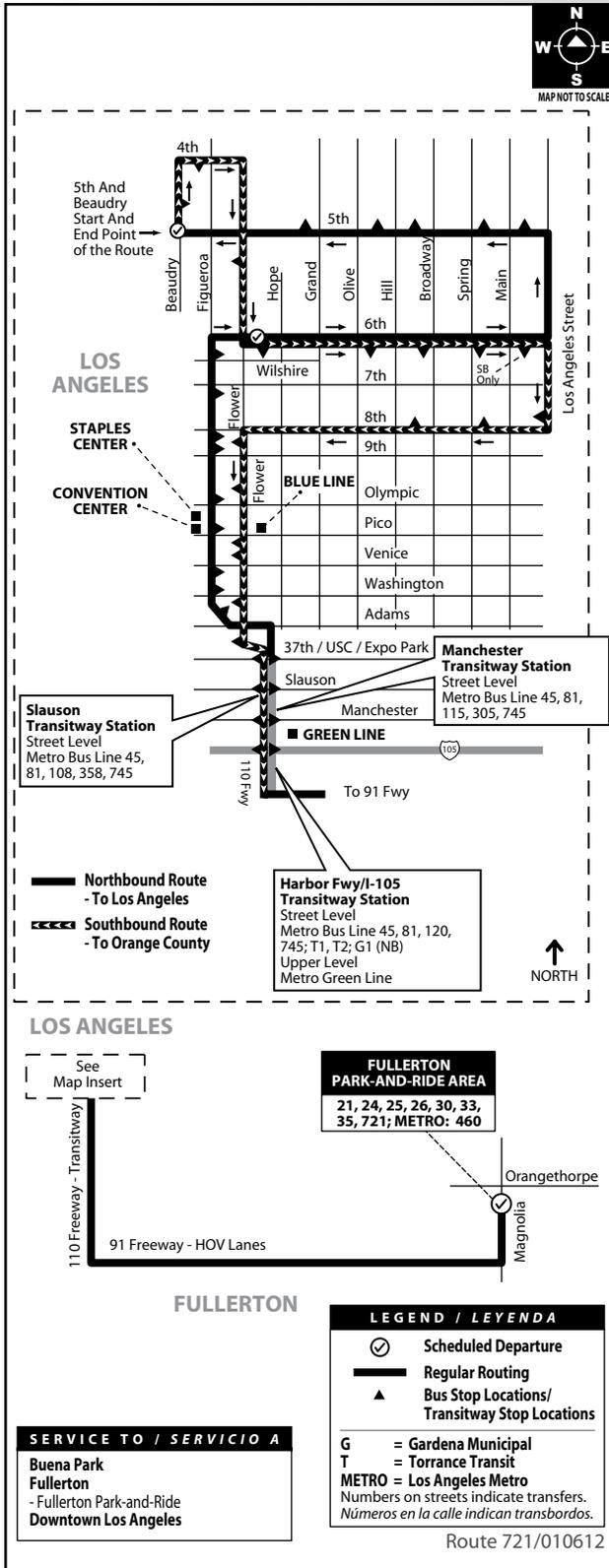
- 1) Route 701 is a limited-stop route, making stops only at major transfer points (▲) and time check points (⌚).
- 2) Operations along the Harbor Transitway
 - a) Northbound buses will stop at Manchester, Slauson and 37th Street stations only to discharge passengers who boarded in Orange County.
 - b) Southbound buses will stop at 37th Street, Slauson and Manchester stations only to pick up passengers who are destined to Orange County.

Route 721

Fullerton to Los Angeles Express
via 110 Fwy/91 Fwy

NOTE: No weekend service.

NOTA: No hay servicio los fines de semana.



MONDAY - FRIDAY:
Northbound
TO: Los Angeles

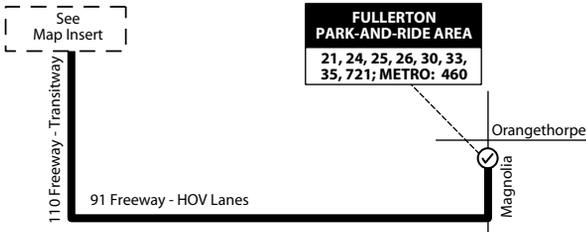
Fullerton Park-and-Ride	6th & Flower (F)	Beaudry & 5th (F)
5:15	5:50	6:00
6:00	6:45	6:57
6:45	7:30	7:42
7:30	8:20	8:30
8:15	9:05	9:15
4:30	5:20	5:30
5:15	6:05	6:15

MONDAY - FRIDAY:
Southbound
TO: Fullerton Park-and-Ride

Beaudry & 5th	6th & Flower	Fullerton Park-and-Ride (F)
6:10	6:15	7:02
7:07	7:12	7:59
3:15	3:20	4:20
4:00	4:05	5:05
4:45	4:50	5:50
5:40	5:45	6:45
6:25	6:30	7:20

F = Times are approximate.

LOS ANGELES



FULLERTON

SERVICIO TO / SERVICIO A

Buena Park
Fullerton
- Fullerton Park-and-Ride
Downtown Los Angeles

MAP NOTES:

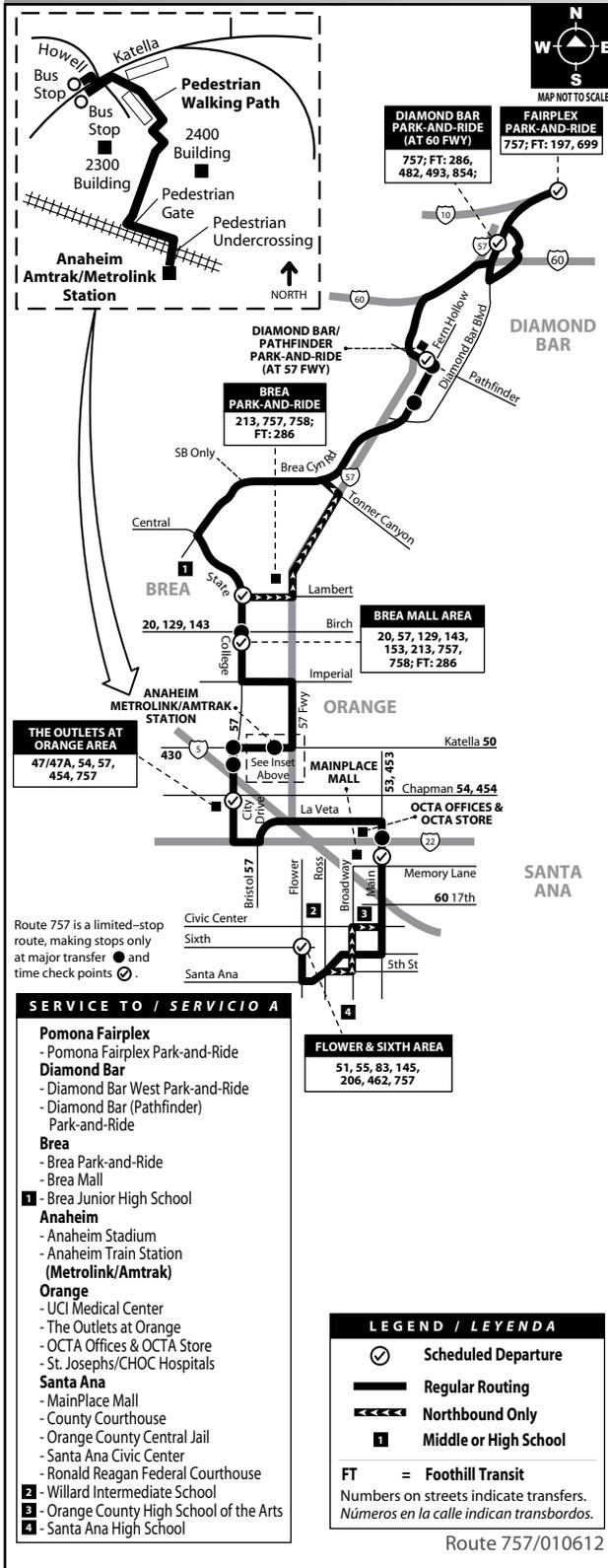
- Route 721 is a limited-stop route, making stops only at major transfer points (▲) and time check points (⊙).
- Operations along the Harbor Transitway
 - Northbound buses will stop at I-105, Manchester, Slauson and 37th Street stations only to discharge passengers who boarded in Orange County.
 - Southbound buses will stop at 37th Street, Slauson, Manchester and I-105 stations only to pick up passengers who are destined to Orange County.

NOTE: Limited Stop Service.
No service on weekends.

NOTA: Servicio de paradas limitadas.
No hay servicio los fines de semana.

Pomona to Santa Ana Express via 57 Fwy

Route 757



MONDAY - FRIDAY: Southbound TO: Downtown Santa Ana

Fairplex Park-and-Ride	Diamond Bar Park-and-Ride	Pathfinder Park-and-Ride	State College & Lambert	Brea Mall	The City & Chapman (F)	Santa Ana MainPlace (F)	Flower & 6th (F)	AM
5:40	5:57	6:06	6:18	6:22	6:43	6:51	7:04	
6:03	6:20	6:30	6:41	6:45	7:06	7:14	7:27	

F = Times are approximate

NOTES FOR SOUTHBOUND PASSENGERS:

- Passengers may board and alight at any designated Route 757 stop from Pomona Fairplex Park-and-Ride to Brea Mall.
- Passengers may board and alight at any designated Route 757 stop between Katella & Howell and Flower & 6th.
- Upon each boarding, a full OC Express fare is required.

HACIA EL SUR:

- Los pasajeros pueden subir y bajar en cualquier parada designada de la Ruta 757 en el Pomona Fairplex Park-and-Ride a Brea Mall.
- Los pasajeros pueden subir y bajar en cualquier parada designada de la Ruta 757 entre Katella & Howell y Flower & 6th.
- En cada embarque, la tarifa completa OC Express es requerida.

MONDAY - FRIDAY: Northbound TO: Pomona

Flower & 6th	Santa Ana MainPlace	The City & Chapman	Brea Mall	State College & Lambert (F)	Pathfinder Park-and-Ride (F)	Diamond Bar Park-and-Ride (F)	Fairplex Park-and-Ride (F)	PM
4:41	4:57	5:08	5:44	5:49	6:02	6:13	6:23	
5:10	5:27	5:38	6:01	6:06	6:21	6:32	6:43	

F = Times are approximate

NOTES FOR NORTHBOUND PASSENGERS:

- From Flower & 6th to Katella & Howell, passengers may board only.
- Passengers may board and alight at any designated Route 757 stop from Brea Mall to Pomona Fairplex Park-and-Ride.
- Upon each boarding, a full OC Express fare is required.

HACIA EL NORTE:

- De Flower & 6th a Katella & Howell, los pasajeros pueden abordar solamente.
- Los pasajeros pueden subir y bajar en cualquier parada designada de la Ruta 757 de Brea Mall para Pomona Fairplex Park-and-Ride.
- En cada embarque, la tarifa completa OC Express es requerida.

NOTE/NOTA:

Passengers traveling between Pomona and Irvine or between Chino and Santa Ana may transfer between Line 757 and Line 758 buses at Brea Mall. Buses are scheduled to leave mall stop at exactly the same time and will wait for each other's arrival.

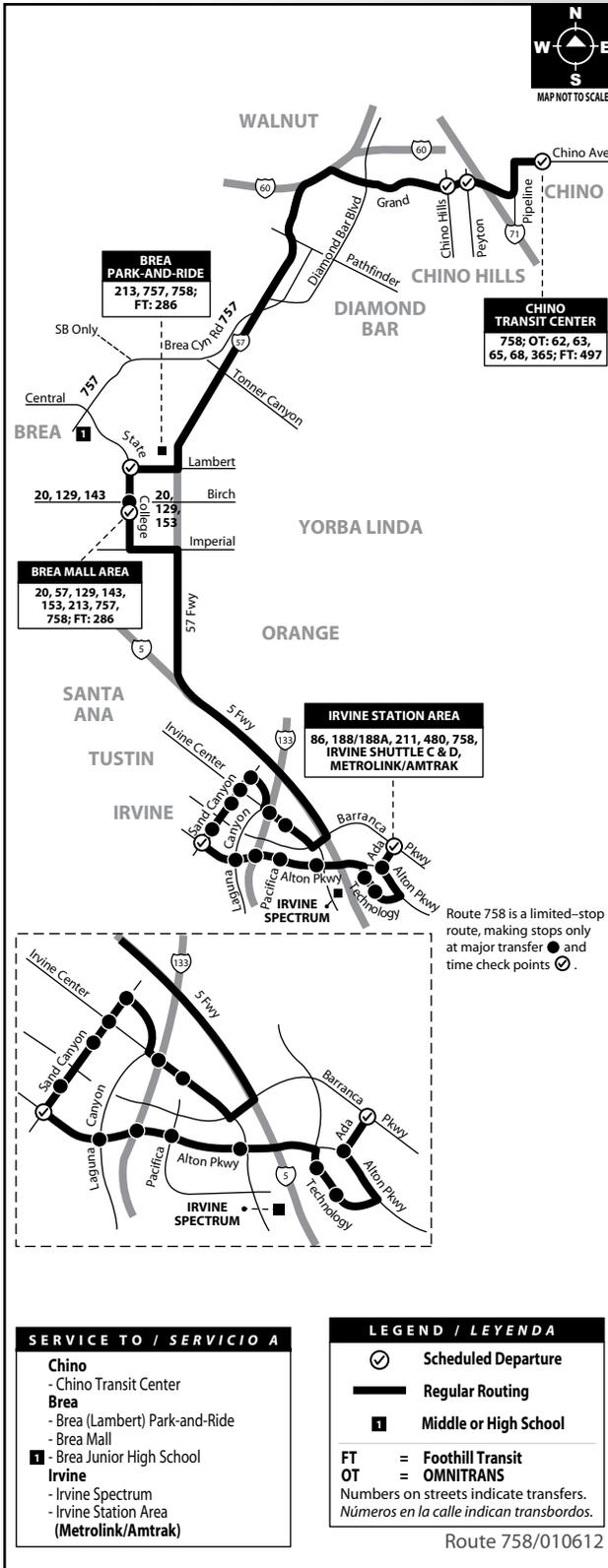
Los usuarios que viajen entre Pomona e Irvine o entre Chino y Santa Ana pueden transbordar entre las rutas de autobús 757 y 758 en Brea Mall. Los autobuses están programados para salir de la parada del centro comercial al mismo tiempo y esperarán la llegada del uno al otro.

Route 758

Chino to Irvine Spectrum Express via 57 Fwy / 5 Fwy

NOTE: Limited Stop Service.
No service on weekends.

NOTA: Servicio de paradas limitadas.
No hay servicio los fines de semana.



MONDAY - FRIDAY: Southbound TO: Irvine Station

Chino Transit Center	Grand & Peyton	State College & Lambert	Brea Mall	Alton & Sand Canyon (F)	Irvine Station (F)
5:50	5:59	6:18	6:22	6:57	7:14
6:13	6:22	6:41	6:45	7:20	7:37

AM

F = Times are approximate

MONDAY - FRIDAY: Northbound TO: Chino Transit Center

Irvine Station	Sand Canyon & Alton	Brea Mall	State College & Lambert (F)	Grand & Peyton (F)	Chino Transit Center (F)
4:18	4:32	5:44	5:49	6:12	6:22
4:41	5:00	6:01	6:06	6:29	6:39

PM

F = Times are approximate

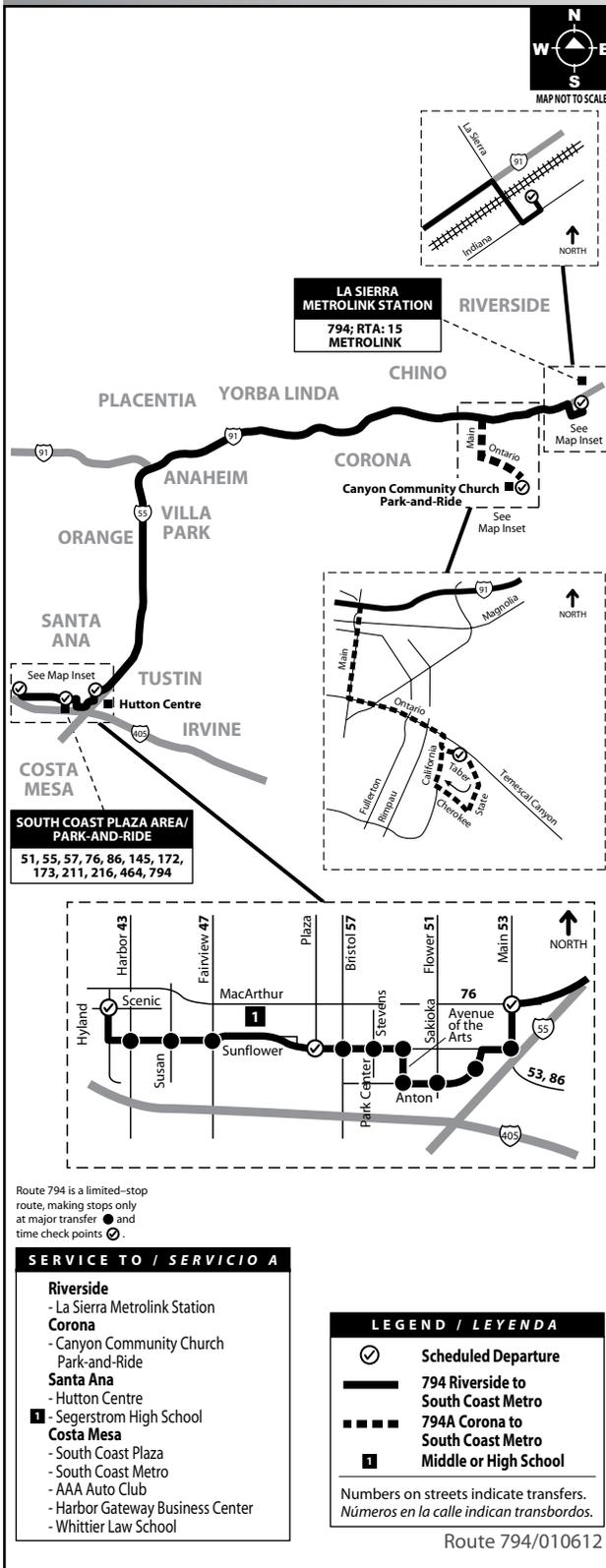
NOTE/NOTA:

Passengers traveling between Pomona and Irvine or between Chino and Santa Ana may transfer between Route 757 and Route 758 buses at Brea Mall. Buses are scheduled to leave mall stop at exactly the same time and will wait for each others arrival.

Los usuarios que viajen entre Pomona e Irvine o entre Chino y Santa Ana pueden transbordar entre las rutas de autobús 757 y 758 en Brea Mall. Los autobuses están programados para salir de la parada del centro comercial al mismo tiempo y esperarán la llegada de uno al otro.

Riverside/Corona to
South Coast Metro Express
via 91 Fwy / 55 Fwy

Route 794/794A



MONDAY - FRIDAY: Westbound
TO: South Coast Metro

La Sierra Metrolink Station	Canyon Community Church	Main & MacArthur (Santa Ana) (F)	Sunflower & Plaza (F)	Hyland & Scenic (F)	
5:08	5:53	6:00	6:14	AM
	5:40	6:23	6:30	6:44	
5:42	6:33	6:40	6:56	
5:59	7:03	7:10	7:26	
	6:28	7:28	7:35	7:51	
6:22	7:33	7:40	7:56	
7:10	8:06	8:13	8:29	
7:42	8:38	8:45	9:01	

F = Times are approximate

MONDAY - FRIDAY: Eastbound
TO: Riverside/Corona

Hyland & Scenic	Sunflower & Plaza	MacArthur & Main (Santa Ana)	Canyon Community Church	La Sierra Metrolink Station	
3:30	3:40	3:45	4:39	PM
4:10	4:20	4:25	5:22	
4:10	4:20	4:25	5:23		
4:35	4:45	4:52	5:50	
5:05	5:15	5:22	6:23	
5:10	5:20	5:28	6:29		
5:55	6:05	6:11	7:03	

NOTE: Limited Stop Service.
No service on weekends.

NOTA: Servicio de paradas limitadas.
No hay servicio los fines de semana.

Facilities & Boarding Diagrams

OCTA has several facilities to help ease your commute. Transportation Centers are major transfer hubs that provide restroom facilities and covered shelter while you wait for your bus. Park-and-Ride facilities allow you to drive your car to the nearest transit facility where you can take a bus or train to complete your trip. You can find route maps and timetables inside this Bus Book.

Brea Park-and-Ride

937 E. Lambert Road
Brea, CA 92821

Fullerton Park-and-Ride

3000 W. Orangethorpe Avenue
Fullerton, CA 92833

Fullerton Transportation Center

123 S. Pomona Avenue
Fullerton, CA 92833

Goldenwest Transportation Center

7301 Center Avenue
Huntington Beach, CA 92803

Laguna Beach Transportation Center

375 Broadway Street
Laguna Beach, CA 92651

Laguna Hills Transportation Center

24282 Calle de los Caballeros
Laguna Hills, CA 92653

Newport Transportation Center

1550 Avocado Avenue
Newport Beach, CA 92660

All buses.
All trains.
All day.

\$7



INTRODUCING THE OCLINK PASS!

Our new weekday OCLINK pass gives you unlimited rides on Metrolink trains and OCTA buses* to your favorite destinations within Orange County. Use your OCLINK pass to catch an Angels game, go antiques in Orange, have dinner in Fullerton, or ride just about anywhere else in OC.

*Valid on all local fixed-route buses. Not valid on ACCESS and Express bus service.

OCLINK passes can be purchased:

1. Online at octa.net/OCLINK or call 714-560-5932
2. On all OCTA local fixed-route buses
3. At **Ralphs**, **VONS** and **PAVILIONS** supermarkets
4. At the OCTA Store in Orange
5. At Orange County Metrolink station ticket vending machines

If purchasing a prepaid pass, you must validate your ticket at a validating machine, located at all Metrolink stations, before boarding the train.



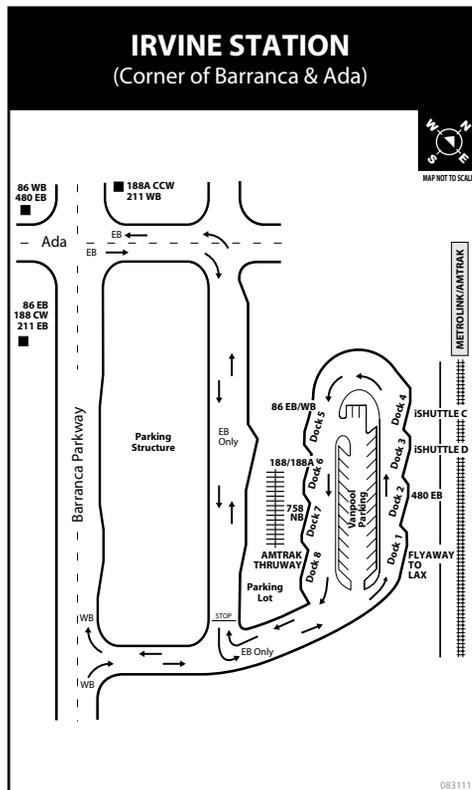
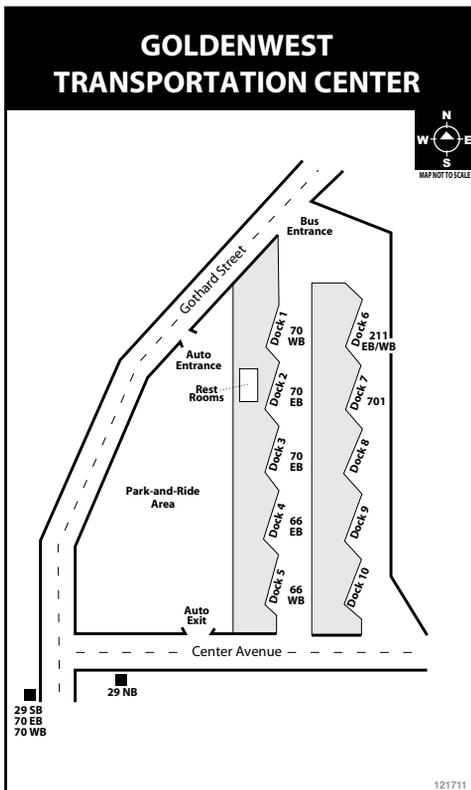
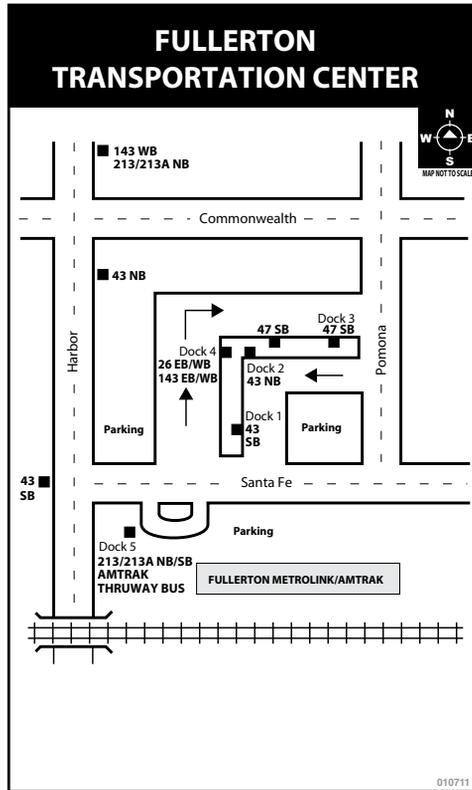
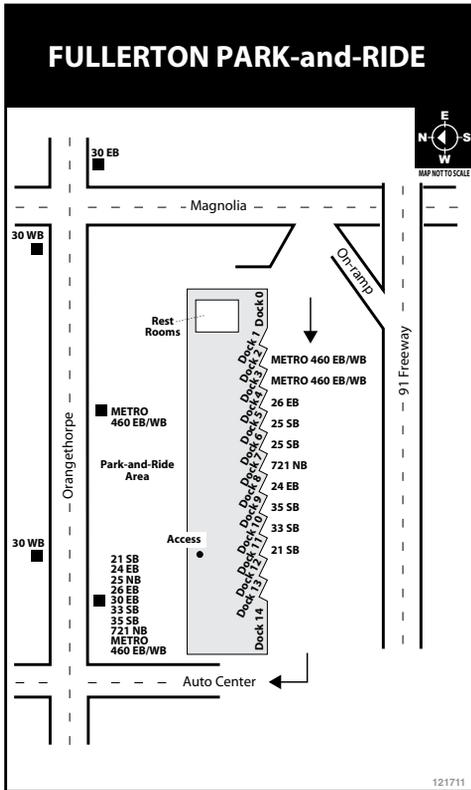
METROLINK
Expanded Service for Expanded Living



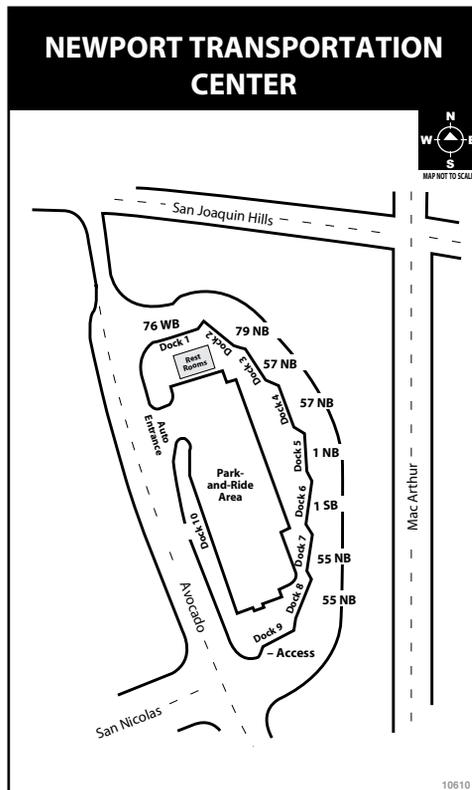
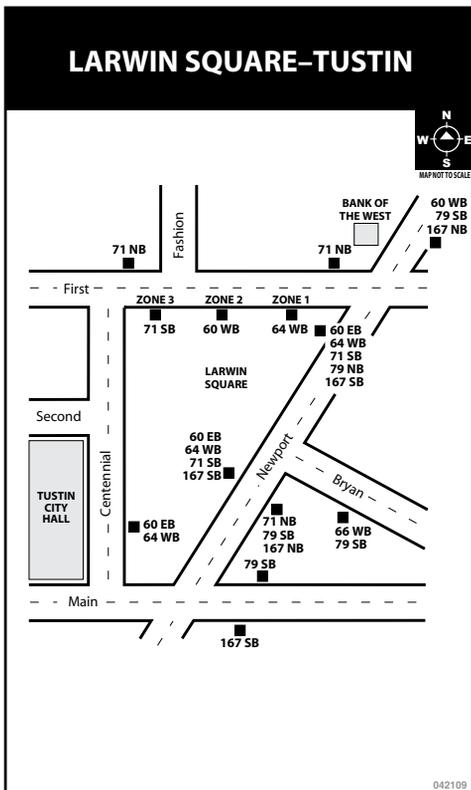
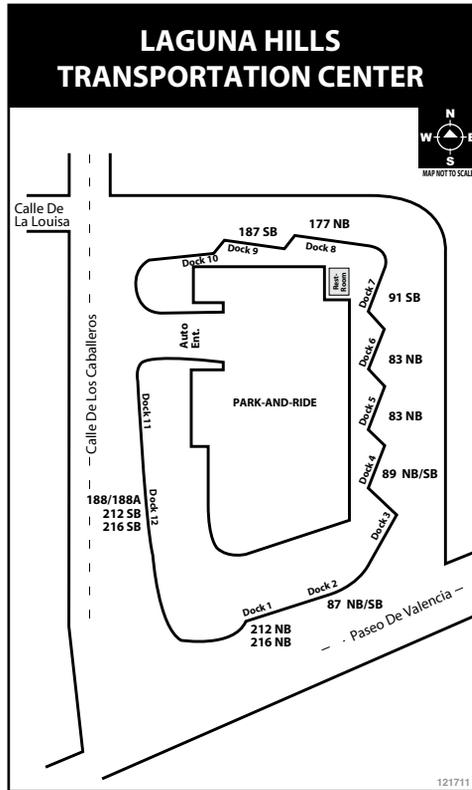
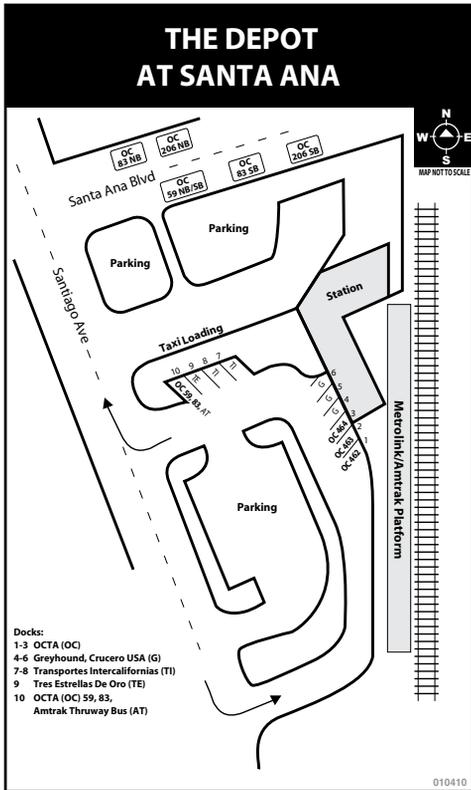
octa.net/OCLINK



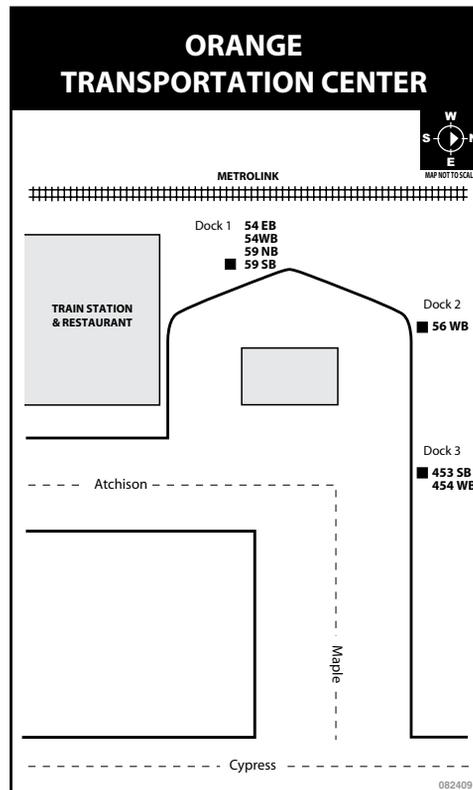
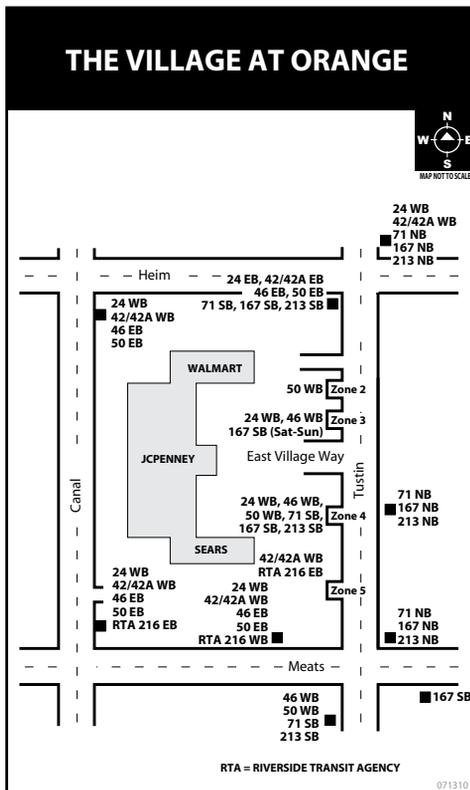
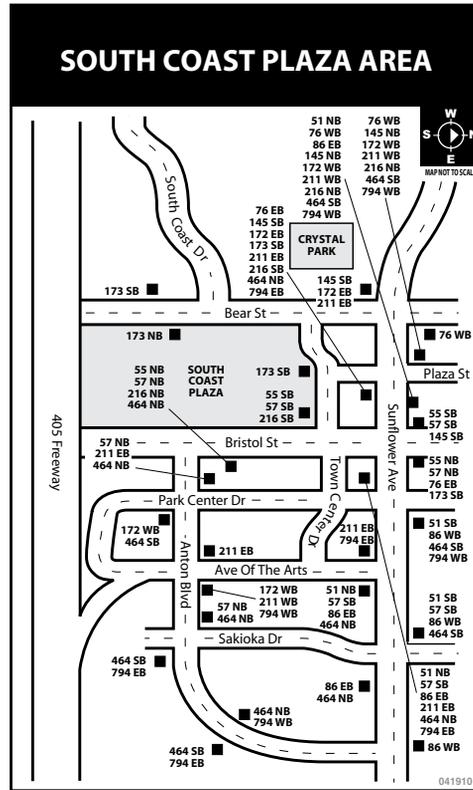
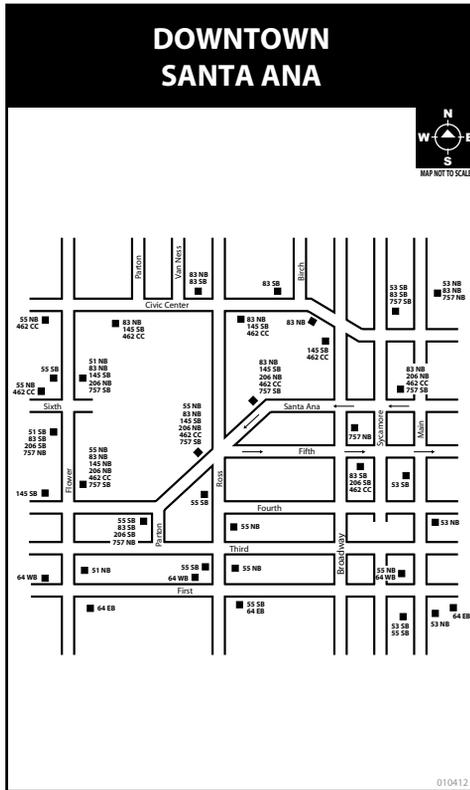
Boarding Diagrams



Boarding Diagrams



Boarding Diagrams



Anaheim Resort Transit Map

DOWNTOWN DISNEY

Downtown Disney District offers a unique shopping and dining experience for everyone. Must see at Downtown Disney:

- ESPN Zone
- Ralph Brennan's Jazz Kitchen®
- House of Blues®
- AMC® Theaters
- Tortilla Jo's
- Catal Restaurant
- Naples Ristorante e Pizzeria
- Rainforest Cafe
- RIDEMAKERZ®
- Build-A-Bear Workshop
- The LEGO Imagination Center
- Kitson Kids

Disneyland Resort

- Goofy's Kitchen
- PCH Grill
- Steakhouse 55
- Hearthstone Lounge
- Hook's Point
- The Lost Bar
- The Lounge at Steakhouse 55
- Napa Rose
- Storyteller's Cafe
- White Water Snacks

THE SHOPS AT GARDENWALK

Anaheim GardenWalk is served by ALL routes except 10 & 11 - transfer to all ART routes at the Main Transportation Center

300 Anaheim Bowling & Entertainment Center
Bar Louie
Bubba Gump Shrimp Co.
California Pizza Kitchen
Discount Tickets & Tours Travel Center
Fire + Ice Grill + bar
Fresh Produce
Fuzzwig's Candy Factory
Georgio G-Stage
Harley-Davidson of Anaheim
Heat Ultra Lounge
Hollister
Johnny Rockets
Lush Cosmetics
Lux Aveda Salon
Madison & Co. Fine Jewelers

Anaheim GardenWalk is served by ALL routes except 10 & 11 - transfer to all ART routes at the Main Transportation Center

Mrs. Field McCormick & Schrick's Grille
MacCormick & Schrick's Grille
McCormick & Schrick's Grille
Mrs. Field O'Neil
Palma Hawaiian BBQ
P.F. Changs China Bistro
Pop! The Gork Wine Bar
Rebel
Red Apparel
Rocky Mountain Chocolate Factory
Szeches
Serino's Coffee Cafe
Steches
Roy's Hawaiian Fusion Cuisine
Runway 5
Serino's Coffee Cafe
Steches
Sunglass Hut
The Body Shop
The Cheesecake Factory
UltraStar Cinemas
White House/Black Market

RIDING ART IS EASY 1-2-3!

1. Purchase ART passes directly from hotels, public sales locations, or kiosks. Drivers do not sell ART passes, however one-way cash fares can be purchased for exact change upon boarding the bus.
2. Use ART passes on all routes. Transfer between ART routes at the Disneyland Resort Main Transportation Center.
3. Present valid ART pass to the driver upon boarding. All drivers are required to check ART passes. Multi-day passes are valid for the number of validated dates.

TEXT & GO!

TEXT & GO is a text messaging system that allows you to use your cell phone to get real time bus arrival information. It is a quick, simple and convenient way to know when your bus will arrive. Here is how it works:

1. Find your STOP ID Number (listed under the Route Number)
2. Text STOP ID Number to 714-273-8078
3. You will receive the next three (3) scheduled bus arrival times for that stop

ART KIOSK LOCATIONS

- Anabella Hotel • Anaheim Amtrak Train Station • Anaheim Resort RV Park
- Clarion Hotel • Disneyland Resort • Dolphin's Cove Resort • Hilton Anaheim
- Holiday Inn Anaheim Resort • Marriott Suites • Red Lion Hotel
- Residence Inn Garden Grove • Sheraton Park Hotel • WorldMark Anaheim

ADDITIONAL ART SALES LOCATIONS

- Anaheim/Orange County Visitor and Convention Bureau
- Discount Tickets & Tours at Anaheim GardenWalk

ART 5-day passes can be purchased at the following kiosk locations: Hilton Anaheim, Red Lion, WorldMark, Sheraton Park, Marriott Suites and Holiday Inn Anaheim Resort.

FARE CHART

Adults	One way cash fare	\$3.00 per trip
ART Day Passes	Adults	\$4.00
	Children	\$1.00
	3-day	\$10.00
	5-day	\$16.00
* Children ages 12 & under must be accompanied by an adult.		
Children	Children 3-9 must have a valid ART Pass	
	One way cash fare	\$1.00 per trip
ART Day Passes	Children	\$1.00
	3-day	\$2.00
	5-day	\$4.00
Children 2 & under FREE		

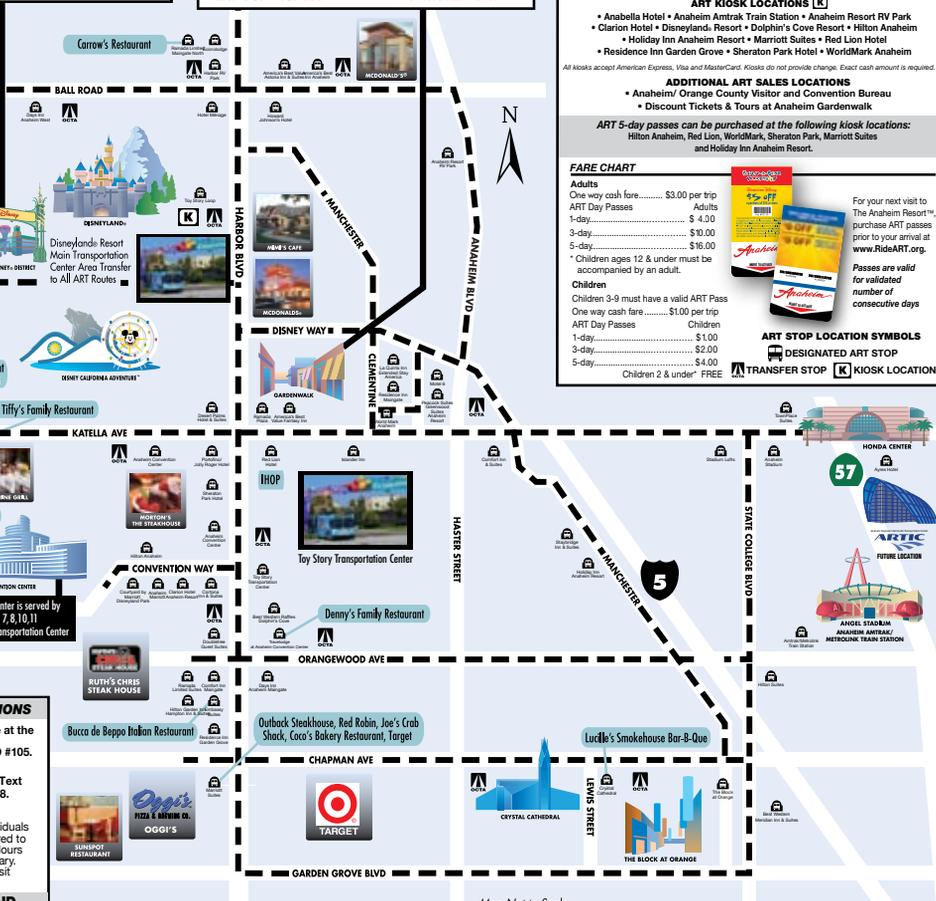


For your next visit to The Anaheim Resort™, purchase ART passes prior to your arrival at www.RideART.org.

Passes are valid for validated number of consecutive days

ART STOP LOCATION SYMBOLS

- DESIGNATED ART STOP
- TRANSFER STOP
- KIOSK LOCATION



ROUTES & STOP LOCATIONS

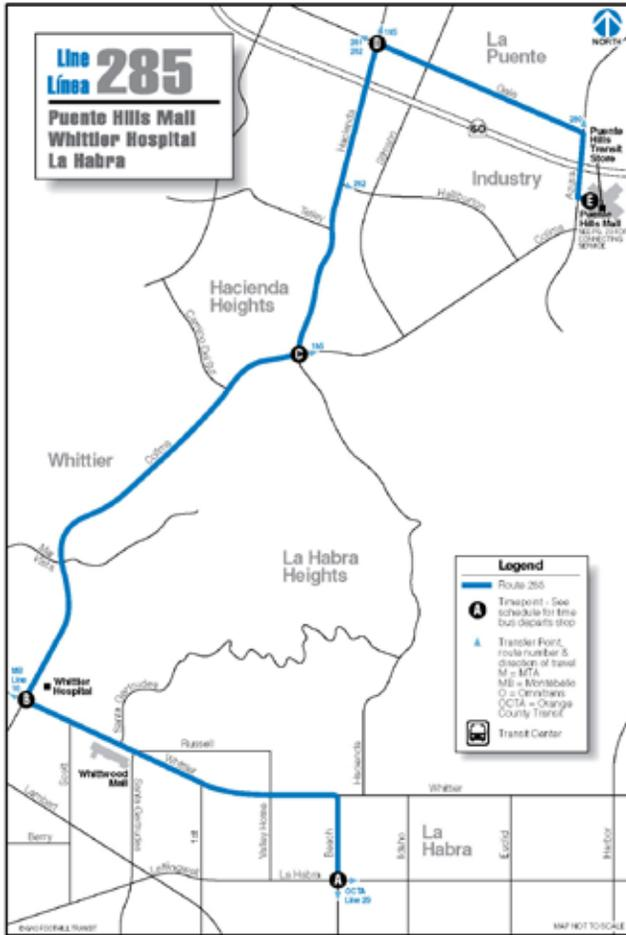
All routes listed below originate at the Disneyland Resort Main Transportation Center - Stop ID #105. Use TEXT & GO to get up-to-the-minute arrival times. Text Stop ID Number to 714-273-8078.

Number of stops: 70
ART service accommodates individuals with disabilities. Drivers are required to secure all disabled passengers. Hours and frequency of operation may vary. Please refer to the timetables of visit www.Rideart.org.

ROUTE#	STOP ID
ROUTE 1: South Harbor Blvd. Approximately every 20 minutes Residence Inn Garden Grove [K] Marriott Suites [K] Anaheim Convention Center GardenWalk	ROUTE 4: Convention Way Approximately every 20 minutes Hilton Anaheim [K] GardenWalk
ROUTE 2: South Harbor Blvd. Approximately every 20 minutes Embassy Suites Anaheim South Hilton Garden Inn Hampton Inn & Suites Anaheim Convention Center GardenWalk	ROUTE 5: Convention Way Approximately every 20 minutes Anaheim Marriott Courtyard by Marriott Disneyland® Park GardenWalk
ROUTE 3: Harbor Blvd. Approximately every 20 minutes Portofino Inn & Suites Jolly Roger Hotel Corfona Inn & Suites DoubleTree Guest Suites Ramada Limited Suites [K] Comfort Inn Maingate Days Inn Anaheim Maingate GardenWalk	ROUTE 6: South Harbor Blvd. & Orangewood Ave. Approximately every 20 minutes Sheraton Park Hotel [K] Clarion Hotel Anaheim Resort [K] Red Lion Hotel [K] GardenWalk
ROUTE 7: E. Katella Ave. via Clementine St. Approximately every 20 minutes Peacock Suites Greenwood Suites Anaheim Resort Residence Inn Maingate Howard Johnson	ROUTE 8: E. Katella Ave. via Clementine St. Approximately every 20 minutes Islander Inn La Quinta Inn Extended Stay WorldMark Anaheim [K]
ROUTE 9: Katella Ave. Approximately every 20 minutes Desert Palms Hotel & Suites Best Western Pavilions Best Western Stovall's Inn Anabella Hotel [K] Anaheim Convention Center GardenWalk	ROUTE 10: North Anaheim Blvd. via Ball Rd. America's Best Inn Anaheim America's Best Value Astoria Inn & Suites Ramada Limited Maingate North Econolodge Harbor RV Park
ROUTE 11: Ball Rd. Approximately every 20 minutes Holiday Inn & Suites Days Inn Anaheim West Hotel Mènage	ROUTE 12: Katella Ave. via Manchester Ave. Approximately every 20 minutes Comfort Inn & Suites Holiday Inn - Anaheim Resort [K] Staybridge Inn & Suites Anaheim Convention Center GardenWalk
ROUTE 13: Manchester Ave. Approximately every 20 minutes Hilton Suites Best Western Raffles Travelodge at the Anaheim Convention Center Dolphin's Cove [K] Anaheim Convention Center GardenWalk	ROUTE 14: Manchester Ave. Approximately every 20 minutes Hilton Suites Best Western Raffles Travelodge at the Anaheim Convention Center Dolphin's Cove [K] Anaheim Convention Center GardenWalk
ROUTE 15: State College Blvd/ Katella Ave. Approximately every 60 minutes GardenWalk Cortona Crystal Cathedral The Block at Orange Best Western Meridian Inn & Suites Amtrak/Metrolink Train Station [K]	ROUTE 16: South Harbor Blvd. Approximately every 20 minutes Anaheim Resort RV Park [K] Motel 6 GardenWalk Transportation Center America's Best Value Fantasy Inn Ramada Plaza
ROUTE 17: Toy Story Transportation Center Toy Story Transportation Center Anaheim Convention Center Disneyland® Resort Main Transportation Center Anaheim GardenWalk	

Routing and times are subject to change. For current schedules and additional information, please visit www.rideart.org

Foothill Transit Bus Schedules



WEEKDAY: Northbound
TO: Puente Hills Mall

A	B	C	D	E
Beach & La Habra	Whittier & Colima	Hacienda & Colima	Gale & Hacienda	Puente Hills Mall
6:00	6:11	6:21	6:28	6:43
7:00	7:11	7:21	7:28	7:43
8:00	8:11	8:21	8:28	8:43
9:00	9:11	9:21	9:28	9:43
10:00	10:11	10:21	10:28	10:43
1:00	1:11	1:21	1:28	1:43
2:00	2:11	2:21	2:28	2:43
3:00	3:11	3:21	3:28	3:43
4:00	4:11	4:21	4:28	4:43
5:00	5:11	5:21	5:28	5:43
6:00	6:11	6:21	6:28	6:43
7:00	7:11	7:21	7:28	7:43
8:00	8:11	8:21	8:28	8:43

WEEKDAY: Southbound
TO: La Habra

E	D	C	B	A
Puente Hills Mall	Gale & Hacienda	Hacienda & Colima	Whittier & Colima	Beach & La Habra
5:47	6:00	6:07	6:17	6:28
6:47	7:00	7:07	7:17	7:28
7:47	8:00	8:07	8:17	8:28
8:47	9:00	9:07	9:17	9:28
9:47	10:00	10:07	10:17	10:28
12:47	1:00	1:07	1:17	1:28
1:47	2:00	2:07	2:17	2:28
2:47	3:00	3:07	3:17	3:28
3:47	4:00	4:07	4:17	4:28
4:47	5:00	5:07	5:17	5:28
5:47	6:00	6:07	6:17	6:28
6:47	7:00	7:07	7:17	7:28
7:47	8:00	8:07	8:17	8:28

SAT, SUN and HOLIDAY Northbound:
TO: Puente Hills Mall

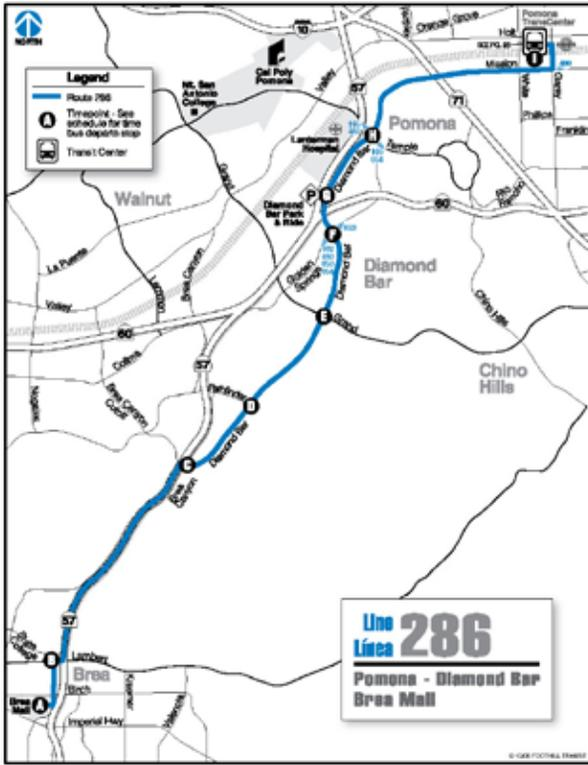
A	B	C	D	E
Beach & La Habra	Whittier & Colima	Hacienda & Colima	Gale & Hacienda	Puente Hills Mall
8:00	8:11	8:21	8:28	8:43
9:00	9:11	9:21	9:28	9:43
10:00	10:11	10:21	10:28	10:43
11:00	11:11	11:21	11:28	11:43
12:00	12:11	12:21	12:28	12:43
1:00	1:11	1:21	1:28	1:43
2:00	2:11	2:21	2:28	2:43
3:00	3:11	3:21	3:28	3:43
4:00	4:11	4:21	4:28	4:43
5:00	5:11	5:21	5:28	5:43
6:00	6:11	6:21	6:28	6:43
7:00	7:11	7:21	7:28	7:43

SAT, SUN and HOLIDAY Southbound:
TO: La Habra

E	D	C	B	A
Puente Hills Mall	Gale & Hacienda	Hacienda & Colima	Whittier & Colima	Beach & La Habra
7:00	7:13	7:20	7:30	7:41
8:00	8:13	8:20	8:30	8:41
9:00	9:13	9:20	9:30	9:41
10:00	10:13	10:20	10:30	10:41
11:00	11:13	11:20	11:30	11:41
12:00	12:13	12:20	12:30	12:41
1:00	1:13	1:20	1:30	1:41
2:00	2:13	2:20	2:30	2:41
3:00	3:13	3:20	3:30	3:41
4:00	4:13	4:20	4:30	4:41
5:00	5:13	5:20	5:30	5:41
6:00	6:13	6:20	6:30	6:41
7:00	7:13	7:20	7:30	7:41
8:00	8:13	8:20	8:30	8:41

Routing and times are subject to change. For current schedules and additional information, please visit www.foothilltransit.org

Foothill Transit Bus Schedules



WEEKDAY: Northbound

TO: Pomona

Station	A	B	C	D	E	F	G	H	I
Brea Mall Transit Center	6:00	6:03	6:10	6:15	6:21	6:26	6:28	6:33	6:47
St. College & Lambert	7:00	7:03	7:10	7:15	7:21	7:26	7:28	7:33	7:47
Diamond Bar Blvd & Brea Canyon	8:00	8:03	8:10	8:15	8:21	8:26	8:28	8:33	8:47
Diamond Bar Blvd & Pathfinder	9:00	9:03	9:10	9:15	9:21	9:26	9:28	9:33	9:47
Diamond Bar Blvd & Grand	10:00	10:03	10:10	10:15	10:21	10:26	10:28	10:33	10:47
Golden Springs & Diamond Bar Blvd	11:00	11:03	11:10	11:15	11:21	11:26	11:28	11:33	11:47
Diamond Bar Park & Ride	12:00	12:03	12:10	12:15	12:21	12:26	12:28	12:33	12:47
Diamond Bar Blvd & Temple	1:00	1:03	1:10	1:15	1:21	1:26	1:28	1:33	1:47
Pomona TransCenter	2:00	2:03	2:10	2:15	2:21	2:26	2:28	2:33	2:47
	3:00	3:03	3:10	3:15	3:21	3:26	3:28	3:33	3:47
	4:00	4:03	4:10	4:15	4:21	4:26	4:28	4:33	4:47
	5:00	5:03	5:10	5:15	5:21	5:26	5:28	5:33	5:47
	6:00	6:03	6:10	6:15	6:21	6:26	6:28	6:33	6:47
	7:00	7:03	7:10	7:15	7:21	7:26	7:28	7:33	7:47

WEEKDAY: Southbound:

TO: Brea Mall

Station	I	H	G	F	E	D	C	B	A
Pomona TransCenter	6:00	6:14	6:19	6:21	6:26	6:33	6:37	6:43	6:48
Diamond Bar Blvd & Temple	7:00	7:14	7:19	7:21	7:26	7:33	7:37	7:43	7:48
Diamond Bar Park & Ride	8:00	8:14	8:19	8:21	8:26	8:33	8:37	8:43	8:48
Golden Springs & Diamond Bar Blvd	9:00	9:14	9:19	9:21	9:26	9:33	9:37	9:43	9:48
Diamond Bar Blvd & Grand	10:00	10:14	10:19	10:21	10:26	10:33	10:37	10:43	10:48
Diamond Bar Blvd & Pathfinder	11:00	11:14	11:19	11:21	11:26	11:33	11:37	11:43	11:48
Diamond Bar Blvd & Brea Canyon	12:00	12:14	12:19	12:21	12:26	12:33	12:37	12:43	12:48
St. College & Lambert	1:00	1:14	1:19	1:21	1:26	1:33	1:37	1:43	1:48
Brea Mall Transit Center	2:00	2:14	2:19	2:21	2:26	2:33	2:37	2:43	2:48
	3:00	3:14	3:19	3:21	3:26	3:33	3:37	3:43	3:48
	4:00	4:14	4:19	4:21	4:26	4:33	4:37	4:43	4:48
	5:00	5:14	5:19	5:21	5:26	5:33	5:37	5:43	5:48
	6:00	6:14	6:19	6:21	6:26	6:33	6:37	6:43	6:48
	7:00	7:14	7:19	7:21	7:26	7:33	7:37	7:43	7:48

SAT, SUN and HOLIDAY Northbound:

TO: Pomona

Station	A	B	C	D	E	F	G	H	I
Brea Mall Transit Center	7:30	7:33	7:39	7:44	7:51	7:56	7:58	8:03	8:17
St. College & Lambert	8:30	8:33	8:39	8:44	8:51	8:56	8:58	9:03	9:17
Diamond Bar Blvd & Brea Canyon	9:30	9:33	9:39	9:44	9:51	9:56	9:58	10:03	10:17
Diamond Bar Blvd & Pathfinder	10:30	10:33	10:39	10:44	10:51	10:56	10:58	11:03	11:17
Diamond Bar Blvd & Grand	11:30	11:33	11:39	11:44	11:51	11:56	11:58	12:03	12:17
Golden Springs & Diamond Bar Blvd	12:30	12:33	12:39	12:44	12:51	12:56	12:58	1:03	1:17
Diamond Bar Park & Ride	1:30	1:33	1:39	1:44	1:51	1:56	1:58	2:03	2:17
Diamond Bar Blvd & Temple	2:30	2:33	2:39	2:44	2:51	2:56	2:58	3:03	3:17
Pomona TransCenter	3:30	3:33	3:39	3:44	3:51	3:56	3:58	4:03	4:17
	4:30	4:33	4:39	4:44	4:51	4:56	4:58	5:03	5:17
	5:30	5:33	5:39	5:44	5:51	5:56	5:58	6:03	6:17
	6:30	6:33	6:39	6:44	6:51	6:56	6:58	7:03	7:17
	7:30	7:33	7:39	7:44	7:51	7:56	7:58	8:03	8:17

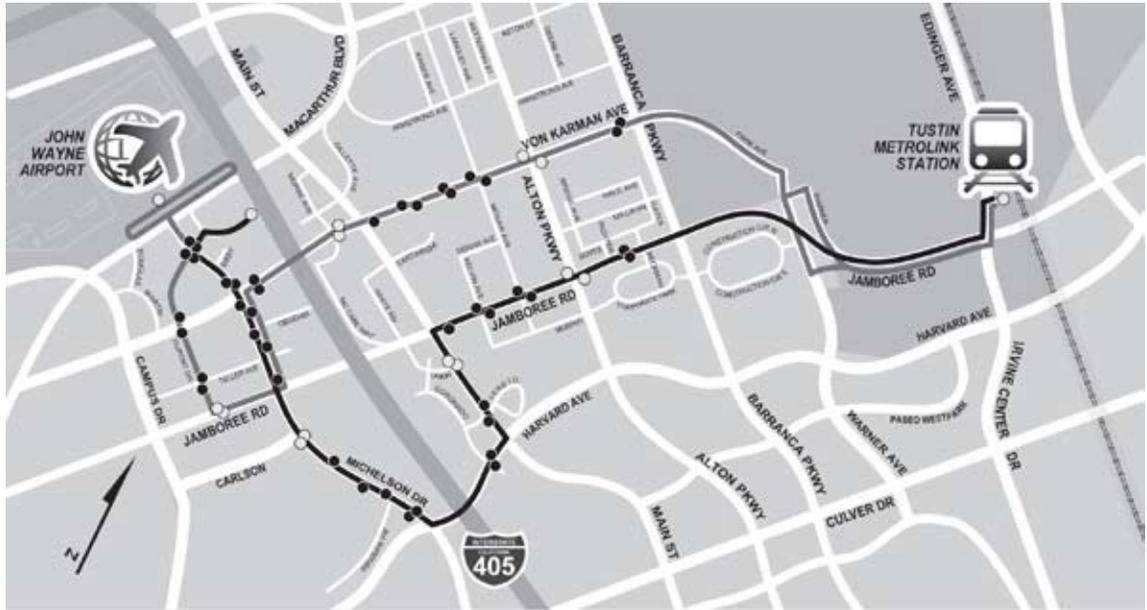
SAT, SUN and HOLIDAY Southbound:

TO: Brea Mall

Station	I	H	G	F	E	D	C	B	A
Pomona TransCenter	7:30	7:44	7:49	7:51	7:56	8:03	8:08	8:14	8:19
Diamond Bar Blvd & Temple	8:30	8:44	8:49	8:51	8:56	9:03	9:08	9:14	9:19
Diamond Bar Park & Ride	9:30	9:44	9:49	9:51	9:56	10:03	10:08	10:14	10:19
Golden Springs & Diamond Bar Blvd	10:30	10:44	10:49	10:51	10:56	11:03	11:08	11:14	11:19
Diamond Bar Blvd & Grand	11:30	11:44	11:49	11:51	11:56	12:03	12:08	12:14	12:19
Diamond Bar Blvd & Pathfinder	12:30	12:44	12:49	12:51	12:56	1:03	1:08	1:14	1:19
Diamond Bar Blvd & Brea Canyon	1:30	1:44	1:49	1:51	1:56	2:03	2:08	2:14	2:19
St. College & Lambert	2:30	2:44	2:49	2:51	2:56	3:03	3:08	3:14	3:19
Brea Mall Transit Center	3:30	3:44	3:49	3:51	3:56	4:03	4:08	4:14	4:19
	4:30	4:44	4:49	4:51	4:56	5:03	5:08	5:14	5:19
	5:30	5:44	5:49	5:51	5:56	6:03	6:08	6:14	6:19
	6:30	6:44	6:49	6:51	6:56	7:03	7:08	7:14	7:19
	7:30	7:44	7:49	7:51	7:56	8:03	8:08	8:14	8:19

iShuttle Bus Schedules

Irvine Business Complex Routes A & B



— Route A ● Shuttle Stops
 — Route B ○ Timed Stops

Operating Hours

Weekdays: Commute Hours
 Weekends: No Service

Irvine Business Complex

Route A

5:37 a.m. – 9:27 a.m.
 1:35 p.m. – 7:57 p.m.

Route B

5:37 a.m. – 9:24 a.m.
 1:37 p.m. – 7:54 p.m.

iShuttle Holidays

(No Service)

New Year's Day
 Memorial Day
 Thanksgiving Day
 Independence Day
 Labor Day
 Christmas Day

iShuttle Fares

\$1.00 Peak Commute Hours
 FREE Riders Presenting Valid Metrolink Pass/Ticket
 FREE Riders Presenting Valid OCTA Pre-Paid Day Pass or Multi-Day Pass
 \$5.00 Pre-Paid 10-Ride Card (Available for purchase from shuttle driver)

Information current as of January 9, 2012

Visit irvineshuttle.net for current route and schedule information

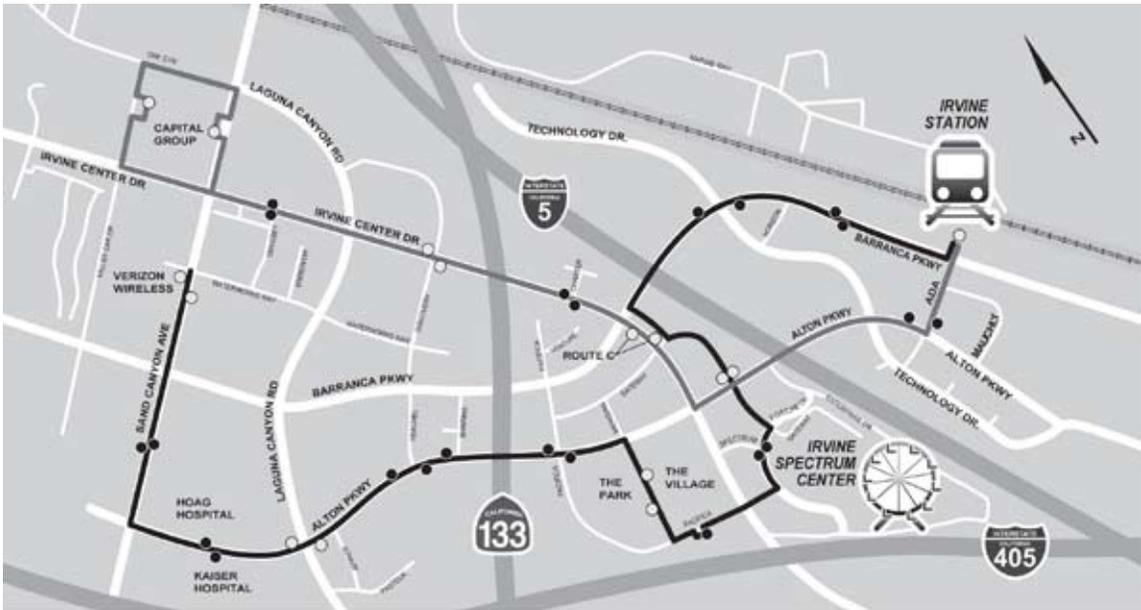


Less Stress. More iShuttle.

Routing and times are subject to change. For current schedules and additional information, please visit www.irvineshuttle.net

iShuttle Bus Schedules

Irvine Spectrum Area Routes C & D



Operating Hours

Weekdays: Commute Hours
Weekends: No Service

Irvine Spectrum Area

Route C

6:18 a.m. – 9:21 a.m.
3:45 p.m. – 6:27 p.m.

Route D

5:32 a.m. – 9:58 a.m.
3:38 p.m. – 10:54 p.m.

— Route C ● Shuttle Stops
— Route D ○ Timed Stops

iShuttle Holidays

(No Service)

New Year's Day
Memorial Day
Thanksgiving Day
Independence Day
Labor Day
Christmas Day

iShuttle Fares

\$1.00	Peak Commute Hours
FREE	Riders Presenting Valid Metrolink Pass/Ticket
FREE	Riders Presenting Valid OCTA Pre-Paid Day Pass or Multi-Day Pass
\$5.00	Pre-Paid 10-Ride Card (Available for purchase from shuttle driver)

Information current as of January 9, 2012

Visit irvineshuttle.net for current route and schedule information



the **i**rvine shuttle

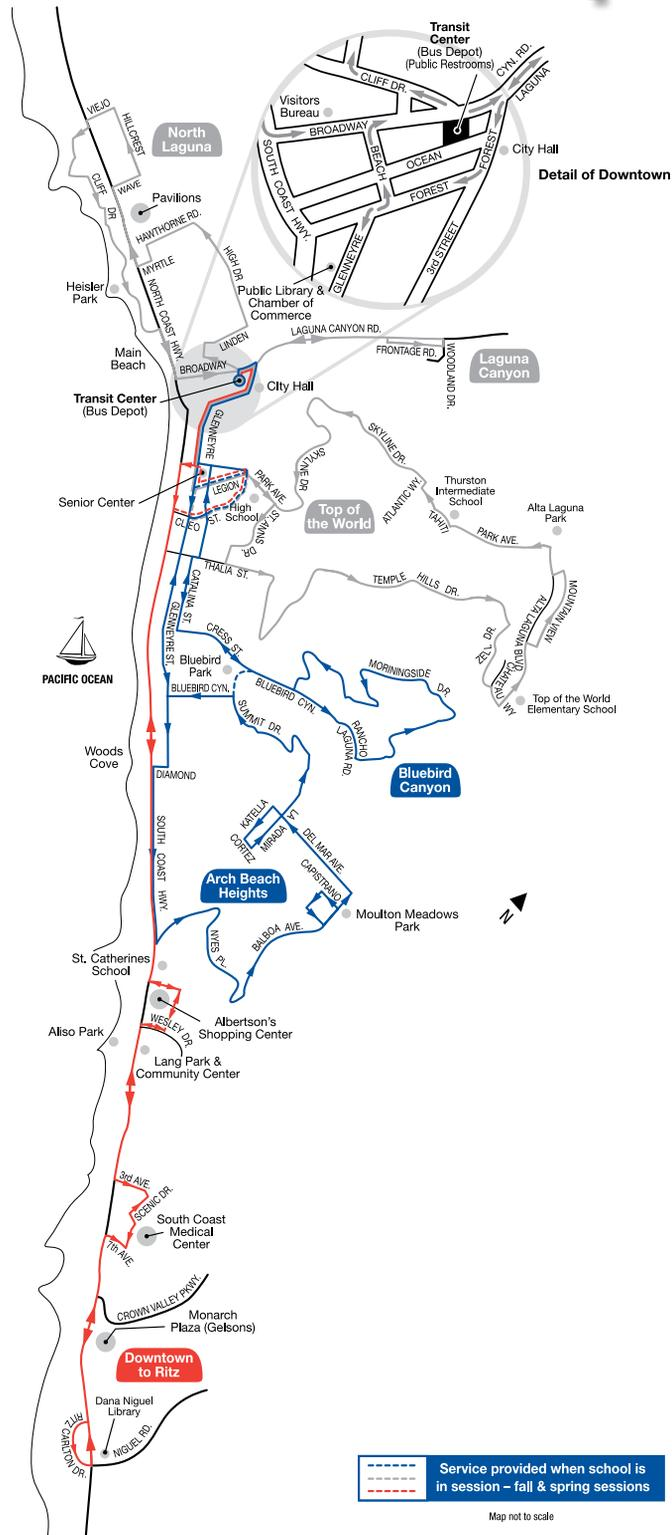
irvineshuttle.net
949-72-GOBUS
40237



Less Stress. More iShuttle.

Routing and times are subject to change. For current schedules and additional information, please visit www.irvineshuttle.net

Laguna Beach Transit Map



Routing and times are subject to change.

For current schedules and additional information, please visit www.lagunabeachcity.net/government/departments/publicworks/schedules/bus.htm

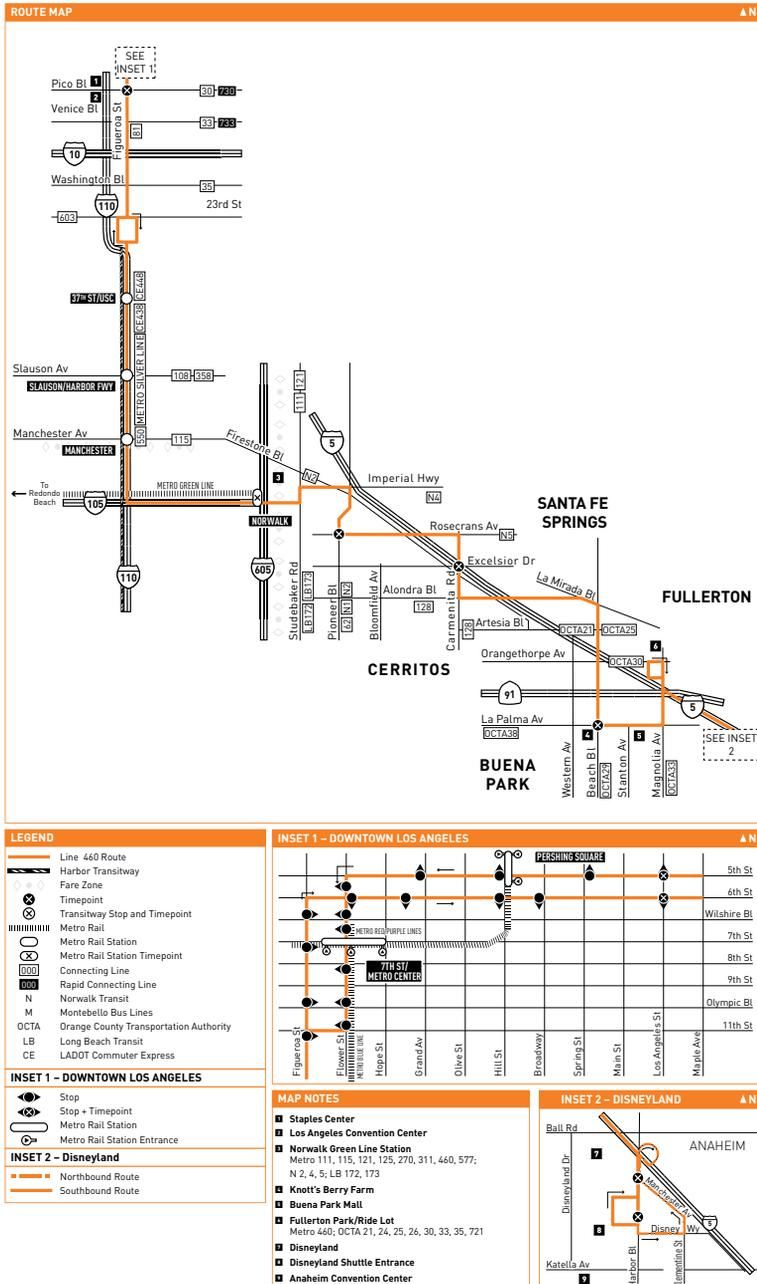
Metro Bus Schedules



Los Angeles County Metropolitan Transportation Authority's (Metro) Bus Routes and Schedules Serving Orange County
 Following are the Metro bus routes and schedules serving Orange County. All schedules were accurate at time of printing.
 For more information please contact Metro directly at www.metro.net or call 323-GO-METRO (466-3876).

Rutas y Horarios de la Autoridad de Transporte del Condado Metropolitano de Los Angeles (Metro) Que Dan Servicio al Condado de Orange

A continuación se detallan los horarios y de las rutas de la Metro que dan servicio al Condado de Orange. Todos los horarios eran exactos en la hora de la impresión. Para mas información, favor de comunicarse con la Metro directamente por el internet en www.metro.net o llame al 323-GO-METRO (466-3876).



Routing and times are subject to change. For current schedules and additional information, please visit www.metro.net

Metro Bus Schedules



Monday through Friday

Effective Jun 26 2011

460

Northbound – Westbound (Approximate Times)

ANAHEIM		BUENA PARK		NORWALK			LOS ANGELES
Disneyland	Manchester & Harbor	Knott's Berry Farm	Carmenita & Excelsior	Pioneer & Rosecrans	Norwalk Green Line Station	6th & Los Angeles	
4:00A	4:04A	4:21A	4:41A	4:51A	5:03A	5:35A	
—	—	—	5:10	5:21	5:34	6:11	
4:55	4:59	5:16	5:37	5:48	6:01	6:43	
—	—	—	6:00	6:12	6:26	7:11	
5:40	5:44	6:01	6:23	6:35	6:50	7:37	
5:59	6:03	6:22	6:46	6:58	7:14	8:02	
6:22	6:26	6:46	7:10	7:22	7:38	8:24	
6:44	6:49	7:09	7:34	7:47	8:03	8:48	
7:09	7:14	7:35	8:00	8:13	8:29	9:10	
7:37	7:42	8:03	8:27	8:40	8:56	9:34	
8:09	8:14	8:34	8:58	9:11	9:26	10:04	
8:40	8:45	9:05	9:28	9:41	9:56	10:34	
9:10	9:15	9:35	9:58	10:11	10:26	11:04	
9:40	9:45	10:05	10:28	10:41	10:56	11:33	
10:10	10:15	10:35	10:58	11:11	11:26	12:03P	
10:40	10:45	11:05	11:28	11:41	11:56	12:33	
11:10	11:15	11:35	11:58	12:11P	12:26P	1:03	
11:40	11:45	12:05P	12:28P	12:41	12:56	1:33	
12:09P	12:14P	12:35	12:58	1:11	1:26	2:03	
12:39	12:44	1:05	1:28	1:41	1:56	2:34	
1:09	1:14	1:35	1:58	2:11	2:26	3:04	
1:39	1:44	2:05	2:28	2:41	2:56	3:36	
2:05	2:10	2:32	2:56	3:10	3:26	4:07	
2:34	2:39	3:01	3:25	3:40	3:56	4:37	
3:02	3:07	3:29	3:54	4:09	4:26	5:10	
3:32	3:37	3:59	4:24	4:39	4:56	5:39	
4:00	4:05	4:28	4:54	5:09	5:26	6:08	
4:32	4:37	5:00	5:26	5:40	5:56	6:36	
5:04	5:09	5:32	5:57	6:10	6:26	7:03	
5:36	5:41	6:04	6:29	6:41	6:56	7:32	
6:11	6:16	6:38	7:01	7:12	7:26	8:02	
6:43	6:48	7:09	7:31	7:42	7:56	8:30	
7:16	7:21	7:41	8:03	8:13	8:26	9:02	
7:46	7:51	8:11	8:33	8:43	8:56	9:28	
8:17	8:22	8:42	9:04	9:14	9:26	9:59	
8:51	8:56	9:14	9:34	9:44	9:56	10:28	
9:29	9:33	9:50	10:10	10:20	10:32	11:04	
10:05	10:09	10:26	10:46	10:56	11:08	11:40	
10:45	10:49	11:06	11:26	11:36	11:48	12:20A	
11:25	11:29	11:46	12:06A	12:16A	12:28A	1:00	
12:20A	12:24A	12:41A	1:01	1:11	1:23	1:55	

Monday through Friday

460

Southbound – Eastbound (Approximate Times)

LOS ANGELES		NORWALK			BUENA PARK	ANAHEIM
5th & Los Angeles	Figuroa & Pico	Norwalk Green Line Station	Pioneer & Rosecrans	Carmenita & Excelsior	Knott's Berry Farm	Disneyland
4:00A	4:10A	4:36A	4:47A	4:56A	5:16A	5:36A
4:28	4:38	5:04	5:15	5:24	5:44	6:04
4:51	5:02	5:28	5:39	5:48	6:09	6:30
5:14	5:25	5:52	6:03	6:12	6:34	6:57
5:37	5:48	6:16	6:28	6:37	7:01	7:26
5:59	6:12	6:40	6:53	7:02	7:29	7:54
6:23	6:36	7:04	7:18	7:28	7:54	8:19
6:46	6:59	7:28	7:43	7:53	8:18	8:42
7:10	7:23	7:52	8:07	8:17	8:42	9:06
7:34	7:47	8:16	8:31	8:41	9:05	9:29
7:57	8:11	8:40	8:54	9:04	9:28	9:52
8:24	8:38	9:07	9:21	9:31	9:55	10:19
8:52	9:06	9:35	9:49	9:58	10:22	10:46
9:20	9:34	10:03	10:17	10:26	10:50	11:14
9:48	10:02	10:31	10:45	10:54	11:18	11:42
10:16	10:30	10:59	11:14	11:23	11:47	12:11P
10:44	10:58	11:27	11:42	11:51	12:16P	12:40
11:14	11:28	11:57	12:12P	12:21P	12:46	1:10
11:42	11:56	12:27P	12:42	12:52	1:18	1:42
12:12P	12:26P	12:57	1:12	1:22	1:48	2:13
12:40	12:55	1:27	1:42	1:52	2:18	2:43
1:10	1:25	1:57	2:12	2:22	2:48	3:13
1:37	1:52	2:27	2:42	2:53	3:21	3:46
2:07	2:22	2:57	3:13	3:24	3:52	4:18
2:36	2:51	3:27	3:44	3:55	4:23	4:50
3:05	3:20	3:57	4:14	4:25	4:53	5:20
3:34	3:49	4:27	4:45	4:57	5:26	5:53
4:04	4:19	4:57	5:15	5:27	5:55	6:22
4:33	4:49	5:29	5:47	5:58	6:24	6:50
5:09	5:25	6:04	6:22	6:33	6:59	7:23
5:52	6:08	6:44	6:59	7:08	7:32	7:55
6:36	6:52	7:24	7:37	7:46	8:09	8:32
7:20	7:35	8:04	8:17	8:26	8:47	9:08
8:05	8:17	8:44	8:57	9:06	9:26	9:46
8:46	8:58	9:24	9:36	9:45	10:05	10:25
9:33	9:43	10:09	10:20	10:29	10:49	11:09
10:18	10:28	10:54	11:05	11:14	11:34	11:54

Routing and times are subject to change. For current schedules and additional information, please visit www.metro.net

Metro Bus Schedules



Saturday

Effective Jun 26 2011

460

Northbound - Westbound (Approximate Times)

ANAHEIM		BUENA PARK	NORWALK			LOS ANGELES
Disneyland	Manchester & Harbor	Knott's Berry Farm	Carmenita & Excelsior	Pioneer & Rosecrans	Norwalk Green Line Station	6th & Los Angeles
5:00A	5:04A	5:21A	5:41A	5:51A	6:03A	6:38A
5:45	5:49	6:06	6:26	6:36	6:48	7:23
6:25	6:30	6:48	7:09	7:19	7:31	8:06
7:00	7:06	7:25	7:46	7:56	8:09	8:45
7:26	7:32	7:51	8:13	8:23	8:36	9:12
7:50	7:56	8:15	8:37	8:48	9:02	9:38
8:16	8:22	8:41	9:03	9:14	9:28	10:04
8:40	8:46	9:05	9:27	9:39	9:54	10:31
9:05	9:11	9:30	9:52	10:04	10:19	10:56
9:29	9:35	9:55	10:17	10:29	10:44	11:21
9:53	9:59	10:20	10:42	10:54	11:09	11:46
10:19	10:25	10:46	11:08	11:20	11:35	12:12P
10:47	10:53	11:14	11:36	11:48	12:03P	12:37
11:15	11:21	11:42	12:04P	12:16P	12:31	1:05
11:44	11:50	12:11P	12:33	12:45	1:00	1:34
12:13P	12:19P	12:41	1:03	1:14	1:29	2:06
12:42	12:48	1:10	1:32	1:43	1:58	2:35
1:11	1:17	1:39	2:01	2:12	2:27	3:01
1:40	1:46	2:08	2:30	2:41	2:56	3:33
2:06	2:12	2:34	2:56	3:07	3:22	3:59
2:31	2:37	2:59	3:21	3:32	3:47	4:24
2:56	3:02	3:24	3:46	3:57	4:12	4:45
3:21	3:27	3:49	4:11	4:22	4:37	5:14
3:45	3:51	4:14	4:36	4:47	5:02	5:39
4:10	4:16	4:39	5:01	5:12	5:27	6:04
4:35	4:41	5:04	5:26	5:38	5:52	6:25
5:00	5:06	5:29	5:51	6:03	6:17	6:54
5:26	5:32	5:54	6:16	6:28	6:42	7:15
5:52	5:58	6:20	6:42	6:53	7:07	7:43
6:17	6:23	6:45	7:07	7:18	7:32	8:08
6:44	6:50	7:12	7:34	7:44	7:58	8:31
7:14	7:20	7:41	8:03	8:13	8:26	9:02
7:45	7:51	8:11	8:33	8:43	8:56	9:28
8:17	8:22	8:42	9:04	9:14	9:26	9:59
8:51	8:56	9:14	9:34	9:44	9:56	10:28
9:29	9:33	9:50	10:10	10:20	10:32	11:04
10:05	10:09	10:26	10:46	10:56	11:08	11:40
10:45	10:49	11:06	11:26	11:36	11:48	12:20A
11:25	11:29	11:46	12:06A	12:16A	12:28A	1:00
12:20A	12:24A	12:41A	1:01	1:11	1:23	1:55

Saturday

460

Southbound - Eastbound (Approximate Times)

LOS ANGELES		NORWALK			BUENA PARK	ANAHEIM
5th & Los Angeles	Figueroa & Pico	Norwalk Green Line Station	Pioneer & Rosecrans	Carmenita & Excelsior	Knott's Berry Farm	Disneyland
4:32A	4:42A	5:08A	5:19A	5:27A	5:47A	6:08A
5:06	5:16	5:43	5:54	6:02	6:23	6:46
5:39	5:49	6:17	6:28	6:36	6:58	7:21
6:12	6:22	6:50	7:02	7:10	7:32	7:55
6:36	6:48	7:16	7:28	7:36	7:58	8:21
7:02	7:14	7:42	7:55	8:03	8:25	8:48
7:27	7:39	8:07	8:20	8:29	8:51	9:14
7:51	8:03	8:32	8:45	8:54	9:17	9:41
8:14	8:26	8:56	9:09	9:18	9:41	10:06
8:38	8:50	9:20	9:33	9:42	10:06	10:31
9:03	9:15	9:45	9:59	10:08	10:32	10:57
9:29	9:41	10:11	10:25	10:34	10:58	11:23
9:57	10:09	10:39	10:53	11:02	11:26	11:51
10:27	10:39	11:09	11:23	11:32	11:56	12:21P
10:56	11:09	11:39	11:53	12:02P	12:26P	12:51
11:26	11:39	12:09P	12:23P	12:32	12:56	1:21
11:54	12:07P	12:37	12:52	1:01	1:25	1:50
12:21P	12:34	1:04	1:19	1:28	1:52	2:17
12:47	1:00	1:30	1:45	1:54	2:18	2:43
1:11	1:24	1:55	2:10	2:19	2:43	3:08
1:35	1:49	2:20	2:35	2:44	3:08	3:33
1:54	2:08	2:40	2:55	3:04	3:28	3:53
2:23	2:37	3:09	3:24	3:33	3:57	4:22
2:46	3:00	3:33	3:48	3:57	4:21	4:46
3:11	3:25	3:57	4:12	4:21	4:45	5:10
3:36	3:50	4:22	4:37	4:46	5:10	5:35
4:01	4:15	4:47	5:02	5:11	5:35	6:00
4:29	4:43	5:14	5:29	5:38	6:02	6:27
5:00	5:14	5:44	5:59	6:08	6:32	6:56
5:32	5:46	6:15	6:30	6:39	7:02	7:25
6:05	6:18	6:47	7:02	7:11	7:33	7:56
6:40	6:52	7:21	7:36	7:45	8:06	8:29
7:23	7:35	8:04	8:17	8:26	8:47	9:08
8:05	8:17	8:44	8:57	9:06	9:26	9:46
8:46	8:58	9:24	9:36	9:45	10:05	10:25
9:33	9:43	10:09	10:20	10:29	10:49	11:09
10:18	10:28	10:54	11:05	11:14	11:34	11:54

Routing and times are subject to change. For current schedules and additional information, please visit www.metro.net

Metro Bus Schedules



Sunday & Holiday 460

Northbound – Westbound (Approximate Times)

ANAHEIM		BUENA PARK		NORWALK		LOS ANGELES	
Disneyland	Manchester & Harbor	Knott's Berry Farm	Carmenita & Excelsior	Pioneer & Rosecrans	Norwalk Green Line Station	6th & Los Angeles	
5:00A	5:04A	5:21A	5:41A	5:52A	6:03A	6:38A	
5:50	5:54	6:11	6:32	6:44	6:56	7:31	
6:42	6:46	7:03	7:24	7:36	7:49	8:24	
7:15	7:20	7:38	7:59	8:11	8:24	8:59	
7:43	7:48	8:06	8:27	8:39	8:52	9:27	
8:10	8:16	8:34	8:55	9:07	9:20	9:55	
8:39	8:45	9:03	9:23	9:35	9:48	10:24	
9:05	9:11	9:30	9:50	10:02	10:16	10:52	
9:34	9:40	9:59	10:19	10:31	10:45	11:21	
10:02	10:08	10:28	10:49	11:01	11:15	11:51	
10:32	10:38	10:58	11:19	11:31	11:45	12:21P	
11:01	11:07	11:27	11:48	11:59	12:15P	12:50	
11:30	11:36	11:57	12:18P	12:30P	12:45	1:21	
11:59	12:06P	12:27P	12:48	1:00	1:15	1:50	
12:30P	12:36	12:57	1:18	1:30	1:45	2:20	
1:00	1:06	1:27	1:48	2:00	2:15	2:51	
1:30	1:36	1:57	2:18	2:30	2:45	3:21	
2:00	2:06	2:27	2:48	3:00	3:15	3:49	
2:30	2:36	2:57	3:18	3:30	3:45	4:21	
3:00	3:06	3:27	3:48	4:00	4:15	4:49	
3:30	3:36	3:57	4:18	4:30	4:45	5:21	
3:57	4:03	4:24	4:45	4:57	5:12	5:48	
4:24	4:30	4:51	5:13	5:25	5:39	6:15	
4:52	4:58	5:19	5:41	5:52	6:06	6:42	
5:20	5:26	5:46	6:08	6:19	6:33	7:06	
5:47	5:53	6:13	6:35	6:46	7:00	7:36	
6:16	6:22	6:42	7:04	7:15	7:28	8:04	
6:44	6:50	7:10	7:32	7:43	7:56	8:29	
7:15	7:21	7:41	8:03	8:13	8:26	9:02	
7:45	7:51	8:11	8:33	8:43	8:56	9:28	
8:17	8:22	8:42	9:04	9:14	9:26	9:59	
8:51	8:56	9:14	9:34	9:44	9:56	10:28	
9:29	9:33	9:50	10:10	10:20	10:32	11:04	
10:05	10:09	10:26	10:46	10:56	11:08	11:40	
10:45	10:49	11:06	11:26	11:36	11:48	12:20A	
11:25	11:29	11:46	12:06A	12:16A	12:28A	1:00	
12:20A	12:24A	12:41A	1:01	1:11	1:23	1:55	

Sunday & Holiday 460

Southbound – Eastbound (Approximate Times)

LOS ANGELES		NORWALK			BUENA PARK		ANAHEIM
5th & Los Angeles	Figuroa & Pico	Norwalk Green Line Station	Pioneer & Rosecrans	Carmenita & Excelsior	Knott's Berry Farm	Disneyland	
4:50A	5:00A	5:26A	5:37A	5:45A	6:05A	6:27A	
5:32	5:42	6:08	6:19	6:27	6:48	7:10	
6:03	6:15	6:42	6:53	7:01	7:22	7:45	
6:36	6:48	7:15	7:27	7:35	7:56	8:20	
7:04	7:16	7:43	7:56	8:05	8:26	8:50	
7:32	7:44	8:11	8:24	8:33	8:54	9:18	
8:00	8:12	8:39	8:52	9:01	9:23	9:47	
8:27	8:39	9:07	9:20	9:29	9:51	10:15	
8:55	9:07	9:35	9:48	9:57	10:20	10:44	
9:23	9:35	10:03	10:16	10:25	10:48	11:12	
9:53	10:05	10:33	10:46	10:55	11:18	11:42	
10:23	10:35	11:03	11:16	11:25	11:48	12:12P	
10:54	11:06	11:33	11:46	11:55	12:18P	12:42	
11:24	11:36	12:03P	12:17P	12:26P	12:50	1:14	
11:54	12:06P	12:33	12:47	12:56	1:20	1:44	
12:23P	12:36	1:03	1:17	1:26	1:50	2:14	
12:51	1:04	1:31	1:45	1:54	2:18	2:42	
1:17	1:31	1:59	2:13	2:22	2:46	3:10	
1:44	1:59	2:27	2:41	2:50	3:13	3:37	
2:12	2:27	2:55	3:09	3:18	3:41	4:05	
2:41	2:56	3:24	3:38	3:47	4:10	4:34	
3:10	3:25	3:53	4:07	4:16	4:39	5:03	
3:39	3:54	4:22	4:36	4:45	5:08	5:32	
4:08	4:23	4:51	5:05	5:14	5:37	6:01	
4:40	4:54	5:21	5:35	5:44	6:06	6:30	
5:10	5:24	5:51	6:05	6:14	6:36	7:00	
5:40	5:54	6:21	6:35	6:44	7:06	7:29	
6:13	6:27	6:54	7:08	7:17	7:39	8:02	
6:47	7:01	7:28	7:41	7:50	8:12	8:35	
7:25	7:37	8:04	8:17	8:26	8:47	9:08	
8:05	8:17	8:44	8:57	9:06	9:26	9:46	
8:46	8:58	9:24	9:36	9:45	10:05	10:25	
9:33	9:43	10:09	10:20	10:29	10:49	11:09	
10:18	10:28	10:54	11:05	11:14	11:34	11:54	

Routing and times are subject to change. For current schedules and additional information, please visit www.metro.net

RTA Schedules



216 Downtown Terminal to Village at Orange

\$3.00 GEN. FARE EACH WAY
FREE WITH VALID METROLINK PASS

Also serving: Riverside, The Galleria at Tyler, Corona, and Village at Orange, Orange County. **No service on:** New Year's Day, Memorial Day, Independence Day, Labor Day, Thanksgiving Day and Christmas Day.

Routing and timetables subject to change.

West Portion of 216

Route may be deviated due to traffic conditions.

Corona Transit Center Boarding Diagram | Page 32

Corona Transit Center

Corona Crusier

3 | 206 | 216

Heim Ave
Canal St
Layover WB ends EB starts
Lustin Ave
Meats Ave
55
Stop
91
Tustin
North Ranch
West Canyon
Orange
Riverside County
Green River
Serritas Club
Main
Corona
Park-and-Ride
91
PR

East Portion of 216

Downtown Terminal Boarding Diagram | Page 30

Galleria at Tyler

Downtown Terminal

1 10 12 13 14
15 16 22 29 49
204 208 210 212 216
OmniTrans

Downtown Terminal

5
Mission Inn
Lime
Market
91
Mulberry
University
Mokiley
Magnolia
Van Buren
Dyer
Galleria at Tyler
Corona Park-and-Ride
Grain Blvd
91
PR

Legend | Map not to scale

- 1 Time and/or Transfer Point
- T Transfer Point and Information
- I Inset Map
- PR Park-And-Ride

< Continued above

216 Weekdays | Eastbound to Riverside

A.M. times are in PLAIN, P.M. times are in BOLD | Times are approximate

Canal & Meats	Village of Orange	Corona Transit Center	Galleria at Tyler	Downtown Terminal
1	2	3	4	5
5:50	6:02	6:34	6:51	7:11
7:12	7:24	7:56	8:13	8:33
8:46	8:58	9:30	9:47	10:07
2:28	2:40	3:18	3:40	4:00
3:33	3:45	4:23	4:45	5:05
5:04	5:16	5:54	6:16	6:36
6:29	6:41	7:19	7:41	8:01

216 Weekdays | Westbound to Orange County

A.M. times are in PLAIN, P.M. times are in BOLD | Times are approximate

Downtown Terminal	Galleria at Tyler	Corona Transit Center	Canal & Meats
5	4	3	1
4:35	4:51	5:06	5:40
5:50	6:06	6:28	7:02
7:21	7:37	7:59	8:36
1:15	1:34	1:49	2:19
2:20	2:39	2:54	3:24
3:50	4:09	4:24	4:54
5:15	5:34	5:49	6:19

216 Weekends | Eastbound to Riverside

A.M. times are in PLAIN, P.M. times are in BOLD | Times are approximate

Canal & Meats	Village of Orange	Corona Transit Center	Galleria at Tyler	Downtown Terminal
1	2	3	4	5
9:13	9:22	9:52	10:07	10:26
11:49	11:58	12:28	12:43	1:02
3:46	3:55	4:27	4:48	5:07
6:16	6:25	6:57	7:18	7:37

216 Weekends | Westbound to Orange County

A.M. times are in PLAIN, P.M. times are in BOLD | Times are approximate

Downtown Terminal	Galleria at Tyler	Corona Transit Center	Canal & Meats
5	4	3	1
8:00	8:15	8:29	9:03
10:36	10:51	11:05	11:39
2:30	2:49	3:04	3:36
4:55	5:14	5:34	6:06

Routing and times are subject to change. For current schedules and additional information, please visit www.riversidetransit.com

Amtrak Schedules



ORANGE COUNTY LINE • AMTRAK SERVICE

Oceanside to LA

DAILY

Amtrak Service No.	A763	A565	A599	A567	A769	A573	A777	A579	A583	A785	A591	A595	A597
Oceanside ★	7:01	7:48	7:55	8:54	10:17	11:43	12:57	2:31	3:50	4:59	7:06	9:15	10:05
San Clemente Pier ★	↓	↓	↓	↓	↓	↓	↓	↓	4:11	5:20	↓	↓	↓
San Clemente	↓	↓	↓	↓	↓	↓	↓	↓	↓	↓	↓	↓	↓
San Juan Capistrano ★	7:34	8:18	↓	9:28	10:48	12:12	1:27	3:01	4:24	5:32	7:41	9:44	10:34
Laguna Niguel/Mission Viejo	↓	8:26	↓	9:36	↓	12:20	↓	↓	↓	↓	↓	↓	↓
Irvine ★	7:48	8:37	8:37	9:46	11:03	12:30	1:43	3:17	4:39	5:49	7:57	10:00	10:50
Tustin	↓	↓	↓	↓	↓	↓	↓	↓	↓	↓	↓	↓	↓
Santa Ana ★	7:58	8:50	↓	9:56	11:14	12:40	1:53	3:27	4:50	5:59	8:09	10:12	11:02
Orange	↓	8:56	↓	10:01	↓	↓	↓	↓	↓	↓	↓	↓	↓
Anaheim ★	8:07	9:01	8:54	10:06	11:23	12:48	2:02	3:35	4:59	6:08	8:18	10:20	11:10
Fullerton ★	8:16	9:11	↓	10:14	11:33	12:57	2:12	3:45	5:09	6:16	8:29	10:29	11:19
Buena Park	↓	↓	↓	↓	↓	↓	↓	↓	↓	↓	↓	↓	↓
Norwalk/Santa Fe Springs	↓	↓	↓	↓	↓	1:09	↓	↓	↓	↓	↓	↓	↓
Commerce	↓	↓	↓	↓	↓	↓	↓	↓	↓	↓	↓	↓	↓
L.A. Union Station ★	8:50	9:45	9:35	10:50	12:10	1:35	2:45	4:20	5:45	6:55	9:05	11:05	11:55
		Sa-Su	M-F	AMTRAK TRAINS FOR MONTHLY PASS HOLDERS ONLY								M-Th	F-Su

ORANGE COUNTY LINE • AMTRAK SERVICE

LA to Oceanside

DAILY

Amtrak Service No.	A562	A564	A566	A768	A572	A774	A580	A582	A784	A790	A1790	A796
L.A. Union Station ★	6:15	7:20	8:30	9:40	11:10	12:30	3:05	4:10	5:10	7:30	7:30	10:10
Commerce	↓	↓	↓	↓	↓	↓	↓	↓	↓	↓	↓	↓
Norwalk/Santa Fe Springs	↓	↓	↓	↓	↓	↓	↓	↓	↓	7:53	7:53	↓
Buena Park	↓	↓	↓	↓	↓	↓	↓	↓	↓	↓	↓	↓
Fullerton ★	6:44	7:49	8:59	10:09	11:39	12:59	3:34	4:39	5:39	8:02	8:02	10:39
Anaheim ★	6:52	7:58	9:08	10:20	11:48	1:08	3:43	4:48	5:48	8:11	8:11	10:48
Orange	↓	↓	9:13	↓	↓	↓	↓	↓	↓	↓	↓	↓
Santa Ana ★	7:00	8:06	9:19	10:29	11:57	1:17	3:51	4:56	5:57	8:19	8:19	10:57
Tustin	↓	↓	↓	↓	↓	↓	↓	↓	↓	↓	↓	↓
Irvine ★	7:13	8:21	9:30	10:40	12:12	1:29	4:01	5:07	6:09	8:32	8:32	11:08
Laguna Niguel/Mission Viejo	↓	↓	9:40	↓	↓	↓	↓	↓	↓	8:42	8:42	↓
San Juan Capistrano ★	7:26	8:36	9:46	10:57	12:26	1:43	4:14	5:22	6:22	8:48	8:48	11:21
San Clemente	↓	↓	↓	↓	↓	↓	↓	↓	↓	↓	↓	↓
San Clemente Pier ★	↓	↓	9:57	11:08	↓	↓	↓	↓	↓	↓	↓	↓
Oceanside ★	8:03	9:08	10:22	11:29	12:59	2:16	4:48	5:56	6:59	9:19	9:19	11:52
										M-F	Sa-Su	

AMTRAK TRAINS FOR MONTHLY PASS HOLDERS ONLY

NOTES

- ↓ Train does not stop at this station
- ↓ Express Train
- D Stops to discharge only
- Transfer Trains
- Train may leave up to five minutes ahead of schedule

★ Metrolink/Amtrak Shared Station

A Amtrak train. Only Metrolink monthly pass holders may travel on Amtrak at no additional cost as part of the Rail® program. Please visit metrolinktrains.com for conditions of use.

FRI Train operates on Fridays only

Amtrak bus

MA These Amtrak trains are available to passengers with any type of valid Metrolink ticket, and cannot accommodate bicycles

AM times PM times

Boarding information is available at each station

Routing and times are subject to change. For current schedules and additional information, please visit www.amtrak.com

Amtrak Schedules



INLAND EMPIRE - ORANGE COUNTY LINE • AMTRAK SERVICE

MONDAY THROUGH FRIDAY

Amtrak Service No.	A763	A565	A567	A769	A573	A775	A579	A583	A785	A589	A595	A597	
Oceanside ★	7:01	7:55	8:58	10:18	11:39	12:49	2:14	3:50	4:52	6:44	9:09	10:04	11:15
San Clemente Pier ★	↓	↓	↓	↓	↓	↓	↓	4:11	5:15	↓	↓	↓	↓
San Clemente								↓	↓	↓	↓	↓	↓
San Juan Capistrano ★	7:31	8:28	9:29	10:49	12:10	1:21	2:47	4:22	5:26	7:25	9:41	10:38	11:50
Laguna Niguel/Mission Viejo	↓	8:35	9:36	↓	12:17	↓	↓	↓	↓	↓	↓	↓	↓
Irvine ★	7:46	8:46	9:47	11:05	12:28	1:36	3:03	4:37	5:41	7:44	9:56	10:53	12:05
Tustin	↓	↓	↓	↓	↓	↓	↓	↓	↓	↓	↓	↓	↓
Santa Ana ★	7:57	8:57	9:58	11:17	12:39	1:49	3:14	4:48	5:52	8:00	10:09	11:06	12:25
Orange		9:02	10:03										
Anaheim Canyon													
West Corona													
North Main Corona													
Riverside-La Sierra													
Riverside-Downtown													
San Bernardino													

AMTRAK TRAINS FOR MONTHLY PASS HOLDERS ONLY

FRI

MONDAY THROUGH FRIDAY

Amtrak Service No.	A562	A564	A566	A768	A572	A774	A578	A582	A784	A590	A592	A796
San Bernardino												
Riverside-Downtown												
Riverside-La Sierra												
North Main Corona												
West Corona												
Anaheim Canyon												
Orange			9:13			2:43						
Santa Ana ★	6:53	8:08	9:20	10:30	11:58	1:13	2:50	4:58	5:58	8:03	9:20	10:58
Tustin	↓	↓	↓	↓	↓	↓	↓	↓	↓	↓	↓	↓
Irvine ★	7:04	8:22	9:31	10:41	12:11	1:24	3:01	5:09	6:11	8:17	9:31	11:09
Laguna Niguel/Mission Viejo	↓	↓	9:41	↓	↓	↓	3:11	↓	↓	↓	9:41	↓
San Juan Capistrano ★	7:18	8:40	9:48	11:00	12:25	1:38	3:18	5:23	6:25	8:31	9:48	11:23
San Clemente			↓	↓	↓	↓	↓	↓	↓	↓	↓	↓
San Clemente Pier ★			10:00	11:11	↓	↓	↓	↓	↓	↓	↓	↓
Oceanside ★	7:56	9:13	10:23	11:33	12:59	2:12	3:48	5:55	6:57	9:03	10:19	11:55

AMTRAK TRAINS FOR MONTHLY PASS HOLDERS ONLY

FRI

NOTES

- ↓ Train does not stop at this station
- ↓ Express Train
- D Stops to discharge only
- Transfer Trains
- Train may leave up to five minutes ahead of schedule

★ Metrolink/Amtrak Shared Station

A Amtrak train. Only Metrolink monthly pass holders may travel on Amtrak at no additional cost as part of the Rail® program. Please visit metrolinktrains.com for conditions of use.

FRI Train operates on Fridays only

Amtrak bus

MA These Amtrak trains are available to passengers with any type of valid Metrolink ticket, and cannot accommodate bicycles

AM times PM times

Boarding information is available at each station

Routing and times are subject to change. For current schedules and additional information, please visit www.amtrak.com

Metrolink Schedules

METROLINK

ORANGE COUNTY LINE • 600 SERIES

Oceanside to LA

MONDAY THROUGH FRIDAY

Metrolink Service No.	681	601	701	603	605	703	683	607	685	850	687	800	802	705	641	804	609	806	689	808	643	707	810	645
Oceanside ★	4:39	5:16	5:45					6:36	7:35						2:47	3:23			4:27					
San Clemente Pier ★		↓	↓					↓	↓						↓	↓			↓					
San Clemente	5:02	5:39	6:09					6:59	7:58						3:11	3:46			4:50					
San Juan Capistrano ★	5:11	5:48	6:18					7:08	8:07				1:50		3:23	4:05			5:10					
Laguna Niguel/Mission Viejo	4:05	5:17	5:54	6:24				7:14	7:55	8:14	8:40	9:05	1:56		3:28	4:00	4:10			5:20	5:50	6:30	8:50	
Irvine ★	4:14	5:26	6:03	6:33			7:05	7:23	8:04	8:23	8:49	9:14	2:05		3:37	4:10	4:19	4:55	5:10	5:29	5:59	6:39	9:01	
Tustin	4:22	5:33	6:10	6:40			7:13	7:31	8:12	8:30	8:56	9:20	2:12		3:44	4:17	4:27	5:02	5:17	5:36	6:05	6:46	9:08	
Santa Ana ★	4:28	5:40	6:17	6:47			7:19	7:37	8:18	8:37	9:02	9:26	2:19		3:50	4:24	4:32	5:08	5:22	5:43	6:11	6:53	9:13	
Orange	4:33	5:45	6:22	6:52			7:24	7:42	8:23	8:42	9:07	9:31	2:24		3:55	4:29	4:37	5:13	5:27	5:48	6:16	6:58	9:18	
Anaheim ★	4:37	5:49	6:26	6:56			7:28	7:46	8:27	8:46	9:11				3:59	4:41		5:31		6:20			9:22	
Fullerton ★	4:46	5:58	6:35	7:05	7:18	7:36	7:55	8:36	9:20					3:19	4:10	4:49		5:39		6:31	6:41		9:35	
Buena Park	4:53	6:04	6:25	6:41	7:11	7:25	7:43	8:02	8:43	9:26					3:27	4:57		5:46		6:49				
Norwalk/Santa Fe Springs	5:00	6:12	6:33	6:49	7:19	7:33	7:50	8:09	8:50	9:34					3:34	5:03		5:53		6:56				
Commerce	↓	↓	↓	↓	↓	↓	↓	↓	↓	↓					↓	↓		↓		↓				
L.A. Union Station ★	5:28	6:40	7:05	7:20	7:50	8:05	8:15	8:40	9:25	10:02					4:05	5:35		6:20		7:25				

700 series trains travel via the 91 Line. 800 series trains travel via the Inland Empire-Orange County Line.

ORANGE COUNTY LINE • 600 SERIES

LA to Oceanside

MONDAY THROUGH FRIDAY

Metrolink Service No.	700	803	702	805	807	682	809	600	851	811	704	684	602	813	686	640	706	604	688	708	606	608	642	644
L.A. Union Station ★	5:45		6:25			6:45		8:00			12:45	2:25	3:20		3:50	4:20	4:30	4:50	5:25	5:40	6:30			
Commerce	↓		↓			↓		↓			↓	↓	3:34		4:04		↓	4:44	↓	↓	5:54	↓		
Norwalk/Santa Fe Springs	6:06		6:46			7:06		8:21			1:06	2:46	3:44		4:14	4:41	4:54	5:11	5:46	6:04	6:51			
Buena Park	6:12		6:52			7:12		8:27			1:12	2:52	3:51		4:20	4:47	5:00	5:17	5:52	6:10	6:57			
Fullerton ★	6:19		6:59			7:19		8:34			1:19	2:59	3:57		4:27	4:50	4:54	5:07	5:24	5:59	6:17	7:04	7:45	10:00
Anaheim ★						7:28		8:43			3:08	4:06	4:36	4:59	5:16	5:33		5:32	5:58	6:26	7:13	7:54	10:09	
Orange	5:57		6:29	7:05	7:33	8:16	8:47	11:31	12:29		3:13	4:10	4:19	4:41	5:03	5:20	5:38	6:30	7:17	7:58	10:13			
Santa Ana ★	6:03		6:35	7:11	7:39	8:22	8:53	11:37	12:35		3:19	4:16	4:25	4:47	5:09	5:26	5:44	6:36	7:23	8:04	10:19			
Tustin	6:09		6:41	7:17	7:45	8:28	8:59	11:43	12:41		3:25	4:22	4:31	4:53	5:15	5:32	5:50	6:42	7:29	8:10	10:25			
Irvine ★	6:18		6:53	7:26	7:54	8:37	9:08	11:51	12:50		3:34	4:33	4:45	5:00	5:23	5:41	5:59	6:51	7:38	8:18	10:34			
Laguna Niguel/Mission Viejo	6:26			7:40	8:05	8:50	9:17	11:59	12:58		3:45	4:41		5:35	5:49	6:15		6:59	7:46	8:30	10:43			
San Juan Capistrano ★	6:32							9:23	12:04	1:10				4:48				5:56		7:06	7:53	10:48		
San Clemente	6:43							9:33	12:16					5:02				6:08		7:18	8:05	10:58		
San Clemente Pier ★								↓	↓	↓				↓				↓		↓	↓	↓	↓	↓
Oceanside ★			7:15					10:10	12:50					5:30				6:37		7:46	8:32	11:27		

ORANGE COUNTY LINE

Oceanside to LA

LA to Oceanside

SATURDAY AND SUNDAY

Metrolink Service No.	661	663	860
Oceanside ★	8:42		4:32
San Clemente Pier ★			↓
San Clemente	9:02		4:56
San Juan Capistrano ★	9:11		5:05
Laguna Niguel/Mission Viejo	9:16	2:45	5:10
Irvine ★	9:25	2:54	5:19
Tustin	9:31	3:00	5:25
Santa Ana ★	9:37	3:06	5:32
Orange	9:42	3:11	5:37
Anaheim ★	9:46	3:15	
Fullerton ★	9:54	3:23	
Buena Park	10:00	3:29	
Norwalk/Santa Fe Springs	10:06	3:35	
Commerce	↓	↓	
L.A. Union Station ★	10:40	4:10	

SATURDAY AND SUNDAY

Metrolink Service No.	859	662	664
L.A. Union Station ★	11:50		4:40
Commerce			↓
Norwalk/Santa Fe Springs	12:11		5:01
Buena Park	12:17		5:07
Fullerton ★	12:23		5:13
Anaheim ★	12:31		5:21
Orange	10:08	12:35	5:25
Santa Ana ★	10:13	12:40	5:30
Tustin	10:19	12:46	5:36
Irvine ★	10:26	12:53	5:43
Laguna Niguel/Mission Viejo	10:35	1:09	5:52
San Juan Capistrano ★	10:40		5:57
San Clemente	10:50		6:06
San Clemente Pier ★	↓		↓
Oceanside ★	11:29		6:40

NOTES

- ↓ Train does not stop at this station
- ★ Metrolink/Amtrak Shared Station
- ↓ Express Train
- A Amtrak train. Only Metrolink monthly pass holders may travel on Amtrak at no additional cost as part of the Rail® program. Please visit metrolinktrains.com for conditions of use.
- D Stops to discharge only
- Transfer Trains
- FRI Train operates on Fridays only
- Train may leave up to five minutes ahead of schedule
- Amtrak bus

MA These Amtrak trains are available to passengers with any type of valid Metrolink ticket, and cannot accommodate bicycles

AM times PM times

Boarding information is available at each station

Routing and times are subject to change. For current schedules and additional information, please visit www.octa.net/metrolink or www.metrolinktrains.com

Metrolink Schedules

METROLINK

INLAND EMPIRE - ORANGE COUNTY LINE • 800 SERIES

Oceanside to San Bernardino

MONDAY THROUGH FRIDAY

Metrolink Service No.	681	601	603	700	605	702	683	607	685	850	687	800	704	802	641	804	609	706	806	689	808	643	708	810	645
Oceanside ★		4:39	5:16		5:45			6:36		7:35					2:47		3:23							4:27	
San Clemente Pier ★		↓	↓		↓			↓		↓					↓		↓						↓		
San Clemente		5:02	5:39		6:09			6:59		7:58					3:11		3:46							4:50	
San Juan Capistrano ★		5:11	5:48		6:18			7:08		8:07					1:50	3:23	4:05						5:10		
Laguna Niguel/Mission Viejo	4:05	5:17	5:54		6:24			7:14	7:55	8:14	8:40	9:05		1:56	3:28	4:00	4:10					5:20	5:50	6:30	8:50
Irvine ★	4:14	5:26	6:03		6:33		7:05	7:23	8:04	8:23	8:49	9:14		2:05	3:37	4:10	4:19		4:55	5:10	5:29	5:59	6:39	9:01	
Tustin	4:22	5:33	6:10		6:40		7:13	7:31	8:12	8:30	8:56	9:20		2:12	3:44	4:17	4:27		5:02	5:17	5:36	6:05	6:46	9:08	
Santa Ana ★	4:28	5:40	6:17		6:47		7:19	7:37	8:18	8:37	9:02	9:26		2:19	3:50	4:24	4:32		5:08	5:22	5:43	6:11	6:53	9:13	
Orange	4:33	5:45	6:22		6:52		7:24	7:42	8:23	8:42	9:07	9:31		2:24	3:55	4:29	4:37		5:13	5:27	5:48	6:16	6:58	9:18	
Anaheim Canyon									8:49	9:38	2:31			4:36			5:20		5:55				7:05		
West Corona			6:43		7:23				9:08	9:57	1:43	2:50		4:55		5:18	5:39		6:14			6:23	7:24		
North Main Corona			6:50		7:30				9:15	10:04	1:50	2:56		5:02		5:25	5:46		6:21			6:30	7:31		
Riverside-La Sierra			6:59		7:39				9:24	10:13	1:59	3:04		5:11		5:34	5:55		6:30			6:39	7:41		
Riverside-Downtown			7:15		8:05				9:45	10:24	2:20	3:20		5:22		5:55	6:06		6:41			7:00	8:05		
San Bernardino											10:50				5:45		6:35		7:10						

600 series trains travel via the Orange County Line. 700 series trains travel via the 91 Line.

INLAND EMPIRE - ORANGE COUNTY LINE • 800 SERIES

San Bernardino to Oceanside

MONDAY THROUGH FRIDAY

Metrolink Service No.	803	701	805	807	703	682	809	600	851	811	705	684	602	813	686	640	604	688	707	606	608	642	644	
San Bernardino	4:48		5:20	5:56						11:20														
Riverside-Downtown	5:06	5:29	5:38	6:14	6:29		7:25	10:40	11:38	2:30				3:30							5:52			
Riverside-La Sierra	5:16	5:39	5:48	6:24	6:39		7:35	10:50	11:48	2:40				3:40							6:02			
North Main Corona	5:24	5:47	5:56	6:32	6:47		7:43	10:58	11:56	2:48				3:48							6:10			
West Corona	5:30	5:53	6:02	6:38	6:53		7:49	11:04	12:02	2:54				3:54							6:16			
Anaheim Canyon	5:50		6:22	6:58			8:09		11:24	12:22				4:12										
Orange	5:57	6:29	7:05		7:33	8:16	8:47	11:31	12:29		3:13	4:10	4:19	4:41	5:03	5:20	5:38		6:30	7:17	7:58	10:13		
Santa Ana ★	6:03	6:35	7:11		7:39	8:22	8:53	11:37	12:35		3:19	4:16	4:25	4:47	5:09	5:26	5:44		6:36	7:23	8:04	10:19		
Tustin	6:09	6:41	7:17		7:45	8:28	8:59	11:43	12:41		3:25	4:22	4:31	4:53	5:15	5:32	5:50		6:42	7:29	8:10	10:25		
Irvine ★	6:18	6:53	7:26		7:54	8:37	9:08	11:51	12:50		3:34	4:33	4:45	5:00	5:23	5:41	5:59		6:51	7:38	8:18	10:34		
Laguna Niguel/Mission Viejo	6:26		7:40		8:05	8:50	9:17	11:59	12:58		3:45	4:41		5:35	5:49	6:15			6:59	7:46	8:30	10:43		
San Juan Capistrano ★	6:32							9:23	12:04	1:10				4:48					7:06	7:53	10:48			
San Clemente	6:43							9:33	12:16					5:02					6:08		7:18	8:05	10:58	
San Clemente Pier ★	↓							↓	↓					↓					↓		↓	↓	↓	
Oceanside ★	7:15							10:10	12:50					5:30					6:37		7:46	8:32	11:27	

INLAND EMPIRE - ORANGE COUNTY LINE • 800 SERIES

San Bernardino to Oceanside

SATURDAY AND SUNDAY

Metrolink Service No.	661	663	860
Oceanside ★	8:42		4:32
San Clemente Pier ★	↓		↓
San Clemente	9:02		4:56
San Juan Capistrano ★	9:11		5:05
Laguna Niguel/Mission Viejo	9:16	2:45	5:10
Irvine ★	9:25	2:54	5:19
Tustin	9:31	3:00	5:25
Santa Ana ★	9:37	3:06	5:32
Orange	9:42	3:11	5:37
Anaheim Canyon			5:44
West Corona			6:04
North Main Corona			6:11
Riverside-La Sierra			6:20
Riverside-Downtown			6:31
San Bernardino			7:05

SATURDAY AND SUNDAY

Metrolink Service No.	859	662	664
San Bernardino	8:55		
Riverside-Downtown	9:15		
Riverside-La Sierra	9:26		
North Main Corona	9:35		
West Corona	9:42		
Anaheim Canyon	10:01		
Orange	10:08	12:35	5:25
Santa Ana ★	10:13	12:40	5:30
Tustin	10:19	12:46	5:36
Irvine ★	10:26	12:53	5:43
Laguna Niguel/Mission Viejo	10:35	1:09	5:52
San Juan Capistrano ★	10:40		5:57
San Clemente	10:50		6:06
San Clemente Pier ★	↓		↓
Oceanside ★	11:29		6:40

NOTES

- ↓ Train does not stop at this station
- ↓ Express Train
- D Stops to discharge only
- Transfer Trains
- Train may leave up to five minutes ahead of schedule
- ★ Metrolink/Amtrak Shared Station
- A Amtrak train. Only Metrolink monthly pass holders may travel on Amtrak at no additional cost as part of the Rail® program. Please visit metrolinktrains.com for conditions of use.
- FRI Train operates on Fridays only
- Amtrak bus
- MA These Amtrak trains are available to passengers with any type of valid Metrolink ticket, and cannot accommodate bicycles
- AM times PM times
- Boarding information is available at each station

Routing and times are subject to change. For current schedules and additional information, please visit www.octa.net/metrolink or www.metrolinktrains.com

Metrolink Schedules

METROLINK

91 LINE • 700 SERIES

Riverside-Downtown to LA (via Fullerton)

MONDAY THROUGH FRIDAY

Metrolink Service No.	803	603	701	805	605	807	683	703	809	685	705	813	609	707
San Bernardino	4:48			5:20		5:56								
Riverside-Downtown	5:06		5:29	5:38		6:14		6:29	7:25		2:30	3:30		5:52
Riverside-La Sierra	5:16		5:39	5:48		6:24		6:39	7:35		2:40	3:40		6:02
North Main Corona	5:24		5:47	5:56		6:32		6:47	7:43		2:48	3:48		6:10
West Corona	5:30		5:53	6:02		6:38		6:53	7:49		2:54	3:54		6:16
Anaheim Canyon	•5:50			•6:22		•6:58			•8:09			•4:12		
Orange	•5:57 >	6:22		•6:29 >	6:52	•7:05 >	7:24		•8:16 >	8:23		•4:19 >	4:37	
Anaheim ★		6:26	↓		6:56		7:28	↓		8:27			4:41	↓
Fullerton ★		6:35	•6:18		7:05		7:36	•7:18		8:36	•3:19		4:49	•6:41
Buena Park		•6:41	•6:25		•7:11		•7:43	•7:25		•8:43	•3:27		•4:57	•6:49
Norwalk/Santa Fe Springs		•6:49	•6:33		•7:19		•7:50	•7:33		•8:50	•3:34		•5:03	•6:56
Commerce		•6:59	↓		•7:29		↓	↓		•9:01	↓		↓	↓
L.A. Union Station ★		7:20	7:05		7:50		8:15	8:05		9:25	4:05		5:35	7:25

600 series trains travel via the Orange County Line. 800 series trains travel via the Inland Empire-Orange County Line.

91 LINE • 700 SERIES

LA to Riverside-Downtown (via Fullerton)

MONDAY THROUGH FRIDAY

Metrolink Service No.	700	702	600	800	704	602	804	686	806	706	688	808	708	606	810
L.A. Union Station ★	5:45	6:25	8:00		12:45	3:20		3:50		4:20	4:50		5:25	5:40	
Commerce	↓	↓	↓		↓	3:34		4:04		↓	↓		↓	5:54	
Norwalk/Santa Fe Springs	6:06	6:46	8:21		1:06	3:44		4:14		4:41	5:11		5:46	6:04	
Buena Park	6:12	6:52	8:27		1:12	3:51		4:20		4:47	5:17		5:52	6:10	
Fullerton ★	•6:19	•6:59	8:34		•1:19	3:57		4:27		•4:54	5:24		•5:59	6:17	
Anaheim ★			8:43			4:06		•4:36			•5:33			6:26	
Orange	↓	↓	8:47 >	9:31	↓	4:10 >	4:29	•4:41 >	5:13	↓	•5:38 >	5:48	↓	6:30 >	6:58
Anaheim Canyon	↓			9:38	↓		4:36		5:20	↓		5:55	↓	7:05	
West Corona	•6:43	•7:23		•9:57	•1:43		•4:55		•5:39	•5:18		6:14	•6:23	•7:24	
North Main Corona	•6:50	•7:30		•10:04	•1:50		•5:02		•5:46	•5:25		6:21	•6:30	•7:31	
Riverside-La Sierra	•6:59	•7:39		•10:13	•1:59		•5:11		•5:55	•5:34		6:30	•6:39	•7:41	
Riverside-Downtown	7:15	8:05		•10:24	2:20		•5:22		•6:06	5:55		6:41	7:00	8:05	
San Bernardino				10:50			5:45		6:35			7:10			

600 series trains travel via the Orange County Line. 800 series trains travel via the Inland Empire-Orange County Line.

NOTES

↓ Train does not stop at this station

★ Metrolink/Amtrak Shared Station

MA These Amtrak trains are available to passengers with any type of valid Metrolink ticket, and cannot accommodate bicycles

↓ Express Train

A Amtrak train. Only Metrolink monthly pass holders may travel on Amtrak at no additional cost as part of the Rail® program. Please visit metrolinktrains.com for conditions of use.

AM times PM times

D Stops to discharge only

➤ Transfer Trains

FRI Train operates on Fridays only

Boarding information is available at each station

• Train may leave up to five minutes ahead of schedule

Amtrak bus

Routing and times are subject to change. For current schedules and additional information, please visit www.octa.net/metrolink or www.metrolinktrains.com

OCTA Routes Serving Metrolink Stations

OCTA offers numerous bus routes that connect with all Orange County Metrolink Stations. Below is a list of Metrolink stations and the buses and trains that serve them. Stationlink routes provide a link between train stations and major employment/activity centers and are designed to meet selected trains. You can find the route maps and timetables for these routes inside this Bus Book.

Anaheim Metrolink/Amtrak Station

2150 E. Katella Avenue, Anaheim, CA 92806

Metrolink Service: OC Line

Stationlink Bus: 430

Local Bus: 50, 57

Express Bus: 757

Anaheim Canyon Metrolink Station

1039 N. Pacificcenter Drive, Anaheim, CA 92806

Metrolink Service: IEOC Line

Stationlink Bus: 410, 411

Local Bus: 24, 38, 71

Community Bus: 167

Buena Park Metrolink Station

8400 Lakeknoll Drive, Buena Park, CA 90621

Metrolink Service: OC Line, 91 Line

Local Bus: 21, 25, 29

Fullerton Metrolink/Amtrak Station

120 E. Santa Fe Avenue, Fullerton, CA 92832

Metrolink Service: OC Line, 91 Line

Local Bus: 26, 43, 47

Community Bus: 143

Express Bus: 213/213A

Irvine Metrolink/Amtrak Station

15215 Barranca Parkway, Irvine, CA 92618

Metrolink Service: OC Line, IEOC Line

Stationlink Bus: 480

Local Bus: 86

Community Bus: 188/188A

Express Bus: 206, 211, 758

iShuttle Routes: C & D

Laguna Niguel/Mission Viejo Metrolink Station

28200 Forbes Road, Laguna Niguel, CA 92677

Metrolink Service: OC Line, IEOC Line

Stationlink Bus: 490

Local Bus: 82, 85, 91

Orange Metrolink Station

194 N. Atchison Street, Orange, CA 92866

Metrolink Service: OC Line, IEOC Line

Stationlink Bus: 453, 454

Local Bus: 54, 56, 59

San Clemente Metrolink Station

1850 Avenida Estacion, San Clemente, CA 92672

Metrolink Service: OC Line, IEOC Line

Local Bus: 1, 91

Community Bus: 191/191A, 193

San Clemente Pier Metrolink/Amtrak Station

Avenida del Mar, San Clemente, CA 92672

Metrolink Service: IEOC Weekends only

Community Bus: 191/191A

San Juan Capistrano Metrolink/Amtrak Station

26701 Verdugo Street, San Juan Capistrano, CA 92675

Metrolink Service: OC Line, IEOC Line

Local Bus: 91

Community Bus: 191/191A

The Depot at Santa Ana

1000 E. Santa Ana Blvd., Santa Ana, CA 92701

Metrolink Service: OC Line, IEOC Line

Stationlink Bus: 462, 463, 464

Local Bus: 59, 83

Express Bus: 206

Tustin Station

2975 Edinger Avenue, Tustin, CA 92780

Metrolink Service: OC Line, IEOC Line

Stationlink Bus: 472, 473

Local Bus: 70, 90

iShuttle Routes: A & B

Orange County Metrolink Passengers:

There will be no service Memorial Day, Independence Day, Labor Day, Thanksgiving Day, Christmas Day and New Year's Day. StationLink trips meeting these trains will not operate on these same days.

For more information call (800) 371-LINK or visit www.metrolinktrains.com.

METROLINK

