



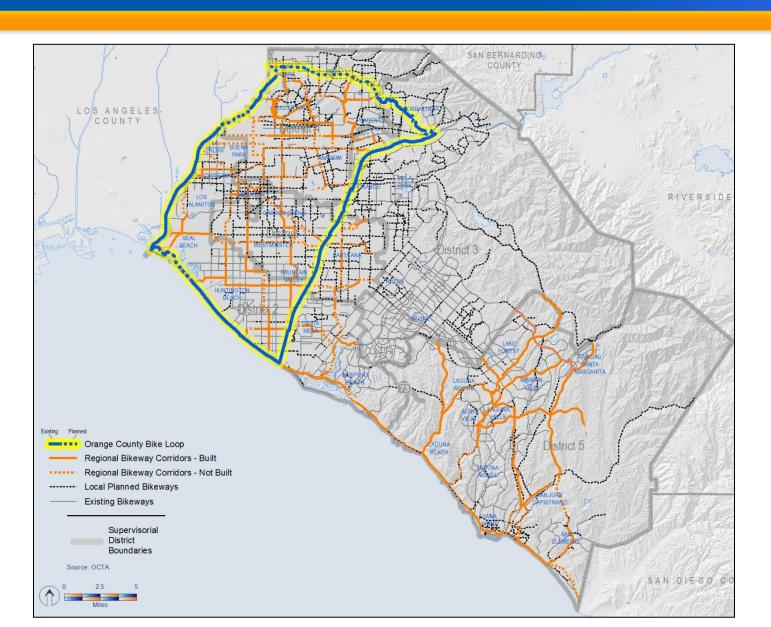


Active Transportation Update

Progress Made to Date


Study Area	Bikeways Strategy Status	Feasibility Studies Status			
North Orange County (District 4)	Complete Winter 2012	Complete Winter 2013			
West/Central Orange County (Districts 1 and 2)	Complete Winter 2013	Complete Summer 2014			
South Orange County (District 5)	Underway Scheduled Completion Fall 2014	Underway Scheduled Completion Spring 2015			
Orange County Foothills (District 3)	Upcoming Scheduled Completion Fall 2015	Future Scheduled Completion Spring 2016			

Regional Bikeways Network



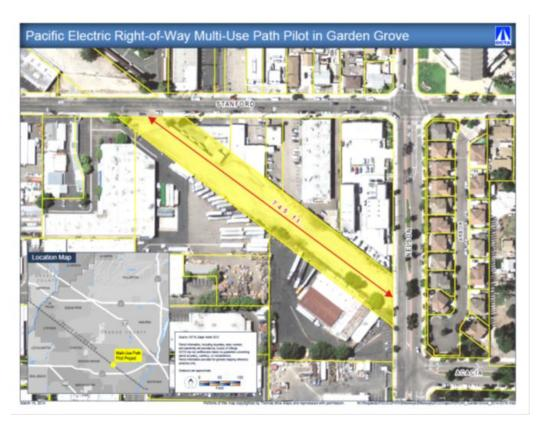
West/Central OC Bike Collaborative

- 11 bikeway corridors
- 133 miles
- Feasibility study for four of 11 top corridors
 - Pacific Coast Highway
 - PEROW
 - Magnolia Hoover
 - Slater Segerstrom



OC – Orange County
PE ROW – Pacific Electric Right-of-Way

PEROW Bikeway



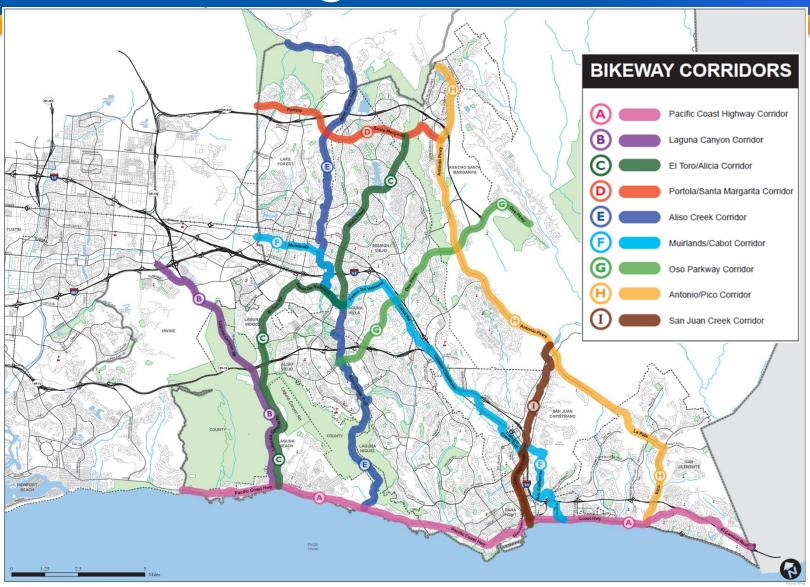
- Garden Grove pilot project
- Policy for bikeway uses
 - Transit preserve
 - Compatibility with current/future guideway projects
 - Regional consistency
 - Federal funding eligibility

South OC Bike Collaborative

- City and County coordination meetings
- Community engagement
- State-of-the-art bikeways planning and design



South OC Regional Bike Corridors



South OC Corridor Ranking

Criteria			Score	Level of Traffic Stress	Reported Collisions	Economic Efficiency	Trip Demand	Public Input	Physical Constraints	Completes the Network	Completes the Corridor		
	Best Possible Score		R Total*	WS*	WS*	WS*	WS*	WS*	WS*	WS*	WS*	Corridor	
				100	20	20	15	15	10	10	5	5	Length (miles)
Corridor	A	PCH Corridor	- 1	69	19	19	2	12	10	2	3	Ι	19.0
	O	El Toro/Alicia	2	68	20	20	4	13	2	I	4	5	15.27
	F	Muirlands/Cabot	3	60	12	7	15	15	5	1	3	1	17.9
	D	Portola/Santa Margarita	4	58	20	7	I	14	2	5	5	5	6.7
	В	Laguna Canyon	5	53	20	9	1	9	6	l	2	5	8.8
	Ε	Aliso Creek	6	50	6	1	11	11	6	10	4	1	20.3
	G	Oso Parkway	7	48	19	3	2	12	I	2	4	5	8.9
	Н	Antonio/La Pata/Pico	8	43	17	6	1	11	2	1	2	2	18.0
	I	San Juan Creek	9	38	3	0	12	14	2	2	3	1	8.6

WS = Weighted Score

PCH - Pacific Coast Highway

^{*} Scores have been rounded up to the nearest whole number

Orange County Loop (OC Loop)

- 66 miles of seamless primarily off-street connections
- Bike, walk, and simply connect to some of California's most scenic beaches and Orange County's inland reaches.





Stay in the "Loop"



Project Website

- Sign up for email updates
- Interactive map
- Brochure
- Video

octa.net/ocloop

Next Steps

- Staff coordination ongoing
- Fall bike ride on Coyote Creek
- Winter OC Loop summit



What is the OC Loop?

The Orange County (DC) Loop is a vision for 65 miles of seamless connections and an opportunity for people to blike, walk and connect to some of California's most scenic beaches and inland reaches. See the project brochure. About 17% of the OC Loop is already in place and is used by thousands of people. Currently, nearly 46 miles use existing off-street trails along the San Gabriel River, Coyote Creek, Santa Ana River and the CoastallBeach Trail.

Project Status

The County of Orange, through a Southern California Association of Governments grant, is working with office along the OC Loop on a feasibility study to close the remaining gaps. The study will provide the office with grant-ready information about their segments including design concepts and costs. Other can then use the feasibility work to secure funding and a dvance design to leverage prior investments for community banetit.



Regional Safety Program



- "3-Feet for Safety Act" (AB-1371)
- American Automobile Association and the California Bicycle Coalition collaboration
- Future topics and issues currently being developed

Next Steps

- Complete regional bikeways planning
- Continue supporting County of Orange to advance the Loop
- Promote active transportation safety

Regional Safety Program

