Highway Programs Status Report

Citizens Advisory Committee September 20, 2011



Interstate 5 Projects



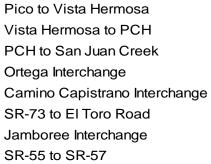
Project	Measure Project	Cost
Pico to Vista Hermosa	M2	\$115 million
Vista Hermosa to PCH	M2	\$84 million
PCH to San Juan Creek	M2	\$72 million
Ortega Interchange	M2	\$91 million
Camino Capistrano Interchange	-	\$17 million
SR-73 to El Toro Road	M2	\$560 million
Jamboree Interchange	-	\$4 million
SR-55 to SR-57	M2	\$47 million

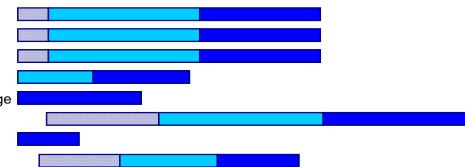
Forecast Schedule

2011 2012 2013 2014 2015 2016 2017 2018 2019 2020 2021

Environmental V Final Design P Construction C Data August 2011

Legend:



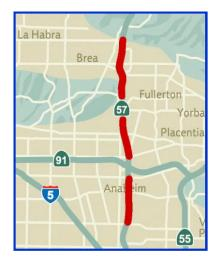


State Route 55 Projects



	Forecast Schedule	2011 2012 2013 2014 2015 2016 2017 2018 2019 2020 2020
Legend:	I-405 to I-5	
Environmental		
Construction		
Data		
Data August 2011 Date:		

State Route 57 Projects



August 2011

Data

Date:

Project	Measure Project	Cost
Katella to Lincoln	M2	\$50 million
Orangethorpe to Yorba Linda	M2	\$58 million
Yorba Linda to Lambert	M2	\$57 million

Forecast Schedule20112012201320142015201620172018201920202021Legend:Katella to LincolnImage ConstructionImage Construction

4

State Route 91 Projects



Project	Measure Project	Cost
I-5 to SR-57	M2	\$78 million
Tustin Avenue to SR-55	M2	\$50 million
SR-55 to SR-241	M2	\$82 million



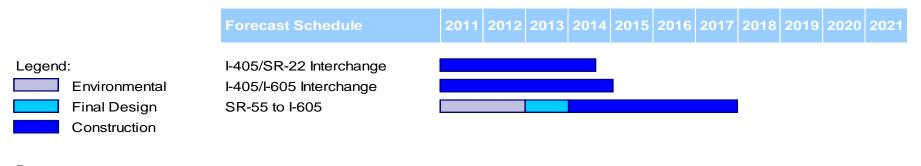
Data Date:

August 2011

Interstate 405 Projects

Los Alamitos	Stanton Garden Grove	Y
		T
Seal Beach	Westminster	Santa Ana
Hunti Bea	ington	63
	Fountain Valley	$\mathbf{X}_{\mathbf{z}}$

Project	Measure Project	Cost
I-405/SR-22 Interchange	M1	\$121 million
I-405/I-605 Interchange	M1	\$170 million
SR-55 to I-605	M2	\$1,800 million



Data Date:

August 2011

Grade Separation Projects





Project	Measure Project	Cost
Raymond Avenue	M2	\$77 million
State College Boulevard	M2	\$74 million
Placentia Avenue	M2	\$70 million
Kraemer Boulevard	M2	\$66 million
Orangethorpe Avenue	M2	\$117 million
Tustin Avenue/Rose Drive	M2	\$103 million
Lakeview Avenue	M2	\$70 million
Sand Canyon Avenue	M2	\$56 million

Forecast Schedule

2011 2012 2013 2014 2015 2016 2017 2018 2019 2020 2021

Legend: Environmental Final Design Construction

Data

August 2011

Raymond Avenue State College Boulevard Placentia Avenue Kraemer Boulevard Orangethorpe Avenue Tustin Avenue/Rose Drive Lakeview Avenue Sand Canyon Avenue

