# State Route 91 Comprehensive Multimodal Corridor Plan

Citizens Advisory Committee April 19, 2022




# Comprehensive Multimodal Corridor Plan Overview



- Study approx. 23-mile-long stretch of State Route 91 (SR-91).
- Improve mobility options and provide mode choices while preserving the character of the local community.
- Potential improvement options will be assessed that benefit the SR-91 corridor.
- Stakeholder engagement a key component of Plan.
- Provide a vision for the future of the corridor.
- Positions OCTA to compete for Senate Bill 1 congested corridor funds.

5

# **Corridor Background**

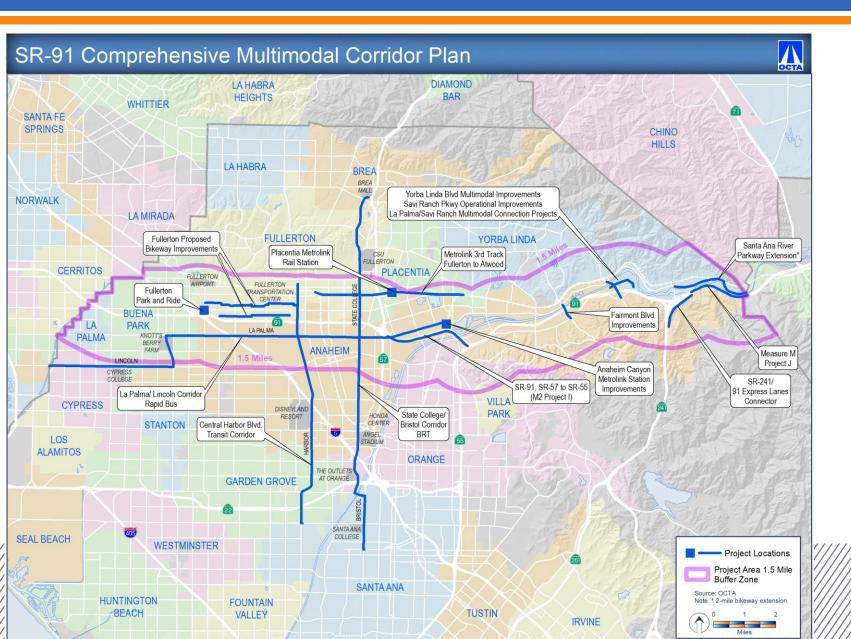


- SR-91 is a major east-west state freeway linking Orange, Los Angeles, and the Riverside counties.
- The corridor traverses through a number of major cities.
- 91 Express Lanes span 18 miles through Orange and Riverside counties
- Corridor is predominantly built-out with a mix of residential, business, and other developments.
- Key east-west commuter corridor and connects affordable housing to employment, entertainment/recreation attractions, and academic institutions.



6

# Plan Study Area & Projects Listing

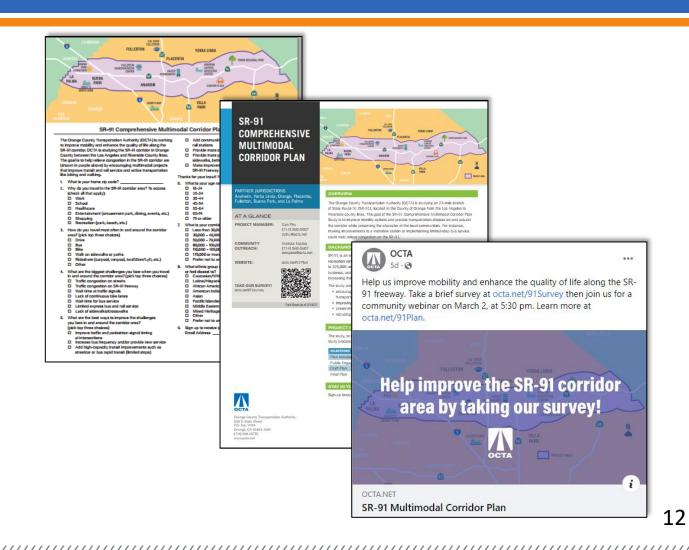


- Fullerton Park and Ride
- La Palma/Lincoln Corridor Rapid Bus
- Fullerton Proposed Bikeway
  Improvements
- Metrolink 3<sup>rd</sup> Track Fullerton to Atwood
- Central Harbor Blvd. Transit Corridor
- Placentia Metrolink Rail Station
- State College/Bristol Corridor BRT
- M2 Project "I"
- Anaheim Canyon Metrolink Station
- Fairmont Blvd. Improvements
- Yorba Linda Blvd/La Palma/Savi Ranch Improvements
- SR-241/91 Express Lanes Connector
- M2 Project "J"
- Santa Ana River Parkway Extension 11

# Community Engagement

#### February and March 2022

- Online Survey
- Public Webinar
- Digital media
- Pop-Ups/Community Events
- Partnerships



### Next Steps





14