# OCTA Active Transportation Counts Program

CAC Bicycle/Pedestrian Subcommittee December 12, 2017



### Project Overview – What?

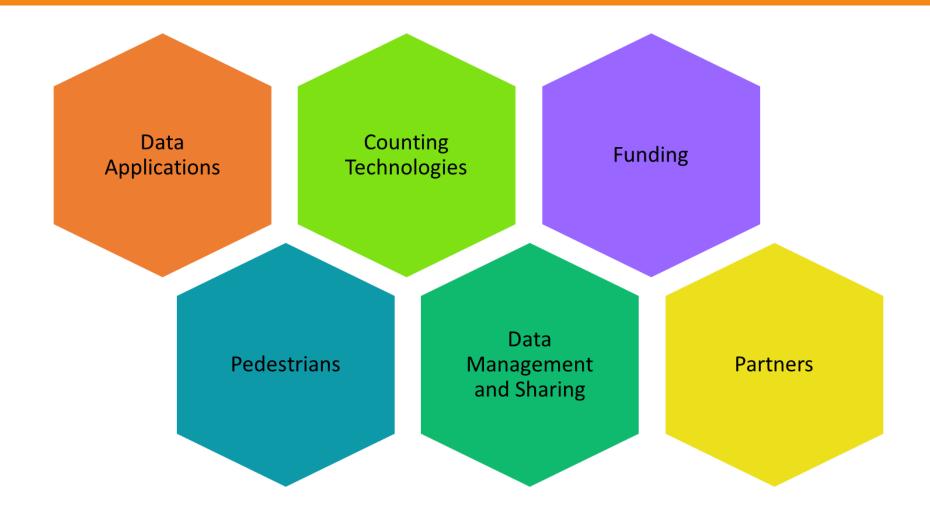
### The Active Transportation Count Program will:

- Build from existing efforts to collect bicycle and pedestrian counts throughout the County
- Consolidate all counts in one location
- Help guide future active transportation investments
- Support regional active transportation efforts
- Develop a bicycle flow model

# Project Overview – Why?

- Data is an important part of measuring progress towards goals and guiding investments.
- Efforts throughout the County should be **complementary** and **consistent** methods should be used to collect and report count data.
- A database for storing and sharing counts will make the data more accessible.


### **Best Practices Review**





### Best Practices Review

Traffic Monitoring Guide

Updated: October 2016







### **Best Practices Review**

#### California:

Southern California Association of Governments (SCAG)

University of California, Los Angeles (UCLA)

Los Angeles County Metro

Los Angeles County Department of Public Health (DPH)

#### Colorado & MN:

Colorado Department of Transportation (CDOT)

Boulder (CO) County

Minnesota Department of Transportation (MnDOT)

#### **East Coast:**

North Carolina Department of Transportation (NCDOT)

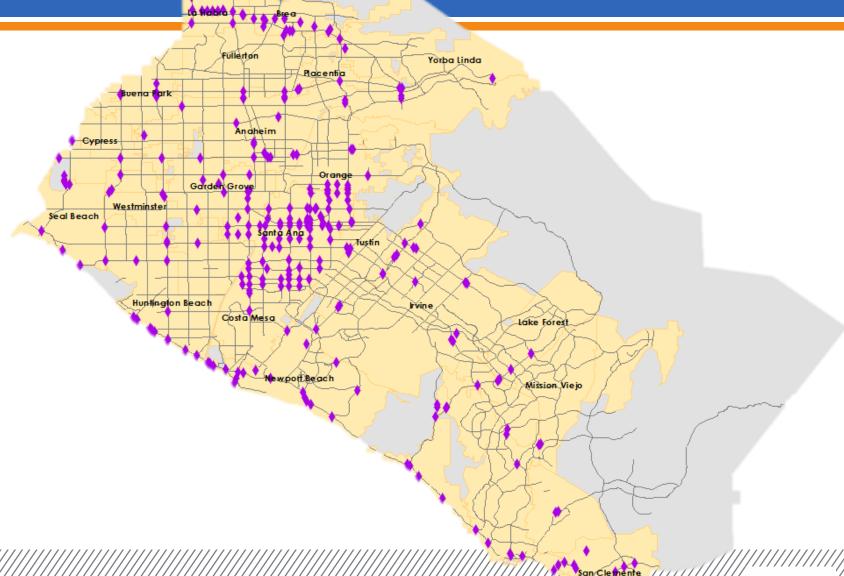
Arlington County (VA) Division of Transportation

Delaware Valley Regional Planning Commission (DVRPC)

## Existing Data Review.

### Count locations:

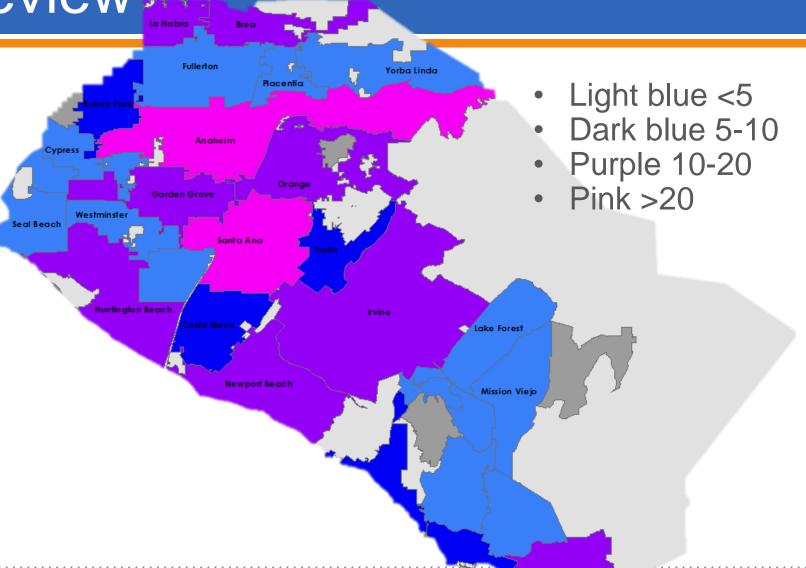
- Concentrated
- Higher order roadways
- Ramp locations



# **Existing Data Review**

### Count Summary:

- 296 locations
  - 115 from OCTA CMP
  - 83 by Santa Ana
- 30 jurisdictions have at least one count



### Program Recommendations – Goals

1. Use count data to evaluate progress on meeting state and regional goals as spelled out in the SCAG Regional Transportation Plan/Sustainable Communities Strategy and the Caltrans Smart Mobility Principals

2. Use count data to make better project decisions

3. Use count data to inform policies

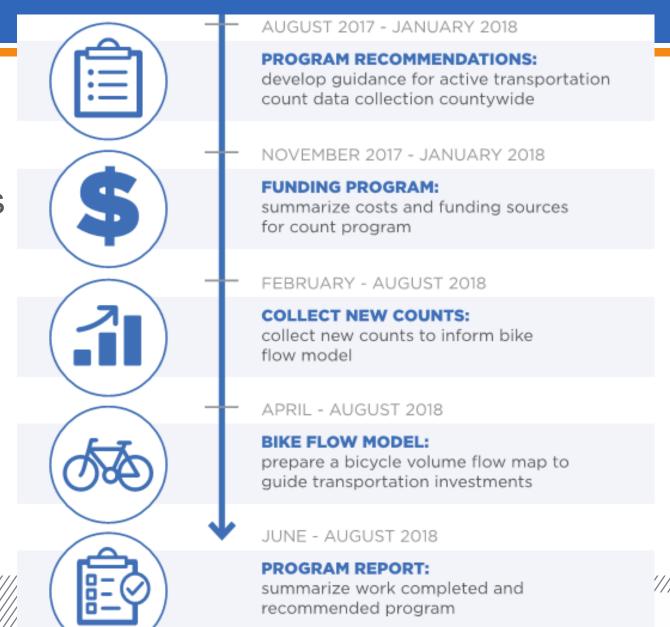
4. Coordinate with local agencies on data collection

5. Continue to strengthen count program

### Next Steps

To be finalized in January 2018:

- Program recommendations
- Funding program



### **Contact Information**

Sam Sharvini, Project Manager (714) 560-5769 ssharvini@octa.net